## The JOURNAL of THE INSTITUTE OF NAVIGATION

OL. 21, NO. I	JANUARY	1968
The Work of the Institute		1
PRESIDENTIAL ADDRESS		
The Bicentenary of the Nautical Almanac		6
D. H. SADLER		
Marine Casualties in the P.	Pacific Islands and their Economic	
Consequences		19
A. D. Couper		
Future Requirements for Autopilots at Sea		24
A. WEPSTER		
A Series of Marine Data Sy	ystems	30
I. S. S. MACKAY		
The Black Flood : Lessons	of the Torrev Canvon	41
L. OUDET		
17th I.A.T.A. Technical Co.	nference :	52
Area Navigation and the Relationship to Terminal Area Capacity		53
A. B. WINICK		3.5
	ce and Control at Major Airports in Low	
Visibility		59
G. HARRISON The Costs of Terminal Area	Delave	66
V. W. ATTWOOLL		***
	FORUM	
The Metrication of Navig	gation	18
R. Turner		
Hariot's Meridional Parts	*	. 82
F. GEORGE Distance by Vertical Angle	le.	83
P. H. SAYERS		*3
	igation Lights and Signals	84
B. HAYMAN		
Signals for Vessels in Sigh	at of Une Another	85
D. A. Rodger The Effect of Surveying T	fechniques on Underkeel Clearance	86
C. G. McQ. WEEKS		• • • • • • • • • • • • • • • • • • • •
'Underkeel Clearance'		91
J. A. EWING		
'Radar and the Rule of the W. Burger and A. G		92
Record	I. CORBET	0.7
Reviews		97
		109
Correspondence		118

#### THE INSTITUTE OF NAVIGATION

AT THE ROYAL GEOGRAPHICAL SOCIETY

1 KENSINGTON GORE LONDON SW7

JOHN MURRAY (PUBLISHERS) LTD., 50 ALBEMARLE STREET, LONDON WI

#### THE INSTITUTE OF NAVIGATION

Patron

H.R.H. THE PRINCE PHILIP, DUKE OF EDINBURGH, K.G., K.T.

OFFICERS AND COUNCIL 1967-8

President
Professor A. Stratton

Vice-Presidents

Captain A. F. Dickson
Air Vice Marshal D. C. McKinley, c.B.E., c.B., D.F.C., A.F.C.

Honorary Treasurer
Captain M. E. Butler Bowdon, O.B.E., R.N.

Chairman of the Technical Committee G. E. Beck

Chairman of the Membership and Fellowship Committee
D. H. Sadler, O.B.E.

Other Members of Council

J. H. Beattie
Air Commodore D. Bower, O.B.E., A.F.C.
W. O. Broughton
Captain W. R. Colbeck, R.N.R. (Ret.).
Captain R. Hart, C.B.E., D.S.O., D.S.C.,
R.N. (Ret.).

F. A. Haworth
Captain G. A. B. King
Commander G. V. Parmiter, R.N. (Ret.).
Rear Admiral G. S. Ritchie, C.B., D.S.C.
H. E. Smith

Executive Secretary: M. W. Richey

#### The Journal of the Institute of Navigation

THE Journal is published quarterly by the Institute and is edited by M. W. RICHEY. It contains original papers contributing to the science of navigation, including those presented at meetings of the Institute together with the ensuing discussion. In addition the Journal includes a record of current navigational work, reviews of important books, and other matters of concern to those interested in navigation. The views expressed in the Journal are not necessarily those of the Institute, or of any organization or department to which the authors may belong. In the case of some papers Crown Copyright may be reserved.


The Journal is issued free to all members of the Institute. It is sold to the public at thirty shillings per copy or, by subscription, at one hundred and twenty-five shillings per annum (post free) and may be obtained through all booksellers and John Murray (Publishers) Ltd., 50 Albemarle Street, London W1.

Contributions, which are welcomed from both members and non-members, should be addressed to the Editor.


Enquiries for advertising space should be addressed to the Institute offices. The postal address of the Institute is:

The Institute of Navigation, at The Royal Geographical Society, 1 Kensington Gore, London SW1.

Telephone: Kensington 5021



In 1946 ships' officers first experienced the revolutionary development of the Decca Navigator which provided accurate, continuous, position-fixing information at a glance. Today there are 34 Decca chains either in operation or under construction in the important maritime areas of the world, enabling ships to operate over millions of square miles of ocean economically and safely, particularly in busy and congested waters. For ships' acceptance trials, fishing, survey and oil exploration, naval operations, air/sea rescue and for the laying and maintenance of cables and buoys Decca's continuous and accurate fixing information is relied on daily by over 13,000 vessels of all types and sizes. The Decca Navigator Company Limited, London



The Queen's Award to Industry was gained by Smiths Industries Aviation Division for technical innovation in the field of automatic landing. The world's aircraft, civil and military, use their equipment which includes . . . Autopilots,

Flight Systems and Automatic Landing Equipment; Flight, Navigation and Airframe Instruments; Engine Instruments, Control and Ignition Equipment; Gyros, Components, ATR Cases; Fuel Gauging Equipment.



#### SMITHS INDUSTRIES LIMITED

AVIATION DIVISION



#### 5,000 Decca D202 radars now in world-wide use

. . . and the number grows daily

The Decca D202 was introduced in 1963 as the world's first full performance transistorised marine radar, and remains unchallenged as the most successful in its class.

#### for good reasons


The Decca D202 has been at sea longer than any other transistor radar, and was the first radar to be developed and produced on the basis of the stringent A.G.R.E.E.\* engineering procedures. Experience gained at sea and in the laboratory has benefited the D202 and the whole Decca Transar series.

The compact, lightweight D202 is rugged and reliable. The radar is low-cost and simple to operate, yet has full type approval in 7 countries. The Decca D202 received the American National Marine Electronics Association Award in 1966 and 1967, and a Gold Medal and Diploma at the Leipzig Fair in 1964.

#### and that's only one Decca Radar

A record total of over 25,000 orders have been received for Decca marine radar — nearly 9,000 for Decca Transar. Decca has received the Queen's Award to Industry for two successive years for export achievement in the sale of marine radar. This reflects the world-wide confidence in DECCA MARINE RADAR.

\* American Government Advisory Group on the Reliability of Electronic Equipment.



#### The Institute of Navigation

#### INSTITUTE PUBLICATIONS

#### The Use of Radar at Sea

A Handbook on Marine Radar. (New edition in preparation.)

#### **Observational Errors**

An elementary account of the ideas behind the statistical theory of errors, by E. W. Anderson & J. B. Parker. (John Murray, 55.)

#### The Geometrical Seaman

An illustrated work on early navigational instruments, by E. G. R. Taylor & M. W. Richey. (Hollis & Carter, 30s.)

#### The Mathematical Practitioners of Tudor and Stuart England

by E. G. R. Taylor. (Cambridge University Press, 70s. Members 55s. plus 2s. postage.)

An account of the ideas, instruments and methods in navigation and surveying between 1485 and 1715 with lists of the mathematical practitioners with biographical notes and details of their work.

#### The Mathematical Practitioners of Hanoverian England

by E. G. R. Taylor. (Cambridge University Press, 84s. Members 63s. plus 2s. postage.)

This book, a sequel to the earlier volume, takes the story up to 1840, by which time the independent mathematical practitioner had virtually disappeared, absorbed into the large firm or organization as a consequence of industrial and social change.

#### The Separation of Traffic at Sea

A Working Group Report

https://doi.or

(5s.)

from The Institute of Navigation
1 Kensington Gore, London SW7

# TORAN Tadiolocation radiolocation TORAN

hydrography
oceanography
dredging control
dredging surveys
airborne surveys
airborne surveys
geophysical operations



DIVISION RADIOLOCALISATION

50, Rue Fabert - Paris 7° - France
Tél: (1) 468-46-24

#### **NAVIGATION AND SEAMANSHIP**

#### NICHOLLS'S CONCISE GUIDE, VOL. I

Revised by H. H. BROWN, D.S.C., R.D., Extra Master 50/-

Per post 54/6

#### NICHOLLS'S SEAMANSHIP AND NAUTICAL KNOWLEDGE

By CHARLES H. BROWN, F.R.S.G.S., Extra Master 48/-

Per post 52/6

#### **HOME TRADE NAVIGATION GUIDE**

By CAPT. W. MACFARLANE

45/-

Per post 48/-

#### MANUAL OF TIDAL PREDICTION

18/6

Per post 20/2

#### AN INTRODUCTION TO CHARTS AND THEIR USE

By M. CHRISS and G. R. HAYES

22/6

Per post 23/9

#### BROWN'S RULE OF THE ROAD MANUAL

Revised by H. H. BROWN, D.S.C., R.D., Extra Master 14/-

Per post 15/-

#### HARBORD'S GLOSSARY OF NAVIGATION

Revised by C. W. T. LAYTON

21/-

Per post 22/6

#### **CARGO WORK**

By CAPT. L. G. TAYLOR, Extra Master and F. H. TRIM, B.Sc. (Lond.), A.I.C.

30/-

Per post 31/6

Catalogue giving further titles and details free on request

#### BROWN, SON & FERGUSON, LTD.,

https://doi.org/10.1017/S037346335268DARNLEY STREET GLASGOW, S.1.

#### 'NAVIGATION, U.S.A.'

Navigation, the quarterly Journal of the American Institute of Navigation, is available to members of this Institute at a reduced subscription of £1 a year. Volume 14, No. 3 (Autumn 1967) contains the following papers.

AN ENGINEERING APPROACH TO THE MATHEMATICS OF CELESTIAL NAVIGATION Joseph W. Little

A SMALL BOAT NAVIGATION SYSTEM Allan C. Bernstein

SHIP ROUTING IN CONGESTED WATERS Commodore John W. Anderson (Ret.)

TIDAL CURRENT SURVEY OF LONG ISLAND AND BLOCK ISLAND SOUNDS Steacy D. Hicks

EXPLICIT (NONITERATIVE) LORAN SOLUTION Sheldon Razin

USE OF A SMALL COMPUTER AS A CELESTIAL NAVIGATION AID D. W. Range and R. N. Southworth

RATIONALIZATION AND ECONOMICAL GAINS OF AUTOMATION ABOARD MERCHANT SHIPS

Captain Czeslaw A. Abramowski

NAVIGATION MANAGEMENT: THE INTEGRATION OF MULTIPLE SENSOR SYSTEMS Loren E. DeGroot and William L. Polhemus

PRECISION ANGLE MEASUREMENT IN ELECTROMAGNETIC NAVIGATION SYSTEMS H. Warren Cooper

PILOT WARNING SYSTEMS Dr. H. Richard van Saun

EROS IN OPERATION

Martin J. Borrok

THE ISSUES AND THE ANSWERS Robert E. Perkinson

THE IMPACT OF GUIDANCE TECHNOLOGY ON AUTOMATED NAVIGATION J. M. Wuerth

THE INSTITUTE'S PROFESSIONAL FILE

#### ROYAL GEOGRAPHICAL SOCIETY

#### REPRODUCTIONS OF EARLY MAPS-VII

#### Early Maps of the British Isles

A.D. 1000 — A.D. 1579

Collotype facsimiles of twenty manuscript and printed maps with an Introduction and Notes by

G. R. Crone, M.A.

Librarian and Map Curator, R.G.S.

15 Collotype plates in a portfolio, 21" × 163".

The twenty maps, manuscript and printed, have been chosen to illustrate the development of the map of the British Isles from the Cotton world map of circa A.D. 1000 to the general map in Christopher Saxton's county atlas of England and Wales, A.D. 1579. They thus extend from the earliest rudimentary manuscripts to the decorative printed maps of the Tudor period. Among the MSS. are several not hitherto generally available which have been included through the cooperation of the Trustees of the British Museum.

Price 35s. plus postage: Inland 4/6, Overseas according to destination.

## THE INTERNATIONAL HYDROGRAPHIC BUREAU

Avenue Président J. F. Kennedy, MONACO

publishes

twice a year, in January and July, an English and a French edition of

## THE INTERNATIONAL HYDROGRAPHIC REVIEW

This publication contains articles of topical interest on hydrography, hydrographic surveying and related techniques.

Each volume contains an average of 160 pages,  $18 \times 27$  cm., and numerous illustrations.


Price per number \$5 (U.S.) excluding postage.

Orders should be sent direct to the Bureau's Headquarters in Monaco, but payments can be made to the Bureau's account at Barclays Bank Ltd., Chief Foreign Branch, 168 Fenchurch Street, London, E.C.3.

A reduction of 30% on the price quoted is allowed to booksellers. The same reduction is granted to government offices and to naval or merchant marine officers of the Bureau's Member States, provided the order is sent direct to the Bureau.

### CLICK-CLICK!

selects beacon bearing . . . simply, accurately, instantly



## MARCONI AD370 ADF

Only the Marconi
AD370 has automatic
crystal-controlled
solid-state electronic
tuning at no greater
cost than
conventional ADFs.
Available for early
delivery.



The Marconi AD370 Automatic Direction Finder was cited for outstanding achievement in Technological Innovation in The Queen's Award to Industry' for 1967. Simple, instantaneous tuning digital selection of desired beacon frequency—bearings obtained in quick succession with minimum cockpit load.

All solid-state electronic tuning system increased reliability and easier servicing.

Crystal-controlled tuning fastest and most accurate available.

Conforms fully with Arinc 550

the most advanced ADF in the world

## Europe's largest manufacturer of airadio equipment

The Marconi Company Limited Aeronautical Division Basildon, Essex, England

AN 'ENGLISH ELECTRIC' COMPANY

LTD/ATO

#### TSPERRY RAND

#### R.M.S. QUEEN ELIZABETH II

For Pritain's finest ship the finest Navigational Equipment

