www.cambridge.org/pol

Research Article

Cite this article: Vikulina MA, Vashchalova TV, Tutubalina OV, Rees WG, and Zaika YV. Moscow University's field station in the Khibiny Mountains, Russian Arctic: A 70-year history to the present day. *Polar Record* **57**(e10): 1–12. https://doi.org/10.1017/S0032247421000012

Received: 6 March 2020 Revised: 13 January 2021 Accepted: 18 January 2021

Keywords:

Kola peninsula; Khibiny Mountains; Faculty of Geography; M.V. Lomonosov Moscow State University; Educational and scientific station; Arctic field station

Author for correspondence:

W.G. Rees, Email: wgr2@cam.ac.uk

© The Author(s), 2021. Published by Cambridge University Press. This is an Open Access article, distributed under the terms of the Creative Commons Attribution licence (http:// creativecommons.org/licenses/by/4.0/), which permits unrestricted re-use, distribution, and reproduction in any medium, provided the original work is properly cited.



Moscow University's field station in the Khibiny Mountains, Russian Arctic: A 70-year history to the present day

M.A. Vikulina¹, T.V. Vashchalova¹, O.V. Tutubalina¹, W.G. Rees² and Y.V. Zaika³

¹Faculty of Geography, M.V. Lomonosov Moscow State University (MSU), Moscow, Russia; ²Scott Polar Research Institute, University of Cambridge, Cambridge, UK and ³Khibiny Educational and Scientific Station of MSU Faculty of Geography, Kirovsk, Russia

Abstract

The Khibiny Educational and Scientific Station (KESS) of the Faculty of Geography, M.V. Lomonosov Moscow State University (MSU), was founded in 1948. It is one of the oldest stations of the MSU Faculty of Geography and the only one located north of the Arctic Circle. It is also one of the oldest continuously operating arctic field stations in the world. For more than 70 years, the research station has fostered scientific and international collaboration. Science and education carried out at the station have always gone hand in hand and the research results have been both theoretical and practical. Many generations of Russian geographers owe their successful careers to the research activities at the Khibiny station. Nowadays, it is one of the two major student training bases for the Faculty of Geography as well as a focal point of many national and international research projects, including the International Network for Terrestrial Research and Monitoring in the Arctic (INTERACT) network.

Introduction

The Khibiny Educational and Scientific Station (KESS) of the Faculty of Geography of Moscow State University (MSU) was founded on 9 March 1948 in Kirovsk in the Khibiny Mountains, on the Kola Peninsula, north-western Russia (Fig. 1). This placed it amongst a handful of field stations worldwide operating north of the Arctic Circle by the late 1940s. Since then, the station has become a major centre of Russian and international field expeditions, research, educational and professional training.

The Khibiny station is one of the oldest stations of the MSU Faculty of Geography and the only one located beyond the Arctic Circle in a mountainous region. It is one of those peripheral bases of the Moscow University whose foundation and continuing presence have been due to the enthusiasm of individuals and the sense of duty of the staff of the departments. In this article, we explain why the Khibiny station was established in this particular location, describe how it has developed over the subsequent 70 years in terms of both science and international collaboration and outline the opportunities that it currently offers for contemporary Arctic scientists.

Foundation of the station

Professor Georgiy Tushinsky (Fig. 2), an outstanding scientist and the founder of Soviet avalanche science, initiated the creation of KESS. By the late 1940s, Tushinsky was already a recognised expert in the field of forecasting and protection against snow avalanches in the USSR. At that time, he began to conduct *in situ* studies on the conditions of formation and evolution of depth hoar, which forms weakened horizons in the snowy mass in the Khibiny Mountains.

The Khibiny Mountains were chosen as the location for a scientific station for several reasons: the mountains are characterised by unusual terrain, with steep slopes and plateau-like flat summits, and are subjected to a long polar winter with abundant snow, frequent snowstorms and avalanches (Myagkov, 1986; Vikulina, 2006). The area is located close to the latitudinal treeline so that the high relief of the mountains provides an opportunity to study transitions between forest, tundra and barren ground. These transitions have been modified in parts through nearby industrial activities: the world's largest deposit of apatite ore had already been mined in the Khibiny Mountains for 20 years prior to the foundation of KESS in 1948, and extraction and processing of copper-nickel ores at Monchegorsk, 50 km to the north-west, had been ongoing for a similar period of time (Doncheva & Kalutskov, 1977; Kozlov, Haukioja, Bakhtiarov, & Stroganov, 1995; Kryuchkov, 1987; Rees & Kapitsa, 1994). The industrial activities in the Khibiny Mountains emphasised the practical need for avalanche research, since many workers faced a high avalanche hazard every year.

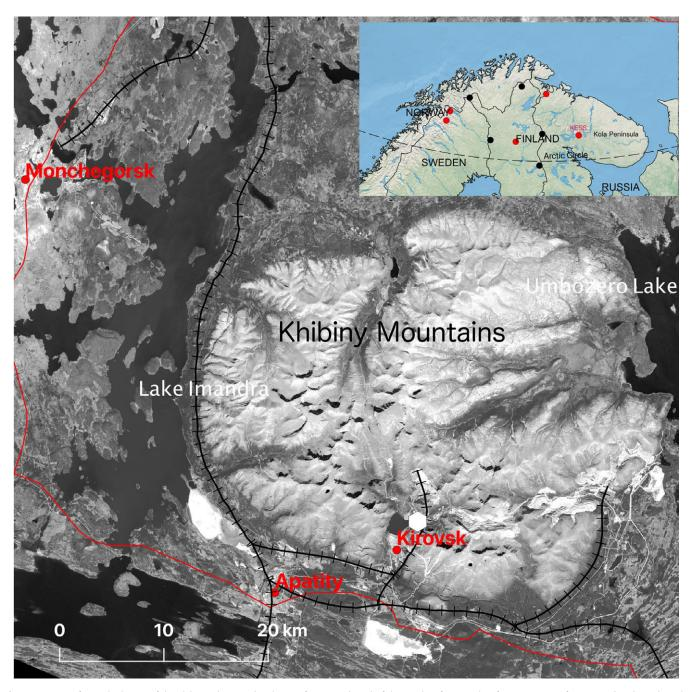


Fig. 1. Location of Kirovsk, the site of the Khibiny Educational and Scientific Station (KESS) of the Faculty of Geography of Moscow State of University (MSU), on the Kola Peninsula, Russia. Base map is derived from Landsat 8 ETM+ band 4, 29 July 2019, with an overlay of towns, roads and railways from Natural Earth (https://www. naturalearthdata.com). The white symbol shows the location of KESS. Lower map shows the location of the Kola Peninsula in north-western Russia. The red dots show locations of field stations, now part of the International Network for Terrestrial Research and Monitoring in the Arctic (INTERACT) network, that was operational before 1950; the black dots show such stations that became operational after that year.

Scientific background

The Kola Peninsula and, in particular, the Khibiny Mountains had already been highlighted for their geographic and geopolitical position, natural, ethnographic and socio-economic objects of study, and as an example of continuity of scientific research is carried out by scientists of different countries. The first scientific results on Khibiny and the central part of the Kola Peninsula were generated during an expedition led by the Finnish geologist Wilhelm Ramsay (Ramsay, 1898). However, Ramsay referred to the results of the route surveys of these territories performed by the French explorer Charles Rabot (1889–1891), and Russian experts: the mining engineer Nikolay Shirokshin, the naturalist Alexander von Middendorf and the traveller Nikolay Kudryavtsev. Shirokshin, a relative of the composer Tchaikovsky, visited Khibiny in 1834. His research resulted in the first scientific description of the Khibiny as a large orographic element of the Kola Peninsula and Russian Lapland (Shirokshin, 1835). Alexander von Middendorf carried out a topographic survey during the expedition led by K. Baer in 1839–1840, noting the



Fig. 2. Founder and Scientific Director of KESS, Professor of the geographical faculty of MSU G. K. Tushinsky, in the Khibiny Mountains (1940s photo by an unknown author from KESS archive).

similarity of the relief of Russian Lapland to that of adjacent regions of Finland, which testified to the common history of its development (Middendorf, 1840). Nikolay Kudryavtsev, a geologist, led an expedition on behalf of the Russian Geographical Society to explore the Khibiny Mountains determining, amongst other things, the position of the northern boundary of the forest.

The systematic scientific study of the Khibiny Mountain massif, which began in the 1920s, is also closely linked with the name of the Soviet academician Alexander Fersman. He paid much attention to local place names, placing Sámi toponyms on the map of Khibiny. He also paid tribute to his predecessors and named several places in honour of members of Ramsay's expedition: Ramsay pass, Petrelius pass, the Gakman and Petrelius rivers and Chilman mountain. (Gakman [Victor Axel Hackman] was the expedition's petrographer, Alfred Gustav Petrelius was its surveyor and Oswald Chilman was the botanist.)

In subsequent years, researchers of the Faculty of Geography of MSU and the Institute of Geography of the Russian Academy of Sciences, who conducted studies at KESS, repeatedly referred to the materials of Ramsay's expedition. In particular, they used photographs of the Khibiny landscapes of different high-altitude zones, which permitted the analysis of changes in plant communities attributed to climate change in the 20th century (Vaschalova, Kremenetski, & Sulerzhitsky, 1999).

Rapid socio-economic development of the region followed soon, centred around the extraction and processing of apatite. Great reserves of this mineral, used especially for producing fertilisers, were discovered in the Khibiny Mountains in the 1920s by expeditions under the leadership of Fersman. This attracted the attention of scientists and creative intellectuals to the region. In 1930, the Kola Science base of the USSR Academy of Sciences (now the Kola Scientific Centre of the Russian Academy of Sciences) was created on the shore of lake Maliy Vud'yavr. It was called "Tietta" (Sámi for knowledge or science). Many artists worked in Khibiny at the time, amongst them Petr Konchalovsky and Vitold Byalynitsky-Birulya, both masters of Russian and Soviet painting of the early 20th century. Pictures of the pre-war and post-war years are an interesting source of information about the landscapes, now changed by economic activity. The station continues to collect a gallery of Khibiny landscapes from different years.

Rapid development of KESS, from 1948 to 1985

At first, KESS was located in a single-storey building in a now nonexistent settlement near the Yuksporr plateau on the bank of the Yuksporryok River (Fig. 3). Only a few employees could be accommodated in this building. The equipment was stored in the adjacent sheds. Eventually, it became possible to take over another old single-storey hut which had several small rooms along a corridor, heated by stoves.

Konstantin Zvorykin, a young scientist from MSU, was the first director of KESS. The educational and scientific functions of the station have always been inseparable from one another. Results of the research work were not only theoretical but also applied. The scientific programme of KESS was for many years aimed at protection of the city, e.g. snow avalanches and other dangerous nival-glacial processes had to be considered when constructing mines and roads. Some types of research were carried out for the Joint Stock Company "Apatit", which extracted and processed apatite ore. Throughout the 20th century, "Apatit" supported the development of KESS. Close cooperation with the company, which increased ore production in the 1950s-1970s, provided opportunities for active research for Russian scientists. The resulting studies were mainly focused on the estimation of avalanche danger rate in industrial areas, and on mitigation. This research extended theoretical and practical knowledge in engineering glaciology, avalanche and mudflow studies and palaeogeography, as well as developing geobotanical and geomorphological indicators of hazardous processes.

The scientific team of the station began to take shape in the 1950s. Outstanding Soviet geographers worked here at various times, including Konstantin Gromov, Veniamin Perov, Vasiliy Kryuchkov, Kira Ryabzeva, Viktor Puzanov, Innokentiy Tichomirov, Nadezda Chepurko and Andrey Gedymin. Their technical staff were students



Fig. 3. The first building of KESS of MSU's Faculty of Geography (photo by an unknown author from KESS archive). This settlement near the Yuksporr plateau no longer exists.

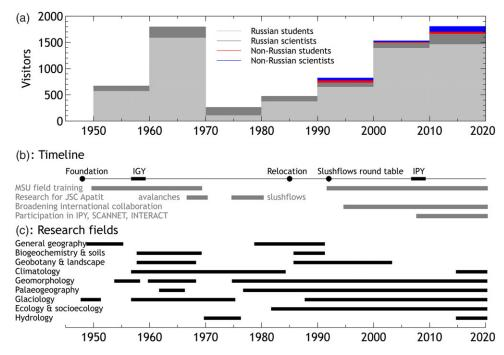


Fig. 4. (a) Numbers of visitors to the KESS field station, by decade, from the 1950s to the 2010s. The category "Russian scientists" includes scientists from both MSU and elsewhere in Russia and "Russian students" includes school children. (b) Timeline of the history of KESS. (c) Summary of research activity in different fields.

who stayed at KESS after the completion of their field training. Some of the students later became famous scientists, including Alexander Krenke (climatology), Valentina Kravtsova (cartography and remote sensing) and Nikolay Karpov (geomorphology).

From 1957 to 1959, KESS was one of the focal points for implementing the International Geophysical Year of 1957–1958. [Fig. 4(b) presents a timeline of the history of the station.] The entire station staff took part in IGY activities. The mission of the IGY expedition included the study of snow cover, summer snowfields, snow avalanches, slushflows and nival processes. During that period, Veniamin Perov discovered the existence of relict small forms of glaciation in the Khibiny Mountains (Perov, 1978). Konstantin Gromov studied the temperature and humidity regime of soils in mountainous regions within the Arctic Circle, creating a new measuring instrument and developing a method of surveying soil moisture taking into account the diversity of mountain slopes and valley floors (Gromov, 1962).

The 1950s–1970s were the intellectual heyday of KESS. Geobotanical, geomorphological, climatological and glaciological studies were conducted at the station (Fig. 4(c)). Every year, 150 MSU students took part in field training (Fig. 4(a)). But living conditions were difficult. People lived in rickety old barracks, in which the walls were frozen. It was necessary to burn a great deal of wood for heating. People themselves sawed and chopped dozens of cubic



Fig. 5. Students of the 1950s (photo by an unknown author from KESS archive).

metres of firewood. "Aunt Zina", a war veteran, was the driver of an old GAZ truck with a petrol engine, more of an antique exhibit than a means of transportation (Fig. 5).

The station had not only technical but also scientific staff. The complex stationary and field route-based research included glaciogeomorphological, meteorological and climatic, soil-geochemical and botanical studies. In addition to these, Veniamin Perov studied permafrost processes in detail (Perov, 1978), as well as modern and relict forms of permafrost. Vladimir Puzanov experimentally studied physical processes in the snowpack such as evaporation and melting, and developed methods for quantifying the changes occurring in snow in time and space using direct and proxy indicators (Puzanov, 1960). Vasily Kryuchkov analysed a set of factors that determine the position of the upper limit of tree growth on slopes of different steepness, exposure and moisture (Kryuchkov, 1960). Nadezhda Chepurko studied the structure and annual balance of biomass in the forests of the Khibiny Mountains and described the biogeochemistry of the mountain forest belt landscapes. Vera Zhuchkova made the first landscape map of Khibiny (Zhuchkova, 1972).

In the early years, the Joint Stock Company "Apatit" asked the Faculty of Geography to assess the avalanche hazard and to improve methods for forecasting avalanches and protecting industrial areas (Fig. 4(b)). Field research to establish the boundaries of avalanche zones was led by the geomorphologist Sergey Myagkov (Myagkov, 1967). He developed geomorphological methods for determining the boundaries of avalanche hazard areas of different age and compiled a map of the avalanches of the Khibiny industrial zone at a scale of 1:10000. Vitold Okolov carried out research on the role of turbulent heat and moisture exchange in the process of snowmelt. These results were unique in the Soviet Union (Okolov, 1967). Mikhail Laptev and Nadezda Lapteva carried out observations of the physical and mechanical properties of snow (Fig. 6). Methods for estimating the impact force of avalanches and the runout zones were developed jointly with the Institute of Mechanics of MSU (Savelyev, Laptev, & Lapteva, 1967).

The optimistic mood of the decade following the Second World War, which affected the whole country, manifested itself in various forms. Employees and students who worked at the station, despite everyday difficulties (old houses, stove heating, etc.), found time for creative activities. For the 10th anniversary of the station, they designed commemorative badges and a logo for official papers. They wrote lyrical songs about fieldwork, which are still sung on camping trips. Art students came for *plein air* sessions and described the hard work of local scientists in a friendly cartoon (Fig. 7).

In the late 1960s, the building of the hostel fell into disrepair, and field training of first-year Geography students took place at KESS for the last time in 1969. At the same time, the Faculty of Geography established new field stations elsewhere. Despite difficulties with accommodation, the station continued to operate through enthusiasm and to respond to the requests of different universities to accept small groups of students and teachers for field training in the Arctic. The station received specialists from various institutes as well as student winter expeditions of the Faculty of Geography. In these years, glaciologists Valentin Akkuratov, Kirill Voytkovsky, Semyon Fleyshman, Valentin Sapunov and Veniamin Perov worked at the station. Under their guidance, conditions for the formation of slushflows and debris flows were studied, and types of protective dams with diversion channels were designed (Perov, 1978, 1998; Perov, Turmanina, & Akifeva, 1977).

Systematic multiyear observations of snow cover at a fixed location were begun at this time, and continue to this day (Fig. 8). A map of slushflow basins in the Khibiny Mountain was compiled, methods for estimating snow cover depth on the mountain slopes were developed and the history of periods of high slushflow activity was reconstructed (Bozinsky et. al., 2001).

Slushflows were the subject of the exclusive attention of the station's scientific personnel and staff of the Geography Department during the second half of the 1970s. Protection against the damaging effects of slushflows had become particularly relevant in the new industrial sites of the "Apatit" company. Valentin Sapunov was the head of the station from 1974. Every year till 2000, he organised fieldwork to study the slushflows in Khibiny. An international round table on slushflows was organised at KESS in 1992 by the station team and their colleagues from the MSU laboratory on snow avalanches and debris flows, and experts from Norway and the USA took part (Perov, 1998). The event



Fig. 6. Study of snow properties in the 1960s (photo by an unknown author from KESS archive).



Fig. 7. A cartoon from the 1950s showing a fieldworker at the Khibiny Geographical Station (written at the base of the picture, and as an abbreviation "XTC" on their clothes), sweating under a heavy globe of "GEOGRAPHY" on their back, with the Moscow University buildings in the background (collective art of MSU students).

(Fig. 4(b)) confirmed the significant scientific contribution of Russia and KESS to the long-term field and experimental study of the nature of slushflow hazard in circumpolar regions and high mountains.

From the late 1970s to the early 1980s, investigations of the palaeogeography of the Khibiny Mountains (climate and avalanche activity), and landscape mapping, were carried out at a new scientific level. A new direction emerged, the study of slope processes in human-made ground (including industrial spoil heaps). MSU staff working at the station, including Tatiana Krasovskaya, took part in the AMAP studies on bioindicators of pollution (AMAP, 1997), environment impact assessment guidelines for the polar regions, and field studies of snow cover pollution in collaboration with Martin-Luther University in Halle, Germany.

Relocation in 1985 and continuation of scientific work despite the economic crisis of the 1990s

In 1985, the station was moved 2 km west, into buildings closer to the city of Kirovsk (Fig. 9), because the industrial zone of the "Apatit" company had expanded. The staff left the old station with sadness. So much effort had been spent on making it liveable. But the new buildings had hot water and plumbing, which seemed miraculous. After radical refurbishment, the living conditions were much improved. The station began a new life. Teachers and students quickly appreciated the improvement of conditions. Summer training and scientific research were resumed. At the end of the 1980s, the last major contractual work was carried out for JSC "Apatit", to provide a comprehensive assessment and forecast for the Kirovsk–Apatity region, encompassing both the natural and socio-economic spheres.

In the 1980s, the staff of the Faculty of Geography of MSU began to use KESS for a wide range of studies concerning environmental protection, environmental management and sustainable development (Fig. 4(c)). In the 1990s, the station began collaborative work with specialists from the Kola Scientific Centre of the Russian Academy of Sciences, as well as with overseas researchers (Rees, Golubeva, & Williams, 1998).

At the same time, a new scientific trend emerged in the KESS: geoecological research. It was started by well-known researchers of the polar regions, Tatiana Krasovskaya and Alexander Evseev (Krasovskaya, Kirk, & Voinov, 2004; Krasovskaya, Vilchek, & Tsyban, 1996). They made a major contribution to the resumption of student field training at the Khibiny station in the early 1990s, and attracted foreign students from Germany, Finland, Great Britain and the USA.



Fig. 8. Study of a snow pit, with V. Sapunov inside it, in the 1980s (photo by an unknown author from KESS archives).



Fig. 9. The current staff building of KESS near the town of Kirovsk (photo by S.K. Konyaev).

In the 1990s, when Russia experienced an economic collapse, many research institutions were closed. But thanks to the courage, patience and perseverance of the station's director Valentin Sapunov and his family, the station went safely through the trying times. Sapunov created an experimental tray to study slushflows, and determined the critical water saturation of snow on different slopes. In addition, he conducted regular meteorological observations, observation of snow covers and annual snow surveys in the basins of the emergence of slushflows. Some contribution to the resilience of the station during this period was made by the establishment of a new bilateral research area in which methods of satellite remote sensing were applied to geoecological questions. This field was established in 1992 as a collaboration between the Geography Faculty of MSU, and the Scott Polar Research Institute of the University of Cambridge, and in expanded and modified form, it continues to the present day (Hofgaard et al. 2010; Kapitsa & Rees (eds.) 2003; Kapitsa et al. 2005; Rees, Golubeva, & Williams, 1998; Rees & Kapitsa 1994; Rees & Williams, 1997; Rees, Golubeva, & Williams, 1998; Rees & Kapitsa 1994; Rees & Williams, 1997; Shipigina & Rees, 2012). The Khibiny station was, and continues to be, central to this research.

The risk to research activity in the Russian Arctic during the Russian economic crisis, and on the other hand, the potential for international involvement in such activity, was recognised at the international level and resulted in the formation in 1993 of the International Science Initiative in the Russian Arctic (ISIRA), under the aegis of the International Arctic Science Committee (IASC). (https://iasc.info/isira) The history of KESS during this time is thus in accord with the aims of ISIRA.

New development since 2000 and international collaboration

In 2000, Sergey Konyaev, a graduate of the Faculty of Geography, became the new director. Young and energetic, he breathed new life into the station, but retained the old traditions. The team received fresh staff, the material basis was strengthened and special attention was paid to improving the living conditions for teachers and students.

Currently, KESS has an automatic weather station, and studies of nival-glacial processes continue (Figs. 10 and 11). These focus on the dynamics of small forms of glaciation, snow cover monitoring, mapping of avalanche parameters, assessing avalanche risk, modelling snow cover stability on the slopes (Shnyparkov et al., 2012; Vikulina 2006, 2008).

About 100 students and teachers from MSU visit KESS every summer for field training (Fig. 12). Expeditions of the Student Scientific Society visit every winter (Fig. 13). Many students visit the station after their third and fourth years of study for individual research work and writing their theses. Often, students from universities of Germany, Finland, the United Kingdom and the USA visit for study tours.

The current generation of station scientists collaborates with colleagues from the Faculty of Geography of the MSU to develop research on sustainable development and the evolution of the Khibiny natural environment, including treeline change, under conditions of global warming and expanding technogenic impact (Krasovskaya & Kislov, 2003; Kravtsova & Loshkareva, 2013; Kravtsova, Tutubalina, & Hofgaard, 2012; Mathisen, Mikheeva, Tutubalina, Aune, & Hofgaard, 2014). During the mid-2000s, the station became an important focus of international research as part of the International Polar Year, providing logistical support for the Russian–Norwegian "Benefits" project that formed part of the "PPS Arctic" research consortium that engaged in circumarctic treeline research. (http://ppsarctic.nina.no/)

The scientific work of the station's staff and the faculty, in addition to the traditional glaciological, landscape and geoecological research, now has another important focus: scientific and organisational support for the development of Khibiny as a recreational area. KESS was instrumental in the creation of the Khibiny National Park, which officially came into existence in 2018.

Nowadays, the station has navigated towards the enlargement and strengthening of international collaboration as one of the most important facilitators of understanding of the Arctic region and its holistic environmental picture. In 2009, KESS joined the SCANNET network (Scandinavian/North European Network of Terrestrial Field Bases; Figure 4(b)). SCANNET was originally a network of field site leaders, research station managers and user groups who were collaborating to improve comparative observations and access to information on environmental change in the north (Bayfield, Brooker, & Turner, 2005). In 2011, SCANNET developed into the large international multi-partner project INTERACT (International Network for Terrestrial Research and Monitoring in the Arctic, https://eu-interact.org/field-sites/khibiny-educationaland-scientific-station/), which has now enlarged into a circumarctic network of 86 terrestrial field stations in northern Europe, Russia, USA, Canada, Greenland, Iceland, the Faroe Islands and the United Kingdom as well as stations in northern alpine areas. By becoming part of such a large network from the very beginning, KESS had a great opportunity to develop new and strengthen long-standing scientific partnerships. Within almost a decade of involvement, KESS has hosted a large number of research groups from the UK, Italy, Sweden, Slovenia, Finland, Norway and many other countries; has helped to organise field research in the "virtual" mode by recruiting students and station staff for field experiments and work carried out autonomously. This approach has also helped to foster outreach activities at the station and to ensure the continuity of Arctic research and expertise through the engagement of students and young scientists. The diversity of disciplines and topics presented during the visits of INTERACT research groups to KESS ranges from snow sciences to vegetation studies. Such activities and studies as measurements of snowpack changes, investigation of the baseline conditions and Arctic mining impacts under climatic change, a global litter decomposition study and research on Arctic plant success, including deglaciation patterns on the Kola Peninsula and the role of deadwood for biodiversity and carbon storage, dynamics of the treeline and changes of northern forests in the context of climate change, have all been conducted at the station and in its vicinity within the last 10 years. The station participated extensively in the INTERACT I (7 projects, with investigators from Austria, Finland and the United Kingdom) and INTERACT II (10 projects, with investigators from Austria, China, Denmark, Finland, France, Italy, Sweden and the United Kingdom) projects and is looking forward to future collaborative opportunities within the third phase of the project (INTERACT III: 2020–2024, 17 projects accepted). Since 2018, the station hosted field teams of the Russo-British project "Multiplatform remote sensing of the impact of climate change on northern forests of Russia", which unites five Russian and British academic institutions investigating northern forest change since the year 2000 at multiple spatial scales (ground-based, drone-based, satellite-based regional and all-Russian scales). Another activity, connected to this project, has been the installation of four modern weather stations at a mountain slope in the nearby Polar-Alpine Botanic Garden, organised by Dr Gareth Marshall of the British Antarctic Survey. Through data-sharing agreements this increases the richness of meteorological data available to researchers of the region.

In 2015, the scientific scope of the station was further extended to include socio-economic studies of the area. This built on the historical partnership between the station and JSC "Apatit", which is also the local planning authority. In this regard, the scientific staff of the station, in cooperation with the Kola Science Centre of the



Fig. 10. Snow studies at the station in 2004 (photo by S.K. Konyaev).




Fig. 11. Field description of an avalanche on 23 March 23 2006 (photos by M.A. Vikulina and Yu. G. Seliverstov).

Russian Academy of Sciences, took part in studies of sustainable development of local resource communities in order to identify ways to diversify their economies from their existing high dependency on resource extraction (Sellheim, Zaika, & Kelman, 2019). This research is ongoing.

In the periods from August of any given year to May of the following year, within the framework of INTERACT and other international projects, KESS can accept up to 50 foreign researchers and/or students at a time. In June and July, the admission of researchers is limited to only three-five people



Fig. 12. Each year about 100 students go through summer field training (photo by an unknown author from KESS archives).



Fig. 13. Students in a winter expedition (photo by S.K. Konyaev).

because in this period, the station is reserved for summer training of MSU students. But at this time, the station canteen is in operation, and for groups of more than 15 people, it can be opened at any time of year. Separate apartments with their own kitchens are available for residents of the station. There is also a hostel with shared facilities. The station can assist with vehicle rental and other logistical arrangements. It is also possible to conduct virtual or distant research. For example, regular observations of snow cover or vegetation can be carried out by station staff or students of the Faculty of Geography. In addition, it is possible to collect samples and obtain meteorological data. Such tasks can be carried out under specific agreements or contracts. The station can be contacted at khibiny_msu@mail.ru.

Conclusions

The KESS has evolved, over the 72 years of its existence, from a relatively small but dedicated facility with a strongly practical and local focus, into an internationally connected resource capable of supporting a wide range of research activities. Its long history of combining educational and research activities renders it practically unique amongst arctic field stations. The staff of the KESS, in collaboration with colleagues from the Geography Department of M.V Lomonosov MSU, are working to ensure that the results of studies accumulated at the Khibiny station over the past decades are preserved and available for subsequent use by all interested researchers, including international cooperations. This maintains the spirit of mutual respect and continuity, which has marked the study of Khibiny for over a century.

Acknowledgements. The writing of this review article has been supported by the Russian–British project "Multiplatform remote sensing of the impact of climate change on northern forests of Russia", which is a project of the Institutional Links Programme, funded by the British Council (Grant no. 352397111) and the Ministry of Science and Higher Education of the Russian Federation (project RFMEFI61618X0099).

References

- AMAP (1997). Arctic Pollution Issues: A State of the Arctic Environment Report. Oslo, Norway: Arctic monitoring and Assessment Programme (AMAP), xii+188 pp.
- Bayfield, N., Brooker R., & Turner L. (2005). Some lessons from the ECN, GLORIA and SCANNET networks for international environmental monitoring. In D. B. A. Thompson, M. F. Price, & C. A. Galbraith (Eds.), *Mountains of Northern Europe: Conservation, Management, People and Nature* (p. 381). Edinburgh: TSO Scotland.
- Bozinsky, A. N., Evteev, A. O., Myagkov, C. M., Perov S. M., Sapunov V. N., Sapunova, G. G., & Freydlin, V. S. (2001). Vodosnezhnye potoki Hibin [Slushflows of Khibiny Mountains]. Moscow: MSU, 167 p. [In Russian].
- Doncheva, A. V., & Kalutskov, V. N. (1977). Prediction of the environmental impact of mining and metallurgical production in the Tayga zone (with reference to the copper-nickel complexes of Monchegorsk and Sudbury). Soviet Geography, 18(4), 223–229. doi: 10.1080/00385417.1977.10640170
- Gromov, K. M. (1962). Itogi raboty Hibinskoj ehkspedicii geograficheskogo fakul'teta MGU po programme MGG. [Totals of operation of the Hibiny expedition of geographical faculty of MSU according to the MGG program]. *Materialy Glyatsiologicheskikh Issledovanii [Data on Glaciological Studies]*, 4, 66–71 [In Russian].
- Hofgaard, A., Rees, G., Tømmervik, H., Tutubalina, O., Golubeva, E., Lukina, N., ... Kharuk, V. (2010). Role of disturbed vegetation in mapping the boreal zone in Northern Eurasia. *Applied Vegetation Science*, *13*, 460–472.
- Kapitsa, A. P, Golubeva, E. I., Kravtsova, V. I., Krasnushkin, A. V., Lurie, I. K., Malyshev, B. V., Rees, W. G., & Tututablina, O. V. (2005). Monitoring of the state of Northern ecosystems. *Proc. Russian Academy of Sciences* [Geographical Series], 2, 82–91.
- Kapitsa, A. P. & Rees, W. G. (eds) (2003). Ekologiya severa: distantsionnye metody izuchenniya narushennykh ekosistem – na primere Kol'skogo Poluostrova [Ecology of the North: Remote Sensing of ecosystem disturbance – case study of Kola Peninsula]. Moscow: Scientific World (246 p).
- Kozlov, M. V., Haukioja, E., Bakhtiarov, A. V., & Stroganov, D. N. (1995). Heavy metals in birch leaves around a nickel-copper smelter at Monchegorsk, northwestern Russia. *Environmental Pollution*, 90(3), 291– 299. doi: 10.1016/0269-7491(95)00027-O
- Krasovskaya, T. M., Kirk, E., & Voinov, A. (2004). Understanding human and ecosystem dynamics in the Kola Arctic: a participatory integrated study. *Arctic*, 57, 375–388.
- Krasovskaya, T. & Kislov, A. (2003) Tree-line response to climatic changes and technogenic impact in the Kola subarctic. *Geo-Öko*, 24, 311–319.
- Krasovskaya, T. M., Vilchek, G., & Tsyban, A. (1996). The environment in the Russian Arctic: status report. *Polar Geography*, 1, 20–43.

- Kravtsova, V. I. & Loshkareva, A. R. (2013). Dynamics of vegetation in the tundra-taiga ecotone on the Kola Peninsula depending on climate fluctuations. *Russian Journal of Ecology*, 4(44), 275–283.
- Kravtsova, V. I., Tutubalina, O.V., & Hofgaard, A. (2012). Aerospace mapping of the status and position of northern forest limit. *Geography, Environment, Sustainability*, 3(5), 28–47.
- Kryuchkov, V. V. (1960). Faktory, opredelyayushchie verhnie predely rastitel'nyh poyasov v Hibinskih gorah [The factors defining upper limits of vegetable belts in Khibiny mountains.]. *Trudy Hibinskoj geograficheskoj stancii* [Works of Khibiny Educational and Scientific Station]. Moscow: MSU, №1, pp. 174–214 [In Russian].
- Kryuchkov, V. V. (1987). Sever na grani tyaseteletiiy [North at the turn of the millennium]. Moscow: Mysl', 268 p.
- Mathisen, I. E., Mikheeva, A., Tutubalina, O. V., Aune, S., & Hofgaard, A. (2014) Fifty years of tree line change in the Khibiny mountains, Russia: advantages of combined remote sensing and dendroecological approaches. *Applied Vegetation Science*, *17*(1), 6–16.
- von Middendorff, A. (1840). Bericht über einen Abstecher durch das Innere von Lappland, während der Sommer-expedition, im Jahre 1840. Beiträge zur Kenntniss des Russischen Reiches XI, 139.
- Myagkov, S. M. (1967). Akkumulyativnye lavinnye formy rel'efa v Hibinah i puti ispol'zovaniya ih harakteristik dlya opredeleniya granic lavinoopasnyh zon. [Accumulative avalanche forms of a relief in Khibiny Mountains and a way of use of their characteristics for delimitation of avalanche zones]. Sneg i laviny Hibin [Snow and avalanches of Khibiny Mountains]. Moscow: MSU, pp. 15–96 [in Russian].
- Myagkov, S. M. (ed.) (1986). Prirodnye usloviya Khibinskogo uchebnogo poligona^ unchebnoe posobie po prakticam studentov-geografov v Khibinakh [Natural environment of the Khibiny study polygon: manual for field training of Geography students in Khibiny. Moscow: MSU, 194 p. [in Russian]
- Okolov, V. F. (1967) Rol' radiacionnogo balansa i turbulentnogo obmena v processe snegotayaniya v Hibinskih gorah [Role of radiation balance and turbulent exchange in the course of snowmelt in Khibiny mountains]. Sneg i laviny Hibin [Snow and avalanches of Khibiny Mountains]. Moscow: MSU, pp. 138–193.
- Perov, V. F. (1978). Modern exogenous processes in mountainous territories of USSR. Arctic, Antarctic, and Alpine Research, 2(10), 345–346.
- Perov, V. F. (1998). Slushflows: basic properties and spreading. Publikasjon Norges Geotekniske Institutt, 203, 203–209.
- Perov, V. F., Turmanina, I., & Akifeva, K.V. (1977). Indications of Avalanches and Mudflow by dendrochronology. In J. Fletcher, & W. Linnard (Eds.), *Russian papers on dendrochronology and dendroclimatology 1962, 1968,* 1970, 1972 (pp. 49–51). Oxford: Research Laboratory for Archaeology and History of Art, Oxford University.
- Puzanov, V. P. (1960). K voprosu ob usloviyah protekaniya processa rezhelyacii v snezhnom pokrove [To a question of conditions of course of process of refreezing in snow cover]. Trudy Hibinskoj geograficheskoj stancii [Works of Khibiny Educational and Scientific Station]. Moscow: MSU, №1, pp. 97–104 [In Russian].
- Rabot, C. (1889–1891). Exploration dans la Laponie russe (1884–1885) ou presqu'ile de Kola. Bulletin de la Societe de Geographie (a Paris). Tome 132, pp 457-547; pp 371-416; pp 49-102. Paris.
- Ramsay, W. (1898). Über die geologische Entwicklung der Halbinsel Kola in der Quartärzeit. *Fennia*, 16, 1.
- Rees, W. G., Golubeva, E.I., & Williams, M. (1998). Are vegetation indices useful in the Arctic? *Polar Record*, 34, 333–336.
- Rees, W. G., & Kapitsa, A. P. (1994). Industrial pollution in the Kol'skiy Poluostrov, Russia. *Polar Record*, 30, 181–188.
- Rees, W. G., & Williams, M. (1997). Monitoring changes in land cover induced by atmospheric pollution in the Kola Peninsula, Russia, using LANDSAT MSS data. International Journal of Remote Sensing, 18, 1703–1723.
- Savelyev, B.A., Laptev, M. N., & Lapteva, N. I. (1967). Stroenie, sostav, fizikomekhanicheskie svojstva snega v Hibinah i ih izmeneniya v processe metamorfizma [The structure, composition, and physicomechanical properties of snow in Khibiny Mountains and their changes in the metamorphic process.]. *Sneg i laviny Hibin [Snow and avalanches of Khibiny Mountains]*. Moscow: MSU, pp. 240–257 [in Russian].

- Sellheim N., Zaika, Y. V., & Kelman, I. (2019). Arctic Triumph: Northern Innovation and Persistence. Cham, Switzerland: Springer Nature, 206 p.
- Shipigina, E. & Rees, W.G. (2012). Analysis of human impact on boreal vegetation around Monchegorsk, Kola Peninsula, using an automated remote sensing technique. *Polar Record*, 48, 94–106.
- Shirokshin, N. V. (1835). Geognosticheskiy obzor beregov Kandalakshskoy guby i Belogo morya do g. Kemi v Arkhangelskoy gubernii [Geognostic survey of the shores of Kandalaksha Bay and the White Sea to the city of Kem in the Arkhangelsk Region.]. *Gornyi Journal*, 1(3) [In Russian].
- Shnyparkov, A. L., Fuchs, S., Sokratov, S. A., Koltermann, K. P., Seliverstov, Yu, G., & Vikulina, M. A. (2012). Theory and practice of individual snow avalanche risk assessment in the Russian Arctic. *Geography, Environment, Sustainability*, 3(5), 64–81. https://ges.rgo.ru/jour/article/view/170
- Vaschalova, T., Kremenetski, K., & Sulerzhitsky, L. (1999). The Holocene vegetation history of the Khibiny mountains: implications for the post-glacial

expansion of spruce and alder on the Kola Peninsula, northwestern Russia. *Journal of Quaternary Science*, 1(14), 29–43.

- Vikulina, M. A. (2006). Modelirovanie neustojchivyh sostoyanij snega na sklone s ispol'zovaniem GIS-tekhnologij [Simulation of unstable statuses of snow on a slope with use of GIS-technologies]. Led I sneg [Ice and snow]. Moscow, №101, pp. 55–60 [in Russian].
- Vikulina, M. A. (2008) Estimation and mapping of avalanche activity, hazard and risk of Khibiny Mountains (Russia) with application of GIS-technologies. *Proceedings of international conference. Sustainable development of territories: GIS theory and practice.* 3, pp. 626–636. https://yadi.sk/i/sg8KUBD13GUt90
- Zhuchkova, V. K. (1972). Landshaftnaya karta Hibinskogo gornogo massiva [Landscape map of the Khibiny mountains]. Landshaftnoe kartografirovanie i fiziko-geograficheskoe rajonirovanie gornyh oblastej [Landscape mapping and physiographic division into districts of mountain areas]. Moscow: MSU [in Russian].