Antarctic Science 34(2), 172–179 (2022) © The Author(s), 2022. Published by Cambridge University Press on behalf of Antarctic Science Ltd. This is an Open Access article, distributed under the terms of the Creative Commons Attribution licence (http:// creativecommons.org/licenses/by/4.0/), which permits unrestricted re-use, distribution and reproduction, provided the original article is properly cited.



doi:10.1017/S0954102022000013

# Schroeder Hill, central Transantarctic Mountains, Antarctica: Triassic stratigraphy and Sirius Group glacigenic deposits

# DAVID H. ELLIOT D and JAMES W. COLLINSON

Byrd Polar and Climate Research Center and School of Earth Sciences, Ohio State University, Columbus, OH 43214, USA elliot.1@osu.edu

**Abstract:** The geology of the Schroeder Hill region near the head of the Shackleton Glacier, central Transantarctic Mountains, consists of Triassic Fremouw Formation and overlying Falla Formation strata intruded by Jurassic Ferrar Dolerite sills. At 'Alfie's Elbow', south-east of Schroeder Hill, upper Fremouw strata are overlain by Upper Cenozoic Sirius Group deposits. These upper Fremouw beds differ from all other examined upper Fremouw strata in the Shackleton Glacier region in being carbonaceous. Quartz-pebble conglomerate characterizes the basal Falla beds, emphasizing a change in provenance. Sirius Group beds occur as a stratigraphic succession draped on modern topography and as structureless sand wedged in modern microtopography. Fremouw beds locally are arched with the fold axis approximately parallel to regional normal faulting related to the uplift and formation of the Transantarctic Mountains.

Received 23 August 2021, accepted 2 January 2022

Keywords: Cenozoic, Falla, Fremouw, Shackleton Glacier, structure

## Introduction

The overall geology of the central Transantarctic Mountains is well established (e.g. Barrett 1991, Elliot 2013, Goodge 2020). There are, however, numerous outcrops that either have not been investigated or have only been cursorily examined, sometimes with the thought that a later expedition would enable a thorough investigation. This paper discusses a case of the latter at Schroeder Hill, near the head of the Shackleton Glacier (Figs 1 & 2), which has been only briefly examined. It was first visited in the 1970-1971 field season by Collinson & Elliot (1984), who reported the occurrence of Triassic strata, and subsequently by several investigators during the 1995-1996 field season and again briefly in the 2007-2008 field season. The Victoria Group beds exposed at Schroeder Hill belong to the Triassic Fremouw and Falla formations, which are intruded by Lower Jurassic Ferrar Dolerite sills. Surficial deposits consist of weakly lithified sandy sediments that are assigned to the pre-mid-Miocene glacigenic Sirius Group (Barrett 2013) and unconsolidated post-Miocene moraines related to current glacial drainage.

The objective of this short paper is to record the local Triassic stratigraphy, the apparent deformation of Fremouw Formation strata and the occurrence of Sirius Group beds. Comparisons are made with correlative strata in the upper Shackleton Glacier region and at Otway Massif. Structural data are noted in the context of the Cenozoic uplift of the Transantarctic Mountains.

#### Geology of the Shackleton Glacier region

Pre-Devonian basement rocks (Fig. 3) consist of metasedimentary and metavolcanic rocks of Precambrian to Early Palaeozoic age intruded by Cambrian to Lower Ordovician granitoids of the Ross Orogenic Belt (Goodge 2020). In pre-Devonian time, the Ross Orogen was eroded extensively to form the Kukri Erosion Surface. On that surface unfossiliferous sandstones were deposited, now represented by thin successions at scattered outcrops (Coates 1985, Isbell 1999). These beds are stratigraphically correlative with the Devonian Taylor Group of southern Victoria Land (Bradshaw 2013). A pre-Permian erosion surface (Maya Erosion Surface) was developed across all older rocks, and on this younger surface the Permian-Triassic Victoria Group strata accumulated. The Permian strata comprise the glacigenic Pagoda Formation, the post-glacial shales and fine sandstones of the Mackellar Formation, the deltaic sandstones of the Fairchild Formation and finally the coal-bearing Buckley Formation, which contains a significant detrital volcanic component (Collinson et al. 1994). The overlying Triassic Fremouw fluvial beds are, for the most part, non-carbonaceous, and the sandstones have a lesser volcanic component than the Buckley

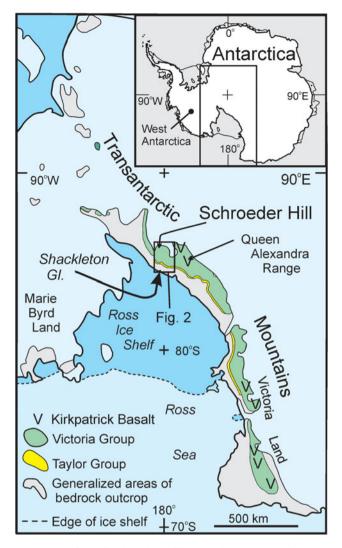


Fig. 1. Location of Schroeder Hill, central Transantarctic Mountains, Antarctica.

Fluvial deposition continued with strata. the accumulation of the Falla Formation, which has minor coal and lacks volcanic detritus (Collinson et al. 1994). The Fremouw and Falla strata are exposed in the upper reaches of the Shackleton Glacier (Fig. 4). Overlying the Falla beds are silicic volcanic beds and sandstones of the Lower Jurassic Hanson Formation (Elliot et al. 2017b). This formation is not present at the head of the Shackleton Glacier, but to the west it is poorly exposed at Otway Massif (Fig. 2). Deposition of the Hanson strata was followed by pyroclastic deposits and flood lavas of the Prebble Formation and Kirkpatrick Basalt (Elliot et al. 2021), which are exposed to the south-west and west in the Grosvenor Mountains and at Otway Massif (Fig. 2) (Elliot et al. 1974). The intrusive equivalent of the basaltic rocks, the Ferrar Dolerite, forms numerous thick sills (commonly 100–200 m thick)

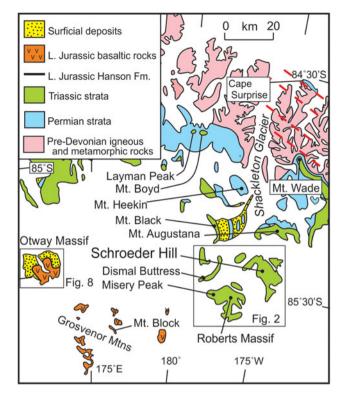


Fig. 2. Geological sketch map of the Shackleton Glacier region. Dashed red lines between Mount Wade and Cape Surprise are the interpreted positions of major faults (Miller *et al.* 2010).

and occasional dikes cutting Victoria Group strata (Elliot & Fleming 2021).

#### Schroeder Hill

A sketch map of the geology of the 'Alfie's Elbow' (unofficial name) region, which lies to the south-east of Schroeder Hill itself, is presented in Fig. 5. It is based on limited field observations and aerial photograph interpretation. The 'Alfie's Elbow' Triassic succession is well exposed and includes several intervals with abundant plant debris. A detailed ~42 m section was documented by Axsmith et al. (2000); the age assigned was late Middle to early Late Triassic, and stratigraphically it was assigned to either the upper Fremouw Formation or the lower Falla Formation. Locally on the dip slope south-west of the 'Alfie's Elbow' ridge, in-place tree stumps are present, which leads to assignment of beds at that locality to the Fremouw Formation. From a lithostratigraphic perspective, the section measured by Axsmith and others belongs to the upper Fremouw Formation because the change to the quartzose Falla Formation occurs higher stratigraphically.

Approximately 3 km north-east of Schroeder Hill (Fig. 4) there is a thick ( $\geq 271$  m) sequence of Fremouw

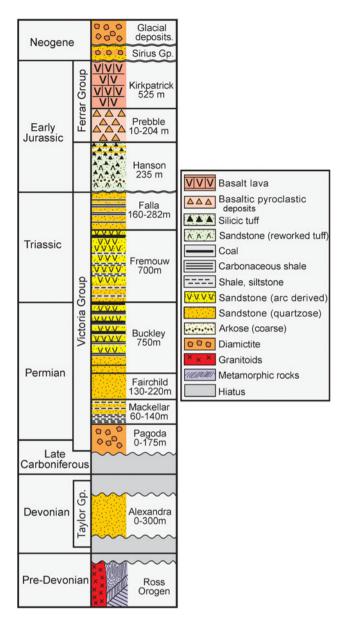


Fig. 3. Simplified stratigraphic column for the central Transantarctic Mountains (Queen Alexandra Range to the Shackleton Glacier region).

strata, although the upper part is poorly exposed (Section 91, Collinson & Elliot 1984). That upper part appears to consist of several cycles of thick sandstones, and their slope-forming aspect suggests that they are volcaniclastic Fremouw strata. To the north-west of Schroeder Hill, the Fremouw beds consist of thick sandstones and intervals of finer-grained beds, which include palaeosols (D.H. Elliot, unpublished data, 2007–2008 field season).

The short section reported in Axsmith *et al.* (2000) is part of a succession > 150 m thick that is well exposed in that immediate region. The abundant carbonaceous beds at 'Alfie's Elbow' (Axsmith *et al.* 2000) are in contrast with the upper Fremouw successions exposed near

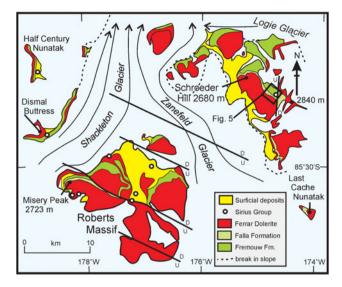


Fig. 4. Geological sketch map of the upper Shackleton Glacier region. Sirius Group localities at Half Century Nunatak, Dismal Buttress and Roberts Massif are from Hambrey *et al.* (2003). Extensive dolerite surfaces at Roberts Massif, at Schroeder Hill and to the south-east have a veneer of surficial debris. 'Alfie's Elbow' is located within the box outlining Fig. 5.

Schroeder Hill and at Mount Augustana (Fig. 2), where they are absent (Collinson & Elliot 1984).

The Falla Formation is exposed south-west of 'Alfie's Elbow' (Fig. 5). It forms the light-coloured sandstones that crop out eastwards towards Pt 2840 (location on Fig. 4) and in scattered outcrops to the south-east as far as Last Cache Nunatak. Quartz-pebble conglomerates on the Fremouw dip slope south-west of 'Alfie's Elbow' are regarded as basal Falla beds, in keeping with a similar lithological transition to pebbly quartzose sandstones at Misery Peak (Collinson & Elliot 1984). Without detailed mapping and section measuring, the Fremouw/Falla contact cannot be adequately defined here. The measured (~100 m thick) but incomplete section of Falla beds, which is capped by a dolerite sill, crops out on a north-east-facing slope and is located south-west of 'Alfie's Elbow' (Fig. 5). It consists largely of quartzose sandstones, some massive, but with finer-grained intervals and rare carbonaceous beds and coal (Fig. 6a). The quartz-pebble conglomerate, apart from pointing to a major provenance change, also suggests the possibility of a disconformity between the Fremouw and Falla beds, as does the significant channelling in the Falla succession at Misery Peak (Collinson & Elliot 1984).

Deposits interpreted as part of the Sirius Group occur in two separate places south-east of 'Alfie's Elbow' (Figs 5 & 7). An unmeasured stratigraphic succession consisting of poorly lithified, fine-grained beds with occasional thin, sandy intervals rests on modern topography (Fig. 7, site 1 & Fig. 8a). At the second

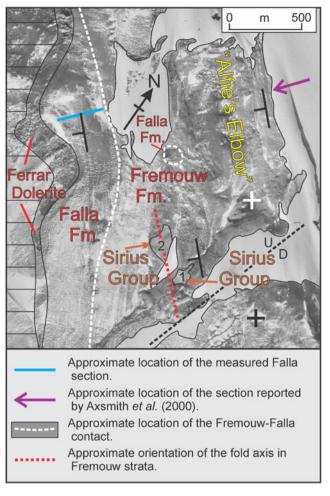
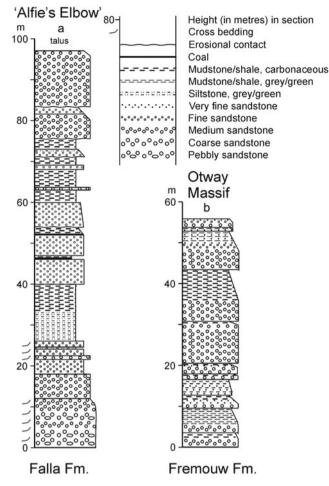


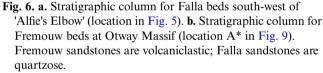
Fig. 5. Geological sketch map of the 'Alfie's Elbow' region of Schroeder Hill. A small remnant of basal Falla beds, in the form of quartz-pebble conglomerate, is inferred on the Fremouw dip slope south-west of 'Alfie's Elbow' and is indicated by the enclosed dashed white line. The heavy dashed black line indicates the location of the inferred fault juxtaposing the Fremouw and Falla beds. The horizontal line pattern to the left of the Ferrar Dolerite sill denotes dolerite overlain by surficial debris. Attitude symbols indicate low dips to the south-south-west. Enlarged from Polar Geospatial Center/USGS aerial photo TMA 788 033 F32(V).

locality (Fig. 7, site 2 & Fig. 8b), pockets of unbedded quartzose sandstone are tucked under resistant Fremouw sandstone ledges. Sirius deposits appear to form a veneer plastered on the Fremouw outcrops north-west of Schroeder Hill itself, and Sirius-like weakly lithified sandstone clasts occur in moraines in that vicinity.

#### Structure

Fremouw beds at 'Alfie's Elbow' have a low south-westerly dip towards the Zaneveld Glacier (attitude measurements are uncertain because of surface disruption, but the regional dip is apparent in the field and on aerial





photographs of the region). The sill forming the ridge crest above the Falla section (Fig. 5) can be traced to the north-west and on the north-west-facing slope below Schroeder Hill dips towards the Zaneveld Glacier. The sill appears to be concordant with Fremouw beds at the north-east end of that slope.

Carbonaceous beds of the Fremouw Formation are gently folded (Fig. 8a). The fold axis is oriented approximately west-north-west to east-south-east. To the east of this outcrop, Fremouw beds are replaced by lightcoloured Falla strata; a north-east to south-west-trending fault, down to the south-east, is inferred to occupy a prominent gulley adjacent to the Sirius localities (Fig. 5).

### Faulting/tectonics

Range-parallel normal faults, down to the north-east, are common in the Shackleton Glacier region, from the mountain front at Cape Surprise to Roberts Massif

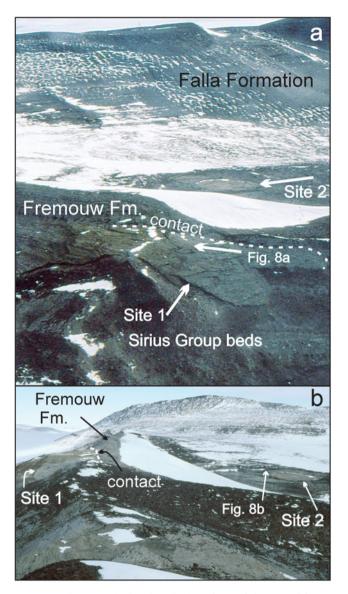


Fig. 7. a. Photograph showing the locations of the two Sirius deposits (see also Fig. 5). View towards the west approximately from the position of the black cross in Fig. 5. b. View towards the south-east from the point marked by a white cross in Fig. 5 of the same two Sirius sediment localities.

(Barrett 1965, LaPrade 1965, McGregor & Wade 1969, Miller *et al.* 2010). Faulting is associated with Cenozoic uplift of the Transantarctic Mountains and crustal stretching in the Ross Sea-Ross Ice Shelf sector of the West Antarctic rift system, which lies between Marie Byrd Land and the Transantarctic Mountains (Fig. 1). Offsets are demonstrated in the pre-Devonian basement rocks by mapping and offset apatite fission-track age profiles (Miller *et al.* 2010), and faults have been inferred by stratigraphic offsets (LaPrade 1965) from south of Mount Butters to Roberts Massif, with an overall west-north-west to east-south-east strike of ~125°. Most faults documented


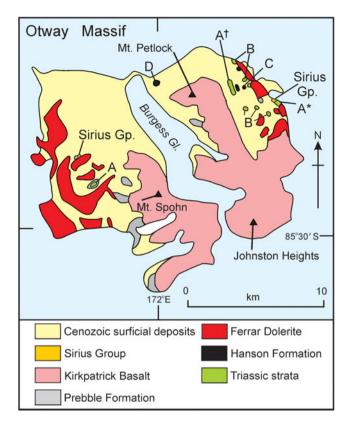


Fig. 8. a. Closer view of gently folded Fremouw beds in contact with Sirius strata. The white dashed line marks the contact. The black dashed line marks bedding in Sirius strata. The direction of the view is indicated in Fig. 7a. b. Pale-coloured Sirius Group sand wedged under dipping Fremouw strata located at the south-east edge. This is the south-east edge of Sirius Site 1 in Fig. 5. The direction of view is indicated on Fig. 7b.

by stratigraphic offsets and interpretation of the fission track data suggest simple back-rotated fault blocks, except for the Mount Heekin region, which was interpreted by LaPrade (1965) to form a graben, flanked to the north-north-east by a narrow horst.

The south-westerly dip of the Triassic strata at 'Alfie's Elbow', perpendicular to the trend of major faults, is similar to the apparent dip of Triassic strata at Mount Black, Roberts Massif and Everett Nunatak (measured or inferred from aerial photograph interpretation and assuming overall sill intrusion parallel to bedding). The dipping strata at 'Alfie's Elbow' are therefore interpreted as another fault block bounded to the north-north-east by a fault along the Logie Glacier and to the south-south-west by a fault along the Zaneveld Glacier. A previously undocumented fault (from aerial photograph interpretation), also down to the north-north-east, is located in the southern part of Roberts Massif.



**Fig. 9.** Location map for Otway Massif. Site A: Fremouw Formation megaclasts; Site A\*: location of the Fremouw Formation section illustrated in Fig. 6; site A<sup>†</sup>: see text; sites labelled B: Falla Formation megaclasts; Site C: possible Hanson Formation outcrop; Site D: Hanson Formation strata. Map modified from Elliot & Hanson (2001).

Documented faults extend inland from the Cape Surprise fault (Fig. 2) for 100 km and might occur farther south between Roberts Massif and the Grosvenor Mountains. In the Queen Alexandra Range and upper Beardmore Glacier region (Elliot *et al.* 2017a), probable Cenozoic faults and monoclines have been recorded at a similar distance from the frontal fault.

The inferred Falla beds east of the fold at 'Alfie's Elbow' require a normal fault separating those strata from the Fremouw beds. The strike of that fault (Fig. 5) is approximately perpendicular to the regional range-parallel trend of faulting.

The strike of the apparent fold axis observed near 'Alfie's Elbow' and the associated arching of the Fremouw beds (Fig. 5) are parallel to the regional normal faulting at Roberts Massif. The arching of the Triassic beds suggests possible draping over a normal fault having minor displacement.

#### Regional correlations

Fremouw Formation strata are widely distributed in this region, cropping out at Misery Peak and extending at

least as far north as Mount Augustana, east of the Shackleton Glacier, and to the west to Mount Boyd and Layman Peak (Fig. 2). The Falla Formation is present at Misery Peak (Fig. 4) (Collinson & Elliot 1984) and occurs across much of Roberts Massif. At Miserv Peak. the Falla beds consist of thick sandstone cycles (the basal cycle is 85 m thick) and represent a major fluvial system in which channels up to 10 m deep were developed. The Misery Peak succession differs from that down-palaeoflow in the Queen Alexandra Range  $\sim$ 200 km distant in that the sandstone cycles are thicker, and the Schroeder Hill succession differs in the occurrence of coarse quartz-pebble conglomerate in the basal unit, which suggests deposition closer to the source. The limited detrital zircon data (Elliot et al. 2017a) also mark a provenance change from one with Ross Orogen-, Palaeozoic- and Triassic-age zircons in the Fremouw Formation to Ross Orogenand Triassic-age grains alone in the Falla Formation.

Triassic beds, some with Dicroidium and some with quartz pebbles, occur at Otway Massif (Figs 2 & 9), where they form megaclasts within an Early Jurassic phreatocauldron associated with the Ferrar Large Igneous Province (Elliot et al. 2021). The varied attitudes of the Triassic beds demonstrate that they are deformed and displaced and not in situ. In Fig. 9, the section labelled A\* (Fig. 6, column B) includes volcaniclastic sandstones, whereas the short section is predominantly fine grained and labelled  $A^{\dagger}$ volcaniclastic and contains Dicroidium leaf remains. Both sections are assigned to the Fremouw Formation. Quartzose Falla sandstones occur at the locations labelled B in Fig. 9. A 15m-thick pebbly quartz sandstone (at locality C in Fig. 9) might belong to the Falla Formation, but angular K-feldspar clasts suggest that the Hanson Formation is a more likely assignment; however, it includes carbonaceous laminae, which are not known elsewhere in that formation. A 55 m-thick section of the Hanson Formation crops out at locality D in Fig. 9 (Elliot et al. 2017b).

Sirius Group deposits are known to occur across Roberts Massif, where there are numerous sites, and at Dismal Buttress and Half Century Nunatak (Fig. 4) (McGregor 1965, Mayewski 1975, Mayewski & Goldthwait 1985, Hambrey *et al.* 2003). A pocket of Sirius sediment is lodged in a cleft cut into Kirkpatrick Basalt lava that forms the summit ridge of Mount Block (Fig. 2) (Mayewski & Goldthwait 1985, D.H. Elliot, unpublished data, 1967–1968 field season), and there are at least two outcrops at Otway Massif (Fig. 9). On the east flank of the massif, Sirius-like sediment overlies Triassic beds, whereas west of Burgess Glacier it occurs as a small, isolated pocket (Elliot *et al.* 1974, Mayewski & Goldthwait 1985). The Sirius sediment at Mount Block suggests that deposition dated from a time when ice overrode the Grosvenor Mountains, as inferred by Mayewski & Goldthwait (1985).

#### Conclusions

The stratigraphic succession in the Shackleton Glacier region between the Triassic Fremouw Formation and the Lower Jurassic Kirkpatrick Basalt is fragmentary and incomplete. The Schroeder Hill region adds to the Triassic stratigraphic information, in particular the carbonaceous nature of the upper Fremouw strata and the very distinctive quartz-pebble conglomerate that must represent the basal Falla beds and a significant change in provenance. The stratigraphy can be compared to the well-exposed succession in the Queen Alexandra Range (Elliot 2013). The distribution of Cenozoic Sirius Group deposits is extended to the 'Alfie's Elbow' region and to an additional site at Otway Massif. Interpretation of the south-south-westerly dip of the Triassic beds in the 'Alfie's Elbow' region adds to the regional structure of back-dipping fault blocks associated with the Cenozoic uplift of the Transantarctic Mountains. It is probable that one or more additional faults occur between Roberts Massif and the Grosvenor Mountains.

#### Acknowledgements

The fieldwork on which this paper is based was conducted principally in the 1970–1971 and 1995–1996 field seasons. Support was provided by the Office of Polar Programs, National Science Foundation (principally NSF grants GA-26652 and OPP 94-20498 to DHE and OPP 93-15826 to W.R. Hammer for JWC). We thank Peter Barrett and Paul Fitzgerald for careful reviews, which have improved the manuscript. This is Byrd Polar and Climate Research Center contribution number C-1613.

#### Author contributions

DHE: data acquisition, interpretation and manuscript preparation. JWC: data acquisition, interpretation and manuscript review.

#### References

- AXSMITH, B.J., TAYLOR, E.L., TAYLOR, T.N. & CUNEO, C.N. 2000. New perspectives on the Mesozoic seed fern Order Corystospermales based on attached organs from the Triassic of Antarctica. *American Journal of Botany*, 87, 757–768.
- BARRETT, P.J. 1965. Geology of the Area between the Axel Heiberg and Shackleton Glaciers, Queen Maud Range, Antarctica. Part 2 - Beacon Group. New Zealand Journal of Geology and Geophysics, 8, 344–370.
- BARRETT, P.J. 1991. The Devonian to Triassic Beacon Supergroup of the Transantarctic Mountains and correlatives in other parts of Antarctica. In TINGEY, R.J., ed. *The geology of Antarctica*. Monographs on Geology and Geophysics, **17**. Oxford: Clarendon Press, 120–152.

- BARRETT, P.J. 2013. Resolving views on Antarctic Neogene glacial history - the Sirius debate. *Earth and Environmental Science Transactions of the Royal Society of Edinburgh*, **104**, 10.1017/S175569101300008X.
- BRADSHAW, M. 2013. The Taylor Group (Beacon Supergroup): the Devonian sediments of Antarctica. In HAMBREY, M.J., BARKER, P.F., BARRETT, P.J., BOWMAN, V., DAVIES, B., SMELLIE J.L. & TRANTER, M., eds. Antarctic palaeoenvironments and Earth-surface processes. Special Publication of the Geological Society of London, No. 381, 67–97.
- COATES, D.A. 1985. Late Paleozoic glacial patterns in the central Transantarctic Mountains, Antarctica. *In* TURNER, M.D. & SPLETTSTOESSER, J.F., *eds.* Geology of the central Transantarctic Mountains. *Antarctic Research Series*, **36**, 325–338.
- COLLINSON, J.W. & ELLIOT, D.H. 1984. Triassic stratigraphy of the Shackleton Glacier area. *In TURNER*, M.D. & SPLETTSTOESSER, J.F., eds. Geology of the central Transantarctic Mountains. *Antarctic Research Series*, **36**, 103–117.
- COLLINSON, J.W., ELLIOT, D.H., ISBELL, J.L., MILLER, M.F. & MILLER J.M.G. 1994. Permian-Triassic Transantarctic Basin. In VEEVERS, J.J. & POWELL, C.M., eds. Permian-Triassic Transantarctic Basin, Permian-Triassic Pangean basins and foldbelts along the Panthallassan margin of Gondwanaland. Memoir 184. Boulder, CO: Geological Society of America, 173–222.
- ELLIOT, D.H. 2013. The geological and tectonic evolution of the Transantarctic Mountains: a review. In HAMBREY, M.J., BARKER, P.F., BARRETT, P.J., BOWMAN, V., DAVIES, B., SMELLIE J.L. & TRANTER, M., eds. Antarctic palaeoenvironments and Earth-surface processes. Special Publication of the Geological Society of London, No. 381, 7–35.
- ELLIOT, D.H. & FLEMING, T.H. 2021. Ferrar Dolerite and Kirkpatrick Basalt formations II. Geochemistry. *In SMELLIE*, J.L., PANTER K.S. & GEYER, A., eds. Volcanism in Antarctica: 200 million years of subduction, rifting and continental break-up. Memoir 55. London: Geological Society of London, 93–119.
- ELLIOT, D.H. & HANSON, R.E. 2001. Origin of widespread, exceptionally thick basaltic phreatomagmatic tuff breccia in the Middle Jurassic Prebble and Mawson formations, Antarctica. *Journal of Volcanology* and Geothermal Research, **110**, 183–201.
- ELLIOT, D.H., BARRETT, P.J. & MAYEWSKI, P. 1974. Reconnaissance geologic map of the Plunket Point Quadrangle, Transantarctic Mountains, Antarctica. United States Geological Survey, Antarctica 1:250,000, Map A-4.
- ELLIOT, D.H., WHITE, J.D.L. & FLEMING, T.H. 2021. Ferrar Dolerite and Kirkpatrick Basalt formations I. Volcanology. In SMELLIE, J.L., PANTER K.S. & GEYER, A., eds. Volcanism in Antarctica: 200 million years of subduction, rifting and continental break-up. Memoir 55. London: Geological Society of London, 75–91.
- ELLIOT, D.H., FANNING, C.M., ISBELL, J.L, & HULETT, S.R.W. 2017a. The Permo-Triassic Gondwana sequence, central Transantarctic Mountains, Antarctica: zircon geochronology, provenance, and basin evolution. *Geosphere*, **13**, 10.1130/GEOS01345.1.
- ELLIOT, D.H., LARSEN, D., FANNING, C.M., FLEMING, T.H. & VERVOORT, J.D. 2017b. The Lower Jurassic Hanson Formation of the Transantarctic Mountains: implications for the Antarctic sector of the Gondwana Plate margin. *Geological Magazine*, **154**, 10.1017/ S0016756816000388.
- GOODGE, J.W. 2020. Geological and tectonic evolution of the Transantarctic Mountains, from ancient craton to recent enigma. *Gondwana Research*, **80**, 10.1016/j.gr.2019.11.001.
- HAMBREY, M.J., WEBB, P.-N., HARWOOD, D.M. & KRISSEK, L.A. 2003. Neogene glacial record from the Sirius Group of the Shackleton Glacier region, central Transantarctic Mountains, Antarctica. *Geological Society of America Bulletin*, **115**, 994–1015.
- ISBELL, J.L. 1999. The Kukri Erosion Surface; a reassessment of its relationship to the rocks of the Beacon Supergroup in the central Transantarctic Mountains, Antarctica. *Antarctic Science*, 11, 228–238.

- LAPRADE, K.E. 1965. Geology of the Shackleton Glacier area, Queen Maud Range, Transantarctic Mountains, Antarctica. PhD dissertation, Texas Technological College, 417 pp.
- MAYEWSKI, P.A. 1975. Glacial geology and late Cenozoic history of the Transantarctic Mountains, Antarctica. Institute of Polar Studies Report No 56. Columbus, OH: Ohio State University, 168 pp.
- MAYEWSKI, P.A. & GOLDTHWAIT, R.P. 1985. Glacial events in the Transantarctic Mountains: a record of the East Antarctic Ice Sheet. In TURNER, M.D. & SPLETTSTOESSER, J.F., eds. Geology of the central Transantarctic Mountains. Antarctic Research Series, 36, 275–324.
- McGREGOR, V.R. 1965. Notes on the Geology of the Area between the heads of the Beardmore and Shackleton glaciers, Antarctica. *New Zealand Journal of Geology and Geophysics*, **8**, 278–291.
- McGREGOR, V.R. & WADE, F.A. 1969. *Geology of the western Queen Maud Mountains*. Geologic map of Antarctica, Sheet 16. New York: American Geographical Society.
- MILLER, S., FITZGERALD, P., & BALDWIN, S. 2010. Cenozoic range-front faulting and development of the Transantarctic Mountains near Cape Surprise, Antarctica: thermochronologic and geomorphologic constraints. *Tectonics*, 29, 10.1029/2009TC002457.2010.