

*Britannia* 54 (2023), 23–50 doi:10.1017/S0068113X23000016

# Roman 'Grand Strategy' in Action? Claudius and the Annexation of Britain and Thrace

By ERIK P. GRAAFSTAL

# ABSTRACT

A longstanding debate among ancient historians and students of Roman frontiers concerns the reality and effective reach of Roman imperial policy. Certainly when new military commitments were involved, the slowness of supply and information meant that major moves had to be planned well in advance. This paper focuses on the provincialisation of Britain and Thrace in A.D. 43 and c. 45. The dating evidence provided by tree rings, coins and milestones suggests that logistic preparation for the invasion of Britain started at least two years before the event. This pattern, of a newly installed Emperor immediately initiating a campaign on the northern frontiers, allowing two years for logistic preparation, is seen no fewer than seven times between Caligula and Caracalla.

Keywords: Claudius; grand strategy; Roman imperial policy; Britain; Thrace; Roman roads; military supply; invasion of Britain

## THE 'PROBLEM OF CLAUDIUS'

There is a very real 'problem of Claudius'.<sup>1</sup> One aspect is that the literary sources for his reign are somewhat lacunose and lopsided. The manuscript tradition of Tacitus' *Annales* has left us bereft of the first half of Claudius' reign (A.D. 41–54), with his predecessor Caligula (37–41) missing altogether, while Dio's account survives partly as a discontinuous series of Byzantine excerpts and epitomes. The only complete narrative we have is Suetonius' heavily biased biography. His *Life of Claudius* famously presents a marginal member of the Augustan house, an object of ridicule with otherworldly occupations, who was pulled from his hiding by the Praetorians as a convenient replacement for his just eliminated nephew. Suetonius paints a dark picture of a weak and fearful man who from his earliest childhood had suffered 'so severely from various obstinate disorders that the vigour of both his mind and his body was

<sup>1</sup> The title of the introduction to Osgood 2011 – a key contribution, not just to this particular principate but to the study of the Emperor in the Roman world generally. The present article partly reproduces the text of a paper read at the Roman Archaeology Congress held in Rome on 16–19 March 2016. Quotations from modern works have been translated by the author; those from Greek and Roman sources have been taken from the Loeb Classical Library.

© The Author(s), 2023. Published by Cambridge University Press on behalf of The Society for the Promotion of Roman Studies. This is an Open Access article, distributed under the terms of the Creative Commons Attribution licence (https://creativecommons.org/licenses/by/4.0/), which permits unrestricted re-use, distribution, and reproduction in any medium, provided the original work is properly cited.

dulled' and was 'not thought capable of any public or private business'.<sup>2</sup> When pushed into the purple, he tended to rely on those around him, notably his freedmen and wives.<sup>3</sup> Calumny and gossip, the stock of Roman senatorial historiography, have fed modern versions and fictions, notably Robert Graves's novels and the memorable BBC series based upon them, leaving an indelible imprint on all of us.

The real 'problem of Claudius', meanwhile, is that *contemporary* documents, epigraphical, papyrological and legal, present us with a very different picture. It is as if

the shut-in scholar suddenly emerged, with energy, initiative, ideas. Ambitious projects were undertaken: Britain was to be annexed, a harbour built for Rome. Reforms were announced, opening up membership in the Senate, tightening Rome's finances. Claudius tirelessly held legal hearings, he issued floods of edicts. (...) Claudius was not a totally weak-minded man; he showed, more than Tiberius or Caligula, energy in the practical business of government.<sup>4</sup>

Few principates illustrate with greater acuity the contrast between the narrative source material and the legal, documentary and indeed archaeological evidence for what actually happened on the ground.

What can Roman frontier studies offer to bridge the gap? A strong asset is the shifting picture of military investment along the fringes of the Empire, the resolution of which still increases with each decade. It is important that we realise that major shifts in this area normally issued from specific imperial *mandata* given to governors at the start of their tenure,<sup>5</sup> or as follow-up instructions, as Corbulo was to experience in A.D. 47 when summoned to place his *praesidia* on the south bank of the Rhine.<sup>6</sup> Where it came to new financial or manpower commitments the scope for autonomous action by governors was limited.<sup>7</sup> Under Claudius, interestingly, military deployment along the Rhine and Danube was subject to considerable changes. The obvious comparandum in the written sources would be those items that fall under the modern heading of 'foreign policy'. Most of these concern the Emperor's (or, formally, the senate's) dealings with client rulers or 'friendly kings' who had been retained, restored and occasionally even moved around, often after having been groomed at Rome, to rule subjected or otherwise dependent tribes or polities indirectly.<sup>8</sup>

## CLAUDIUS AND HIS CLIENT RULERS - A REVIEW OF INHERITED ARRANGEMENTS?

Given the eventual annexation of several Roman client kingdoms, the institution is easily mistaken for a purposeful antechamber, to prepare recently subjected polities for direct Roman rule. But even for the Julio-Claudian period, the heyday of client rule, the overall picture is varied. It is true that Tiberius, in preparation of Germanicus' eastern mission, turned Cappadocia and Commagene into Roman provinces in A.D. 17, seemingly in keeping with 'the policy begun by Augustus of hardening the frontier by taking direct control of the former client kingdoms that bordered it'.<sup>9</sup> Elsewhere, however, Tiberius proved 'reluctant to annex new territory simply to round off the Empire' and largely continued Rome's system of indirect dominion.<sup>10</sup>

- <sup>2</sup> Suet., *Claud*. 2.1.
- <sup>3</sup> Suet., *Claud*. 25.5.
- <sup>4</sup> Osgood 2011, 11, 15.
- <sup>5</sup> Millar 1977, 313ff.; 1982, 7ff.; Potter 1996.
- <sup>6</sup> Tac., Ann. 11.19.3.
- <sup>7</sup> Reuter 1997.
- <sup>8</sup> Suet., *Aug.* 48. The classic study remains Braund 1984.

<sup>9</sup> Levick 1999, 111. Inconvenient detail: Archelaus of Cappadocia had been summoned to Rome for trial before the senate – and died before the case was over, while his neighbour Antiochus III of Commagene also conveniently passed away in A.D. 17, as did Philopater of Amanus.

<sup>9</sup> Levick 1999, 110–12.

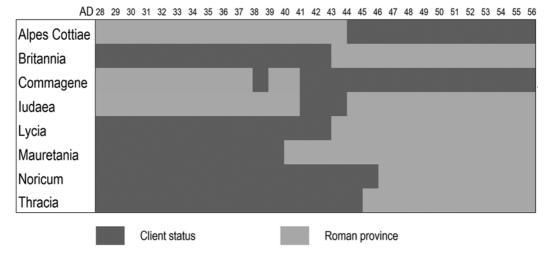


FIG. 1. Changes in the status of former client kingdoms and provinces around the start of the reign of Claudius.

Caligula even more relied on client kings, returning Commagene to Antiochus' son in 38 and appointing several others, including Mithridates of Armenia, his namesake of Bosporus and the three sons of Rhoemetalces of Thrace, Polemo, Cotys and Rhoemetalces, who were given Pontus, Lesser Armenia and Thrace, respectively.<sup>11</sup> From 37, the grandson of Herod the Great, Agrippa, stepwise regained parts of the old Hasmonean kingdom, which had been largely annexed in A.D. 6, with the crown jewel, Judea, returned to him by Claudius in 41. Three years later, the Alpes Cottiae, likewise, reversed from Roman province to client polity – and then back again under Nero in A.D. 63. The overall impression is that 'there was no firm notion that the status of client kingdom was one consciously intended to prepare for full and imminent annexation'.<sup>12</sup> If it worked, and the balance of benefits and costs was healthy, indirect rule often proved to be the preferable option.

On his accession, Claudius confirmed, restored or repositioned most of Caligula's appointees, several of whom had lost their dominions (and some their life or liberty as well) following reports, fabricated or not, of their implication in the 'conspiracy' of 39.<sup>13</sup> However, in the next few years, all corners of the Roman world saw significant changes to the inherited client-rule arrangements. First, Claudius decided to turn into a province the vast client kingdom of Mauretania which had been destabilised by rebellion and incursions following Caligula's execution of Ptolemy in 40.<sup>14</sup> Then, between 43 and *c*. 45, a cascade of annexations happened: Britain, Judea, Lycia, Thrace; the date of Noricum remains uncertain (FIG. 1).

It is not clear in all cases what exactly triggered (or was staged to justify) the transition. All we can say is that Agrippa conveniently died late in 43, before he could finish his suspicion-arousing city wall for Jerusalem,<sup>15</sup> having been suddenly struck, while attending games at Caesarea, by a severe pain in his belly which 'began in a most violent manner'.<sup>16</sup> About two years later, Rhoemetalces III of Thrace was reportedly eliminated by his wife/cousin/co-ruler Pythodoris II,

- <sup>13</sup> Dmitriev 2003; Osgood 2011, 289.
- <sup>14</sup> Malloch 2004; Osgood 2011, 110–14.
- <sup>15</sup> Joseph., *BJ* 2.218–19.
- <sup>16</sup> Joseph., *AJ* 19.346–50.

<sup>&</sup>lt;sup>11</sup> Wardle 1992.

<sup>&</sup>lt;sup>12</sup> Osgood 2011, 287.

producing unrest – and a time-honoured excuse for Rome to interfere.<sup>17</sup> The question may legitimately be asked how far the imperial government was overtaken by such events and whether Claudius' splitting-up of the great Balkan command in A.D. 44 was a consequence or the cause of the events in Thrace.<sup>18</sup> Recent studies underline the foresight and strategic sense of Claudius' new provincial commitments.<sup>19</sup> There is more than a suggestion here that a systematic review of existing arrangements may have taken place in the first years of his reign – and that Rome was a less passive player in all of this than our literary sources may suggest.

In this paper, I will focus on two cases, Britain and Thrace, which were turned into Roman provinces in A.D. 43 and around 45, respectively, having been ruled by client kings for several generations. For Thrace, the prior client status is well known,<sup>20</sup> as it was amply expressed in acts of military assistance<sup>21</sup> and, most visibly, in the kingdom's coinage, pairing Roemetalces I and III with Augustus and Caligula, respectively.<sup>22</sup> After the bloody suppression of the Thracian revolt in A.D. 26, stirred up by rumours that the native levies were to be turned into regular *auxilia*,<sup>23</sup> Roemetalces, who had supported the Roman cause, was continued.

Incomparable as Late Iron Age Britain may seem to Hellenised Thrace, the Roman perspective was that the island had been formally subjected by Caesar and the relevant part of it ruled by dependent kings ever since. In a series of stimulating studies, John Creighton has shown how the coinage of the southern and eastern British dynasties broadly adopted the political imagery of the Augustan peace, sharing some of its types with Mauretania and the Bosporan kingdom,<sup>24</sup> and also how their capitals, funerals and other trappings of power reflected the conscious appropriation of Roman models, possibly informed by youthful experience at Rome as *obsides* – the usual grooming of client rulers.<sup>25</sup> Augustus received two British refugee kings, Dubnobellaunus and Tin[comarus],<sup>26</sup> and appears to have considered, or just threatened, a change to direct rule several times, 'since the people there would not come to terms'.<sup>27</sup> Shortly after his adoption in A.D. 4, Tiberius happened (?) to be in Boulogne on the Channel coast where he received embassies to congratulate him, not just from Aizanoi in Asia Minor<sup>28</sup> but surely from the British client kings as well. After his accession, ten years later, he continued the inherited situation whereby Britain was 'virtually Roman property' with 'heavy duties' imposed on both imports and exports, so that there really was 'no need of garrisoning the island'.<sup>29</sup>

Tiberius' principate was enveloped by the reign of Cunobelinus, king of the Catuvellauni (c. A.D. 10–40/43). The overtly Romanising style and appropriation of imperial portraiture of his coinage are difficult to see as anything other than political expressions of allegiance, if not evidence for the use of professional Roman dies or die-cutters.<sup>30</sup> It is not clear why, or even whether, the British system broke down in the late A.D. 30s. The shifting 'tribal' coin distributions of the preceding decades have long inspired narratives of aggressive expansionism, notably by the Catuvellauni, Cunobelinus' brother Epaticcus seemingly carving out a big swath of the southern kingdom of the Atrebates around A.D. 25, but such shifts need not reflect more

- <sup>18</sup> Cass. Dio 60.24.1. Osgood 2011, 124.
- <sup>19</sup> Osgood 2011, 114–15. For Mauretania: Barrett 2015, 159–62.
- <sup>20</sup> Lozanov 2015, 78–80.
- As happened when the Pannonian revolt of A.D. 6–9 broke out: Vell. Pat. 112.4.
- <sup>22</sup> Burnett *et al.* 1992, 312–15.
- <sup>23</sup> Tac., Ann. 4.46-51.
- <sup>24</sup> Creighton 2000, 80–125; 2005.
- $^{25}$  Creighton 2006.
- <sup>26</sup> *Res gestae* 32.
- <sup>27</sup> Cass. Dio 49.38.2, 53.22.5, 25.2. Fitzpatrick 1989, 481–5.
- <sup>28</sup> ILS 9463.
- <sup>29</sup> Strabo, *Geogr.* 4.5.3.
- <sup>30</sup> Mattingly 2007, 74.

<sup>&</sup>lt;sup>17</sup> Kolendo 1998, 322.

than intermarriage or territorial rearrangements within or between the dynasties of client rulers.<sup>31</sup> All we know is that one of Cunobelinus' sons, Adminius, had fallen out with his father in 39/40 and sought refuge with Caligula who was then just engaged in his nebulous northern campaign.<sup>32</sup> The ensuing anecdote of the Emperor ordering his troops to collect seashells on the beach in a mock victory over Oceanus sums up the problem of our literary sources.<sup>33</sup>

# PASSIVE PLAYERS?

A running theme of Greek and Roman historiography is the variability of human nature, culminating in the freak show of 'bad Emperors' presented to us in the hostile senatorial tradition. The 'psychological' interest tended to place centre stage the protagonists' actions, spontaneous or in response to events, so that history could become a mirror of virtues and vices. Suetonius' Caligula was capricious and cruel, Claudius a weak-minded marionette under the influence of the people around him. Unsurprisingly, Claudius in A.D. 43 is presented as *reacting* to extraneous events. After Cunobelinus had died, 'Aulus Plautius [...] made a campaign against Britain; for a certain Bericus [obviously Verica of the southern dynasty], who had been driven out of the island as a result of an uprising, had persuaded Claudius to send a force thither'.<sup>34</sup>

There is a wider dimension to Roman passiveness in 'foreign affairs'. A time-honoured theme from the days of the Republic was the ideology of *bellum iustum*: Rome never actively sought war and only reluctantly took over direct rule, preferably on a formal request by local 'friends' and allies.<sup>35</sup> Modern observers are often inclined to see such attitudes continued under the principate, as in the case of Thrace whose annexation *c*. A.D. 45 is believed to have been triggered by a palace revolt – not by expansionism on the part of Claudius<sup>36</sup>, although there really is little evidence either way. A specific, and legitimate, cause for action, certainly in the imperial context, was the violation (*iniuria*) of Roman honour (*decus*) which, in the context of client rulers, could be caused by any sign of arrogance (*superbia*) or failure to acknowledge Rome's *maiestas*.<sup>37</sup> Official communication would have framed the interventions in Britain and Thrace as provoked by internal events that had offended or violated Rome's honour, rights or interests. Their survival in imperial historiography suggests that the supplications of Adminius and Verica in A.D. 39/40 and 43, respectively, were eagerly received, and publicised, as requests for help by 'friends'.

There is also the modern debate about the mirage of Roman imperial power – far-reaching and mighty in its rhetoric and imagery, limited and 'thin' in its effective means and reach. This is not the place to trace developments since Fergus Millar's landmark study of *The Emperor in the Roman World* which presented the *princeps*' role as essentially passive, manifesting itself mostly in response to petitions and embassies.<sup>38</sup> The conditions of the Empire – vast spaces, thin bureaucracy, slow communication, costly transportation – meant that there was 'little scope for the active dissemination of "policy" or "propaganda".<sup>39</sup> However, following Zanker's

- <sup>31</sup> Creighton 2006, 27, 64, 131; Mattingly 2007, 68, 73.
- <sup>32</sup> Suet., *Calig.* 44.2.
- <sup>33</sup> Suet., *Calig.* 46; Cass. Dio 59 fragm. Xiph. 2.
- <sup>34</sup> Cass. Dio 60.19.1.
- <sup>35</sup> See e.g. Mantovani 1990.
- <sup>36</sup> Kolendo 1998.
- <sup>37</sup> For these guiding values: Mattern 1999, 171ff.
- <sup>38</sup> Millar 1977.
- <sup>39</sup> Osgood 2011, 25.

seminal work on the Augustan age,<sup>40</sup> art historians have explored the conscious creation and projection of imperial imagery,<sup>41</sup> while other areas of imperial initiative and agency have been noted, not least by Millar himself.<sup>42</sup> A notable shift has occurred in the last two decades. Ancient historians and classical archaeologists are now more aware that the literary, legal and documentary evidence 'privileges the reactive and adjudicatory roles of Emperors and governors and underplays the regulatory and extractive functions of the imperial state'.<sup>43</sup> Signal contributions in this vein include Ando's exposition of Roman provincial government and Mattingly's analysis of the imperial machinery, tellingly titled 'Ruling regions, exploiting resources'.<sup>44</sup>

A special branch of this debate, concerning the elusive 'Grand Strategy of the Roman Empire', was sparked off by the homonymous study by Edward Luttwak, equally influential to Millar's *Emperor* and published almost simultaneously – but maximalist this time.<sup>45</sup> Millar himself replied authoritatively,<sup>46</sup>, pointing out the practical and institutional obstacles that stood in the way to the promulgation and pursuit of informed policies, let alone strategies. Isaac has questioned whether Rome had the required grasp of geography, the intelligence position and indeed the intellectual vocabulary to formulate a conceptual strategy.<sup>47</sup> Despite Wheeler's revindication,<sup>48</sup> the present consensus among ancient historians is that the Principate did not develop a 'grand strategy' in any meaningful modern sense, and that the term is simply misplaced.

Meanwhile, an attempt has been made to revive the notion in a more modest form.<sup>49</sup> While it is true that Roman imperial government, if it was to work at all, had to radically decentralise and delegate much of its acting authority, especially to provincial governors, this did not obviate the need to take many crucial decisions at the centre, notably including the choice of governors and other appointees, the *mandata* given to them and the disposition of troops and frontier installations. 'Emperors made decisions about how to allocate resources to meet objectives empire-wide, and thus definitely thought about grand-strategic issues'.<sup>50</sup> Precisely because the resources at the Emperor's disposal were limited, there would have been an inbuilt incentive at least to think strategically, set priorities, perhaps even formulate policies,<sup>51</sup> although any such statement would usually remain secret.<sup>52</sup> All of this is certainly true where it comes to the arrangements with client rulers, as any alterations would entail new military and administrative commitments. We can expand this paradox: precisely because communication was slow and transportation cumbersome, the Emperor, if he wanted to get something done, would have had to plan things well in advance. Unsurprisingly, preparations for Hadrian's first inspection journey, along with the works to be inspected themselves, appear to have been set in motion some two years in advance.53

In the shady world of Roman imperial government, then, logistic preparation, if traceable, can become a hidden pointer to premeditated policies. Wilkinson has exposed a glaring contradiction in the tradition of Caligula's northern campaign: 'the expedition was on a whim and speedily done

- <sup>41</sup> e.g. Hölscher 2003.
- <sup>42</sup> Millar 1992, 641ff.
- <sup>43</sup> Burton 2002, 251.
- <sup>44</sup> Ando 2006; Mattingly 2011.
- <sup>45</sup> Luttwak 1976.
- <sup>46</sup> Millar 1982.
- <sup>47</sup> Isaac 1990, 372–418.
- <sup>48</sup> Wheeler 1993.
- <sup>49</sup> Kagan 2006.
- <sup>50</sup> Kagan 2006, 362.
- $^{51}$  Osgood 2011, 26.
- <sup>52</sup> cf. Cass. Dio 53.19.
- <sup>53</sup> Graafstal 2018, 10ff.

<sup>&</sup>lt;sup>40</sup> Zanker 1988.

and yet the sheer logistics of such an operation would have required massive preparations and some sort of planning'.<sup>54</sup> There is clearly something wrong in Suetonius' account: 'on a sudden impulse' the Emperor 'was seized with the idea of an expedition to Germany [...]. He assembled legions and auxiliaries from all quarters, holding levies everywhere with the utmost strictness, and collecting provisions of every kind on an unheard of scale'.<sup>55</sup> In the case of Britain and Thrace, recent archaeological advances are now starting to shed light on the sheer scale, and runup, of the logistic effort that accompanied the annexations of A.D. 43 and *c*. 45. If anywhere, it is here that we may find the fingerprints of Roman premeditation.

#### RHINE AND DANUBE: LIFELINES OF MILITARY SUPPLY

Claudius' new commitments in Britain and on the Balkans entailed major redeployments, bringing about a cascade of legionary displacements. More consequentially, the new provincial garrisons needed to be reliably supplied. In Britain, no less than four legions with their associated auxiliary units would have to be paid, fed, clothed, housed, armed and part of them mounted. The reorganisation of the Balkan provinces in A.D. 44,<sup>56</sup> whether cause or consequence of the provincialisation of Thrace, meant that a new legionary fortress was planted at *Novae* on the Lower Danube to shore up the now detached Moesian command. Both new provinces had their natural lifelines. The main feeders of Britain were the Rhine and the Atlantic ports and river outlets of Gaul. The eastern Balkans faced towards the Black Sea for part of their supplies, but the Moesian garrison also relied on the Danube for tapping specific resources from the western parts of the Empire, certainly until the early second century.

The Rhine no doubt played a vital role in supplying the British campaign, conquest and consolidation. The annexation broadly encompassed with the south-eastern triangle of Britain that had seen all the major developments of the Augusto-Tiberian period: 'territorial' oppida, royal burials, classicising coinage, continental imports.<sup>57</sup> Some of the traditional continental outlets, including a handful of Channel ports in Brittany, are well known through archaeology.<sup>58</sup> Strabo, writing in the early years of Tiberius, says that the four most used passages to Britain are from the Rhine, Seine, Loire and Garonne, with the first route following the Flemish coast to the narrowest crossing-point.<sup>59</sup> A notable shift towards the Rhine had occurred in the mid-Augustan period, to judge from the concentration of Dressel 1B amphorae in the eastern kingdom and especially Essex.<sup>60</sup> The Samian and Gallo-Belgic wares from sites with high numbers of continental imports like Braughing–Skeleton Green and Colchester–Sheepen are broadly similar to late Augustan-Tiberian assemblages from the Rhineland.<sup>61</sup>

The Rhenish link continued after the Conquest, as can be seen through the distribution of e.g. Eifel *mortaria*, dating to *c*. A.D. 40, or Lyon ware.<sup>62</sup> An archaeological classic is the trail of Dressel 20 olive oil amphorae, like those of C. Antonius Quietus and LQS, all along the Rhône–Saône–Moselle–Rhine corridor and on to Britain.<sup>63</sup> Such was the volume of this supply traffic that plans

<sup>58</sup> Cunliffe 2013, 325–34 with figs 9.29 and 9.32.

- <sup>61</sup> Fitzpatrick 1989, 613ff., 805f.; Dannell 1985, 83; Rigby 1985, 75ff.
- <sup>62</sup> Eifel mortaria: www.potsherd.net/atlas/Ware/EIMO. Lyon ware: Tyers 1996, fig. 171.
- <sup>63</sup> Ehmig 2003, 110, 114.

<sup>&</sup>lt;sup>54</sup> Wilkinson 2005, 40.

<sup>&</sup>lt;sup>55</sup> Suet., *Calig.* 43. The recruiting, housing, feeding, arming and training of the new legions XV and XXII *Primigeniae*, to which this passage may well refer, would probably have taken the best part of Caligula's previous two-and-a-half years in power: Fulford 2000, 44–5.

<sup>&</sup>lt;sup>56</sup> Cass. Dio 60.24.1.

<sup>&</sup>lt;sup>57</sup> Cunliffe 2005, 125ff., 474ff., 600ff. 'Territorial' oppida: Pitts 2010, 35f. Imports: Fitzpatrick 1989; Morris 2010.

<sup>&</sup>lt;sup>59</sup> Strabo, *Geogr.* 4.5.2.

<sup>&</sup>lt;sup>60</sup> Fitzpatrick 1989, fig. 54; Cunliffe 2013, fig. 11.3.

were made, in A.D. 58, for the construction of a canal between the Saône and Moselle. 'The design of this', Tacitus comments, 'was that the supplies conveyed over the Mediterranean and, next, the Rhône and Saône might follow that canal, continuing via the river Moselle to the Rhine and further downstream into Oceanus, so that by removing the difficulties of overland traffic the shores of the western Mediterranean and the North Sea would be interconnected for shipping'.<sup>64</sup> The project eventually foundered in bickering between governors about their competences, but the point is that the canal was designed to ease the transport of *military* supplies (*copiae*) all the way to the northern Oceanus – obviously meaning Britain, where Nero had just decided to resume a forward policy.<sup>65</sup>

A similar story applies to the Danube. By its sheer length (and through tributaries like the Sava and Drava) this river opened up vast swaths of land for the provisioning of the Pannonian, Moesian and Dacian garrisons. Around A.D. 105, the Cohors I Hispanorum veterana, tucked away at Stobi in Macedonia, had an unknown number of men on a mission 'in Gaul, to collect clothing'.<sup>66</sup> The flow of Spanish olive oil, which an increasing body of expert opinion now sees as part of the annona militaris, can be followed through Pannonia and Moesia into Dacia<sup>67</sup>, while the close correspondence of Italic amphorae and Samian ware on the Lower Danube has recently led Arioli to conclude that the supply network based on the Po valley/North Adriatic was 'at least partly controlled or supported by the state: its main purpose was supplying the military units'.<sup>68</sup> The Danubian supply system had several feeders. One of them started at Aquileia. It had developed stepwise since Octavian's Illyrian campaigns (35-33 B.C.), with the hubs of Nauportus and Poetovio servicing the military corridors along the Sava, Drava and Amber Route and Dressel 6B olive oil amphorae from northern Italy and Istria serving as an archaeological proxy (FIG. 2).<sup>69</sup> By the late Tiberian period, the Upper Danube had been sufficiently secured to join the system, which can be seen in full operation when we consider the predominantly western provenance of the amphorae and fine wares supplied to Novae, the base of *legio VIII Augusta*, in the pre-Flavian period<sup>70</sup> – certainly if it is realised that fine wares often travelled on the back of bulkier cargos, if only to profit from tax immunity for military supplies.<sup>71</sup> According to Dyczek, this west-facing dependency indicates that logistic organisation of pre-Flavian Moesia was lagging behind, with legio VIII Augusta relying on old supply networks inherited from its former base at Poetovio.<sup>72</sup>

#### FORTIFIED CORRIDORS

It is no wonder that rivers, or rather the supplies that moved along them, soon became the object of specific security concerns themselves. This is especially true for remote river tracts that lay outside the remit or practical reach of the troop concentrations that were supplied by them. Continuous escorts, whether by cavalry or Oberstimm-like patrol ships, might not always be feasible everywhere. The Danube, for example, passed through several heavily forested areas, mountain ranges and gorges, notably the Weltenburger Enge, Danube Knee and Iron Gate, with stages becoming less freely navigable upstream of Ulm. Before the age of river normalisation,

- <sup>67</sup> Grumeza 2018.
- <sup>68</sup> Arioli 2019, 155.
- <sup>69</sup> Egri 2008, 46–7, fig. 1.
- <sup>70</sup> Dyczek 2016; 2018, with 54 per cent Italic and 31 per cent southern Gaulish Samian.

<sup>72</sup> Dyczek 2018, 554–5.

<sup>&</sup>lt;sup>64</sup> Tac., Ann. 13.53.2.

<sup>&</sup>lt;sup>65</sup> Frere 1987, 67ff.

<sup>&</sup>lt;sup>66</sup> *PLondon* 2851.

<sup>&</sup>lt;sup>71</sup> Colls *et al.* 1977, 111ff.; Van Enckevort 2009, 117; Whittaker 1994, 103, 108, 112.



FIG. 2. Early supply routes from the northern Adriatic basin to the Middle and Lower Danube regions as indicated by the distribution of Dressel 6B amphorae in Dalmatia, Pannonia and Upper Moesia. (*Red dots; after Egri 2008, fig. 1*)

shipping conditions and modes of propulsion varied considerably from place to place. As a consequence, the pre- and early-modern European riverscape boasted a great variety of ship types, each with their own areas of deployment and points of transhipment.<sup>73</sup> The resulting mosaic of river-navigation provinces required all kinds of mooring, revictualling, handling, storage and ship-maintenance facilities. This was no less true in Roman than in pre-modern times. In the context of Roman military supply, especially, exposed areas with challenging shipping conditions would be well served with static riverbank infrastructure to monitor, secure and support the river traffic.<sup>74</sup>

The textbook example of such a 'fortified corridor' is the Iron Gate system in present-day Serbia, with its dense chain of forts, fortlets, towpath and harbour facilities.<sup>75</sup> Trajan, before launching his first Dacian war in A.D. 101, took two years for improving the towpath and other infrastructure of this crucial corridor, which included a harbour basin at Prahovo/*Aquae* and a 3.2 km long canal to bypass the rapids at the Iron Gate proper (FIG. 3).<sup>76</sup> Earlier works on the towpath, in A.D. 92 and 46, had apparently been prompted by the resumption of Domitian's Dacian wars and Claudius' new commitments on the Lower Danube, respectively.<sup>77</sup> Interestingly, the earliest dated works on the towpath belong to A.D. 33/4, i.e. the late Tiberian period.<sup>78</sup> In those years, a similar disposition was starting to take shape along the Upper Danube between Hüfingen and Oberstimm.<sup>79</sup> The logistic vocation of this system is highlighted by the fort at Rißtissen, with its unusual collection of storage buildings. 'In all phases of the

- <sup>73</sup> France alone offers a bewildering variety: cf. Beaudouin 1985.
- <sup>74</sup> Graafstal 2017.
- <sup>75</sup> Towpath: Petrović 1990.
- <sup>76</sup> Prahovo: *CIL* III 1642 with Petrović 1991. Canal: Šašel 1973.
- <sup>77</sup> Šašel and Šašel 1963, nos 55, 56, 58.
- <sup>78</sup> Šašel and Šašel 1963, nos 57, 60.
- <sup>79</sup> Hüssen 2000; Kemmers 2004, 32–6.

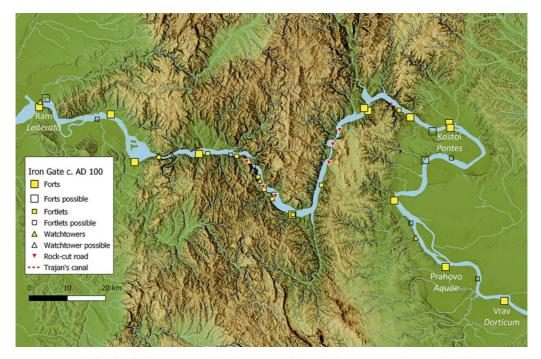


FIG. 3. Example of a 'fortified transport corridor': the system of forts, fortlets, towers and supporting infrastructure that accompanied the Danube's passage through the southern Carpathians. Reconstruction of the situation on the eve of Trajan's Dacian wars. (*Largely following Gudea 2001, 23 and 56–91, with a few modifications based on Jeczmienowski 2015 and the locations of the rock-cut towpath taken from Petrović 1990, fig. 1*)

military use of the base at Rißtissen between *c*. A.D. 45/50 and 110, the fort [...] fulfilled an important function as a central entrepot between Rhine and Danube, prior to the transit of commodities per ship down the Danube'.<sup>80</sup>

A third member of this early group of 'fortified corridors' is the chain of installations between Vechten and Valkenburg in the Rhine delta (FIG. 4).<sup>81</sup> In this secluded landscape, supply traffic would have run into all kinds of issues to do with security, propulsion and transhipment. The corridor broadly coincided with the zone where the tidal cycle would have governed towed river transport, so that a string of halting places with protected mooring facilities was required here. West of Vechten, the Rhine had several side branches and occasional parallel channels, potentially exposing supply traffic to the type of waterborne raiding Pliny had heard about, or perhaps witnessed, when stationed on the Lower Rhine around A.D. 47.<sup>82</sup> Van Dinter has noted that most forts in the Rhine delta were situated precisely at such nodal points in the riverscape.<sup>83</sup> The few known early watchtowers were placed such that they would visually cover long reaches or complete meanders of the river. In one case, a tower was moved 30 m

<sup>80</sup> Kemkes 2005, 68.

<sup>82</sup> Plin., HN 16.203, mentions dugouts carrying up to 30 'raiders' (*praedones*). Raiding activity by Chaucian 'pirates' was singled out by Tacitus as the trigger for Corbulo's operations against the Chauci in 47 (*Ann.* 11.18.1–2) and may earlier have provoked Gabinius' campaign of A.D. 41 (Cass. Dio 60.8.7).

Van Dinter 2013.

<sup>&</sup>lt;sup>81</sup> Graafstal 2017.

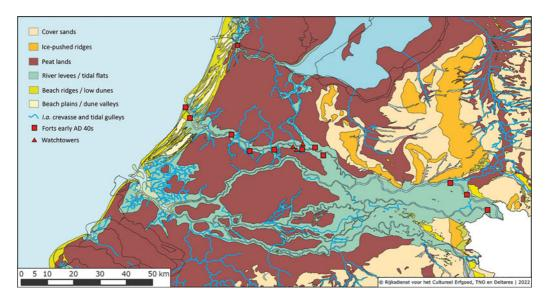


FIG. 4. Palaeogeographical map of the Netherlands c. A.D. 100. (Vos et al. 2020, cropped to the Rhine delta, with reduced legend and military installations of the early A.D. 40s added; © Rijksdienst voor het Cultureel Erfgoed, TNO en Deltares)

downstream, apparently to make up for a corresponding migration of the river bend.<sup>84</sup> It would appear that the river itself, or rather the traffic that travelled along it, was the prime object of security concerns.

# THE BUILD-UP FOR BRITAIN

It is now time to look at the finer chronology. Scholarly opinion had long suspected a close connection between the British invasion of A.D. 43 and the massive investment in the Rhine delta in the A.D. 40s. 'In all probability', Schönberger wrote in 1985, 'this policy arose from the fact that Claudius and his advisers had no plans for large-scale military activity in western Europe after the conquest of southern Britain, but were concerned rather with maximum security'.<sup>85</sup> But was this a *response* to the new commitments in Britain? Recent advances in Dutch archaeology now suggest that investment in the Rhine delta largely *preceded* the annexation of Britain.

It is now clear that the Rhine delta was a hotspot of military activity around A.D. 40. Caligula himself appears to have been there in the course of his nebulous northern campaign of 39–40, following a hibernation in Lyons and limited operations on the middle Rhine, possibly early in A.D. 40.<sup>86</sup> The Emperor's famous show of force against Oceanus<sup>87</sup>, whatever its objective, may actually have taken place on the adjacent North Sea coast. The father of Brinno, a leader of the local Cananefates, appears to have been an eyewitness (and made a mockery) of Caligula's

<sup>&</sup>lt;sup>84</sup> Graafstal 2017, 187.

<sup>&</sup>lt;sup>85</sup> Schönberger 1985, 355.

<sup>&</sup>lt;sup>86</sup> Barrett 2015, 173ff.

<sup>&</sup>lt;sup>87</sup> Suet., *Calig.* 46; Cass. Dio 59.25.1–3.

Sample	Structure	Species	Felling date
90080	Wall foundation	Ash	Autumn/winter 40
90132	South gate	Oak	41
90183	South gate	Ash	41
90973	South-west corner tower	Oak	41
90556	Barrack	Elm	Summer/winter 42
90641	Barrack	Elm	42
91034	Via principalis	Elm	42
90040	River quay	Elm	42
*Based on Polak	et al. 2004, 277–80.		

# TABLE 1. DENDROCHRONOLOGICAL DATINGS OF VARIOUS ELEMENTS OF THE EARLY ROMAN FORT AT ALPHEN AAN DEN RIJN IN THE WESTERN NETHERLANDS\*

beach battle.<sup>88</sup> More materially, staves of wine barrels inscribed with the Emperor's name, C CAE AUG GER, have been found at both Vechten and Valkenburg.<sup>89</sup> It had long been intuited that Valkenburg may well have derived its Latin name, *Praetorium Agrippinae*, from Caligula's mother, although its special vignette on the Tabula Peutingeriana seemed unexplained by the status of a normal auxiliary fort. In the autumn of 2020, a full-blown legionary fortress was discovered, partly new, partly pieced together from the 1985–8 excavations at the Marktveld site to the south-east of Van Giffen's famous *castellum* at Valkenburg village.<sup>90</sup> Structural timbers which can now be re-contextualised as part of the fortress's defences had earlier been dated to winter/spring 39/40 and  $39\pm6.^{91}$  An association with Germanicus' stay in the Rhine delta is an attractive option, but whether the fortress was built with a view to a planned British invasion, and whether it was ever completed, is a different matter.<sup>92</sup>

A marginally later foundation date is in evidence for Alphen aan den Rijn, two stations upstream. Major excavations in 2001–2 produced a surprising series of dendrochronological dates for the first three construction seasons at this site, starting in A.D. 41, and therewith for the building order of a fort generally (TABLE 1).<sup>93</sup> A second striking feature is the sharp spike of Caligulan coins: almost 66 per cent of the identified coins (n = 486). Two-thirds of those never received a countermark, which ought to mean that most of the local coin pool was supplied before the *damnatio memoriae* of Caligula. Of the countermarked Caligulan coins (n = 110), all but one of the legible ones read TICLAVIM, obviously the initials of Caligula's successor. This particular countermark appears to belong to Claudius' first years in power.<sup>94</sup> The clear implication is that, whatever had happened in the Rhine estuary in early A.D. 40, this had soon been followed up by the order, still under Caligula, to start work on a series of smaller installations in the Rhine delta.

Alphen was not alone. Apart from Valkenburg (45 per cent Caligula, n = 51)) we now also have the published coins of De Meern (n = 745). More than a quarter of the coin finds from the fort site proper are those of Caligula, 78 per cent of which have no countermark. This places the foundation

<sup>90</sup> Vos *et al.* 2021a and 2021b.

<sup>91</sup> The first from a pile formerly associated with the earliest Roman road (Hallewas and Van Dierendonck 1993, 18), but now tentatively attributed to the fortress rampart (Vos *et al.* 2021a, 27–8), the second from a post pad which now turns out to have supported an interval tower (Tol and Jansen 2012, 175; Vos *et al.* 2021a, 26).

<sup>92</sup> Post-excavation analysis is currently taking place, while an application for an integrative research project on all the previous work in the Valkenburg region has just been awarded by the Dutch Research Council (NWO). Based on the preliminary reports (Vos *et al.* 2021a; 2021b), there seems scope for several different scenarios, one serious possibility being that construction did not progress much further than the defences. See also n. 100.

<sup>93</sup> Polak *et al.* 2004, 249 with appendix 1.

<sup>94</sup> Kemmers 2004, 22–5.

<sup>&</sup>lt;sup>88</sup> Tac., *Hist.* 4.15.2.

<sup>&</sup>lt;sup>89</sup> Wynia 1999.

of De Meern also in c. A.D. 41, more or less synchronous with Alphen and Valkenburg.<sup>95</sup> The base at Vechten was four decades older and had a rather different coin pool, but it still has a notable Caligulan spike at 20.7 per cent (n = 696).<sup>96</sup> The start date of Woerden need not be much later.<sup>97</sup> Interestingly, the TICLAVIM countermark almost exclusively occurs in Lower Germany, with a near monopoly at Alphen and a strong presence at Valkenburg, i.e. the auxiliary fort at the village, and De Meern. This distribution suggests the local presence, in the Rhine delta and at the start of Claudius reign, of a person with the required 'authority and standing'.<sup>98</sup> Whatever the purpose and fate of the fortress at Valkenburg, which may have been a short-lived affair, the evidence for the smaller installations seems to point to a sustained build-up in the years leading up to the British invasion, with the first trees at Alphen felled in autumn/winter A.D. 40/1 and work continuing into 42.

It is important to note that, when this unusual string of installations was built in the Rhine delta in the early A.D. 40s, there was also continued investment in the area to the north. At Velsen, 30 km north of the Rhine mouth, a new major installation was constructed in Claudius' first years in power. Recently, a fortress in the vexillation size class (at least 11 ha) has been teased out of earlier finds and watching briefs, one of which had yielded a felling date of winter 42/3for a post pad.<sup>99</sup> One possible scenario is that this new installation functionally replaced the fortress at Valkenburg.<sup>100</sup> Like Valkenburg, Velsen occupied a turntable position at an intersection of major overland and water routes. This was clearly a nodal point, situated in the heartland of the 'minor' Frisians and close to an open-air sanctuary.<sup>101</sup> At that stage, their territory, roughly coinciding with the present-day province of North-Holland, was apparently still considered part of the Roman orbit. Pomponius Mela, writing in 43/4, could be taken to imply that Germania libera started on the right bank of Lake Flevo, the smaller precursor of the IJsselmeer.<sup>102</sup> It may well be that this 'minor' Frisia was the area where, a few years later, Corbulo was about to introduce Roman-style administrative institutions, indicative of formal administrative integration.<sup>103</sup> Velsen would have been ideally placed to monitor that delicate process.<sup>104</sup>

It all serves to underline that the Rhine delta forts of the early A.D. 40s were not built to mark and monitor the edge of Roman-held territory, but primarily to offer security and logistic support along a vital transport corridor through a difficul-to-monitor landscape. The corridor's southbound continuation, the *fossa Corbulonis*, which connected the Rhine and Meuse estuaries, is now believed to have had a precursor.<sup>105</sup> If so, this had largely silted up by A.D. 50, when a new watercourse was dug and lined with revetments, which may push the first canal to the early

- <sup>95</sup> Kemmers 2008, 11–12, 38.
- <sup>96</sup> Kemmers 2004, 33.
- <sup>97</sup> Blom en Vos 2008, 409–10.
- <sup>98</sup> Kemmers 2004, 45–7.

<sup>100</sup> Conceivably following new imperial mandata issued on the accession of Claudius or after Gabinius Chaucicus' successful campaign against the eastern coastal neighbours of the Frisii in A.D. 41 (Suet., *Claud.* 24.3; Cass. Dio

- 60.8.7).
  - <sup>101</sup> Bosman 2016, 62ff., 112ff.
  - <sup>102</sup> Pompon., *Geogr.* 3.24–5.
  - <sup>103</sup> Tac., Ann. 11.19.1.

<sup>104</sup> In this scenario, the unfinished fortress at Valkenburg may have been repurposed to offer temporary accommodation for supplies and personnel in the runup to A.D. 43, perhaps reflected in the slightly irregular lines of posts and pits in the central and rear zones (cf. Vos *et al.* 2021a, 31), and later retained and reorganised as a part of a wider military compound with various supporting functions in the logistic sphere (cf. Hallewas and Van Dierendonck 1993, fig. 17).

<sup>105</sup> De Kort and Raczynski-Henk 2014, 59–60, 63.

<sup>&</sup>lt;sup>99</sup> Volkskrant 20 November 2021; https://onh.nl/nieuws/groot-romeins-legerfort-ontdekt-in-Velsen (accessed 3 June 2022). The report (Bosman 2021) was still forthcoming when this paper was written. For the date: Bosman 1998, 26.

40s. The British connection of this corridor is further hinted at by the altar Claudius had put up at the Brittenburg, the lost fort at the Rhine debouchment.<sup>106</sup>

But the Rhine delta obviously was not the only continental outlet that mattered in the context of A.D. 43. The Atlantic ports of Gaul and Strabo's river outlets were also involved, as the distributions of amphora types like Haltern 70 and Richborough 527 illustrate.<sup>107</sup> The provenance of the fine wares imported to south Britain broadly confirms the continued importance of the Channel and Atlantic ports of Gaul for trade links with the new province.<sup>108</sup> Apart from Barzan on the Gironde, a number of traditional 'nodal points' on the north coast of Normandy and Brittany would have been involved.<sup>109</sup> It is now time to look how all those continental outlets were linked with the hinterland and the wider trade and supply networks of the Empire.

# THE MESSAGE OF THE MILESTONES

One archaeological category has been curiously neglected in this context; milestones.<sup>110</sup> Of course, *milliaria*, as a proxy of road-building, are not unproblematic. As monumental distance signs along the imperial highways they were highly charged with publicity potential. During the third-century anarchy, milestones duly came to serve as bill-boards expressing the loyalty of local administrative bodies.<sup>111</sup> An increased role for local authorities in road maintenance is manifest from the turn of the second century, with milestone series now often limited to particular civitates and the first expressions of civic pride occurring under Trajan.<sup>112</sup> However, for the first century patterns and practices are different. Early series with identical formulas tend to transcend *civitas* and even provincial boundaries.<sup>113</sup> In the first century, the dedicatory dative case is still rare, the nominative or ablative cases usually highlighting the Emperor's authorship.<sup>114</sup> Moreover, the geographical distribution is very uneven: in many cases, there appears to be a link with the Emperor's family background, his personal experience or impending visits, and this pattern continues into the Severan period (FIG. 5). Michael Rathmann, who has studied the material in detail, has concluded that, in the early Principate, 'the impulses to road-building', insofar as accompanied by milestones, should be qualified. 'in large part seem to have issued from the emperor'.<sup>115</sup>

To focus on the western provinces, under the first three Emperors, the milestones are confined to Spain, Africa and Narbonensis, with only one early Tiberian exemplar occurring in coastal Dalmatia. This is followed by a spike of early Claudian milestones in Gaul, Upper Germany, Raetia, Noricum and Dalmatia, with the bulk in Gaul and Germany dated to A.D. 43–45 (FIG. 6).<sup>116</sup> This curious surge has led Rathmann to suggest that the implied road-building campaign issued from Claudius' stay in Gaul in the months following the British invasion.<sup>117</sup> However, even Roman roads did not just appear overnight. One would guess that the imperial

<sup>106</sup> Or perhaps elsewhere in the estuary if the inscription in question was falsely assigned to the Brittenburg like others from Leiden-Roomburg: De Bruin 2019, 145.

- <sup>112</sup> Rathmann 2003, 105ff., 112.
- <sup>113</sup> Rathmann 2003, 56ff.
- <sup>114</sup> Rathmann 2003, 120–9.
- <sup>115</sup> Rathmann 2003, 67.
- <sup>116</sup> Rathmann 2003, 214–20.
- <sup>117</sup> Rathmann 2003, 69; Halfmann 1986, 172–3.

<sup>&</sup>lt;sup>107</sup> Morris 2010, 77.

<sup>&</sup>lt;sup>108</sup> For an overview: Morris 2010, 27–42, 53–94. For Fishbourne: Manley and Rudkin 2005, 75.

<sup>&</sup>lt;sup>109</sup> Wilkes 2004, 92–8 with fig. 13.

<sup>&</sup>lt;sup>110</sup> *Pace* Walser 1980.

<sup>&</sup>lt;sup>111</sup> Sauer 2014.

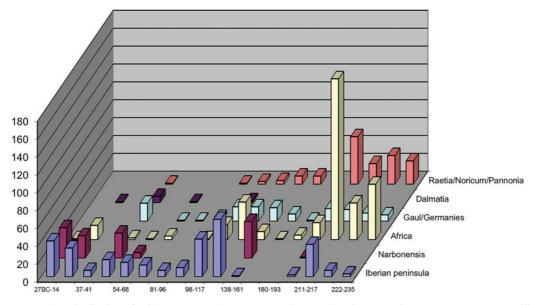


FIG. 5. The distribution of milestones over the western provinces under the successive Roman Emperors up till Severus Alexander. (*Based on the inventory of Rathmann 2003*)

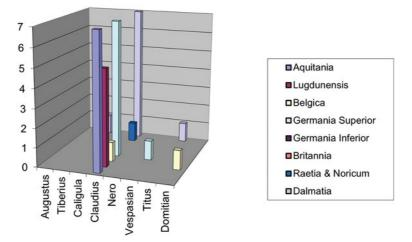


FIG. 6. The distribution of milestones over the north-western provinces under the Julian and Flavian Emperors. (*Based* on the inventory of Rathmann 2003)

highways, as nowadays, would often take several years to construct, as we happen to know of the *via nova Traiana*.<sup>118</sup> One would also assume that milestones were normally put in place upon, or

<sup>118</sup> Thomsen 1917, 35. Work on the Trajanic frontier road in Lower Germany appears to have started under Nerva, taken several years and progressed downstream sector-wise, to judge from milestones of Koblenz, Xanten and Nijmegen-Beek datable to A.D. 97 and 98–9 (*CIL* XVII.2 572, 574, 582, 584) and several dendrochronological dates of winter 99/100 from the central and western Netherlands (Hessing 1999, 151–3 and table 1).

TABLE 2. CLAUDIAN MILESTONES FROM THE NORTH-WESTERN PROVINCES IN CHRON	OLOGICAL
ORDER*	

1	<b>Corpus no.</b> XII 5493 = XVII/2	<b>Findspot</b> Arles	<b>Province</b> Narbonensis	AD 41 March–	TP I	IMP II	COS Des [II]
2	205 XII 5611 = XVII/2	Bouillargues	Narbonensis	December 41	Ι	Π	Des II
3	233 XII 5612 = XVII/2 234	Bouillargues	Narbonensis	41	Ι	Π	Des II
4—1		Beaucaire-Nîmes	Narbonensis	41 March– December	Ι	Π	Des II
15- 24		Montpellier-Nîmes	Narbonensis	41 March– December	Ι	Π	Des II
25	XII 5546 = XVII/2 156	Saint-Vallier	Narbonensis	43 25 Jan– summer	III	III	III
26	XII 5542 = XVII/2 148	Solaize	Narbonensis	43 25 Jan– summer	III	III	III
27	XIII 9055 = XVII/2 144	La Valbonne	Lugdunensis	43	III		III
28	XVII/2 525 = AE 1940, 156	Anse	Lugdunensis	43?	[III]	[III]	[III] Des [IIII]
29	XIII 9044 = XVII/2 530	Sacquenay	Germania Superior	43	III	III	III Des IIII
30	XIII 9046 = XVII/2 532	Choilley	Germania Superior	43	[III]	[I]II	I[II] Des IIII
31	AE 1995, 1152	Lannes	Germania Superior	43?	[III]	[III]	[III Des IIII]
32	XII 5476 = XVII/2 51	Pourcieux	Narbonensis	43 autumn	III	V	ш
33	XVII/2 549	Buzenol	Belgica	44	III[I]	VIII	II[I]I
34	XIII 9142 = XVII/2 566	Boppard	Germania Superior	[44]			Des
35	XIII 9143 = XVII/2 567	Kapellen-Stolzenfels	Germania Superior	44	[I]III	[VIII]	Des [IIII]
36	XIII 9145 = XVII/2 573	Koblenz	Germania Superior	44	IIII	VIII	Des IIII
37	XIII 8877 = XVII/2 328	Beaulieu	Aquitania	45	V	XI	
38	XIII 8919 = XVII/2 348	Vollore-Ville	Aquitania	45	V	XI	[III] Des IIII
39	XIII 8909 = XVII/2 349	Billom	Aquitania	45	V	XI	III Des IIII
40	XIII 8920 = XVII/2 352	Enval	Aquitania	45	V	XI	[III] Des [IIII]
41	XIII 8908 = XVII/2 344	Aigueperse	Aquitania	45	V	XI	III Des [I] III
42	XIII 8934 = XVII/2 381	Chauvigny, StPierre-les-Eglises	Aquitania	45	[V]	XI	[III] Des III [I]
43	XIII 8900 = XVII/2 428	Chadenac	Aquitania	45	[V?]	XI	III Des [IIII]
44	XIII 8976 = XVII/2 449	Le Manoir	Lugdunensis	45	V	[XI]	III Des [IIII]
45	XVII/2 415	Mespaul	Lugdunensis	[45]	[V]	[XI]	[III] [III]
46	XIII 9016 = XVII/2 411	Kerscao	Lugdunensis	45	V	XI	III Des IIII

Continued

	Corpus no.	Findspot	Province	AD	ТР	IMP	COS
47	V 8003 = XVII/4/1 1	Rabland	Raetia	46	VI	XI	Des IIII
48	V 8002	Cesio	Regio X	47 1–24 January	VI	XI	IIII
49	III 1698c	Gospodin vir	Moesia Superior	46	VI	XII	Des IIII
50	XVII/2 120a	Yvorne	Alpes Poeninae	47	VII	XII	IIII
51	XII 5528 = XVII/2	StSaphorin	Alpes Poeninae	47	VII	XII	IIII
	124						
52	XII 5666 = XVII/2	Sauvian	Narbonensis	47 mid-autumn	VII	XIIII	IIII
	288						
53	III 13329 = XVII/4	Bosansko Grahovo,	Dalmatia	47 mid-autumn	VII	XIIII	IIII
	276	Resanovci					
54	XVII/4 277	Drvar	Dalmatia	47 mid-autumn	VII	XIIII	IIII
55	III 13330 = XVII/4	Bosansko Grahovo,	Dalmatia	47 mid-autumn	VII	XIIII	IIII
	278	Bastasi					
56	III 13331 = XVII/4	Bastasi-Crljivica	Dalmatia	47 mid-autumn	VII	XIIII	IIII
	281						
57	XVII/4 282	Bosanski Petrovac-	Dalmatia	47 mid-autumn	[VII]	[XIII]	IIII
		Crljivica				Ι	
58	III 13335 = XVII/4	Ključ–Velagići	Dalmatia	47 mid-autumn	VII	XIIII	II[I]I
	294						
59	XVII/4 275	Peći	Dalmatia				
60	III 10175 = XVII/4	Trebinje, Zgonjevo	Dalmatia	47 late	[VII]	[XV]	IIII
	555						
61	V.698 =ILS 5889	Materija	Regio X	41–43			
62	III $5709 = XVII/4/1$	Zollfeld	Noricum	?			
	146						

#### TABLE 2. CONTINUED

<sup>\*</sup>The colours in the left margin correspond with the symbols in FIGS 7–8. The second column refers to the volumes of the *Corpus Inscriptionum Latinarum* (volumes in Roman numerals), *Année Epigraphique* (AE) and the *Inscriptiones Latinae* selectae (ILS). The final three columns give the number of tribunicial powers (TP), imperial salutations (IMP) and consulates (COS, Des referring to *consul designatus*), respectively.

towards, completion of road works.<sup>119</sup> Now, the problem is that several of Claudius' Gaulish milestones were placed in A.D. 43 already, while those in the Rhône valley actually *predate* the British invasion. In the Rhône delta, at what appears to be the stem of the 'tree' of road branches in Gaul, work was already taking place in A.D. 41. The 'Claudian' infrastructural project appears to have been initiated well before A.D. 43.

If we plot the stones on a map, an intriguing pattern emerges (TABLE 2, with FIGURE 7). The earliest *milliaria*, datable in 41, belong to the *Via Domitia* between Beaucaire and Montpellier (nos 4–14, later extended to Narbonne: 52), with a branch road from Nîmes to Arles (1–3). Interestingly, the building programme also involved the *Via Iulia Augusta* between Aix and the fleet base Fréjus (32), creating a firm Mediterranean baseline. Next there are two stones, dated to the first half of A.D. 43, from the road on the east bank of the Rhône, leading up to Lyon (25–26). To the same year belongs (the completion of) work on the roads from Lyon to Geneva (27) and up north along the Saône (28) – two main routes to the Rhine indicated by amphora distributions. Another crucial south–north axis was the road from Besançon to Langres (29–30), which was also delivered in A.D. 43, possibly as part of Strabo's route from Italy to the Channel coast, as suggested by the milestone from Lannes on the road from Langres to Naix (31).<sup>120</sup> Its more challenging Alpine extension may have followed a couple

<sup>&</sup>lt;sup>119</sup> The detailed work descriptions in the rock inscriptions of the Iron Gate, using the perfect tense and the ablative absolute, indicate that these at least had been placed upon completion of the job. Cf. Petrović 1986.

<sup>&</sup>lt;sup>120</sup> Strabo, Geogr. 4.6.11. Kasprzyk and Nouvel 2011, 24–25 with fig. 2.

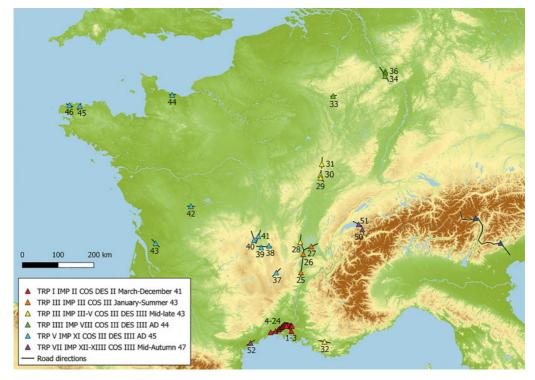


FIG. 7. The successive road-building initiatives in Gaul and Upper Germany as evidenced by the early Claudian milestones, based on TABLE 2. The colours of the triangles correspond with those in the left margin of TABLE 2.

of years later, as the milestones on the Martigny–Lausanne road suggest (50–51). The next stage, A.D. 44, involved the road from Reims to Trier (33), possibly geared to the Moselle, and the Rhine valley between Bingen and Koblenz (34–36). What we have here is a coherent system of roads geared towards the north, starting in 41 in the Rhône delta, then moving up the river and proceeding with the main routes to the crucial Rhine corridor via the Swiss lakes and the Saône valley, with the Besançon–Langres–Naix axis pointing to the Channel coast. With most of the road works delivered between 41 and 44, the combined thrust towards Britain seems unmistakable.

The next wave of milestones is equally interesting. These are consistently dated to A.D. 45. Again, a specific pattern emerges. Intriguingly, several remote Channel ports were serviced, including Bayeux (44) and Roscoff (45), as well as the main Atlantic hub on the Gironde, Saintes (43). A road leading to Poitiers from the east (38) may also be geared towards Saintes. The cluster of stones in the region around Clermont-Ferrand might, at first sight, be understood as part of a local road-building programme for the *civitas* of the Arverni, were it not for the fact that the neighbouring *civitas* of the Vellavi was also involved (37). Two milestones (38–39) indicate that the old Agrippan axis from Lyon to Saintes was part of the programme. It looks as though the capital of the Arverni was serviced as a regional node, with two milestones (40–41) signalling work on feeder roads from Montluçon and Autun, the capital of the *Haedui*. No. 37, from Beaulieu, is less easily understood, not least because of the difficult passage of the Cevennes, although in this case, too, a west-bound destination has been

proposed.<sup>121</sup> The A.D. 45 series, then, not only transcended *civitas* boundaries but involved two provinces. What appears to unite this disparate group is the wish to improve overland connections of some of the major *civitas* capitals of central and western Gaul with key ports on the Atlantic coast. It may be noted that Bayeux was also among the main ports prepared for the great British campaign of Septimius Severus.<sup>122</sup> The shift of emphasis to the west, corresponding with the first occupation of Britain, is obvious.<sup>123</sup> Claudius himself may have initiated this second wave while residing in Lyon for several months in late 43–early 44.<sup>124</sup>

#### A SHIFT TO THE EAST

With Thrace, Claudius's other new province, the hidden history is much the same. As we saw earlier, the traditional sources will not tell us whether Claudius' reorganisation of the Balkan provinces was set in motion by the murder of Rhoemetalces III in *c*. 45 or, inversely, whether the palace revolution in Thrace was simply a concomitant regime change. The date of the coup is somewhat uncertain as items in the *spatium historicum* of Eusebius' *Chronicle*, the sole source of our knowledge,<sup>125</sup> are known regularly to have migrated one or two years in the course of the complex transmission and re-formatting history of the work.<sup>126</sup> Is there a way to circumnavigate these uncertainties? The answer may again be in the roads that were to support the new commitments in the Lower Danube region. We have already seen that logistic preparation included works on the Iron Gate towpath, the *completion* of which is dated to 46.<sup>127</sup>

The milestones, again, are suggestive of a coordinated campaign, this time opening up a series of crucial Alpine and Dalmatian passes linking the Adriatic with the upper Danube (47–48, 62), the river Sava (53–59) and the central road node of the Balkans, Naissus (60: FIG. 8). To judge by the milestones, the two Dalmatian roads were only delivered in A.D. 47. However, these appear to be new routes which had to negotiate some difficult terrain, so that a start of work several years earlier seems a reasonable assumption. Support for this is provided by a rather overlooked, almost narrative milestone referring to the building of a road between Trieste and Rijeka across the Istrian peninsula, extending the baseline around the head of the Adriatic, in a striking parallel to the earliest Claudian works in the Rhône delta.<sup>128</sup> The road was built 'on the orders' (*iussu*) of Claudius by military personnel acting under the authority of the governor of an adjacent province, almost certainly Dalmatia, seeing that the legate in question was none other than Aulus Plautius, who went on to lead the British invasion of A.D. 43, taking one of the Pannonian legions, *IX Hispana*, with him.<sup>129</sup> This results in a narrow time window, with the date of delivery probably closer to 43 than 41.

Crucial evidence comes from the famous via Claudia. Its two surviving milliaria (47-48) explicitly name the Danube as the road's destination (ad flumen Danuvium), with the

<sup>121</sup> Grenier 1934, 47, underlines that this would have been a new route from Lyon to Aquitaine, with Bordeaux as its final destination. However, in light of the other early Claudian milestones, it cannot be excluded that the uppermost navigable point of the Lot was what mattered in this case.

<sup>123</sup> Grenier 1934, 47, n. 5, points out that, after the Roman conquest of south Britain, the roads to the Atlantic coast delivered in A.D. 45 would have acquired 'an imperial and military importance' comparable with the earlier Rhine-bound roads.

<sup>124</sup> Halfmann 1986, 172–3.

<sup>125</sup> Euseb., *Chron.* p. 180<sup>d</sup> Helm, copied by Syncellus, *Chron.* p. 631 Dindorf.

<sup>126</sup> Helm 1926, xxiii–v.

<sup>127</sup> The received number of tribunician powers (III, equating with A.D. 43) in the Claudian rock inscription *CIL* III 1698c at Gospodin vir has been corrected to VI (A.D. 46) by Petrović 1986, 46-7.

 $^{128}$  CIL V 698 = ILS 5889.

<sup>129</sup> Birley 2005, 22.

<sup>&</sup>lt;sup>122</sup> Deniaux 1992.



FIG. 8. The successive road-building initiatives in the Alpine and Dalmatian regions as evidenced by the early Claudian milestones, based on TABLE 2. The colours of the triangles correspond with those in the left margin of TABLE 2.

Cesiomaggiore stone identifying Altinum, the port at the head of the Adriatic, as the *caput viae* – a strong pointer to the road's purpose.<sup>130</sup> The stones were inscribed in late 46 and January 47, respectively. But, again, these would be the dates for the *completion* of work. Our good fortune is that we also have dendrochronological dates which ought to be a close indicator of the *start* of work. These pertain to two log roads that were part of the parallel Reschenpaß–Fernpaß and Brennerpaß routes. Of the former, which crossed the Lermoos bog, most timbers were harvested in autumn/winter of A.D.  $45/6^{131}$ ; for the latter, across the Eschenloher Moos, all trees were felled between May and August 43.<sup>132</sup> Work on this dual Alpine corridor was apparently going on between *c*. 43 and 46. The implication is that, like the British project, preparations for Claudius' reorganisation of the Balkans started about two years before the event.

#### PREPARING FOR PROVINCES (AND PERSONAL PRESTIGE)

The evidence of the road-building campaigns strongly suggests that the annexation of Britain, and probably that of Thrace too, rather than being triggered by extraneous events, was premeditated

<sup>130</sup> Grabherr 2006, 67–70.

<sup>132</sup> Zanier 2017 and 2018. See also the online Supplementary material: 'The Eschenloher Moos log road: passage for the Emperor?'.

<sup>&</sup>lt;sup>131</sup> Pöll 1998, 50, 53.

and carefully prepared, at least two years in advance.<sup>133</sup> Pretexts for occupation could be found, or fabricated, later, like the call for help by Verica or the coup against Rhoemetalces. The situation in Britain may have been deteriorating since Cunobelinus had died a couple of years earlier. However, with the end of his reign foreseeable and a pool of potential successors available, such unrest might have been neutralised with the usual, and extended, methods of Roman 'diplomacy' – if that was the preferred outcome. But in this case a Roman agenda appears to have been the hidden driver. A coherent road-building programme geared towards, and including, the Rhine corridor had been stagewise unfolding in Gaul and Upper Germany from Claudius' very first year in power. The fortified transport corridor in the Rhine delta, one of Britannia's early lifelines, had also been under construction from the very start of Claudius' reign, as the continuous series of dendrodates at Alphen indicates.

The first road works in the Rhône delta, advertised by the milestones of A.D. 41, must have been commissioned early in the same year at the latest. It is conceivable that this was just a quick refurbishment of existing infrastructure (the milestones' formula consistently speaks of *refecit*), commissioned right after Claudius' accession. But the stronger likelihood, perhaps, is that Claudius inherited, and simply continued, a project in progress, as with Mauretania.<sup>134</sup> The evidence from the Rhine delta, with its massive supply of Caligulan coinage and the start of work on its fortified corridor now firmly dated to Caligula's last year in power, unequivocally points to Claudius' predecessor as the instigator of what was to unfold in A.D. 41–43. The felling date of the trees for the rampart base of Alphen (autumn/winter 40/41), in particular, seem to confirm Barrett's carefully argued scenario that Caligula, whatever the initial plans for his great northern expedition, had to conclude, early in A.D. 40, that a successful invasion of Britain needed better logistic preparation.<sup>135</sup> This would almost certainly have included an upgrade of the port infrastructure at Boulogne, which makes sense of Caligula's order to build a lighthouse, probably there, in the wake of the A.D. 40 campaign.<sup>136</sup>

Suetonius says that Caligula launched his campaign 'on a sudden impulse'.<sup>137</sup> This cannot be true. Whatever the rationale of the German expedition and its relation with Britain, all the evidence points to an enormous operation. The campaign, even if not nearly fielding Dio's 200,000 or even 250,000 men,<sup>138</sup> would have required massive logistic support and careful preparation, as Suetonius well knew.<sup>139</sup> Caligula almost certainly was responsible for the raising of two new legions,<sup>140</sup> and these, again, would have to be fed, clothed, equipped, trained, paid and housed. Three short-lived and roughly contemporary installations of legionary size now are in the picture at Mainz-Weisenau, Ludwigshafen-Rheingönheim and Groß-Gerau-Wallerstädten.<sup>141</sup> The scale of preparatory troop movements and encampments, with *XV* and *XXII Primigeniae* apparently raised as replacement for the legions destined for Britain, is obvious. Barrett makes a strong case that Caligula's objective with his 'German campaign' always was to prepare and secure the launch-pad for a full-blown invasion of Britain, thereby emulating his father and

<sup>134</sup> The same conclusion is reached, on logistical grounds, by Fulford 2000, 45, 48.

- <sup>138</sup> Cass. Dio 59.22.1.
- <sup>139</sup> Suet., *Calig.* 43: 'collecting provisions of every kind on an unheard-of scale'.
- <sup>140</sup> Barrett 2015, 168–9.
- <sup>141</sup> Barrett 2015, 168–9.

<sup>&</sup>lt;sup>133</sup> If we follow the logistic figures of Fulford 2000, 41–45, and include the building of sufficient storage and port infrastructure, we arrive at a similar preparation time. It is 'out of the question' (45) that a project like the invasion of Britain could have been launched in direct response to an event like the flight of a British prince.

<sup>&</sup>lt;sup>135</sup> Barrett 2015, 167–85.

<sup>&</sup>lt;sup>136</sup> Suet., *Calig.* 46. Cf. Fulford 2000, 45, 48.

<sup>&</sup>lt;sup>137</sup> Suet., *Calig.* 43.

achieving what Caesar had abandoned.<sup>142</sup> This great undertaking must have been planned long before, probably soon after Caligula's accession, two years before the event.<sup>143</sup>

#### CONCLUSION

The detailed chronologies elaborated in this paper have a transcending meaning for the debate about the scope of Roman imperial policies. The Emperor obviously had far-reaching interests, if only in the sphere of personal prestige and public image, aspects studied in detail for Claudius by Osgood (FIG. 9).<sup>144</sup> He also certainly had a long and strong arm – the military apparatus commanded by his legates. It was the Emperor's key interest to keep this apparatus well paid, fed and otherwise supplied.<sup>145</sup> This is why frontiers and 'foreign policy' matter. New commitments often meant military investment which, in turn, required logistic preparation. It is here that we can best see imperial policy and foresight in action. The central concern always was to prepare and secure the stream of supplies. This could entail serious and structural investments, witness Trajan's works along the Iron Gate. A recent study argues that his investments reflect wartime conditions and that the Iron Gate would normally remain a bottleneck.<sup>146</sup> However, the volume of military supply in peacetime was not essentially different. After the dust had settled on the Balkans around A.D. 45/6, Novae continued to receive the latest fashions in Italic and Gaulish Samian in the following decades,<sup>147</sup> meaning that the Danubian supply line remained important. In the far west, likewise, connections with Britain continued to be upgraded after A.D. 43, witness the roads to the Atlantic ports of Gaul.

The nature and scale of logistic investment were such that, more often than not, at least two years of preparation were necessary. The roads to Saintes, Bayeux and Roscoff delivered in 45 would have been commissioned in 43, after the British invasion had proved successful, perhaps with Claudius himself overseeing things from Lyon. The preceding work on the Rhône–Rhine corridor had started early in A.D. 41 at the latest. The reorganisation of the Balkans appears to have been prepared in 43–45/6. The planning of Caligula's northern expedition would have started soon after his accession, two years before the event. We have seen that Trajan took at least two work seasons to pave the way to Dacia, while the frontier works that Hadrian was to inspect in 121/2 had been ordered in 119.<sup>148</sup> The occupation of south Scotland by Antoninus Pius, a relative walk-over effectuated by August 142,<sup>149</sup> was preceded by work on the *horrea* at Corbridge, the logistic turntable on Dere Street, in 139 and 140.<sup>150</sup> Severus' Scottish campaign of 208–211, likewise, appears to have been carefully prepared, with the roads to Boulogne and Bayeux delivered in time, in 207/8.<sup>151</sup> For the *start* of preparations for the *expeditio felicissima Britannica* we would, again, have to look for relevant dendro dates. The Rhine delta, gateway to Britain,<sup>152</sup> now has on offer the harbour basin of Forum Hadriani on

<sup>142</sup> Contra Malloch 2001, 556.

 $^{143}$  cf. the logistic figures and processing time involved in the raising and equipping of two new legions: Fulford 2000, 44–5.

<sup>145</sup> The Mediterranean base of the road-building programmes, as well as the range of items that have passed in the previous pages, suggest that what counted as key supplies were not just basic foodstuffs like grain, meat and fodder but also a range of commodities of Mediterranean origin, certainly in the first century. Cf. Fulford 2000, 44.

<sup>146</sup> Matthews 2018, 269–70.

- <sup>147</sup> Dyczek 2018, 554.
- <sup>148</sup> Graafstal 2018, 10ff.
- <sup>149</sup> Eck and Roxan 1995, 95.
- <sup>150</sup> *RIB* 1147–8.
- <sup>151</sup> Deniaux 1992
- <sup>152</sup> Graafstal 2020, 143.

<sup>&</sup>lt;sup>144</sup> Osgood 2011.




FIG. 9. Claudius overcoming Britannia. Relief from the Sebasteion at Aphrodisias in the Aphrodisias Museum. (Photo by Dick Osseman, licensed under the Creative Commons Attribution-Share Alike 4.0 International licence)

the Corbulo canal as well as one of the Zwammerdam barges (generally a good proxy for peaks of military activity), for both of which trees were felled in A.D. 205.<sup>153</sup> Finally, the German campaigns of Augustus come to mind, with the spring-board and supply streams prepared, possibly over several years, while the Emperor was managing affairs from Lyon (16–13 B.C.).<sup>154</sup>

This 2/3-year rule of thumb brings us to a somewhat uncomfortable observation. If we limit ourselves to the first and second centuries, we find that those rulers who lacked a military track record of their own typically launched a campaign on the northern frontiers in the second or third year after their succession: Caligula, Claudius, Domitian, Trajan, Antoninus Pius,

<sup>&</sup>lt;sup>153</sup> De Bruin 2019, 143, and Visser and Vorst 2023, 12, respectively.

<sup>&</sup>lt;sup>154</sup> Polak and Kooistra 2013, 397–8, with due reserve about the *clades Lolliana* of 16 B.C. being the trigger of it all.

<b>Emperor</b>	Accession (back in Rome)	<b>Campaign/journey</b>	Approximate interval
Caligula	March 37	October 39 German campaign	2½ years
Claudius	January 41	High summer 43 British invasion	2½ years
Domitian	September 81	Early 83? Chattan war	1½ years
Trajan	January 98	March 101 First Dacian war	3 years
Hadrian	August 117 (July 118)	Spring 121 Northern frontiers	Almost 3 years
Antoninus Pius Caracalla	July 138 February 211	<i>c</i> . 141 South Scotland August 213 Alamanni	Almost 5 years 3 years 2½ years

# TABLE 3. THE INCIDENCE OF IMPERIAL CAMPAIGNS ON THE NORTHERN FRONTIERS IN RELATION TO THE (EFFECTIVE) START OF THEIR REIGN

Commodus<sup>155</sup> and Caracalla (TABLE 3). In most cases, we see logistic build-up taking place in the preceding two or three years. For Domitian's Chattan war (83) and Caracalla's *expeditio Germanica* (213) we have, again, evidence for roads completed in time in the respective hinterlands.<sup>156</sup> With the exception of Antoninus Pius, the Emperor normally participated in person, albeit briefly in most cases. While the lack of military prestige has been recognised for most candidates, the inclusion of Trajan may surprise some. However, Michael Speidel has rightly underlined that the *optimus princeps*, on his accession, was not yet the great military man and would have felt a dire need to bolster up his battlefield credibility.<sup>157</sup> In Trajan's case, logistic preparations appear to have been set in motion shortly after his sudden promotion to the purple, while our 2/3-year rule of thumb suggests much the same for the others. It all serves to identify the northern 'barbarian' frontiers as reserved hunting-ground for newly enthroned Emperors with thin martial credentials – and remind us of the potentially predatory nature of the Roman state.

The protagonist of this paper, Claudius, has challenged us to probe beyond the anecdotal nature of imperial biography and the pretexts of Roman foreign policy. Although the modern usage and apparatus of 'policy' and 'strategy' almost render the terms useless in the ancient world, a restricted use advocated by Kagan and Osgood seems viable and helpful.<sup>158</sup> Most Emperors would have had clear objectives, even if some might have cared mainly about a reliable revenue and retinue. Paradoxically, it was precisely the limited means at their disposal and slowness of communication that forced them to set clear priorities and plan things well in advance. In this paper we have followed the trail of evidence left by two major foreign policy projects that marked the beginning of Claudius' reign. Far from a passive player who could do little more than respond to appeals, embassies and extraneous events, like the flight of Verica or the elimination of Rhoemetalces, we see an Emperor with clear goals who planned his projects years in advance – a reality almost irreparably distorted by the passive routine of the documentary sources and, above all, hostile senatorial historiography.

Department of Cultural Heritage/Museum Hoge Woerd, Municipality of Utrecht (NL) e.graafstal@utrecht.nl

# SUPPLEMENTARY MATERIAL

For supplementary material for this article, please visit https://doi.org/10.1017/S0068113X23000016.

<sup>158</sup> Kagan 2006; Osgood 2011, 26.

<sup>&</sup>lt;sup>155</sup> Graafstal 2018, 21.

<sup>&</sup>lt;sup>156</sup> AE 1993, 1209; 1985, 697–9, with Królczyk 2011, 206–7.

<sup>&</sup>lt;sup>157</sup> Speidel 2009, 124ff.

#### BIBLIOGRAPHY

- Ando, C. 2006: 'The administration of the provinces', in D.S. Potter (ed.), A Companion to the Roman Empire, Malden and Oxford, 177–92.
- Arioli, L. 2019: 'Roman pottery and trade networks: some notes on Italian sigillata in the lower Danube and in the north-western Black Sea', *Aristonothos* 15, 129–68.
- Barrett, A.A. 2015: Caligula: The Abuse of Power, 2nd edn, London and New York.
- Beaudouin, F. 1985: Bateaux des fleuves de France, Douarnenez.
- Birley, A.R. 2005: The Roman Government of Britain, Oxford.
- Blom, E., and Vos, W.K. 2008: Woerden-Hoochwoert: De opgravingen 2002–2004 in het Romeinse Castellum Laurium, de vicus en van het schip de 'Woerden 7', ADC Rapport 910, Amersfoort and Leiden.
- Bosman, A.V.A.J. 1998: 'Het archeologisch onderzoek', in A.V.A.J. Bosman, W.J. Bosman and M.D. de Weerd (eds), *De vroeg-Romeinse basis Velsen 2. Het onderzoek in het tracé van de drinkwatertransportleiding in de Zuiderscheg in September 1997*, Amsterdam, 25–48.
- Bosman, A.V.A.J. 2016: Rome aan de Noordzee: Burgers en barbaren te Velsen, Leiden.
- Bosman, A.V.A.J. 2021: Velsen 2: Het onderzoek naar de vroeg Romeinse basis in de periode 1945–2005, Dordrecht.
- Braund, D. 1984: Rome and the Friendly King: The Character of Client Kingship, London and Canberra.
- Burnett, A., Amandry, M., and Ripollès, P.P. (eds) 1992: Roman Provincial Coinage, I: From the Death of Caesar to the Death of Vitellius (44 BC-AD 69), London.
- Burton, G. 2002: 'The Roman imperial state (AD 14-235): evidence and reality', Chiron 32, 249-80.
- Colls, D., Étienne, R., Lequément, R., Liou, B., and Mayet, F. 1977: L'épave Port Vendres II et le commerce de la Bétique à l'époque de Claude, Archaeonautica 1, Paris.
- Creighton, J. 2000: Coins and Power in Late Iron Age Britain, Cambridge.
- Creighton, J. 2005: 'Links between the classical imagery in post-Caesarian Belgica and the rest of the Roman world', in J. Metzler and D. Wigg-Wolf (eds), *Die Kelten und Rom: Neue numismatische Forschungen*, Studien zu Fundmünzen der Antike 19, Mainz, 87–108.
- Creighton, J. 2006: Britannia: The Creation of a Roman Province, London and New York.
- Cunliffe, B. 2005: Iron Age Communities in Britain: An Account of England, Scotland and Wales from the Seventh Century BC until the Roman Conquest, 4th edn, London and New York.
- Cunliffe, B. 2013: Britain Begins, Oxford.
- Dannell, G.W. 1985: 'The Samian ware: discussion and conclusions', in Niblett 1985, 83-91.
- De Bruin, J. 2019: 'From The Hague to Britannia: Severan military activities along the North Sea coast (193– 235 AD)', in J. van Zoolingen (ed.), *AB HARENIS INCVLTIS. Artikelen voor Ab Waasdorp*, The Hague, 137–53.
- De Kort, J.W., and Raczynski-Henk, Y. 2014: 'The Fossa Corbulonis between the Rhine and Meuse estuaries in the western Netherlands', *Water History* 6, 51–71.
- Deniaux, E. 1992: 'Septime Sévère et les routes de la future Normandie', *Cahier des Annales de Normandie* 24, 191–9.
- Dmitriev, S. 2003: 'Claudius' grant of Cilicia to Polemo', Classical Quarterly 53, 286-91.
- Dyczek, P. 2016: 'Amphorae from the barracks of legio VIII Augusta and legio I Italica in Novae', *Rei* cretariae Romanae fautorum acta 44, 563–70.
- Dyczek, P. 2018: 'The fine ware supply of the earliest Roman units on the lower Danubian limes: the case of the First Cohort in Novae', *Rei cretariae Romanae fautorum acta* 45, 551–7.
- Eck, W., and Roxan, M.M. 1995: 'Two new military diplomas', in R. Frei Stolba and M.A. Speidel (eds), *Römische Inschriften – Neufunde, Neulesungen und Neuinterpretationen. Festschrift für Hans Lieb zum* 65. Geburtstag dargebracht von seinen Freunden und Kollegen, Arbeiten zur römischen Epigraphik und Altertumskunde 2, Basel and Berlin, 55–97.
- Egri, M. 2008: 'Roman campaigns in the Danube region: the olive oil supply from Augustus to Trajan', *Ephemeris Napocensis* 18, 45–56.
- Ehmig, U. 2003: Die römischen Amphoren aus Mainz, Frankfurter archäologische Schriften 4, Möhnesee.
- Fitzpatrick, A.P. 1989: Cross Channel Relations in the Later British Iron Age, with Particular Reference to the British Archaeological Evidence, unpub. PhD thesis, University of Durham.
- Frere, S.S. 1987: Britannia: A History of Roman Britain, 3rd edn, London and New York.

- Fulford, M. 2000: 'The organization of legionary supply: the Claudian invasion of Britain', in R.J. Brewer (ed.), *Roman Fortresses and their Legions*, Occasional papers of the Society of Antiquaries of London 20, London and Cardiff.
- Graafstal, E.P. 2017: 'River frontiers or fortified corridors?', in N. Hodgson, P. Bidwell and J. Schachtmann (eds), Roman Frontier Studies 2009. Proceedings of the XXI International Congress of Roman Frontier Studies (Limes Congress) held at Newcastle upon Tyne in August 2009, Oxford, 186–93.
- Graafstal, E.P. 2018: 'What happened in the summer of A.D. 122? Hadrian on the British frontier: archaeology, epigraphy and historical agency', *Britannia* 49, 1–33.
- Graafstal, E.P. 2020: 'Hadrian's Wall: the winding path of a Roman megaproject', *Archaeologia Aeliana* 5th series 49, 99–169.
- Grabherr, G. 2006: 'Die Via Claudia Augusta in Nordtirol: Methode, Verlauf, Funde', in E. Walde and G. Grabherr (eds), *Via Claudia Augusta und Römerstraßenforschung im östlichen Alpenraum*, Innsbrucker klassisch-archäologische Universitätsschriften 1, Innsbruck, 35–336.

Grenier, A. 1934: Manuel d'archéologie gallo-romaine, II, L'archéologie du sol, Paris.

- Grumeza, L. 2018: 'Stamped Hispanic amphorae from Roman *Dacia'*, *Rei cretariae Romanae fautorum acta* 45, 559–65.
- Gudea, N. 2001: 'Die Nordgrenze der römischen Provinz Obermoesien. Materialien zu ihrer Geschichte (86– 275 n. Chr.)', Jahrbuch des Römisch-Germanischen Zentralmuseums Mainz 48.2, 3–118.
- Halfmann, H. 1986: Itinera principum: Geschichte und Typologie der Kaiserreisen im römischen Reich, Heidelberger althistorische Beiträge und epigraphische Studien 2, Stuttgart.
- Hallewas, D.P., and Van Dierendonck, R.M. 1993: 'The Valkenburg-Marktveld and Valkenburg-the Woerd excavations, 1985–1988: a preliminary report', in R.M. van Dierendonck, D.P. Hallewas and K.E. Waugh (eds), *The Valkenburg Project I: Introduction and Detail Studies*, Nederlandse Oudheden 15, Amersfoort, 11–46.
- Helm, R. (ed.) 1926: Eusebius Werke, VII, Die Chronik des Hieronymus, 2, Lesarten der Handschriften und Quellen-kritischer Apparat zur Chronik, Die griechischen christlichen Schriftsteller der ersten drei Jahrhunderte 34, Leipzig.
- Hessing, W.A.M. 1999: 'Building programmes for the Lower Rhine *Limes*', in H. Sarfatij, W.J.H. Verwers and P.J. Woltering (eds), *In Discussion with the Past. Archaeological Studies Presented to W.A. van Es*, Zwolle-Amersfoort, 149–56.
- Hölscher, T. 2003: Language of Images in Roman Art: Art as a Semantic System in the Roman World, Cambridge and New York.
- Hüssen, C.-M. 2000: 'Die Donaugrenze von tiberisch-claudischer bis in frühflavische Zeit', in L. Wamser (ed.), Die Römer zwischen Alpen und Nordmeer, Mainz, 58–63.
- Isaac, B. 1990: The Limits of Empire: The Roman Army in the East, 2nd edn, Oxford.
- Jęczmienowski, E. 2015: 'The fortifications of the Upper Moesian Limes on the eve of Trajan's Dacian Wars', in A. Tomas (ed.), Ad fines imperii Romani. Studia Thaddaeo Sarnowski ab amicis, collegis discipulisque dedicate, Warsaw, 117–33.
- Kagan, K. 2006: 'Redefining Roman grand strategy', Journal of Military History 70, 333-62.
- Kasprzyk, M., and Nouvel, P. 2011: 'Les mutations du réseau routier de la période laténienne au début de la période impériale', in M. Reddé, P. Barral, F. Favory, J.-P. Guillaumet, M. Joly, J.-Y. Marc, P. Nouvel, L. Nuninger and C. Petit (eds), *Aspects de la romanisation dans l'Est de la Gaule*, Bibracte 21, Glux-en-Glenne, 21–42.

Kemkes, M. 2005: 'Ehingen-Rißtissen', in D. Planck (ed.), Die Römer in Baden-Württemberg, Stuttgart, 65-9.

- Kemmers, F. 2004: 'Caligula on the Lower Rhine: coin finds from the Roman fort of Albaniana (the Netherlands)', *Revue Belge de numismatique* 150, 15–49.
- Kemmers, F. 2008: 'De Romeinse muntvondsten van het terrein De Hoge Woerd in De Meern (gemeente Utrecht)', Jaarboek voor munt- en penningkunde 95, 1–64.
- Kolendo, J. 1998: 'Claude et l'annexion de la Thrace', in Y. Burnand, Y. Le Bohec and J.-P. Martin (eds), *Claude de Lyon, empereur romain. Actes du colloque Paris-Nancy-Lyon, Novembre 1992*, Paris, 321–32.
- Królczyk, C. 2011: 'Der Germanenfeldzug des Kaisers Caracalla im Lichte der epigraphischen Quellen', in S. Ruciński, C. Balbuza and C. Królczyk (eds), *Studia Lesco Mrozewicz ab amicis et discipulis dedicate*, Poznań, 203–20.
- Levick, B. 1999: Tiberius the Politician, rev. edn, London and New York.

- Lozanov, I. 2015: 'Roman Thrace', in J. Valeva, E. Nankov and D. Graninger (eds), A Companion to Ancient Thrace, Malden, Oxford and Chichester, 75–90.
- Luttwak, E.N. 1976: The Grand Strategy of the Roman Empire from the First Century A.D. to the Third, Baltimore and London.
- Malloch, S.J.V. 2001: 'Gaius on the channel coast', Classical Quarterly 51, 551-6.
- Malloch, S.J.V. 2004: 'The death of Ptolemy of Mauretania', Historia 53, 38-45.
- Manley, J., and Rudkin, D. 2005: 'A pre-A.D. 43 ditch at Fishbourne Roman Palace, Chichester' *Britannia* 36, 55–99.
- Mantovani, M. 1990: Bellum iustum: Die Idee des gerechten Krieges in der römischen Kaiserzeit, Bern.
- Mattern, S.P. 1999: Rome and the Enemy: Imperial Strategy in the Prinicpate, Berkeley, Los Angeles and London.
- Matthews, S.R. 2018: *The Logistics of Feeding the Roman Army on the Lower Danube*, unpub. PhD thesis, Royal Holloway, University of London.
- Mattingly, D. 2007: An Imperial Possession: Britain in the Roman Empire, 54 BC-AD 409, London.
- Mattingly, D. 2011: Imperialism, Power, and Identity: Experiencing the Roman Empire, Princeton and Oxford.
- Millar, F. 1977: The Emperor in the Roman World (31 BC-AD 337), London.
- Millar, F. 1982: 'Emperors, frontiers and foreign relations, 31 BC to AD 378', Britannia 13, 1–23.
- Millar, F. 1992: The Emperor in the Roman World (31 BC-AD 337), with a new afterword by the author, London.
- Morris, F.M. 2010: North Sea and Channel Connectivity during the Late Iron Age and Roman Period (175/ 150 BC-AD 409), BAR International series S2157, Oxford.
- Niblett, R. (ed.) 1985: *Sheepen: An Early Roman Industrial Site at Camulodunum*, CBA research report 57, London.
- Osgood, J. 2011: Claudius Caesar: Image and Power in the Early Roman Empire, Cambridge and New York.
- Petrović, P. 1986: 'La voie Romaine dans les Portes de Fer', Starinar 37, 41-52.
- Petrović, P. 1990: 'Die römische Strasse in Djerdap: ein Rekonstruktionsversuch', in H. Vetters and M. Kandler (eds), *Akten des 14. Internationalen Limeskongresses 1986 in Carnuntum*, Der römische Limes in Österreich 36, Vienna, 883–95.
- Petrović, P. 1991: 'Ein Donauhafen von Trajan bei dem Kastell Aquae (Moesia Superior)', in V.A. Maxfield and B. Dobson (eds), Roman Frontier Studies 1989: Proceedings of the XVth International Congress of Roman Frontier Studies, Exeter, 295–8.
- Pitts, M. 2010: 'Re-thinking the southern British oppida: networks, kingdoms and material culture', *European Journal of Archaeology* 13, 32–63.
- Polak, M., Kloosterman, R.P.J., and Niemeijer, R.A.J. (eds) 2004: Alphen aan den Rijn-Albaniana 2001– 2002: Opgravingen tussen de Castellumstraat, het Omloopkanaal en de Oude Rijn, Libelli Noviomagenses 7, Nijmegen.
- Polak, M., and Kooistra, L. 2013: 'A sustainable frontier? The establishment of the Roman frontier in the Rhine delta. Part 1: From the end of the Iron Age to the death of Tiberius (c. 50 BC–AD 37)', Jahrbuch des Römisch-Germanischen Zentralmuseums Mainz 60, 355–458.
- Pöll, J. 1998: 'Ein Streckenabschnitt der Via Claudia in Nordtirol: Die Grabungen am Prügelweg Lermoos/ Bez. Reutte 1992–1995', in E. Walde (ed.), Via Claudia: Neue Forschungen, Telfs, 15–112.
- Potter, D.S. 1996: 'Emperors, their borders and their neighbours: the scope of imperial mandata', in D.L. Kennedy (ed.), *The Roman Army in the East*, JRA Supplementary series 18, Portsmouth, RI, 49–66.
- Rathmann, M. 2003: Untersuchungen zu den Reichsstraßen in den westlichen Provinzen des Imperium Romanum, Beihefte der Bonner Jahrbücher 55, Mainz.
- Reuter, M. 1997: 'Zu den Befugnissen römischer Provinzstatthalter bei militärischen Bauprojekten', in W. Groenman-Van Waateringe, B.L. van Beek, W.J.H. Willems and S.L. Wynia (eds), Roman Frontier Studies 1995: Proceedings of the XVIth International Congress of Roman Frontier Studies, Oxford, 189–94.
- Rigby, V. 1985: 'The Gallo-Belgic wares: discussion and conclusion', in Niblett 1985, 74-82.
- Šašel, A., and Šašel, J. (eds) 1963: Inscriptiones latinae quae in Jugoslavia inter annos MCMXL en MCMLX repertae et editae sunt, Situla 5, Ljubljana.
- Šašel, J. 1973: 'Trajan's canal at the Iron Gate', Journal of Roman Studies 63, 80-85.
- Sauer, E. 2014: 'Milestones and instability (mid-third to early fourth centuries AD)', *Ancient Society* 44, 257–305.

- Schönberger, H. 1985: 'Die römischen Truppenlager der frühen und mittleren Kaiserzeit zwischen Nordsee und Inn', Bericht der Römisch-Germanischen Kommission 66, 321–497.
- Speidel, M.A. 2009: Heer und Herrschaft im Römischen Reich der Hohen Kaiserzeit, Mavors 16, Stuttgart.
- Thomsen, P. 1917: 'Die römischen Meilensteine der Provinzen, Syria, Arabia und Palaestina', Zeitschrift des Deutschen Palästina-Vereins 40, 1–102.
- Tol, A., and Jansen, B. 2012: Sleuven door de delta van de Oude Rijn. Plangebied Nieuw Valkenburg, gemeente Katwijk, inventariserend Veldonderzoek door middel van proefsleuven, Archol-rapport 172, Leiden.
- Tyers, P. 1996: Roman Pottery in Britain, London.
- Van Dinter, M. 2013: 'The Roman Limes in the Netherlands: how a delta landscape determined the location of the military structures', *Netherlands Journal of Geosciences* 92, 11–32.
- Van Enckevort, H. 2009: 'Hemispherical cups from the early Roman harbour Velsen 1 (NL): north Italian black eggshell ware and mould-decorated south Gaulish colour-coated Hermet 9 cups', in H. van Enckevort (ed.), *Roman Material Culture: Studies in Honour of Jan Thijssen*, Zwolle, 115–41.
- Visser, R.M. and Vorst, Y. 2023: 'Connecting ships: using dendrochronological network analysis to determine the wood provenance of Roman-period river barges found in the Lower Rhine region and visualise wood use patterns', *International Journal of Wood Culture* 2023, 1–29.
- Vos, P., Van der Meulen, M., Weerts, H., and Bazelmans, J. 2020: Atlas of the Holocene Netherlands. Landscape and Habitation since the last Ice Age, Amsterdam.
- Vos, W.K., Blom, E., Cornelisse, B., De Bruin, J., Loopik, J., Ruiter, A., Tol, A., and Van der Feijst, L. 2021a: 'A legionary fortress at Valkenburg: discovering a springboard for the conquest of Britannia?', *Current World Archaeology* 108, 24–31.
- Vos, W.K., Blom, E., De Bruin, J., Cornelisse, B., Van der Feijst, L., Loopik, J., Ruiter, A. and Tol, A 2021b: 'Ein neues Legionslager bei Valkenburg in den Niederlanden', *Der Limes* 15.2, 10–13.
- Walser, G. 1980: 'Die Strassenbau-Tätigkeit von Kaiser Claudius', Historia 29, 428-62.
- Wardle, D. 1992: 'Caligula and the client kings', Classical Quarterly 42, 437-43.
- Wheeler, E. 1993: 'Methodological limits and the mirage of Roman strategy', *Journal of Military History* 57, 7–41, 215–40.
- Whittaker, C.R. 1994: Frontiers of the Roman Empire. A Social and Economic Study, Baltimore and London.
- Wilkes, E. 2004: Iron Age Maritime Nodes on the English Channel Coast. An Investigation into the Location, Nature and Context of Early Ports and Harbours, unpub. PhD thesis, University of Bournemouth.
- Wilkinson, S. 2005: Caligula, London and New York.
- Wynia, S.L. 1999: 'Caius was here: the emperor Caius' preparations for the invasion of Britannia', in H. Sarfatij, W.J.H. Verwers and P.J. Woltering (eds), *In Discussion with the Past: Archaeological Studies Presented to W.A. van Es*, Zwolle/Amersfoort, 145–8.
- Zanier, W. (ed.) 2017: Die frührömische Holz-Kies-Straße im Eschenloher Moos, Münchner Beitrage zur Vor- und Fruhgeschichte 64, Munich.
- Zanier, W. 2018: 'Der römische Kaiser Claudius auf dem Holzweg?', Akademie aktuell der Bayerischen Akademie der Wissenschaften 65, 62–71.
- Zanker, P. 1988: The Power of Images in the Age of Augustus, Ann Arbor.