Earth

conservation

The challenge for science and technology

International Trade Fair and Congress for the Geosciences and Geotechnology



Cologne, 2 - 5 May


1995

he preservation of the natural habitats of the earth - both for ourselves and for our descendants - has for some time provided a common global objective for the fields of economics, science and politics and geotechnology. The earth sciences and geopolitics now have a true international forum - geotechnica, geotechnica presents the complete world spectrum of currently available earth science - and geotechnical-related specialist know-how under one roof - from mining to environmental technology, from detection of former waste disposal sites to redevelopment, from waste disposal to recycling, geotechnica presents it all. In parallel with this specialists event the geotechnica concress will take place once again from 3rd to 5th May. The general theme of the congress will be "Geosciences and geotechnology poised between ecology and economics - from resources to recycling" and will cover in-depth the essential life elements for continued human existence on planet Earth - soil and water, air and climate.

	rt of Europe
■ 500 exh	
The state of the s	professional visitors
■ 25,000 sq. metres of exhibiting space	
2,000 congress participants	
Commerce, 6th Floo	Aesse, German Chamber of Industry and or, Carolyn House, Dingwall Road, Croydon, . 081-681-81 66, Telefax 081-681-80 28
Commerce, 6th Floo	or, Carolyn House, Dingwall Road, Croydon,
Commerce, 6th Floo Surrey CR9 3PM, Te	or, Carolyn House, Dingwall Road, Croydon, . 081-681-81 66, Telefax 081-681-80 28 Exhibitor information Visitor information
Commerce, 6th Floo Surrey CR9 3PM, Te	or, Carolyn House, Dingwall Road, Croydon, . 081-681-81 66, Telefax 081-681-80 28 Exhibitor information
Commerce, 6th Floo Surrey CR9 3PM, Te	or, Carolyn House, Dingwall Road, Croydon, . 081-681-81 66, Telefax 081-681-80 28 Exhibitor information Visitor information

GSA Offers Four Journals

MONTHLY RESEARCH MONTHLY
TOPICAL & CONCISE



GSA Bulletin

Published continuously since 1890. An authoritative science journal of general geology, publishing 8 to 12 refereed, scholarly articles each month in the classical research-paper style. Covers a wide range of disciplines in terrestrial, extraterrestrial, and marine geology. The Comment and Reply section lets authors interact and carry on a productive dialogue. About 1700 pages annually. Profusely illustrated, including some color and occasional large inserts.

Geology

Undoubtedly the most popular and widely read general geological journal in print, each month bringing you 20 or more refereed articles that are concise (4-page maximum), current, and thought provoking, covering a wide range of geological subjects, including new investigations. The Geology Forum provides an arena for stimulating reader comments and responses on the articles. About 1150 pages annually. Profusely illustrated, includes color and occasional large inserts. The full-color covers are exceptional geological studies in themselves.

QUARTERLY



Applied Hydrogeology*

Quarterly journal of the International Association of Hydrogeologists (IAH), available to GSA members at the IAHmember price. Features peer-reviewed papers in theoretical and applied hydrogeology. Published in English, with abstracts also in French and Spanish. Describes worldwide progress in the science and provides an affordable and widely accessible forum for scientists, researchers, engineers, and practitioners. Papers integrate subsurface hydrology and geology with supporting disciplines.



& Engineering Geoscience* A joint, quarterly publication of the Association of **Engineering Geologists** (AEG) and the Geological Society of America (GSA). Includes refereed articles on applied topics in the environmental and hydrological geosciences, and special features like the Geology of Cities series; technical notes on current topics; a comment and reply forum; memorials to geologists of note; book reviews; and biographies on well-known geologists in the applied fields. It will feature new theory, applications, and case histories illustrating the dynamics of the fastgrowing, environmental and applied disciplines. Co-edited by AEG and GSA.

*Members of IAH and AEG receive these journals as part of their respective dues and should not order from GSA.



The Geological Society of America ■ P.O. Box 9140 ■ Boulder, CO 80301 USA ■ (303) 447-2020

To receive complete subscription information contact the GSA Journals Subscription Department

NOTES FOR CONTRIBUTORS

Contributions for publication, accompanied by a covering letter, should be addressed to The Editors, Geological Magazine, Department of Earth Sciences, Downing Street, Cambridge CB2 3EQ, England, or may be submitted through a member of the Editorial Advisory Board (addresses inside front cover). Rapid Communications should be clearly marked as such on the envelope. Submission implies that the manuscript has not been published previously nor currently submitted for publication elsewhere. Upon acceptance of a manuscript, the author will be asked to transfer copyright to the publisher.

All contributions, whether articles, correspondence or reviews, must be sent in triplicate and typed on one side of the paper, with wide margins and double-line spacing throughout, with a font size no smaller than 12 point Times equivalent. Any minor corrections should be made neatly in the typescript, leaving the margins clear. The author may provide the final version of the contribution on disk (PC or Mac format, 'Word' or 'Wordperfect') in addition to the paper copies. Contributions should follow the general style of papers in recent issues of the Magazine. The author is invited to nominate up to five possible referees, who will not necessarily be used.

Articles must be accompanied by a brief, informative rather than indicative, abstract. Headings should be set out clearly but not underlined. Primary headings should be in lower case, at margin, with arabic numeral; subheadings should be numbered 2.a., 2.b., etc., and tertiary headings 2.a.1., 2.a.2. No cross-references should be given by page number, but 'above' and 'below' should be used with the section specified, e.g. Section 2.a.2. The SI system of units should be used. Avoid acronyms. The author should mark in the margin of the manuscript where figures and tables may be inserted. References to points in larger works should, where possible, quote the page reference, e.g. Ager, 1981, p. 102. Authors alone are responsible for the correctness of their references. Use 'et al.' in the text only when there are four or more authors.

Rapid Communications should follow the style of articles and must be no more than four printed pages of the *Magazine* (approximately 5000 word-equivalents) including an abstract of no more than 100 words. These contributions will be dealt with by a streamlined schedule and should appear within six months from receipt. To meet this schedule, authors will be required to make revisions with minimal delay.

Discussions of papers which have already appeared in the Magazine are welcomed, subject to the four-page limit.

Tables should be typed with double-line spacing on sheets separate from the running text. Each table must have a caption that will make the data in the table intelligible without reference to the text.

Illustrations should be submitted at final publication size, and

separate parts should be labelled with lower-case letters, e.g. Figure 6a, b, c. The Author's name and figure number should be clearly marked on the back of each piece of artwork. Please draft figures for printing at either single column (80 mm) or double column (169 mm) width. The height of figure can vary in either width up to full print area height (240 mm). Illustrations should have scale bars, not 'x 40'. Redrafting may be required by the editors if major savings in print area can be achieved without loss of information. Detailed maps or multiple logs may well require a whole page and the size of the lettering should match the necessary reduction. Where necessary break a figure into two facing pages; folding figures will not be accepted. Landscape figures should have no lettering upside down on the final printed page. Avoid where possible gross disparities in lettering size on the drawing. Boxes of ornament should be explained within the figure, not in the caption. When designing ornament for computer-drawn line diagrams, use the ranges 10-60% tint and 60-120 dpi (= lpi) for best results. Figures composed of photographs should be glossy prints presented at publication scale. Each component part should be named with a lower-case letter and given a scale bar. Photographic artwork is numbered as part of the sequence of figures, not as separate plates. The Magazine will be able to publish a limited number of free colour plates each year; the editors will decide which plates to accept on their scientific merit. Authors submitting colour plates are asked to give detailed reasons why colour is necessary. Duplicates of illustrations should be sent, and may be prints or, preferably, photocopies reduced to final size. Figure captions must be typed with double-line spacing on sheets separate from the running text.

References must be double-spaced and spelt out in full, e.g. BROOKS, M. & JAMES, D. G. 1975. The geological results of seismic refraction surveys in the Bristol Channel, 1970-73. *Journal of the Geological Society, London* 131, 163-82.


Books should be cited as:

AGER, D. V. 1981. The Nature of the Stratigraphical Record, 2nd ed. London: Macmillan, 122 pp.

BOTT, M. H. P. 1973. The evolution of the Atlantic north of the Faroe Islands. In *Implications of Continental Drift to the Earth Sciences*, vol. 1 (eds D. H. Tarling and S. N. Runcorn), pp. 175-89. London, New York: Academic Press.

Unpublished work should normally be referred to in the text in parentheses as, for example, 'private communication' or 'unpub. Ph.D. thesis, Univ. London, 1988', and not included in the reference list unless in the press.

Fifty offprints of each paper will be provided free of charge. Additional offprints may be purchased according to a set scale of charges if ordered when the proofs are returned.



VOLUME 132

NUMBER 2


MARCH 1995

Geological Magazine

CONTENTS

CONTENTS	
Age of metamorphism in the Lesser Himalaya and the Main Central Thrust Zone, Garhwal India: results of illite crystallinity, 40Ar-39Ar fusion and K-Ar studies OLIVER, G. J. H., JOHNSON, M. R. W. & FALLICK, A. E.	139–149
Compressional and extensional tectonics in low-medium pressure granulites from the Larsemann Hills, East Antarctica CARSON, C. J., DIRKS, P. G. H. M., HAND, M., SIMS, J. P. & WILSON, C. J. L.	151–170
The Antrim-Galway Line: a resolution of the Highland Border Fault enigma of the Caledonides of Britain and Ireland RYAN, P. D., SOPER, N. J., SNYDER, D. B., ENGLAND, R. W. & HUTTON, D. H. W.	171–184
The stratigraphy, correlation, provenance and palaeogeography of the Skiddaw Group (Ordovician) in the English Lake District COOPER, A. H., RUSHTON, A. W. A., MOLYNEUX, S. G., HUGHES, R. A., MOORE, R. M. & WEBB, B. C.	185-212
Regnosaurus northamptoni, a stegosaurian dinosaur from the Lower Cretaceous of southern England BARRETT, P. M. & UPCHURCH, P.	213-222
The Holocene lithostratigraphy of Fenland, eastern England: a review and suggestions for redefinition WHEELER, A. J. & WALLER, M. P.	223-233
REVIEWS	235-250
PURLICATIONS RECEIVED	251_252

Printed in Great Britain by the University Press, Cambridge



https://doi.org/10.1017/S0016756800011705 Published online by Cambridge University Press

