

Gordon House, 276 Banbury Road, Oxford OX2 7ED England Tel/Fax: +44 1865 311914 e-mail: bar@archaeopress.com http://www.archaeopress.com

#### **NEW TITLES FROM ARCHAEOPRESS**

# Mapping Doggerland: The Mesolithic Landscapes of the Southern North Sea edited by Vincent Gaffney, Kenneth Thomson and Simon Finch

ISBN 9781905739141. Paperback, £19.99 xii+131 pages; illustrated throughout in colour and black and white



12,000 years ago the area that now forms the southern North Sea was dry land: a vast plain populated by Mesolithic hunter-gatherers. By 5,500 BC the entire area had disappeared beneath the sea as a consequence of rising sea levels. Until now, this unique landscape remained hidden from view and almost entirely unknown. The North Sea Palaeolandscape Project, funded by the Aggregates Levy Sustainability Fund, have mapped 23,000 km2 of this "lost world" using seismic data collected for mineral exploration. "Mapping Doggerland" demonstrates that the North Sea covers one of the largest and best preserved prehistoric landscapes in Europe. In mapping this exceptional landscape the project has begun to provide an insight into the historic impact of the last great phase of global warming experienced by modern man and to assess the significance of the massive loss of European land that occurred as a consequence of climate change.


# Art as Metaphor: The Prehistoric Rock-Art of Britain edited by Aron Mazel, George Nash and Clive Waddington

ISBN 9781905739165. Paperback, £19.95 x+256 pages; illustrated throughout in colour

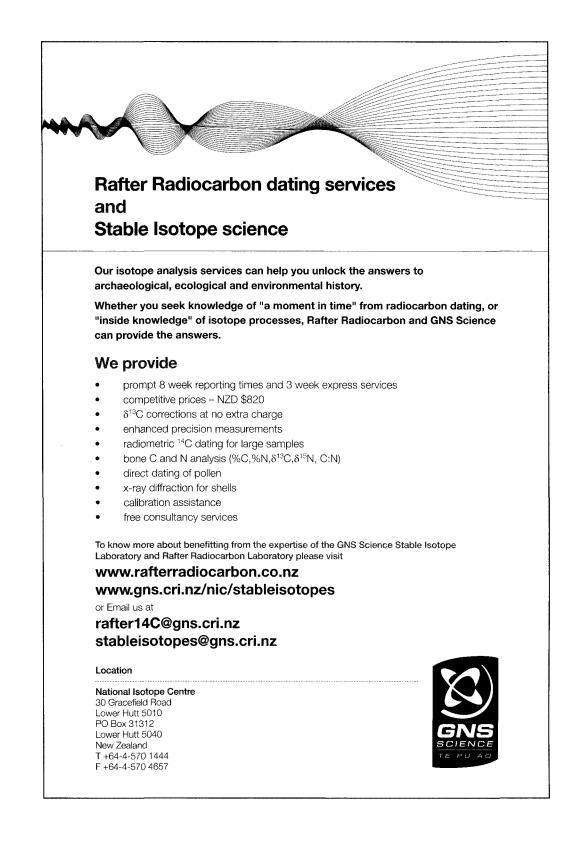
Enigmatic, esoteric and fascinating, the rock-art of the British Isles has for a long time been a well kept secret at home and abroad. However, dedicated work by rock-art researchers over the last few decades has seen the discovery of hundreds of new panels and the publication of several high quality regional surveys and numerous survey reports and academic articles, and the creation of a highly successful world-class website on Northumberland rock-art. British rock-art has arrived on the world stage.

Drawing on these exciting developments, this volume brings together a carefully selected collection of papers that cover British prehistoric rock-art from over 10,000 years ago. Some of the topics addressed include:

- • recent discoveries of Palaeolithic cave art and probable Mesolithic inscriptions
- new perspectives on Neolithic-Early Bronze Age and Pictish rock-art
- regional studies on the rock-art of Cumbria, Northumberland, North Yorkshire and South West Britain
- relationships between rock-art and ritual and funerary monuments and between rock-art and landscape
- experiential approaches to understanding passage grave art within
- chambered tombs
- the history of British rock-art research



A list of all Archaeopress books, with summaries, can be found at www.archaeopress.com




# THE GETTY









## THE LANGUAGE OF THE MUSES

THE DIALOGUE BETWEEN ROMAN AND GREEK SCULPTURE

#### Miranda Marvin

Contrary to the long-held thesis that Roman sculptures depicting ideal figures were copies of Greek originals, this book argues that Roman sculpture had its own unique style and ideals.

£65.00 HARDCOVER

### THE HERCULANEUM WOMEN

HISTORY, CONTEXT, IDENTITIES

Jens Daehner, Kordelia Knoll, Christiane Vorster, and Moritz Woelk

Presented here for the first time is the comprehensive story of the famous Herculaneum Women—three lifesize statues uncovered around 1710—including their discovery, history, and interpretation.

£32.50 HARDCOVER

#### POTS AND PLAYS

INTERACTIONS BETWEEN TRAGEDY AND GREEK VASE-PAINTING OF THE FOURTH CENTURY B.C.

#### Oliver Taplin

This interdisciplinary study opens up a fascinating interaction between art and theater, showing how the mythological vase-paintings of fourth-century-B.C. Greeks are informed by the myths enacted in tragedies.

£45.00 HARDCOVER

#### **ASHEN SKY**

THE LETTERS OF PLINY THE YOUNGER ON THE ERUPTION OF VESUVIUS

#### Illustrated by Barry Moser

Barry Moser's extraordinarily detailed and evocative relief engravings here illustrate Pliny the Younger's two famous letters describing the eruption of Mount Vesuvius in A.D. 79.

£12.95 HARDCOVER

At bookstores or from the ROUNDHOUSE GROUP (UK AND EUROPE) TEL 44 (0) 1237 474 474 · SALES@ROUNDHOUSEGROUP.CO.UK For U.S. orders: GETTY PUBLICATIONS · TEL 800 223 3431 WWW.GETTY.EDU



## Notes for Contributors

#### Antiquity aims to report new archaeological research, methods and issues of international significance in plain language to a broad academic and professional readership.

We ask prospective authors to consult previous issues of the journal and the full Notes for Contributors on our website at http://antiquity. ac.uk/contnotes.html.

Submissions for publication in the JOURNAL should be sent with a disc and hard copy to The Editor, *Antiquity*, King's Manor, York, YO1 7EP, UK, or by e-mail to editor@antiquity.ac.uk.

Text should be submitted in English in MS Word 2000 or a compatible program and have a maximum length of 5000 words. Please indicate the corresponding author. References should be in the Harvard format (*Antiquity* does not use footnotes or end-notes). For initial consideration, figures may be embedded in the Word file or submitted as low-resolution jpeg files, but please note our publication image requirements.

Papers submitted to the journal are peerreviewed by two or more referees. The Editor aims to make a decision on whether the paper is to be accepted within four to six months of receipt.

Authors whose papers are declined are notified via e-mail by the editor, and we can normally pass on part or all of the referees' reports to assist feedback.

Authors whose papers are accepted may be asked to send an updated, revised text and will need to send figures of publication quality. These should be sent as hard copy photographs or drawings or as TIFF files at 600 dpi (colour or monochrome photographs) and EPS files at 1200 dpi (line drawings) on a CD-ROM or Zip disk. Colour images should be prepared in CMYK; RGB should not be used. Authors may be asked if we can mount long tables and other data on our website. Authors will be asked to contribute towards the cost of publishing colour images. The charge is  $\pm 100$  per page with colour images.

Authors receive a free PDF of their paper, and may order offprints at a charge of £0.75 each (orders must be for 25 offprints or multiples thereof).

Submissions for publication in the **PROJECT GALLERY** on the website (http://antiquity.ac. uk/ProjGall/) should be e-mailed to editor@ antiquity.ac.uk as attachments. Text should be in MS Word and have a maximum length of 1000 words. Figures (colour or monochrome, maximum of 6 pictures) should be jpeg files at 72 dpi. Submissions for the Project Gallery are not peer-reviewed but the Editor may request changes before a submission is accepted. Authors will be asked to check their page before it goes live online.

#### **BOOKS FOR REVIEW**

We welcome books for review on archaeology and associated research. Please send books to the Reviews Editor, Dr Madeleine Hummler, at *Antiquity*, King's Manor, York YO1 7EP, UK. E-mail: mrh106@york.ac.uk.

#### **BACK ISSUES**

It is now possible to download single articles from *Antiquity* since 1927. Please see http:// antiquity.ac.uk for further details. If you would like to purchase hard copy back issues, please contact:

Portland Customer Services Commerce Way Colchester CO2 8HP Tel: +44 (0)1206 796351 Fax: +44 (0)1206 799331 sales@portland-services.com

## **ANTIQUITY 2008 Subscription Order Form**

#### **Contact Details**

Name:
Delivery Address (include post/zip code and country)
Telephone:Fax
Email:

Premium:	printed and online version of the journal AND access to the electronic archive of previous issues back to 1927					
Combined:	printed and current online versions of the journal					
Print only:	printed version of the journal					
Online only:	online current version of the journal					

#### **Journal Subscription**

] 2	IK £ 256 143	VAT (see note) (+£24.06 VAT) (+£10.30 VAT)	US \$ 473 264	€ 380	Tick box	UK £ 75	VAT (see note) (+£7.05 VAT)	US \$ 140	€ 108
						75	(+£7.05 VAT)	140	108
] ] ]	143	(+£10.30 VAT)	264	000					
	-	(1~10.00 */(1))	204	209		59	(+£4.25 VAT)	110	87
] 1.	128	n/a	237	187		53	n/a	100	82
] 1.	121	(+£21.18 VAT)	225	182		37	(+£6.48 VAT)	70	56
] 18	8.50		38	28		18.50		38	28
		] 121 ] <i>18.50</i>							

TOTAL COST UK£/US\$/€ .....

Note: VAT will be due on the online element of subscriptions from the UK and from non-registered subscribers elsewhere in the EU.

EU customers should provide their VAT number:

#### **Method of Payment**

	One off payment for 2008	Card: Visa / MasterCard / American Express / Eurocard / Switch / Connect							
only by Credit	only by Credit Card	Card No:							
	Continuous annual payment by Credit Card	Valid from: Expiry Date Issue No	:						
		Card holder's name (as it appears on card)							
		Card holder's address (if different to delivery)							
		Signature Date							
	Cheque or postal order	Please make cheque payable to Portland Customer Services.							
	Bank Transfer	Make payment to <b>Portland Customer Services</b> , NatWest Bank Pic, 25 High Stru- Colchester CO1 1DG, UK. <b>Account # 01863630</b> — <b>Sort Code: 60-06-06</b> Please include full name and reason for transfer i.e. Antiquity subscription and supply us with details of your transfer, date of transaction, amount and the bank from which you are transferring.							
	Direct Debit	Please send me a direct debit mandate form							
	Proforma Invoice	Please send me a proforma invoice							

Discounts may be available for students and institutions in developing countries. Please apply to the Editor for details.

#### Please send form and payment to:

Portland Customer Services, Commerce Way, Colchester CO2 8HP, UK Tel: +44 (0)1206 796351 Fax: +44(0)1206 799331 email: sales@portland-services.com www.portland-services.com



Gordon House, 276 Banbury Road, Oxford OX2 7ED England Tel/Fax: +44 1865 311914 e-mail: bar@archaeopress.com http://www.archaeopress.com

#### **NEW TITLES FROM ARCHAEOPRESS**

#### Mapping Doggerland: The Mesolithic Landscapes of the Southern North Sea edited by Vincent Gaffney, Kenneth Thomson and Simon Finch ISBN 9781905739141. Paperback, £19.99

xii+131 pages; illustrated throughout in colour and black and white

Dependence production of the function of the fu

12,000 years ago the area that now forms the southern North Sea was dry land: a vast plain populated by Mesolithic hunter-gatherers. By 5,500 BC the entire area had disappeared beneath the sea as a consequence of rising sea levels. Until now, this unique landscape remained hidden from view and almost entirely unknown. The North Sea Palaeolandscape Project, funded by the Aggregates Levy Sustainability Fund, have mapped 23,000 km2 of this "lost world" using seismic data collected for mineral exploration. "Mapping Doggerland" demonstrates that the North Sea covers one of the largest and best preserved prehistoric landscapes in Europe. In mapping this exceptional landscape the project has begun to provide an insight into the historic impact of the last great phase of global warming experienced by modern man and to assess the significance of the massive loss of European land that occurred as a consequence of climate change.


# Art as Metaphor: The Prehistoric Rock-Art of Britain edited by Aron Mazel, George Nash and Clive Waddington

ISBN 9781905739165. Paperback, £19.95 x+256 pages; illustrated throughout in colour

Enigmatic, esoteric and fascinating, the rock-art of the British Isles has for a long time been a well kept secret at home and abroad. However, dedicated work by rock-art researchers over the last few decades has seen the discovery of hundreds of new panels and the publication of several high quality regional surveys and numerous survey reports and academic articles, and the creation of a highly successful world-class website on Northumberland rock-art. British rock-art has arrived on the world stage.

Drawing on these exciting developments, this volume brings together a carefully selected collection of papers that cover British prehistoric rock-art from over 10,000 years ago. Some of the topics addressed include:

- recent discoveries of Palaeolithic cave art and probable Mesolithic inscriptions
- new perspectives on Neolithic-Early Bronze Age and Pictish rock-art
- regional studies on the rock-art of Cumbria, Northumberland, North Yorkshire and South West Britain
- relationships between rock-art and ritual and funerary monuments and between rock-art and landscape
- experiential approaches to understanding passage grave art within
- chambered tombs
- the history of British rock-art research




A list of all Archaeopress books, with summaries, can be found at www.archaeopress.com

# New titles from Thames & Hudson

## The Complete Pyramids Mark Lehner


'A fine book, well illustrated, making intelligent use of computer graphics and entertaining in the midst of the densest detail' The Times Literary Supplement

Powerful symbols of remote antiquity, the pyramids have intrigued and entranced generations. In *The Complete Pyramids*, now out in paperback, Mark Lehner surveys the pyramids' history, building and use in unprecedented scope and detail, looking at



both their practical aspects – the quarries, ramps and tools used in their construction – as well as the conceptual – their cosmology and iconography, and the intriguing Pyramid texts.

556 illustrations, 83 in colour 25.4 x 19.2cm 256pp ISBN 978 0500 285473 **£14.95** pb



The Complete Valley of the Kings

Tombs and Treasures of Egypt's Greatest Pharaohs Nicholas Reeves and Richard H. Wilkinson

New in paperback, this book presents an indepth account of the Valley of the Kings, visited by millions and famous throughout the world as the burial place of the great New Kingdom pharaohs. Reeves and Wilkinson, G.A.D. Tait Curator of Egyptian and Classical Art at Eton College and Professor of Egyptian Archaeology at the University of Arizona respectively, bring together

the Valley's art, archaeology and history in an exciting narrative to create both an essential sourcebook and an entertaining guide for scholars and travellers alike.

532 illustrations, 76 in colour 25.4 x 19.2cm 224pp ISBN 978 0500 284032 £14.95 pb



www.thamesandhudson.com