Jnl of Ecclesiastical History, Vol. 74, No. 3, July 2023. © Cambridge University Press 2023. 571 This is an Open Access article, distributed under the terms of the Creative Commons Attribution licence (http://creativecommons.org/licenses/by/4.0/), which permits unrestricted re-use, distribution and reproduction, provided the original article is properly cited. doi:10.1017/S0022046922002044

Between Kingdom and Empire: the Social Power of Dutch Missionary Maps, 1850–1940

by DAVID M. L. ONNEKINK Utrecht University E-mail: d.m.l.onnekink@uu.nl

Between about 1850 and 1940 the Dutch Protestant missionary movement reached its ascendancy and set out to establish the kingdom of God in overseas territories. In doing so, mission became inextricably linked with Dutch imperialism. This article investigates this connection through the lens of cartography. Missionary maps of the world in general and the colonies in particular were produced and distributed in schools and churches to inform a Dutch audience about mission and to gather support. This article concludes that mission and imperialism were different strands that became increasing entangled towards the end of the nineteenth century.

In 1891, the Utrecht pedagogue Evert Nijland (1854–1909) published a magnificent missionary map of the Dutch East Indies.¹ A school director of the Utrecht Dutch Reformed School as well as member of the

ABCFM= American Board of Commissioners for Foreign Missions; *BMGN= Bijdragen en Mededelingen der Geschiedenis van Nederland*; NZG = Nederlandsch Zendelings Genootschap Full-scale maps to accompany this article are provided as an online link at <<u>https://doi.org/10.1017/S0022046922002044</u>>, numbered alphabetically A–G; smaller segments of some of these maps are included in the text, numbered 1–4.

An early version of this research was presented as the endowed bi-annual Parrish Lecture of the History Department of Kansas State University, 27 March 2018. The article was partly written at the Netherlands Institute of Advanced Studies in Amsterdam thanks to an alumni fellowship in the summer of 2019. I am thankful for the critical feedback of Martha Frederiks, David Trim and Gerrit Knaap, and to the participants of the 'Turning Points in Global Mission History' colloquium at the Royal Netherlands Institute in Rome, 10–12 September 2019. Thanks to Kate Delaney for editing the text. I also thank the two anonymous referees of this JOURNAL for their comments. Any shortcomings or mistakes are obviously my own.

¹ Evert Nijland, Zendingskaart van Oost- en West-Indië, Utrecht 1891. An online highresolution scan is available at https://www.uu.nl/en/special-collections/ board of Utrecht Missionary Society, Nijland was a keen amateur geographer and ethnologist and also produced a series of school plates with depictions of everyday life in the Dutch East Indies.² The map showed the Dutch East Indies archipelago and marked the activities of missionary societies as well as the administrative centres of the colonial government. Believing the map to be of 'general Dutch interest', Nijland solicited the Dutch government to adopt and rework the map to become '*the* schoolmap of the Indies'.³

Nijland's colonial and missionary map is a fine example of how in the nineteenth century mission and empire were perceived to be symbiotic, and as such supports a long-standing view prevalent in postcolonial scholarship.⁴ Over the last decade, however, in British revisionist historiography a more complex picture has emerged about their relationship. Many missionaries saw empire as a divine opportunity to spread the Gospel, but precisely for this reason they could be critical of empire when it hindered rather than facilitated the spread of the Gospel.⁵ For the goal of mission was not to establish empire but to extend the kingdom of God. Although the colonial government recognised the uses of mission, it initially rather impeded and later regulated missionary efforts. Revisionism invites historians to refocus the debate and question the paradigm of mission as a function of empire. As Andrew Porter has stated with regard to nineteenthcentury British mission, 'Although missions could not avoid empire, they were determined to put it in its place.'6 This ties in with the historiography on the cultural impact of empire, the central point in the Porter-MacKenzie debate. Bernard Porter argued that the British Victorian public was largely unacquainted with empire, whereas historians such as Catherine Hall and John MacKenzie, contrariwise, argued that British

digital-exhibitions-of-special-material/missionary-cartography/colonial-maps/zendingskaart-van-oost-en-west-indie-1891>.

² P. C. Molhuijsen and others (ed.), *Nieuw Nederland biografisch woordenboek*, Leiden 1911–37, iii. 923–4. An obituary and portrait of Nijland are in E. Hobma, 'In memoriam E. Nijland', in *Nederlandsch Zendingsjaarboekje voor het jaar 1910*, The Hague 1910, 78–82, and Evert Nijland, *Schoolplaten van Nederlands Oost Indië*, 12 school plates, Utrecht 1897.

³ 'algemeen Nederlandsch belang', '*de* schoolkaart voor Indië': Hobma, 'In memoriam E. Nijland', 80.

⁴ For instance Paul Gifford, *Christianity, development and modernity in Africa*, London 2015, and Catherine Hall, *Civilising subjects: metropole and colony in the English imagination*, 1830–1867, Chicago 2002.

⁵ For instance Andrew Porter, Religion versus empire? British Protestant missionaries and overseas expansion, 1700–1914, Manchester 2006; Dana L. Robert (ed.), Converting colonialism: visions and realities in mission history, 1706–1914, Grand Rapids, MI 2008; and Brian Stanley, The Bible and the flag: Protestant missions and British imperialism in the nine-teenth and twentieth centuries, Leicester 1990.

⁶ Porter, *Religion versus empire*?, 330.

society and culture were saturated with empire.⁷ To what extent did ordinary people identify or concern themselves with empire?

In The Netherlands the historiographical debate about the tangled relationship between empire and mission has simply not yet taken place. Indeed, in a historiographical overview of the Dutch debate on empire in 1998, Maarten Kuitenbrouwer ignored mission altogether. In his monumental 1998 overview of the Dutch East Indies, J. de Jong only fleetingly remarked on mission, and the same holds true for Jur van Goor's 1994 overview of the history of the Dutch colonies.⁸ In 2013 Remco Raben, in a historiographical survey of Dutch colonial historiography, observed that 'little work has been done on philanthropic and missionary societies in the Netherlands'.⁹ In 2021, Maaike Derksen still noted that unlike in British historiography, 'the role of Christian missions in the Dutch colonial past has hardly been acknowledged and the connection between missionary activity and colonialism has never been systematically and thoroughly problematized or researched'.¹⁰

Even so, Dutch historiography yields a range of fragmented images of the relationship between mission and empire. Jur van Goor emphasised the somewhat paradoxical relationship between mission and the colonial government, but had relatively little to say about Protestant mission.¹¹ Robert Woodberry stressed the obedient attitude of Dutch missionaries in relation to their British counterparts.¹² However, Sita Thamar van Bemmelen emphasised how German missionaries were trailblazers of the Dutch empire in North Sumatra.¹³ Maaike Derksen believed that Catholic missionaries were essential in the cultural colonisation of the Dutch East Indies.¹⁴ No coherent picture arises from these observations, but

⁷ Bernard Porter, *The absent-minded imperialists: empire, society, and culture in Britain,* Oxford 2004; John MacKenzie, "Comfort" and "conviction": a response to Bernard Porter', *Journal of Imperial and Commonwealth History* xxxvi (2008), 659–68.

⁸ Maarten Kuitenbrouwer, 'Het imperialisme-debat in de Nederlandse geschiedschrijving', BMGN cxiii/1 (1998), 56–73; J. J. P. De Jong, De waaier van het fortuin: van handelscompagnie tot koloniaal imperium: de Nederlanders in Azië en de Indonesische archipel, 1595–1950, The Hague 1998; Jur van Goor, De Nederlandse koloniën: geschiedenis van de Nederlandse expansie, 1600–1976, The Hague 1994.

⁹ Remco Raben, 'A new Dutch imperial history? Perambulations in a prospective field', *BMGN* cxxviii/1 (2013), 5–30 at pp. 25, 26.

¹⁰ Maaike Derksen, 'Embodied encounters: colonial governmentality and missionary practices in Java and South Dutch New-Guinea, 1856–1942', unpubl. PhD diss. Radboud University, Nijmegen 2021, 3. ¹¹ Van Goor, *De Nederlandse koloniën*.

¹² Robert D. Woodberry, 'The missionary roots of liberal democracy', American Political Science Review cvi/2 (2012), 244-74.

¹³ Sita Thamar van Bemmelen, 'Op de bres voor verlaten vrouwen: scheidingsrecht en geweten in Sumatra's Westkust', in Marieke Bloembergen and Remco Raben (eds), *Het koloniale beschavingsoffensief: wegen naar het nieuwe Indië, 1890–1950*, Leiden 2009, 81–104 at pp. 82–5. ¹⁴ Derksen, 'Embodied encounters'. perhaps Wim van den Doel's tentative conclusion comes closest to some sort of consensus. In his view, the relationship between the colonial government and Protestant missionaries was strained in the early nineteenth century but became more harmonious towards the late nineteenth and early twentieth centuries.¹⁵ The paradox of the complex relationship between mission and empire is further clarified by Thom van den End, who argued that Dutch missionaries criticised aspects of colonial government but not so much colonialism or its civilising mission as such.¹⁶ This view is congruent with the recent study of Matthijs Kuipers about popular imperialism in The Netherlands.¹⁷

Since missionaries reported at length to the Dutch home front about their efforts, Van den End argued that 'Mission was an important channel in The Netherlands for information about the Dutch East-Indies.'¹⁸ In a programmatic historiographical survey in 2013 Remco Raben also believed that 'In many ways, [missionaries] have been instrumental in informing a wider public in The Netherlands of the situation in the colonies, and instilling them with an emotional involvement with the situation overseas.' In short, he proposed that missionaries 'enhanced the imperial awareness in The Netherlands'.¹⁹

The purpose of this article is to test Raben's proposition through the lens of missionary maps. The central question is: 'Did missionary cartography support the extension of the Kingdom of God or the Dutch empire?' As the Nijland map example shows, missionary maps are an excellent resource to study the relationship between mission and empire. Although missionary cartography is well-known to historians, a systematic study of this phenomenon is still lacking. In 1993 Ruth Kark pointed to this 'reservoir of cartographical sources' that remained unexplored.²⁰ Since then some research into missionary maps has taken place, but it has not led to an overview or deeper understanding of the phenomenon. In the context of the nineteenth and early twentieth centuries, these maps provide a window on European attitudes on the extra-European world and the relationship between mission and empire. As the Nijland map shows, missionary

¹⁵ Wim van den Doel, Zo ver de wereld strekt: de geschiedenis van Nederland overzee vanaf 1800, Amsterdam 2011.

 16 Th. Van den End, 'Transformatie door informatie? De bijdrage van de Nederlandse zending aan de opinievorming over het koloniale bestel', *Tijdschrift voor Geschiedenis* cv (1992), 429–45 at pp. 434–6.

¹⁷ Matthijs Kuipers, A metropolitan history of the Dutch empire: popular imperialism in the Netherlands, 1850–1940, Amsterdam 2022, ch. v, esp. p. 191.

¹⁸ 'Een belangrijk kanaal waardoor men in Nederland informatie kreeg over Nederlands-Indië was de zending': Van den End, 'Transformatie door informatie?', 429.
 ¹⁹ Raben, 'A new Dutch imperial history?', 15, 25.

²⁰ Ruth Kark, 'The contribution of nineteenth-century Protestant missionary societies to historical cartography', *Imago Mundi* xlv (1993), 112–19 at p. 118.

575

territorial claims could match colonial claims, suggesting a symbiotic relationship between empire and mission. At the same time, as Andrew Porter has stated, missionaries did not set out to establish an empire but to extend a kingdom. Recently Alec Ryrie and David Trim have argued that 'missionaries and empires needed, exploited and manipulated each other. Their purposes might sometimes be aligned but were rarely very similar'.²¹ A study of missionary cartography can help to understand this inherent tension in the missionary movement.

In order to operationalise the research question, the toolbox of 'critical cartography', which emphasises the nexus between maps and power, will be applied. At its core is the observation by the British geographer John Brian Harley that 'maps are part of a visual language by which specific interests, doctrines and even world views were communicated'.²² They represent the world in the light of specific interests. As David Storey has argued, 'Mapping of territory itself functions so as to enhance power sending out messages signifying control over portions of geographic space.'²³ Denis Wood, in his ground-breaking *Rethinking the power of maps*, takes the argument even further, arguing that maps represent nothing but themselves: they are self-referential 'systems of propositions' about the world, a visual creation of symbols and figures that signify argument rather than place. A map has social power to the extent that 'social assent [is] given to the propositions it embodies'.²⁴

The central question of this article will be tackled by a twofold analysis of both the 'propositions' of Dutch missionary maps and the 'social assent' these enjoyed. Dutch missionary societies started to produce missionary maps from about the middle of the nineteenth century, both world maps and maps of the colonial possessions (mainly the Dutch East Indies). This article follows the chronology of Van den End, who stated that the missionary movement gained critical mass around 1850 but changed direction in 1940 with the Second World War and the subsequent loss of the Dutch East Indies.²⁵ This article explores the social power of missionary maps in three parts. The first provides a bird's-eye view of missionary cartography in

²¹ Alec Ryrie and David Trim, 'Four axes of mission: conversion and the purpose of mission in Protestant history', *Transactions of the Royal Historical Society* 6th ser. xxxii (2022), 113–33 at p. 130.

²² J. B. Harley, 'Meaning and ambiguity in Tudor cartography', in Sarah Tyacke (ed.), *English map-making*, 1500–1800, London 1983, 22–45 at p. 22.

²³ David Storey 'Territory and territoriality', in A. Paasi, J. Harrison and M. Jones (eds), *Handbook on the geographies of regions and territories*, Cheltenham–Northampton 2018, 34–43 at p. 35.

²⁴ Denis Wood, *Rethinking the power of maps*, New York 2010, 34, 51, cf. the quotation at p. 1: 'Maps are engines that convert social energy to social work.'

¹²⁵ Van den End, 'Transformatie door informatie?', 429. The chronology was more recently confirmed by Kuipers, A metropolitan history of the Dutch empire.

576 DAVID M. L. ONNEKINK

general and the Dutch missionary movement and maps in particular. The second tries to tackle the first issue, the 'propositions' of missionary maps. It is based on a selection of six popular Dutch missionary wall maps published between about 1850 and 1940. Such a longitudinal analysis may serve to nuance any monolithic conclusions and takes stock of Van den Doel's two-phase model of the entanglement between mission and empire. The third part deals with the second issue, the extent of 'social assent' attributed to these maps. This section draws from comments on the usage and perceptions of these maps found in missionary bulletins and magazines.

The unknown history of Protestant missionary maps

Although interest in historical cartography is currently booming, research on missionary maps has only recently gained traction and remains unsystematic.²⁶ There is currently no overview of the historical development of Protestant missionary maps. What follows is a tentative survey.

The emergence of the modern Protestant missionary movement in the last decade of the eighteenth century was invigorated with maps, visual embodiments of the focus and reach of global mission. Missionary maps started to appear with the advent of the modern missionary movement in the 1790s. A very early example are the maps reproduced in a missionary voyage of exploration, *A missionary voyage to the Southern Pacific Ocean, performed in the years 1796, 1797, 1798, in the ship Duff, commanded by captain James Wilson.*²⁷ By the mid-nineteenth century maps were maturing. The

²⁶ For instance, the recent thematic issue of *Cartographica Helvetica* lviii (July 2019) on Swiss missionary maps. I am thankful to Marco van Egmond for pointing this out to me. For other examples on mission and geography see especially J. A. B. Jongeneel, *Philosophy, science and theology of mission in the 19th and 20th centuries: a missiological encyclopedia*, I: *The philosophy and science of mission*, Frankfurt 1995, 258–72; cf. D. N. Livingstone, 'Scientific inquiry and the missionary enterprise', in R. Finnegan (ed.), *Participating in the knowledge society: researchers beyond the university walls*, Basingstoke 2005, 50–64; Dirk van Overmeire, "'The sky is the limit'': missionary imperatives and constraints in determining the spatial outline of the Mongolian vicariates of the Congregation of Scheut, 1900–1939', in Carine Dujardin and Claude Prudhomme (eds), *Mission & science: missiology revised / missionaries, and the American frontier*, New York 2003; Juliana Barr, 'Geographies of power: mapping Indian borders in the "borderlands" of the early Southwest', *William and Mary Quarterly* 1 (1968), 5–46; and Kark, 'The contribution of nineteenth-century Protestant missionary societies'.

²⁷ James Wilson, A missionary voyage to the Southern Pacific Ocean, performed in the years 1796, 1797, 1798, in the ship Duff, commanded by captain James Wilson, London 1799. A map of the Fiji islands is reproduced in the online exhibition 'Maps with a message', hosted by Utrecht University Library, at <<u>https://www.uu.nl/en/special-collections/</u> invention of chromolithography in 1837 facilitated the production of attractive full-colour maps. An exquisite example is The pictorial missionary map of the world by John Gilbert, published in 1861, a world map with colours indicating the world religions and cartouches with ethnological images.²⁸ Gilbert's map was echoed in the German Missions Welt Karte, a fairly similar design published by the Basler Mission in 1891.29 The largest specimen was the mammoth linen map (1878) by the New Yorkbased map-making firm J. H. Colton.³⁰

Missionary maps were part of the discipline of missionary geography, a term that was coined around 1825 and gained currency in the 1840s.³¹ It was developed in the context of the rise of the science of geography as well as the ascendancy of European imperialism in the early nineteenth century with the establishment of the Société de Géographie in Paris (1821), the Gesellschaft für Erdkunde zu Berlin (1828), the Royal Geographical Society in London (1830) and the Koninklijk Nederlands Aardrijkskundig Genootschap in Amsterdam in 1873. Cartography played a part in the emerging curricula in schools, but also helped to consolidate the spatial features of the nation state.³² Missionary maps informed the home front about the missionary enterprise, but also educated people about geography more generally. The Revd Daniel Crosby used a missionary world map in one of his lectures in Boston, but found that 'Mercator's projection [was] not being easily apprehended by the people in general.'33

There is as yet no set classification of missionary maps. Heuristically, it makes sense to make a distinction between wall maps, printed maps in books and periodicals and missionary atlases. Wall maps were primarily used on the lecture circuit. Travelling missionaries or preachers gave public presentations in town halls and churches in order to inform audiences and they needed large wall maps. For this purpose, Joseph Tracey's map of the world was published in 1843, 'especially adapted for the use oe [sic] schools, geographical & historical lectures and missionary

collections/digital-exhibitions-of-special-material/missionary-cartography/colonial-maps/ chart-of-part-of-the-feejee-islands-1799>.

²⁸ John Gilbert, *The pictorial missionary map of the world*, London 1861, 73.8 x 48 cm.

²⁹ Basler Mission, *Missions Welt Karte*, Basel 1891.

³⁰ G. W. Colton and C. B. Colton, Missionary map of the world: showing the central stations of all Protestant missionary societies, New York 1878.

 ³¹ Jongeneel, Philosophy, science and theology of mission, 258–72.
 ³² Susan Schulten, Mapping the nation: history and cartography in nineteenth-century America, Chicago–London 2012, 3.

³³ Committee of the American Board of Commissioners for Foreign Mission, On the use of missionary maps at the monthly concert, Boston 1842, 6.

578 DAVID M. L. ONNEKINK

meetings'.³⁴ In 1842 the American Board of Commissioners for Foreign Missions (ABCFM) issued a favourable report 'on the use of missionary maps' in monthly gatherings, with an eye to inform and inspire the home front.³⁵ In 1846, the ABCFM stated that 'The extensive use of these maps in lectures on missions and at the monthly concert of prayer, is doing much to diffuse definite information as to the condition and wants of the unevangelized world and the progress of evangelical missions, and to promote effort and prayer for the universal promulgation of the gospel.'³⁶

Wall maps were also used in schools and Sunday schools. The production of tailor-made maps for classrooms took off somewhere before the middle of the nineteenth century. Teachers were concerned with educating children about mission, but also about geography in general. The maps had different levels of sophistication, being fit for either primary or secondary schools or higher education.³⁷ A famous example is the massive missionary map of the world, made by the sons of the New York-based mapmaker Joseph Colton in 1878, printed on linen and based on a design Colton had made in 1845. That map was intended for Sunday schools, lectures and geography classes in school, and more generally to promote 'the universal promulgation of the gospel'.³⁸

Maps were also folded and published in missionary bulletins and periodicals established to keep the support base of missionary societies informed. An early example is *A map shewing the missionary stations throughout the world* (1825), a simple black-and-white world map providing a listed overview of missionary stations worldwide. The map was folded into a book on world mission by a pastor from Vermont, Walter Chapin.³⁹ The educational function of such maps is evident from the children's missionary map published by James Nisbet in the *Children's Missionary Magazine* in 1843, a black-andwhite map flanked by illustrations of the exotic animals of the world and ships carrying the Gospel.⁴⁰

³⁴ Joseph Tracy, The world, on the globular projection with a graduation for the measurement of distances especially adapted for the use on [sic] schools, geographical \mathcal{C} historical lectures, and missionary meetings, Boston 1843.

³⁵ American Board of Commissioners, On the use of missionary maps.

³⁶ Report of the American Board of Commissioners for Foreign Mission, xxxvi, Boston 1846, 83.

³⁷ See, for instance, P. A. Koppius, 'Over zendings-geographie', in Wessel Gansfort (ed.), Wetenschappelijke bijdragen ter bevordering van den opbouw der Evangelische kerk in Nederland, Schoonhoven 1856, 157–200 at pp. 164, 166.

³⁸ Missionary Herald xli/12 (1845), 418; Report of the American Board of Commissioners, xxxvii, Boston 1847, 83.

³⁹ Walter Chapin, *The missionary gazetteer, comprising a view of the inhabitants, and a geo*graphical description of the countries and places, where Protestant missionaries have labored; alphabetically arranged, and so constructed as to give a particular and general history of missions throughout the world, Woodstock 1825.

⁴⁰ James Nisbet, 'Children's missionary map of the world', in *Children's Missionary Magazine* (Jan. 1843).

Missionary atlases were suitable for the study room. These were sometimes commissioned by missionary societies, but quite often they were produced by independent scholars or ministers. One of the first atlases was published in 1839 by James Wyld.⁴¹ The genre matured into an academic discipline through the work of the German missionary Peter Reinhold Grundemann (1836–1924) who produced several high-quality missionary atlases.⁴² It reached a new level of thoroughness with the statistics-driven *Missionary world atlas*, published in the wake of the World Missionary Conference in Edinburgh in 1910.⁴³

The Dutch missionary movement and cartography

The modern Protestant missionary movement in The Netherlands emerged in the final decade of the eighteenth century in the wake of the establishment of the London Missionary Society in 1795. The first Dutch society, the Nederlandsch Zendelings Genootschap (NZG), was founded in Rotterdam in 1797. Because of the French occupation and the Napoleonic wars, the society was more or less inactive until 1814. With exceptions, until the early twentieth century the vast majority of Dutch Protestant missionaries were active in the Dutch East Indies. Dutch mission was not very successful on Java, but on the outer islands missionaries made some progress. Initially the colonial government was far from

⁴² Reinhold Grundemann: Allgemeiner Missions: Atlas nach originalquellen: mit erläuterndem Texte, Gotha 1867–71; Kleiner Missions: Atlas zur Darstellung des evangelischen Missionswerkes, Stuttgart 1886; and Neuer Missions: Atlas aller evangelischen Missionsgebiete mit besonderer Berücksichtigung der Deutschen Missionen, Calw 1896.

⁴³ The church missionary atlas: containing maps of the various spheres of the Church Missionary Society, with illustrative letter-press, first edn, London 1859 (multiple more editions); Harlan P. Beach and Charles H. Fahs, World missionary atlas, containing a directory of missionary societies, classified summary of statistics, maps showing the location of mission stations throughout the world, a descriptive account of the principal mission lands, and comprehensive indices, New York 1925; Society for the Propagation of the Gospel in Foreign Parts, The churchman's missionary atlas, Westminster 1907; World Missionary Conference Committee 1, Statistical atlas of Christian missions: containing a directory of missionary societies, a classified summary of statistics, an index of mission stations, and a series of specially prepared maps of mission fields, Edinburgh 1910; Sidney E. Morse, The cerographic missionary atlas, New York 1848; Wesleyan Methodist Missionary Society, Wesleyan Methodist church missionary atlas, London 1892; Methodist Episcopal Church Board of Foreign Missions, Missionary atlas showing the foreign missionary fields of the Methodist Episcopal Church, New York 1909; Moravian Church and Mission Agency, The Moravian missionary atlas: containing an account of the various countries in which the missions of the Moravian Church are carried on, and of its missionary operations, London 1908; Presbyterian Church of New Zealand, Atlas and guide to its missionary work, Dunedin 1928.

⁴¹ James Wyld, An atlas of maps of different parts of the world: designed to show the stations of the Protestant missionaries, London 1839.

open to mission. The governor of Java curtailed mission in 1823, fearing that it would upset Islamic sensitivities. By the middle of the nineteenth century the colonial government had adjusted its position, seeing how missionaries sometimes were trailblazers for empire in the territories outside the central island of Java. In 1854 the Dutch government implemented article 123, which allowed both Protestant and Catholic missionaries to do their work, but only after receiving formal permission from the governor-general. The result was that each missionary society was allotted a territory in which it would neither encounter the dominant Muslim authorities nor compete with other missionaries. In the 1850s several missionary societies were established to spread out over the Dutch East Indies, but even so, as Wim van den Doel observes, 'the resistance of Dutch governmental administrators was remarkable and their achievements small'. As a result some missionaries ventured out into territories in which the colonial government had not established a presence, such as on New Guinea. They encountered grave problems and asked the colonial government to expand and so ensure protection.44

The monopoly of the NZG was broken in 1858 with the establishment of the Nederlandse Zendings Vereniging, which was dissatisfied with the liberal theological developments within the NZG. In 1859 the Utrechtse Zendings Vereniging followed, as well as a number of smaller societies. Some of these were also active outside of the Dutch colonies, such as in China and South America, thus colonialism and mission never completely overlapped.⁴⁵ Moreover, non-Dutch missions also entered the fray, such as the Rheinische Mission Gesellschaft (1869) and American Methodists (1904) on Sumatra, the Basel Mission Gesellschaft on Borneo, and the American Christian and Missionary Alliance in 1929.

In their quest for support and funding, missionary societies organised festivals which in The Netherlands attracted up to 15,000 people. They also established some 150 missionary periodicals between 1850 and 1940, with a total readership of about 50,000–100,000 at any one time.⁴⁶ It is a significant detail that the very first issue of *Het Zendelingsblad voor de Jeugd* [The missionary magazine for youth] had a simple missionary world map by Theodorus Looman as the frontispiece.⁴⁷ Next to such folded maps, wall

⁴⁴ This section is mainly based on Van den Doel, *Zo ver de wereld strekt*, 203–10: 'de tegenwerking van Nederlandse bestuursambtenaren opvallend en het resultaat van alle inspanningen relatief gering' at p. 208.

⁴⁵ Jan A. B. Jongeneel, Nederlandse zendingsgeschiedenis, II: Oontmoeting van protestantse christenen met andere godsdiensten en geloven (1917–2017), Utrecht 2018, 177–9.

⁴⁶ Van den End, 'Transformatie door informatie?', 431. On the popularity of missionary events see also Kuipers, *A metropolitan history of the Dutch empire*, ch. v.

⁴⁷ T. M. Looman 'De wereld', in *Het zendelingsblad voor de jeugd*, 1 (1850), frontispiece. This is reproduced in the online exhibition 'Maps with a message', <<u>https://</u> www.uu.nl/en/special-collections/collections/digital-exhibitions-of-special-material/

maps started to appear in the 1850s. One of these was made in 1853 by Cornelis Elisa van Koetsveld (1807-93), a minister in the Dutch Reformed Church, author of religious books and court preacher to William III from 1878. One year later a Christian missionary map of the world was made by J. A. Groen, consisting of eight separate coloured sheets.⁴⁸ The most sophisticated missionary map of the Dutch colonies was produced by Evert Nijland in 1891, the Missionary map of the East and West Indies.49 For schools, the simplified maps of the Dutch East Indies made by Luijtjen Kupérus, secretary of the missionary Java Committee in 1911, and the Utrecht theologian Annéus Brouwer in 1930 were much more popular.⁵⁰ Brouwer's design in particular was simpler, including basic geographical references and dominated by coloured zones rather than underlined names, each representing the influence of missionary organisations. There were also denominational maps, such as the Missionary map of Soerakarta published by the Reformed Churches in Delft.⁵¹ Missionary cartography appears to have been an international phenomenon in this period, witness the circulation of several translated or copied maps. For instance, the design of the Basel Missions Welt Karte is similar to a Dutch 1857 map.⁵² The celebrated Missions-Weltkarte zur Übersicht sämmtlicher evangelischen Missions-*Gebiete* by Grundemann, published in Leipzig in 1862, was translated into Dutch.⁵³ Gilbert's magnificent *Pictorial missionary map* was also translated into Dutch by P. W. M. Trap (see Figure A/1) and accompanied by a

missionary-cartography/educational-maps/de-wereld-by-tm-looman-1850>, accessed 2 Aug. 2022. The map is discussed in his obituary in *Geillustreerd zendingsblad voor het huis*gezin; orgaan van het Java-Comité en van het Centraal-Comité voor de Oprichting en In Stand Houding van een Seminarie Nabij Batavia, 1900, 5.

⁴⁸ J. A. Groen, *Christelijke zendingskaart*, Leiden 1854. The University of Amsterdam holds an incomplete copy (OTM: HB-KZL 107.23.06A–D). I have not been able to find a complete copy. An accompanying book is J. A. Groen, *Handleiding bij de christelijke zendingskaart*, Leiden 1854. Groen is an unknown figure who published for Zitman, a publishing house associated with the Reveil. He translated an antislavery book by Frederick Douglass, *Een slavenleven; of korte levensbeschrijving van eenen Amerikaanschen slaaf, door hem zelven medegedeeld. Uit het Hoogduitsch*, Leiden 1853.

⁴⁹ Nijland, Zendingskaart van Oost- en West-Indië. A smaller version was published in 1894.

^{50°} L. Kupérus, *Oost-Indië: voor de zending bewerkt*, Amsterdam 1905 or 1911; A. M. Brouwer, *Zendingskaart van Ned. Oost-Indië en Suriname*, Groningen 1930.

 51 Zendingskaart van Soerakarta, The Hague 1910, published by the Reformed churches in Delft.

 $^{5^2}$ The 1891 *Missions Welt Karte* has the same design as the 1846 Algemeene kaart der zendingsposten.

⁵³ Reinhold Grundeman, Missions-Weltkarte zur Übersicht sämmtlicher evangelischen Missions-Gebiete, Leipzig 1862, and Zending-wereldkaart tot een overzigt van geheel het evangelische zendingsgebied, Groningen 1867. A copy of the latter is in the Groningen University Library (Koker 013.2).

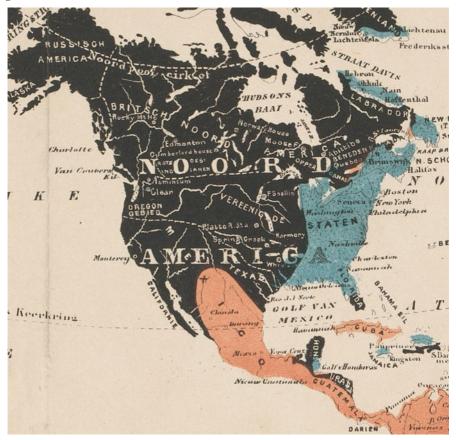


Figure 1. P. W. M. Trap, *Een nieuwe zendingskaart* [?], 1863? (section). This copy Ottema Kingma Stichting, NO 14887. Reproduced by kind permission of Ottema Kingma Stichting.

booklet.⁵⁴ Moreover, Dutch missionary cartographers such as Koetsveld and Groen explicitly drew geographical and missionary information from English and German missionary maps.⁵⁵

⁵⁴ A full description of the Dutch version of Gilbert's *Pictorial missionary map* is in Pieter Willem Marinus Trap, *Een nieuwe zendingskaart*, Rotterdam 1863, published by the Nederlandsch Zendelings Genootschap. The Stichting Zendingserfgoed and the Ottema Kingma Stichting, Pieter Willem Marinus Trap (NO 14887, 14888) hold copies of the Dutch version of this map. The map was referred to in Ph. J. Hoedemaker, *De fabrieksarbeiders te Veenendaal*, Amsterdam 1875, 17–18.

 55 Groen, *Handleiding*, preface p. vi; P. J. Veth, 'Nieuwe kaarten en atlassen', *De Gids* 19/2 (1855), 189.

Dutch missionary maps: six chronological case studies

In this section six well-known wall maps will be analysed for their 'propositions'. Because the focus is on Dutch views on colonies, translated foreign maps will be excluded. This limits the selection to six maps produced between 1846 and 1930, roughly within Van den End's time frame: the maps by the NZG (1846), Koetsveld (1853), Groen (1854), Nijland (1891), Kupérus (1911) and Brouwer (1930). These maps are frequently mentioned in missionary bulletins and seem to have enjoyed a certain popularity.

The methodology is drawn from the work of several critical cartographers, such as Piers Fotiadis, Peter Crampton and Denis Wood.⁵⁶ Maps will be studied by selecting five elements and analysing the ways in which these contain 'propositions' about the world. The first element is colour, an obvious attribute of most maps. What colours are used and what cultural connotations do they have? For instance, blue has positive connotations in Western culture, whereas red is associated with danger. How do these colours play a role in the narrative of the map? The second element is selection. Each map is framed, excluding surrounding territory for a purpose, but cartographers must also select which aspects to include or leave out of their map. In the process of selection, bias shows. Brian Harley stated the importance of 'cartographic silence': the map's discourse is also determined by what is marginalised or not mentioned. For instance, many missionary maps of the Dutch East Indies do not refer to Islam at all. The third element is text. Which language is used, what roles do mottos play in framing the meaning of the use of a text? The fourth element is symbols on the map. These could be the Christian cross, indications of cities and infrastructure or natural phenomena. The fifth and final element for analysis is the illustrations and cartouches included on the map that support the map's visual narrative.

The *General map of Christian missionary stations* (*see* Figure B) was published by the NZG in 1846 with an accompanying booklet.⁵⁷ The map used simple colour to great effect: 'blue for the sea, black for the heathen, grey for the Mohammedan and white for the Christian lands'.⁵⁸

⁵⁶ Piers Fotiadis, 'The strange power of maps: how maps work politically and influence our understanding of the world' (School of Sociology, Politics, and International Studies. University of Bristol, Working Paper No. 06–09); Jeremy Crampton, 'The power of maps', in Paul Cloke, Philip Crang and Mark Goodwin (eds), *Introducing human geographies*, London–New York 2013, 192–202. See also Christian Jacob, *The sovereign map: theoretical approaches in cartography throughout history*, Chicago 2005.

⁵⁷ NZG, Algemeene kaart der christelijke zendingsposten. This copy from 1857.

⁵⁸ '*blaauw* voor de zee, *zwart* voor de heidensche, *graauw* voor de Mohammedaansche en *wit* voor de Christelijke landen': Koppius, 'Zendings-geographie', 163.

Although it is possible that the colour scheme has racist connotations, the accompanying booklet suggests that white stands for light and black for darkness. The Dutch colonies are not marked by any specific colours. The Dutch East Indies are grey with specks of white whereas the Cape and Surinam are marked in white. The accompanying booklet provides a very detailed overview of missionary stations, marked as white circles in grey or dark areas, and mentions a multitude of missionary posts in the Dutch East Indies, such as Ambon, Batavia and parts of Borneo. The implicit 'proposition' of the map is therefore that Christianity is territorial rather than spiritual: its progress can be gleaned geographically on the map. Another proposition is that spaces are homogenous: the map is either marked in black, grey or white, without any reference to religious diversity. The tripartite scheme negates variety within the 'heathen' world. As on most maps in this era, Hinduism and Buddhism are not yet regarded as separate religions. Selection does not play a significant role in the world map: the colonies do not receive specific treatment or emphasis. The texts tell a different story, however. The level of detail in European colonies is much greater than in other parts of the world. For instance, whereas China is simply referred to as 'Chinese empire', the archipelago of the Dutch East Indies has about ten designations referring to islands, which indicates that the colonies are of more interest.⁵⁹ The symbolism of the map is most explicit: European (though not necessarily) maritime routes are marked by dotted lines and images of European ships. Missionary posts are marked as white circles. The cartouches show ethnographic, clichéd exotic images of America, Lapland, Africa and China that are obviously inspired by Western preconceptions but do not directly point to colonialism. The exception is the figure of the black man in the centre, an obvious echo of Wedgwood's famous anti-slavery image. Indeed, the symbol of the globe with the cross and the central motto of the map supports a clear narrative of world evangelisation. The motto, Matthew xxviii.18-20, is a crucial one in missionary discourse, and relates the parting words of Jesus to his disciples which contain the 'Great Commission(v. 18)':

[v.18] Then Jesus came to them and said, 'All authority in heaven and on earth has been given to me. [v. 19] Therefore go and make disciples of all nations, baptising them in the name of the Father and of the Son and of the Holy Spirit. [v.20] and teaching them to obey everything I have commanded you. And surely I am with you always, to the very end of the age.'

It would be hard to conclude that this world missionary map, with its cliched imagery of non-Western civilisation and its emphasis on Christian missionary posts in European overseas colonies, does not contain colonial imagery or emphasis. At the same time it is not an obvious colonial map to

⁵⁹ 'Chinesche Rijk', Algemeene kaart der christelijke zendingsposten.

the average Dutch beholder, but rather a map that visualises the ideal of global evangelisation.

The same was true for the 1853 Religious and missionary map of the recent era (see Figure C) by Cornelis Elisa van Koetsveld (1807–93), a rural minister in the Dutch Reformed Church and author of religious books.⁶⁰ His Dickensian Sketches from the Mastland parish (1843) was reprinted eight times and translated into English in 1860.61 In 1878 he became court preacher to William III at Het Loo palace in Apeldoorn. To support his religious lessons for children he produced several maps of the early Christian world (1846), ancient Israel (1854) and Christianity during the Middle Ages (1851).⁶² His Religious and missionary map was produced in 1853. There are very few copies left of the map, probably because it was fragile and printed on 'poor quality paper', so that the map 'can only be unfolded without tearing it through the greatest care and patience'.⁶³ As such, the 45 x 68.5 cm map was less suitable for wall display but could be used for small group teaching.⁶⁴ Koetsveld drew inspiration for his maps from the work of German cartographers, most notably the historical church atlas prepared by J. E. T. Wiltsch in 1843.65 In 1854 all four maps were republished jointly as Four maps for the biblical and ecclesiastical history of the expansion of Christendom.⁶⁶ The maps cost fifty cents each, with the exception of the missionary map which was double the size and price.⁶⁷ The four maps together 'formed a most sufficient course in the geography of biblical and ecclesiastical history'.68

Unusually for Dutch world maps, it presents the world with the Pacific Ocean in the centre, with inset maps of the Cape, British India and the

⁶⁰ Cornelis Elisa van Koetsveld, Godsdienst – en zendingskaart voor den nieuwsten tijd, Groningen 1853.

⁶¹ C. E. van Koetsveld, The manse of Mastland: sketches, serious and humorous, from life of a village pastor in the Netherlands, London 1860.

⁶² Idem, De christelijke wereld gedurende de drie eerste eeuwen, en het joodsche land in den tijd des Nieuwen Verbonds, Groningen 1846; Zuidwestelijk Azië, Noordoostelijk Afrika, en het joodsche land naar de stamverdeeling; ten tijde van David en Salomo, Groningen 1854; and De christelijke wereld gedurende de Middeleeuwen, Groningen 1851; Jan Pieter de Bie and others (ed.), Biographisch woordenboek van protestantsche godgeleerden in Nederland, v, The Hague 1943, 117–24.

⁶³ 'het niet zeer deugdzame papier niet dan met het grootste beleid en geduld zonder scheuren kan worden geopend': Veth, 'Nieuwe kaarten', 188, 189.

⁶⁴ Koppius, 'Zendings-geographie', 165.

⁶⁵ J. E. T. Wiltsch, Kirchenhistorischer Atlas von den ersten Zeiten der Ausbreitung des Christenthums bis zum Anfang des XVIten Jahrhunderts, Gotha 1843, according to Veth, 'Nieuwe kaarten', 189.

⁶⁶ C. E. van Koetsveld, Viertal kaarten voor de bijbelsche en kerkelijke geschiedenis en de uitbreiding van het christendom, Groningen 1854.

⁶⁷ Koppius, 'Zendings-geographie', 165.

⁶⁸ 'een zeer voldoenden cursus van aardrijkskunde voor bijbelsche en kerkelijke geschiedenis vormt': Veth, 'Nieuwe kaarten', 188.

Dutch East Indies. Quite possibly that was intentional: the map highlights in this fashion the vast unchristianised masses of Asia, Oceania and Africa, and almost centralises the Dutch colonial possessions in the Far East. Colour is used effectively, with yellow for Protestantism, red for Catholicism, orange for Greek and Russian Orthodoxy, green for Islam and grey for heathendom.⁶⁹ Fat lines indicate homogeneity of religion, such as in Latin America, thus making room for indicating religious diversity elsewhere. The colour proposition of this map is more nuanced than on the General map, for the multitude of colours tell a less straightforward story about the expansion of Christianity. The Koetsveld map is more explicit in illustrating Dutch colonialism, by using the inset maps of the Cape Colony and the Dutch East Indies. The inset map of the Dutch East Indies has itself two inset maps focusing on the far north part of Celebes and the Ambon island in order to detail a number of Dutch ('our') missionary stations in this area, whereas in some parts non-Dutch missionary stations receive no mention. Especially the map of the East Indies is extremely detailed with a dense textual network of places, indicating a particular focus on the colony as a missionary field. Whereas, for instance, the Christian communities in the Middle East receive no detailed reference, the missionary posts in the Dutch East Indies in particular receive excessive attention. According to one reviewer, some locations have been 'marked on the map with no other purpose in mind than to connect those to the mission stations in these places'.⁷⁰ Symbolically, the map also tells a more complex story. Protestant missionary posts are indicated by the Greek letters α (American), β (Dutch), γ (French), δ (German) and ϵ (English); Catholic stations are referred to with an † and mission among Jews with the Hebrew character shin (v). The symbolical diversity and nuance present a more fragmented story about the progress of Christianity, whereas the absence of a central motto or Christian imagery also is relevant. In sum, whereas the General map presents a simplified story of world evangelisation with little reference to colonisation, the Koetsveld map is less firm on world evangelisation and more explicit on the colonial dimension.

In 1854 the massive *Christian missionary map* (see Figure D/2) of the world was made by J. A. Groen, consisting of eight separate coloured sheets that combined measured about 250 x 150 cm.⁷¹ Not much is known about Groen, other than that he is associated with the Reveil and published a translation of the abolitionist *Narrative of the life of Frederick Douglass* in

⁶⁹ The map on display seems to have blue for Islam, but, according to the Koppius review, the original colour was green: 'Zendings-geographie', 167.

⁷⁰ 'met geen ander doel op de kaart zijn gebragt, dan om er de aanwijzing der op die plaatsen gevestigde missiën mee te verbinden': Veth, 'Nieuwe kaarten', 189–90.

⁷¹ Groen, Christelijke zendingskaart.



Figure 2. J. A. Groen, *Christelijke zendingskaart*, Leiden 1854 (section). This copy is held at the Allard Pierson Collection, Universiteit van Amsterdam, OTM: HB-KZL 107.23.06A-D, and reproduced with their permission.

1845.⁷² Whereas Koetsveld seemed to have designed his map himself, Groen meticulously followed the 1848 *Planiglob der Erde* made by Heinrich Kiepert of the Weimar Geographisches Institut. The missionary information was derived from the 1846 *Protestant missionary map of the world* and several others.⁷³ Groen's thorough approach shows from the roughly five-hundred-page accompanying guide to the map.⁷⁴ In a

⁷² Marijke Huisman, Verhalen van Vrijheid: autobiografieën van slaven in transnationaal perspectief, 1789–2013, Hilversum 2015, 66.

⁷³ Groen, Handleiding, preface p. vi, H. Kiepert, Planiglob der Erde: ostlicher, westlicher, sudliche, nordliche Hemisphaere bis zu den Wendekreisen, Weimar 1856.

⁷⁴ Groen, *Handleiding*.

review of Groen's map, Petrus Koppius stated that the map may have been unique in the Protestant world for its size and simplicity, which he believed greatly facilitated the visualisation of missionary geography for a larger audience.75

Groen's colour scheme is very much like Koetsveld's, although the colours are brighter: green (Protestantism), red (Catholicism), pink (Russian and Greek Orthodoxy), yellow (Islam), blue (Eastern Christianity) and black (heathendom). Black could be associated with racism, but we must keep in mind that other maps used white or scales of grey for heathendom, and Groen was a fierce opponent of slavery. In most missionary books, dark is associated with the absence of the light of the Gospel or indeed the slave trade.⁷⁶ Groen's choice of brown for 'empty' lands, such as the Sahara desert, is unusual. Like the Koetsveld map, the colour scheme suggests a more diverse global Christianity with no obvious focus on the Dutch colonies. Groen published a simplified world map in 1851 that has inset maps of West Africa, the Cape and India, but not of the Dutch East Indies.⁷⁷ The accompanying text of the larger map does not pay particular attention to the Dutch colonies, but Koppius in his review remarked: 'With the Indian Archipelago the Dutch will be familiar.⁷⁸ The map has two mottos, from Psalm xxii.28 (referring to the kingship of God) and Acts xiii.47, containing a command to spread the Gospel. Eight ethnographic images accompany the map, exotic figures such as an Inuit, a Native American, an Arab and an Indonesian native. Published almost simultaneously with the Koetsveld map, the Groen map tells a more complex story about world evangelisation with relatively little attention to the Dutch colonies.

In the second half of the nineteenth century Dutch missionary cartography dried up and towards the end of the century preachers complained that there were no world maps of mission available in Dutch at all. It is testimony to the success and suitability of the Groen and Koetsveld maps, and of the international translated maps, but perhaps also of a shift in attention which the Nijland map, mentioned in the introduction, exemplifies. Evert Nijland's map, the Missionary map of the East and West Dutch Indies (see Figure E/3) was an extraordinary work of craftmanship due to its eye for detail and precision.⁷⁹ There were several versions. A large version (118 x 190 cm in four pieces) was published in 1891, followed by a

76 For instance Koppius, 'Zendings-geographie', 182; Maandberigt van het Nederlandsche Zendingsggenootschap (May 1860), 65.

 ⁷⁷ J. A. Groen, Wereldkaart der Christelijke zendingsposten, Meerburg 1851.
 ⁷⁸ 'Met den Indischen Archipel moet de Nederlander wel bekend zijn': Koppius, 79 Nijland, Zendingskaart. 'Zendings-geographie', 179.

⁷⁵ Koppius, 'Zendings-geographie', 172. The map is also mentioned in G. H. Fabius, Woord van opwekking tot deelneming aan den arbeid tot uitbreiding van het evangelie onder heidenen, n.p. 1854, 3.

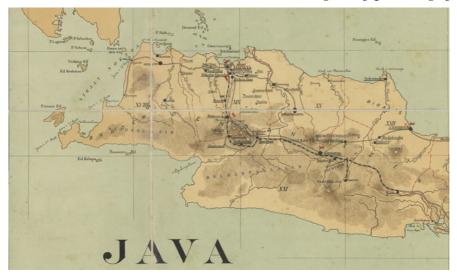


Figure 3. Evert Nijland, Zendingskaart van Oost- en West-Indië, Utrecht 1891 (section). This copy is held at the Department of Special Collections, Universiteit Utrecht, MAZ 155, and reproduced with their permission.

cheaper and smaller (68 x 101 cm) one in 1894.⁸⁰ It enjoyed some reputation, because copies are still available at various Dutch university libraries, but also in Berlin, Yale, Paris and London. The map was available together with an explanatory booklet.⁸¹

The map is entitled a missionary map and shows a variety of stations of various missionary societies. Its main feature is an overview of the Dutch East Indies archipelago, with smaller inset maps of the island of Java, the colonial capital Batavia and Surinam, the Dutch colony in South America. The maps are detailed and show the stations of various missionary societies, including those of the Moravian brothers, the German Rheinische Mission and even Catholic societies. Names of towns hosting either European missionaries or schools for 'native assistants' ('inlandsche helpers') are underscored. There is also a list of colonial administrative units, making this a fairly obvious example of the intertwining of empire

⁸¹ Evert Nijland, *Toelichting bij de Zendingskaart van Nederl: Oost- en West-Indië*, Utrecht 1891.

⁸⁰ The large version is available online at Utrecht University. The small version is available online at Leiden University, at <<u>https://digitalcollections.universiteitleiden.</u>nl/view/item/812928>, accessed 2 Aug. 2022.

590 DAVID M. L. ONNEKINK

and mission. Obvious too was the exclusive focus on Dutch colonial possessions: Dutch mission and Dutch empire overlapped.^{8_2}

The map showed the Indonesian archipelago as a Dutch possession. Coloured territories are part of the Dutch East Indies, whereas white areas are not; thus the colour schema of this missionary map is actually a colonial indicator. Colours are also used to indicate specific missionary societies that were active on the islands. Unlike in the mid-nineteenth century, other religions such as Islam are completely ignored on this map, and as such the colours underscore control and stability rather than the progress of Christianity. The selected frame of the map supports the view that this is really a colonial map: it cuts off sharply at the colonial borders, such as at New Guinea.⁸³ The map, moreover, is very neatly circumscribed so that the Dutch East Indies are in a vacuum; the viewer does not get a sense of where they are located nor is there any frame of reference pointing out that they are close to the mainland of South East Asia, nor to Australia. Only a very thin stretch of land on New Guinea shows that the eastern parts (then controlled by Britain and Germany) are not part of the colony. Dotted lines indicate oceanic routes of the Koninklijke Pakketvaart Maatschappij, the Dutch steamer company that serviced the archipelago. There are no sea routes indicated outside of the archipelago. In effect, the map presents the Dutch East Indies as a closed-off archipelago, well connected internally, and under Dutch administrative and infrastructural control.

The Nijland map marks a major shift in Dutch missionary cartography. Whereas the mid nineteenth-century world maps hinted at colonialism but also clung to the ideal of global mission, Nijland's 1891 map embodies an almost complete interplay between colonisation and mission. It synchronises with the Aceh War (1873–1904) which led to the consolidation of Dutch rule in Indonesia. It also marks the focus and direction of a multitude of Dutch missionary societies on Dutch colonies alone.

Because the detailed Nijland map was less suitable for schools, in 1911 a simpler map appeared entitled *The East Indies, adjusted for mission (see* Figure F).⁸⁴ This wall map, 101 x 119 cm, was produced by Luijtjen Kupérus, secretary to the (missionary) Java Committee and author of a children's book on mission.⁸⁵ The map has much in common with the Nijland

⁸² Review in *Tijdschrift van het Koninklijk Nederlandsch Aardrijkskundig Genootschap*, 2nd ser. ix (1892), 123–5.

⁸⁵ L. Kupérus, *Oost-Indië, voor den zending bewerkt*, Amsterdam 1911. The VU has an online version at <<u>https://vu.contentdm.oclc.org/digital/collection/krt/id/2949/</u>rec/1>, accessed 2 Aug. 2022.

⁸³ On the 'map as logo' see Benedict Anderson, *Imagined communities: reflections on the origin and spread of nationalism*, London–New York 1983, ch. x.

⁸⁴ The map was published in 1911, but a new version appeared in 1915: *Nederlandsch zendings-jaarboekje*, The Hague 1912, 52; *Nieuwsblad voor den boekhandel* lxxviii/53 (1911), 838; *Nederlandsch zendings-jaarboekje*, The Hague 1916, 164 (advertisement): 6, 9 or 12 gulden.

591

map but is less complex and uses colour more proficiently. The map shows the Indonesian archipelago, with a very large inset map of Java (of obvious interest to Kupérus), several smaller islands and Batavia (but no West Indies colonies). Colours are used to distinguish the Dutch colony from other territories (in white), and to designate the activities of specific missionary societies. It is the first map that attributes full colour fields to missionary societies, and the homogenous colours negate the existence of alternative religions or beliefs. The colonial focus is obvious through the frame of the map, but also textually and symbolically indicated by listing the names of the *residenties* (colonial administrative units) divided by dotted lines. Like the Nijland map, the map does not have a missionary motto, illustrations or the obvious religious symbolism that was used in mid nineteenth-century maps. Arguably, Nijland's map was essentially a colonial map paying detailed attention to mission, whereas the Kupérus map rather focuses on mission within the obvious context of colonialism.

The Missionary map of the Dutch East Indies and Surinam (see Figure G/4) is in line with this development.⁸⁶ Annéus Marinus Brouwer (1875-1948) was a biblical scholar at Utrecht University and published his map in 1930. The map's design was significantly less complex than the Nijland and even Kupérus maps, with basic geographical references and dominated by coloured zones rather than underlined names, each representing the influence of missionary organisations. It included the stations of American and German missionaries, as well as references to Catholic influence. Like the Nijland and Kupérus maps, it limited itself to Dutch colonies of the East Indies and Surinam. Colours indicated the activities of missionary societies. The full colour reversal is stunning: whereas the mid nineteenth-century maps used grey or black for heathen territories to indicate spiritual darkness, the Brouwer map used white. Unlike in the Nijland and Kupérus maps there are no specific markers or symbols to indicate colonialism except for the dotted borders of the *residenties*.

Reviewing these six maps, several conclusions can be drawn about the propositions of Dutch missionary cartography. It is obvious that all of these maps have dual narratives, referring both to the extension of the kingdom of God as well as of the Dutch Empire. It is also clear that mid nineteenth-century maps were very different from later ones. What can be styled 'first generation maps' (c. 1845-55) were world maps, using biblical mottos and indicating the spread of Christianity but with increasing attention to internal diversity. Colonialism was either virtually ignored (Groen) or marginally referred to (Koetsveld and NZG) but not central in the visual narrative of the maps. The 'second generation maps' (c. 1890-1930) show a very different picture. World maps became

⁸⁶ A. M. Brouwer, Zendingskaart van Ned. Oost-Indië en Suriname, Groningen 1930.

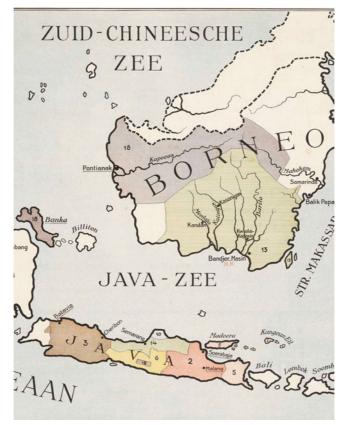


Figure 4. Annéus Marinus Brouwer, Zendingskaart van Ned. Oost-Indië en Suriname, Groningen 1930 (section). This copy in held at the Universiteitsbibliotheek Vrije Universiteit Amsterdam, LL.03763gk, and reproduced with their permission.

unfashionable by the late nineteenth century and made way for more specialised maps of the Dutch East Indies. Here the entanglement between mission and colonialism was obvious. Some maps were missionary maps with a very strong focus on colonialism (Kupérus and Brouwer), but the Nijland map became quintessential for the symbiotic relation between these two. The Nijland map is the only map to use colour not to indicate religion but rather colonial territoriality. All other maps indicate that Christianity is expanding and 'occupying' territory, but whereas first generation missionary maps see mission stations as dots in a heathen landscape, second generation missionary maps are much more confident in claiming heathen lands for Christ. Another interesting feature is that earlier maps distinguish between religions, but later maps have a distinctly

592

denominational character, listing different Churches or missionary societies. What later maps also have in common is that they 'silence' other religions. The focus on the Dutch East Indies as a frame for Dutch mission is understandable given the weight of that colony, but it would have been conceivable for Dutch missionary cartography to adapt a wider frame. For although the emphasis of Dutch mission was on the Dutch East Indies, there were also missionaries active in other parts of the world: Dutch Pentecostals worked in China (1910–24) and Congo (1914–18) through the Pentecostal Missionary Union, there were Dutch missionaries in Egypt between 1898 and 1955 and in Brazil, Peru and Argentina.⁸⁷

Use of Dutch missionary maps

Having established the propositions of Dutch missionary cartography, this section endeavours to gauge the social power of maps by analysing the 'social assent' given to these maps. This can be reconstructed by researching the ways in which these maps were used in public spaces and the manner in which the public responded to these maps. What follows is the harvest of an extensive search in primary sources, mainly missionary bulletins, book catalogues, newspapers and journals that are full-text available in the Delpher database system.⁸⁸ The focus of the analysis was on direct responses of audiences and reviewers to missionary maps, whether in lecture halls, Sunday schools or church meetings.

Before it can be established how maps were interpreted, it is important to know more about their material dimension, for maps are not just images but physical objects as well, having proportions and form and production costs. In order for a map to be effective, it must be available, affordable and suitable.

Availability was a sometimes a problem. In the early twentieth century, many teachers complained that they were not able to afford or find a suitable missionary map. A guide for teachers in 1900 complained that there was no Dutch missionary atlas or world map for mission available, since most maps were limited to the Dutch East Indies only. It referred to the German 1886 Grundemann missionary atlas for reference.⁸⁹ Indeed, the first Dutch missionary atlases seem to stem from the 1920s.⁹⁰ In line with

⁸⁷ Information derived from Ton Kappelhof and others (eds), *Repertorium van Nederlandse zendings- en missie-archieven 1800–1960*, The Hague 2011, passim.

⁸⁸ About 12 million pages of Dutch nineteenth- and twentieth-century magazines can be accessed at www.delpher.nl.

⁸⁹ H. Dijkstra, *Een zendingsgids voor predikanten en onderwijzers*, Rotterdam 1900, 17, 32.

32. ⁹⁰ Atlas van de terreinen der protestantsche zending in Nederlandsch Oost- en West-Indië, 1st edn, Oegstgeest 1937; 2nd edn. 1942; J. Mooij, Atlas der Protestantsche Kerk in Nederlandsch Oost-Indië: bevattende eenvoudige overzichtskaarten van hare predikantsressorten

the chronology of this article about first and second generation maps, world maps seemed increasingly difficult to find towards the late nineteenth century. One author in 1895 stated that he made use of a translated version of the German Grundemann Missionsweltkarte of 1862.91 The Dutch increasingly relied on translations of missionary world maps, witness the missionary guide for preachers and teachers of 1900 that stated: 'In Dutch there is no atlas or missionary map of the whole world which is up to date.'92 According to the instructions of a weekly periodical for Christian education in 1911, teachers were required 'to try to acquire a missionary map, either by buying one or drawing one himself' on the blackboard. The 1911 Kupérus school map of the East Indies was recommended.93 The Teachers Committee for Mission, concerned about the status of mission education in schools, issued a survey among 2,000 Christian schools in 1938, and received 750 replies. The survey revealed that only fifty-four schools were in possession of a missionary map ('mostly the one by Prof. Brouwer'), and only five held a missionary atlas. Five schools were in possession of 'Livingstone-plates'.94

Affordability was also a concern. The Nijland map was popular but expensive: it sold for just under 8 guilders in 1895 and apparently for 13.50 in 1900, probably because by that time it was difficult to obtain a copy. The large version of the map was deemed suitable for schools, while the small version for study-room use cost only f 2.50 (or f 3.50 when attached to cotton).⁹⁵ The brightly coloured, purpose-made simple school map of the Dutch East and West Indies by Brouwer was advertised in 1935 for four guilders for a cheap version or ten for a large luxury one. The linen version for ten guilders featured wooden sticks and varnish, especially suitable for school classes. The size was 75 by 135 cm.⁹⁶ The smaller versions were specifically advertised for the study room, the larger ones for schools.⁹⁷ In 1892 the Revd G. A. van der Brugghen from Beets near Amsterdam bought his own world map to

en van hare hulppredikersafdeelingen, met toelichtenden tekst, Weltevreden 1925; W. Breukelaar and L. G. Goris, Atlas van de zendingsterreinen van de Gereformeerde Kerken in Nederland, Wageningen 1932.

⁹¹ De vrije kerk, xxi, Amsterdam 1895, section 'De zending', at p. 47.

⁹² 'In het Nederlandsch bestaat er geen enkele atlas of zendingskaart van de geheele wereld die op de hoogte van den tijd is': H. Dijkstra, *Een zendingsgids voor predikanten en onderwijzers*, Rotterdam 1900, 17.

⁹³ 'Hij zal trachten in het bezit van een Zendingskaart te komen, door er zelf een te teekenen of door er een te koopen': *De school met den Bijbel* (Aug. 1911), 120.

⁹⁴ 'meest die van Prof. Brouwer', 'Livingstone-platen': De zending op de School: enquête betreffende zendings-onderwijs op de christelijke scholen in Nederland, Zeist 1938, 18.

⁹⁵ Dijkstra, Een zendingsgids, 31.

⁹⁶ Indië roept, 1935, advertisement on back page.

⁹⁷ Dijkstra, Een zendingsgids, 31.

accompany his mission education for twenty guilders, and complained how expensive it was. 98

Suitability may have been the most difficult problem to solve. In 1854, the Revd Petrus Koppius believed that the Koetsveld map was suited for catechism and secondary schools.99 Later generations complained about the complexity of certain maps. Van der Brugghen bought an ordinary world map in 1892 and complained that 'it is unheard of that there is no large suitable missionary world map'.¹⁰⁰ The Dutch missionary yearbook of 1910 complained that although Nijland's map displayed excellent craftsmanship, it was too complex for a missionary school map.¹⁰¹ For schools the problem remained until the Kupérus and Brouwer maps were published in 1911 and 1930. There was also a concern that teachers were not up to the task.¹⁰² Even in 1938 one teacher complained about a 'missionary map, which is far too complex, which needs voluminous textbooks that are difficult to use for preparation'. I need, he concluded, 'an ordinary wall map'.¹⁰³ The simplified coloured map by Professor Brouwer was much more suitable for schools and was praised when it appeared in 1930: 'There are many missionary maps being used at school, of course, but they are now dated, there is need for a newer map that gives an overview, and does so clearly.'104

The usefulness of missionary cartography was widely acknowledged. In a 1939 survey about the knowledge of teenagers about mission, 'several ministers pointed to the great importance of missionary maps' for Sunday schools.¹⁰⁵ Teachers were receptive; as one anonymous teacher suggested, the importance of mission should not be impressed upon school children through an overdose of speech, but in a playful manner, with maps on the wall.¹⁰⁶ The use of missionary maps also required geographical knowledge.

⁹⁸ G. A. van der Brugghen, 'Mijn kerkje in Beets', 4 Mar. 1892, in Stemmen voor Waarheid en Vrede xxix (1892), 310.
⁹⁹ Koppius, 'Zendings-geographie', 166.

¹⁰⁰ 'Is 't niet ongehoord dat er geen goede, groote wereld–zendingskaart bestaat!': Van der Brugghen, 'Mijn kerkje in Beets', 310.

¹⁰¹ Nederlandsch Zendingsjaarboekje voor het jaar 1910, The Hague 1910, 79-80.

¹⁰² De School met den Bijbel ix (Aug. 1911), 120.

¹⁰³ 'Dus geen Zendingskaart, die veel te uitvoerig is, met dikke handboeken, die bij voorbereiding moeilijk door te worstelen zijn, maar een "gewone" wandkaart': *De* zending op de school, 25.

¹⁰⁴ ²Er zijn natuurlijk op vele scholen zendingskaarten in gebruik, maar afgezien van het verouderd zijn, heeft men behoefte aan een nieuwe kaart, die niet alleen een overzicht, maar dat ook duidelijk geeft': *Wolanda Hindidi* (a missionary magazine), quoted in the editorial of the Reformed magazine *De Heraut*, 2 Mar. 1930, 4.

¹⁰⁵ 'Verschillende predikanten wijzen op de groote beteekenis van zendingskaarten': Onderzoek naar de kennis van in- en uitwendige zending onder jongeren ingesteld door de commissie van zendings propaganda, n.p. 1939, 26.

¹⁰⁶ Handleiding bij het zendingsonderwijs in zondagsscholen en kindervereenigingen, The Hague 1913, 46.

Van der Brugghen observed in 1892 that 'Folk usually know the places in their immediate surroundings, with bridges, canals and roads, but of the earth's globe they have little knowledge.' His concern was illustrated by one young man attending his lecture who believed 'that I was to send him to the land of Canaan, when I actually spoke of Canada'.¹⁰⁷ A 1938 survey among Dutch school teachers evoked one response from a teacher who believed that missionary history should not be a separate subject, but a subdiscipline of 'Christian geography' as part of his geography lessons.¹⁰⁸ The intertwining of mission and geography was stressed in 1856 by the Petrus Koppius who underscored the importance of 'missionary geography' ('zendings-geographie'): 'Geography should be regarded as one of the most useful servants of Christendom. It can and must be a precursor to the Gospel, because it points to the places where a door is open to receive the servant of the Lord.'¹⁰⁹

Missionary geography was thus well established in The Netherlands, but what was its impact? In 1928, the Revd Mr Wildt reminisced about a German colleague who had a missionary map hanging on the wall above his desk. Every time he was in despair about indifference to and enmity towards the Gospel, he looked at the map and cried out loud: 'and yet it marches on'.¹¹⁰ The story resonates with an anecdote about William Carey, who reportedly, as a young minister, had 'hanging up against the wall a very large map, consisting of several sheets of paper pasted together by himself, on which he had drawn, with a pen, a place for every nation in the known world ... The substance of this was afterwards published in his *Enquin*'.¹¹¹ The anecdote was referred to by a Dutch author in 1904, in a pamphlet on 'The calling of the church', speaking of 'a shoemaker ... who with his self-made missionary map in front of him ... awoke the Christian world with a loud voice: "it is the will of God"'.¹¹² Whether apocryphal or

¹⁰⁷ 'over het algemeen kent het volk wel heel goed alle plaatsen in de omtrek van zijn woonplaats met bruggen, kanalen en wegen er bij, maar van den aardbol hebben zij weinig begrip ... dat ik hen naar 't land Kanaan wou zenden, toen ik van Canada sprak': Van der Brugghen, 'Mijn kerkje in Beets', 319.

¹⁰⁸ De zending op de School, 25.

¹⁰⁹ 'de Geographie, als eene der nuttigste dienaressen van het Christendom beschouwen. Zij kan en moet de voorloopster zijn van het Evangelie, daar zij de plaatsen aanwijst, waar eene geopende deur te vinden is voor de ontvangst van den dienaar des Heeren': Koppius, 'Zendings-geographie', 160.

¹¹⁰ 'Het gaat toch voorwaarts': B. J. C. Rijnders, 'De gemeente, zich openbarend in zendingsdrang', in *Mededeelingen: Tijdschrift der Zendingswetenschap*, Oegstgeest 1928, 226.

¹¹¹ George Smith, The life of William Carey, D.D: shoemaker and missionary, repr. Cambridge 2011, 30.

¹¹² 'Van een schoenmaker zou ik u kunnen spreken, die met een eigengemaakte zendingskaart voor zich ... de Christenwereld deed ontwaken met de roepstem: "Het

historical, the story conveys a clear message about the role of a map as foundational for the emergence of the modern missionary movement.

This evocative power of the missionary map was widely recognised. One space in which the map was able to exert social power was the lecture hall. Missionaries and preachers travelled around to visit churches, youth clubs and societies and speak about mission. Large maps circulated for this purpose. The Groen map of 1854 was about 1.50 x 2.50 metres, whereas the Colton linen map of 1878 was a whopping 2.00 x 3.60 metres in size. The Revd Anthony Brummelkamp described a meeting in 1859 in the town of Ermelo in which the 1854 Groen map was on display. 'After I left the stagecoach at half past 10 in the morning', he met 'the friends who had assembled to labour for the gentiles - in prayer'. They then crowded around the missionary map to listen to a lecture.¹¹³ The theologian Philip Hoedemaker described a Sunday evening meeting of a youth society in 1875. 'A bowl of coffee is poured and biscuits are presented - you are free to bring your own pipe.' A missionary tells a story, and after the lecture two missionary maps are shown, 'an English and a Dutch one ... They are so attractive that the audience yearns for an explanation'.¹¹⁴ The description makes it clear that the maps were the English and Dutch versions of Gilbert's 1861 Pictorial missonary map. Half a century later, the practice of using maps for lectures was still current, witness a report from 1927. The Revd Mr Scharten gave a public lecture in an orphanage in Nijmegen, 'by using a large missionary wall map of the missionary work of the Moravian brothers'. He did it in such a way 'that we all were imbued with a sense of our Christian duty to support the missionary effort as much as possible'.¹¹⁵

Another context in which missionary maps played an important role was the classroom of schools and Sunday schools. Missionary maps were useful for instructing adults, but children were particularly addressed. Dutch school maps for wall display appeared first around 1820 but really took off in the 1840s. The first map of the Indies was probably published in

is de wil van God": Dalmanûtha, De roeping der kerk tegenover on- en minvermoogende teringlijders en een middel om er aan te voldoen, Middelburg 1904, 54.

¹¹⁴ 'schenkt ze dan ook een "kommetje" koffie en presenteert er een koekje bij – en brengt ge zelf uw pijp mee ... Engelsche en Hollandsche ... Ze zijn zoo aantrekkelijk, dat er reeds hunkerend wordt uitgezien naar de verklaring': Ph. J. Hoedemaker, *De fabrieksarbeiders te Veenendaal*, Amsterdam 1875, 18.

¹¹⁵ 'aan de hand van een groote opgehangen Zendingskaart der Moravische broeders ... dat wij allen doordrongen werden van onzen Christenplicht om zooveel mogelijk den Zendingsarbeid te steunen': *Het Oosten (wekelijksch orgaan der Weesinrichting te Neerbosch)*, 21 Dec. 1927, front page.

⁵¹¹³ 'Nada tik er ten half elf in den morgen uit de diligence was gestapt ... die zich vereenigd hadden om voor de zending onder de Heidenen te arbeiden, in het gebed': *De Bazuin*, 4 Jan. 1859, 2.

1843.¹¹⁶ They were soon recognised as a useful tool for teaching, if appropriate for the age group. Missionary school maps seem to have become a regular feature by the late nineteenth century: witness the testimony of the Revd Lodewijk Schuller tot Peursum, who reminisced about his youth in the 1860s, and remembered 'watching the missionary map with dark coloured heathen lands, hanging in the Sunday school room on the Kromme Nieuwegracht' in Utrecht.¹¹⁷ There is some tension between this statement and Bernard Porter's suggestion that coloured classroom maps of the British Empire were rare before the 1880s.¹¹⁸

The evocative power of missionary maps increased by using them in conjunction with other media, for instance in fiction. Authors like Adolf Hoogenbirk and Aletta Hoogh were prolific writers of children's books that are now all but forgotten, but were widely read in the late nineteenth and early twentieth centuries in The Netherlands. In 1916 Hoogenbirk, an avid student of foreign languages and cultures, published The way of the Lord, a short story. The story opens with the main character, a young boy, Frederik, entering a bookstore and noticing a strange map of the world that did not so much point to cities or states, but was coloured in patterns unfamiliar to him. The seller, 'a God-fearing man', was 'eager to speak of such things', and explained that sky blue (in Dutch: hemelsblauw: heavenly blue) stood for Protestant territories, red for Catholic, yellow for 'Mahometan' and black for heathendom. 'Do you think, sir, you will live to see the whole world sky blue?', Frederik asked. Back home he expressed a strong desire to his mother to become a missionary and convert the heathen. Growing up, Frederik became a school teacher in an insignificant rural village, frustrated by his inability to become a missionary in far-off regions. But one day he received a letter from one of his former pupils, who turned out to have become a missionary on New Guinea, inspired by the godly teaching of Frederik.¹¹⁹ Luijten Kupérus, as well, wrote a short story for children, He who seeks will find – a missionary story, published by the Dutch Sunday School Society in 1901. The story is set in India and opens with a description of the subcontinent, its features, its culture and its religion. Illustrations of a missionary with a map and of Indian gods accompany the story, that ends with the missionary map of

¹¹⁸ Porter, *The absent-minded imperialists*, 66, 122.

¹¹⁹ 'godvreezend man, die gaarne over zulke dingen sprak ... "Denkt u, dat u 't nog beleven zal, mijnheer, dat de heele aarde hemelsblauw ziet?": A. J. Hoogenbirk, *Des Heeren weg*, Nijkerk 1916, 4.

¹¹⁶ Lowie Brink and Lucy Holl, *De wereld aan de wand: de geschiedenis van de Nederlandse schoolwandkaarten*, Zwolle 2010, 12–18.

¹¹⁷ 'het bekijken van de Zendingskaart met donker gekleurde heidenlanden, die in de catechisatiekamer hing op de Kromme Nieuwe Gracht': L. C. Schuller tot Peursum, 'Weggevlotene jaren', *Stemmen voor Waarheid en Vrede* liv (1917), 23.

India.¹²⁰ In both stories, the missionary map was the visual trigger for missionary activity.

A fascinating lens of the performative power of maps is their usage in combination with spiritual activities, most notably song and prayer. Daniel Crosby's 1827 map lecture in Boston, for instance, was accompanied by 'three prayers' and 'singing'.¹²¹ In an instruction for Dutch Christian teachers of 1911, they were advised to teach the children several Psalms and hymns that help 'develop the missionary ideal. In his prayer and thanksgiving he can express our call for mission'. The instruction then moves on with advice on suitable missionary maps.¹²² The Revd Anthony Brummelkamp, in his 1859 meeting in the town of Ermelo, stated: 'The large missionary map of G. Groen was on the wall. We sang, we read a word in Scripture and laid ourselves down for the Lord in prayer.'123 Van der Brugghen, who described a meeting for which he used a missionary map, lamented that he was not in possession of an organ, 'for I am unable myself to lead the congregation in singing'.124 Another speaker in 1850 elaborated on the use of the 'visual presentations of the missionary labour by the well known missionary map ... more than once the existing choir company came to my aid'.125 Philip Hoedemaker, in his description of his meeting in 1875, during which the *Pictorial missionary map* was shown, reported that the meeting started with song, followed by prayer, and then by the lecture on the map. For J. J. van Oosterzee the very act of singing itself was territorial: hymns filled the 'deadly silence' of the 'endless forests of Mississippi and Missouri'.¹²⁶

Prayer in particular was not only deemed effective; it was also able to transport one to the very places one saw on the map. Brummelkamp described a lecture on mission accompanied by the missionary map. 'In

¹²⁰ L. Kupérus, Die zoekt, die vindt: een zendingsverhaal, Amsterdam 1910.

¹²¹ ABCFM, On the use of missionary maps, 16.

¹²² 'een Zendingsgedachte tot ontwikkeling brengen. In z'n gebed en in dankzegging kan de onderwijzer en zal hij doen komen onze roeping tot de Zending': *De school met den Bijbel*, 24 Aug. 1911, 120.

¹²³ 'De groote zendingskaart van G. Groen hing daar aan de wand. Wij zongen, wij lazen een woord der Schrift en legden ons voor den Heere neder in 't gebed': *De Bazuin* (Orgaan van Christelijk afgescheiden gereformeerde kerken), 4 Jan. 1859.

¹²⁴ 'Want ik kan eigenlijk niet voorgaan in den zang': Van der Brugghen, 'Mijn kerkje in Beets', 310.

¹²⁵ 'aanschouwelijke voorstellingen van den Zendelingsarbeid, door verklaring van de bekende Zendingskaart ... Meer dan eens kwam mij het hier bestaande *zanggezelschap* te hulp': W. C. Van der Zwaag, 'Berigt omtrent een genootschap ter bevordering des Christendoms in eene landgemeente', *Waarheid in liefde*, Groningen 1850, 183–200 at p. 197.

¹²⁶ The 'de doodsche stilte in de onafzienbare wouden van Mississippi en Missouri': J. J. van Oosterzee, *Een geopende deur en vele tegenstanders*, Rotterdam 1855, 14.

prayer we accompanied the teacher to Java, Sumatra, Africa.'¹²⁷ Praying in front of a missionary map made one an actual participant in the missionary enterprise. The song Hoedemaker mentioned was highly appropriate for the occasion: 'All the pagans, brought forth by your hands in all the lands, will come to you Lord.'¹²⁸ The missionary map thus became the visual focus for the singing, inspiring the believers to participate in the missionary effort. Song was not just 'festive', as the 1850 speaker observed, but also 'added more glory ... to the occasion'.¹²⁹ Indeed, song had performative power; the singers marched towards victory in a war that the map visualised. Prayer was even more powerful. The youths attending Hoedemaker's meeting had all set themselves to prayer in the morning.¹³⁰ Anyone who looks at this world missionary map, Groen stated in the guidebook accompanying his 1854 map, 'should feel incited to pray and support'.¹³¹

The social power of maps was thus such that they were able to educate, inspire, galvanise and even transport the onlooker to the very territories on the map. But to what purpose? What seems striking is that earlier generations had a much more global vision of mission. J. J. van Oosterzee, in his 1855 annual lecture for the Nederlandsch Zendelings Genootschap, painted a worldwide image of mission, ranging from Greenland in the 'nebulous North' to South America, from Celebes to India and the 'islands of the South Sea and Australia'. Java and Libya are mentioned in one sentence.¹³² In 1859, Brummelkamp described a lecture in which 'Java, Sumatra, Africa' are conflated in a single context.¹³³ In later eras this global paradigm shifted. One anonymous teacher in 1938 stated: 'I have a need for a method for my geography lessons about the Dutch Indies, in which missionary material can be used.'¹³⁴

There was always a territorial dimension to mission. One American pastor in 1842 stated that the map was an important vehicle of education for those 'interested in the *political* aspects of the nations', to make them understand 'our views of the great fact THAT THIS WORLD BELONGS TO CHRIST'.¹³⁵ In 1850

¹²⁷ 'In 't gebed vergezelden wij den Leeraar naar Java, Sumatra, Afrika': *De Bazuin*, 4 Jan. 1859, n.p.

¹²⁸ 'Al de heidnen, door uw handen Voorgebracht in alle Landen, Zullen tot U komen Heer': Hoedemaker, *De fabrieksarbeiders*, 17.

¹²⁹ 'meer luister', 'feestelijks aan deze gelegenheid': *Waarheid in liefde*, Groningen 1850, 197. ¹³⁰ Hoedemaker, *Fabrieksarbeiders*, 18.

¹³¹ 'moet hij zich tot ijverig bidden en medewerken aangespoord gevoelen': Groen, *Handleiding*, 5.

¹³² 'nevelig Noorden', 'Australië en onderscheiden Zuidzee eilanden': Van Oosterzee, *Een geopende deur*, 13, 14. 29.

¹³³ 'Java, Sumatra, Afrika', De Bazuin, 4 Jan. 1859, n.p.

¹³⁴ ¹K voel altijd behoefte aan een methode. Aardrijkskunde voor Indië, waarin de Zendingsmaterie verwerkt is': *De zending op de School* (1938), 24.

¹³⁵ ABCFM, On the use of missionary maps, 18.

DUTCH MISSIONARY MAPS, 1850–1940 601

Johannes Sonstral, a Lutheran minister in Den Helder, reflected upon the *General map of Christian missionary stations*: we will send

our armed forces to alien regions, without hesitation ... for our King has been given all power in heaven and upon earth. We will clasp each other's hands. We will conquer Java, not to oppress them as slaves, but with the blessing of freedom, equality and fraternity ... the Lord will be with us and hand us over the land.¹³⁶

The primary purpose of mission was conversion in order to establish the Kingdom of God. But the spiritual battle took place in the real world. Just like 'the walls of Jericho ... collapsed through the trumpet sound of faith', so heathen lands were conquered.¹³⁷ The reference to Java was telling in the light of the fairly recent Java War (1825–30) and continuous unrest during the remainder of the nineteenth century. In a similar vein, Koppius argued that the English colony of Aden 'should earn its place' on missionary maps, even if it held no missionary post.¹³⁸

It is in Nijland's map that the conflation of imperial territory and mission is almost complete.¹³⁹ Indeed, the *Dutch missionary yearbook* of 1910 praised Nijland's meticulous map, 'for which he received the support of both the government and the Committee of the Dutch missionary conferences'. According to the author, Nijland was right to consider the map of 'general Dutch interest', and he lamented the fact that Nijland had been unsuccessful in tirelessly soliciting the Dutch government to adopt and rework the map to become '*the* schoolmap of the Indies'.¹⁴⁰ This desire was also expressed in the Teachers Missionary Committee of 1938:

Our pupils will learn more about our colonies precisely as a result of the interest raised by missionary education. The people at large have no apparent direct

¹³⁶ 'onze strijdkrachten naar vreemde gewesten overbrengen zonder schroom ... want onzen Koning is alle magt gegeven in hemel en op aarde. We willen de handen ineen slaan. Wij gaan Java veroveren, niet om het als slaven te onderdrukken, maar om het met den zegen van vrijheid, gelijkheid en broederschap ... de Heer zal met ons zijn en dat land in onze handen geven': J. H. Sonstral, 'De zomervakantie van een predikant die aan zee woont', in J. P. de Keijser (ed.), *Proza en poezij van Nederlandsche auteurs*, Utrecht 1850, 152.

¹³⁷ 'De muren van Jericho ... vallen voor het trompetgeschal des geloofs': ibid. 151.

 138 'zou ook wel een plaatsje op de kaart hebben verdiend': Koppius, 'Zendings-geographie', 164. 139 The map can be consulted at https://www.contentdm.oclc.org/digital/collection/krt/id/2677>, accessed 2 Aug. 2022.

¹⁴⁰ 'voor welken arbeid hij den steun der Regeering en van het comité voor Nederl. Zendings-conferentie mocht genieten', 'algemeen Nederlandsche belang', 'de schoolkaart voor Indië': Nederlandsch Zendingsjaarboekje voor het jaar 1910, The Hague 1910, 79. I found no corroborating evidence for that claim, but the Dutch ministry of Colonial Affairs does hold copies of both versions of the Nijland map: Nationaal Archief, Ministerie van Koloniën, 1814–1963, Maps and drawings, inventory 1400, 1471. interest in our overseas possessions and care as much for the [Dutch] East and West Indies as for Japan. If, however, missionary education will spark concern for our colonies, there is a chance it will be enduring.¹⁴¹

Although it is true that Dutch missionaries operated within the confines of the Dutch Empire and experienced its gravitational pull, they were also deeply aware that theirs was a kingdom that was spiritual rather than political. The missionary map will be cleared of white spots, Ms Cremer wrote in an eschatological column in 1939. 'The hour will certainly come, for we have a Saviour, who proceeds along the roads as a victorious King with conquering glory.'142 Philip Hoedemaker in a 1903 sermon warned precisely about the conflation of mission and empire, and partly blamed the missionary map for instilling this connection. 'We colour our missionary maps black where the Church of Christ has not yet been established, and in this way we say that the realm of darkness exerts unlimited power here. There is undoubtedly an element of truth in this. But Scripture has a different point of view and teaches us a more humble truth.' Satan is present everywhere there is sin.¹⁴³ To Hoedemaker, the Dutch missionary map, precisely because of its tendency to merge with the map of the empire, did not adequately represent the true purpose of mission.

The period between about 1850 and 1940 saw the ascendancy of the missionary map in the missionary movements of Protestant countries like Britain, Germany, the United States and The Netherlands. The map became a regular ingredient in the efforts of missionaries, teachers and preachers to convey information about mission and to galvanise adherents to support the cause. Despite the ubiquitous presence of missionary maps, sustained historical research remains sparse. This article functions as a pilot

¹⁴¹ 'Onze koloniën komen juist door het Zendingsonderwijs, dat het wekken van belangstelling beoogt, meer ter kennis van onze leerlingen. De groote massa heeft geen voelbaar onmiddellijk belang bij ons overzeesch bezit en voelt voor onze Oost en West niet meer dan voor Japan of Canada. Doch heeft het Zendingsonderwijs eenmaal de belangstelling op onze koloniën geconcentreerd, dan is er kans, dat deze blijvende is': *De zending op de School* (1938), 6.

¹⁴² 'die ure komt zéker, want wij hebben een Heiland, Die als een zegevierend Koning met overwinningsmajesteit langs de wegen schrijdt': W. Cremer-De Vries, 'Rondvlucht. De witte plekken op de wereldkaart', in *Bouwen en Bewaren: Orgaan van den Bond van Meisjesvereenigingen op gereformeerden grondslag in Nederland*, 27 Oct. 1939, 504.

^{504.} ¹⁴³ 'We kleuren onze zendingskaarten zwart waar Christus' kerk niet is gesticht en het evangelie niet is doorgedrongen en zeggen hiermede, dat het rijk der duisternis ginds onbeperkte heerschappij uitoefent. Hierin ligt stellig eene waarheid opgesloten. Maar de Schrift heeft een ander gezichtspunt en verkondigt ons eene meer verootmoedigende waarheid': Ph. J. Hoedemaker, *De duistere achtergrond der dingen: leerrede over Eph. 6:12*, Amsterdam 1903, 16. study to investigate the range of maps available, to understand their narratives and analyse how they were used. The social power of maps in The Netherlands between about 1850 and 1940 was such that they educated children and adults about the missionary enterprise and inspired them to support or even join the cause. Maps were used in classrooms, Sunday schools and lecture halls, and seemed to have been effective in capturing and directing the imagination of the audience, especially combined with song and prayer. They exerted an extraordinary power to visualise and connect with the missionary effort. Whereas explicit references to the intertwining of colonial possessions and missionary purpose were relatively rare, the context of Dutch mission within the colonies and the focus of many Dutch missionary maps on the Dutch East Indies made that connection not just obvious but also tangible by visualising it. Indeed, it is precisely for this reason that at least one minister complained that missionary maps diverted the attention of the spectator from the real purpose of mission, conversion. The article has validated and illustrated Remco Raben's view that missionaries increased an awareness of the empire among Dutch people.

This 'awareness', however, needs some qualification, for missionaries did not set out to establish empire but to evangelise the world. In what were styled 'first generation maps' (around 1850), Dutch missionary cartographers visualised global mission as a joint Protestant effort, with reference to but no emphasis on Dutch colonialism. 'Second generation maps' (1890–1930) show a very different picture. Whereas some maps paid primary attention to mission, others were essentially colonial maps, and none really escaped the colonial paradigm. This neatly fits the chronological view of Wim van den Doel, who suggested that the relationship between mission and empire was loose or even antagonistic in the early nineteenth century, but tightened towards the end of that century. There was marginal criticism of the territoriality of Dutch missionary cartography, but the majority of mission supporters favoured the conflation of mission and empire. For Nijland colonialism and mission were symbiotic, but for others the Dutch colonies happened to be the place where mission was taking place, whereas for early generation missionary cartographers the whole globe was the playing field of mission. Even so, the increasing concentration on the Dutch colonies certainly provided an optic image in which the progress of mission aligned with the territoriality of empire. The purpose of the missionaries was global conversion and the establishment of the kingdom of God and not the empire, but in Dutch missionary cartography the two became increasingly entangled.

This article has also validated the conclusions of Alec Ryrie and David Trim that the purpose of mission aligned with empire but was not necessarily similar. This historicised and dynamic perspective is important

604 DAVID M. L. ONNEKINK

because it prevents the historian from drawing essentialising conclusions about the connection between mission and empire, and also raises questions about the nature of missionary cartography in the postcolonial period.¹⁴⁴

¹⁴⁴ Cf. Ryrie and Trim, 'Axes of mission', 21; Hannah de Korte and David Onnekink, 'Maps matter: the 10/40 window and missionary geography', *Exchange: Journal of Contemporary Christianities* xlix (June 2020), 110–44.