The JOURNAL of THE INSTITUTE OF NAVIGATION

OL	XI, NO. 4 OCTOBER	195
	e Use of Aircrew-interpreted Devices for Preventing Collision in the Air E. S. CALVERT	327
1	wis Morris—an Early Welsh Hydrographer A. H. W. Robinson	344
	line Navigation in Polar Areas E. S. Pedersen	
	e R.C.A.F. Meridian Convergency Computer P. R. WEBB	361
	e Use of Simulators for Training Sea and Air Navigators	
	William and the second of the	365
	II—Simulators for Training Ground Radar Operators V. A. M. Hunt	367
	III—Training in the Use of Shipborne Radar R. G. Swallow	369
	IV—The Design of a Radar Simulator P. Tenger	371
	e Evaluation and Use of the Dectra Navigation System E. W. HARE	377
	Trials of the Decca Navigator System H. KEELING	385
	e Development of Admiralty Notices to Mariners and	
	Radio Navigational Warnings	396
	FORUM	
	The Effective Use of Airspace'	404
	A Frame of Reference at Sea	407
	Clarifying the Rules of the Road at Sea	
	The Earth but a Satellite of the Sun'	409
No.	cord	4II
E	views	415

THE INSTITUTE OF NAVIGATION AT THE ROYAL GEOGRAPHICAL SOCIETY 1 KENSINGTON GORE LONDON SW 7

JOHN MURRAY (PUBLISHERS) LTD., 50 ALBEMARLE STREET, LONDON WI

THE INSTITUTE OF NAVIGATION

H.R.H. THE DUKE OF EDINBURGH, K.G., K.T.

Captain F. J. Wylie, R.N. (ret.).

Group Captain D. C. McKinley, C.B.E., D.F.C., A.F.C.

Captain G. W. Wakelord, M.B.E.

Hon. Treasurer: Mr. D. O. Fraser

Captain A. M. A. Majendie

Chairman of the Membership and Fellowship Committee Captain R. W. Ravenhill, C.B.E., D.S.C., R.N. (ret.).

Captain W. Baillie, M.V.O., O.B.E.

Captain G. S. Ritchie, D.S.C., R.N.

Mr. C. S. Durst, O.B.E.

Captain C. J. Wynne-Edwards, D.S.C., R.N.

The directors of navigation at the Admiralty, the Air Ministry and the Ministry of Transport and Civil Aviation are invited to attend meetings of the Council as ex-officio members.

Assistant Secretary: Miss L. M. A. Tower

Secretary. It contains original papers contributing to the science of navigation, including those presented at meetings of the Institute together with the ensuing discussion. In addition the Journal includes a record of current navigational work, reviews of important books, and other matters of concern to those

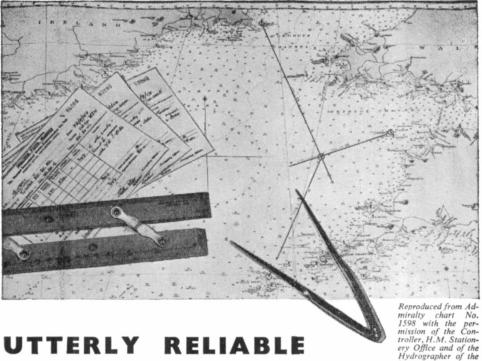
The Journal is free to all members of the Institute. It is sold to the public at ten shillings per copy or, by subscription, at forty-one shillings per annum (post

Contributions, which are welcomed from both members and non-members,

Enquiries for advertising space should be addressed to the Institute offices. The postal address of the Institute is:

> The Institute of Navigation, at The Royal Geographical Society,


Telephone: Kensington 5021.



D.F. BEARINGS

when you need them most

When prolonged bad weather has made it impossible to obtain sights during an ocean passage and the navigator is approaching crowded shipping lanes and a dangerous coast he turns with confidence to his Marconi "Lodestone". He knows it will give him the accurate trustworthy information he needs to enable him to proceed in safety—in foul weather, when the ship is lively, just as in fair.



Marconi "Lodestone" Direction-Finder

The "Lodestone" is sturdy and compact, arranged for desk or bench mounting and may be installed at any distance up to 60 ft. from the loop aerial. Gyro-compass coupling is available if required. Degree and tuning scales are of large


diameter and internally illuminated for precision and easy reading. The use of the "sense check" switch automatically changes the bearing scale to the correct setting. Only in very exceptional cases will correction curves be necessary

MARCONI MARINE

maintain service facilities in all principal ports

THE MARCONI INTERNATIONAL MARINE COMMUNICATION COMPANY LIMITED

Marconi House, Strand, London, W.C.2. Telephone: COVent Garden 1234



PILOTAGE

in Congested Channels

By superimposing an image of the P.P.I. on a large scale chart, at the scale of the chart, the Unit gives an almost instantaneous fix of the ship's position and provides a continuous fix on other ships, etc. It has proved to increase considerably the accuracy of navigation ordinarily obtained by radar, particularly where True Motion equipment has been installed.

BARR & STROUD LTD.

ANNIESLAND, GLASGOW, W.3. 15, Victoria St., London, S.W.I

WITH SOME 8,000 TONS OF CARGO ON BOARD



The 'Maturata' was built by William Hamilton and Co. at Port Glasgow, and was commissioned for T. & J. Brocklebank Ltd. in October, 1955.

The mains supply is AC-440 v., 3 phase, 60 cps.





DECCA RADAR LIMITED · LONDON · ENGLAND

DECCA RADAR



arc of 40° in length is produced on a ground glass screen which is viewed in an adjustable plane mirror.

All stray light is effectively screened, and there is a completely unobstructed view of the card from above, permitting the normal use of an azimuth instrument by day or night.

> Send for our special Projector Binnacle Leaflet (NJ.58).

HEATH COMPANY

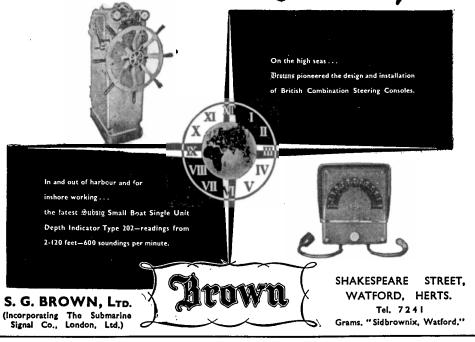
(Incorporated with W. F. Stanley & Co. Ltd.)

NEW ELTHAM

LONDON, S.E.9

Phone: ELTHAM 3836 Cables: "Polaris, Souphone, London"

A sure guide to a good ship....



THE USE OF RADAR AT SEA

A comprehensive handbook for the Navigator Revised edition including a new 16-page addendum. 45s. net

Published for THE INSTITUTE OF NAVIGATION by
HOLLIS & CARTER

25 Ashley Place, London, S.W.I.

Old book—NEW LOOK

THE ART OF ASTRONOMICAL NAVIGATION

by S. M. BURTON

being the modernized version of the old favourite
A MANUAL OF MODERN NAVIGATION


BROWN, SON & FERGUSON, Ltd. 52-58, DARNLEY STREET, GLASGOW, S.I

Price 18/6

Now...a **non-floated** gyro that cuts random drift 90%

Sperry's Rotorace* Gyroscope technique

uses counter-rotating motor-driven gimbal bearings



THE REVELATION of an entirely new engineering technique, Sperry Rotorace, now makes possible extremely accurate, lowcost gyroscopes. Reduction of random drift rate to only 0.25 degree per hour already has been achieved in systems using these gyros. And in laboratory tests, drift rates as low as 0.05 degree per hour have been achieved.

Rotorace attains this unprecedented accuracy by means of a relatively simple, lowcost method: a small servo-motor rotates the outer races of two gyro gimbal bearings in opposite directions . . . then reverses the rotation periodically. Result is that friction is cancelled, errors due to minute irregularities in bearing construction are averaged out, and pitting and wearing of bearings is virtually eliminated.

Rotorace gyros make possible Sperry Gyrosyn* compasses with greatly increased accuracy for ultra-precise navigation of civil and military high-performance aircraft. This improved accuracy is of particular importance for polar navigation or to provide the heading information where a Doppler navigation system is used. *Trade Mark

SPERRY instruments and equipment

SPERRY GYROSCOPE CO LTD · GREAT WEST ROAD · BRENTFORD · MIDDX · EALing 6771



Even allowing for the progress of four centuries, the Decca Navigator marks a tremendous advance. Not only does it provide an automatic, continuous and immediate fix at all times; it is remarkably simple to operate (a blessing




THE WORLD'S MOST ACCURATE NAVIGATION SYSTEM

Marconi in Naval Radio and Radar

Many of the World's Navies use

Marconi Equipment for Communications,

Navigational Aids and Radar



MARCONI

RADIO AND RADAR Systems for Warships

THE MATHEMATICAL PRACTITIONERS OF TUDOR AND STUART ENGLAND

E. G. R. TAYLOR

In his Foreword to this book, Sir Harold Spencer Jones writes: 'Professor Taylor has given a fascinating account of these mathematical practitioners and of the development of ideas, methods and instruments from Tudor times to early in the eighteenth century, which forms a valuable contribution to a little-known epoch in the history of navigation and surveying.'

- 'The Institute of Navigation is to be congratulated on having sponsored this valuable book.' Journal of the Royal Naval Scientific Service.
- 'An important contribution to the history of scientific progress in England, and in particular to the history of navigation.' The Geographical Journal.
- 'Members of the Institute of Navigation have reason to congratulate themselves upon their happy choice of an author.' Journal of the Franklin Institute (U.S.A.).
- 'This is a most important and interesting book.' The Nautical Magazine.

CAMBRIDGE UNIVERSITY PRESS

for the Institute of Navigation

Demy 8vo. 442 pages, illustrated. Price 55s. net (45s. to Members).

OBSERVATIONAL ERRORS

E. W. ANDERSON and J. B. PARKER

This is the first of a series of monographs which the Institute is sponsoring on subjects closely allied to navigation. Essentially it gives an elementary account of the ideas and concepts behind the statistical theory of errors. Though the examples used are primarily navigational, it is designed to appeal to all who have to deal with information or observations which are subject to error: navigation thus appears mainly as a convenient and convincing source of illustration. The style of writing is vivid and direct, and has led to an unconventional but simple presentation that will appeal to the practical man.

JOHN MURRAY

for the Institute of Navigation

Royal 8vo. 32 pages, 25 diagrams. Price 5s. net



WITH THE NEW ULTRA MARINE RADAR SIMULATOR

Employing the most advanced electronic techniques, Ultra Electric have developed the Marine Radar Simulator, an equipment which allows the student navigator to perform, entirely within the classroom, tactical and collision-avoidance exercises of a nature impossible or dangerous to simulate at sea. Utmost realism is achieved, and every aspect of navigation can be reproduced quickly and economically. Already acclaimed by both marine and technical worlds, the Marine Radar Simulator is a valuable contribution towards efficiency and safety on the world's sea lanes.

ULTRA ELECTRIC LIMITED

SPECIAL PRODUCTS DIVISION



KELVIN & HUGHES (MARINE) LIMITED - 99 FENCHURCH STREET - LONDON - EC3