© The Author(s), 2023. Published by Cambridge University Press on behalf of the Society for the Promotion of Hellenic Studies and the British School at Athens. This is an Open Access article, distributed under the terms of the Creative Commons Attribution-NonCommercial-ShareAlike licence (https://creativecommons.org/licenses/by-nc-sa/4.0/), which permits non-commercial re-use, distribution, and reproduction in any medium, provided the same Creative Commons licence is included and the original work is properly cited. The written permission of Cambridge University Press must be obtained for commercial re-use.

# REVIEW ARTICLE ARCHAEOLOGY IN GREECE 2022–2023 7 Recent research on climate, environment, and society in the ancient Greek world

Anton Bonnier | Uppsala University | anton.bonnier@antiken.uu.se

Recent research within Mediterranean archaeology has been increasingly concerned with societal responses to past climate changes in the Holocene. In Greek archaeology, such studies have benefited from an increasing volume of palaeoclimatic proxy data that has recently been made available from the Greek mainland. The current review discusses recent debates on climate and society in the ancient Greek world and also provides an overview of proxy records from Greece that have been published in the last 10 years. The paper further presents a focused discussion on the state of the available palaeoclimatological evidence for the first millennium BC. New palaeoclimatological proxy series from lake, marine, and wetland sediments, as well as from speleothem proxy records, provide important data that has been lacking for the Greek mainland in the past. These records provide new, promising avenues for integrative interdisciplinary research focused on human–environment dynamics in different periods of Greek antiquity, but challenges persist in how we can integrate and understand past climate shifts in connection with the archaeological evidence.

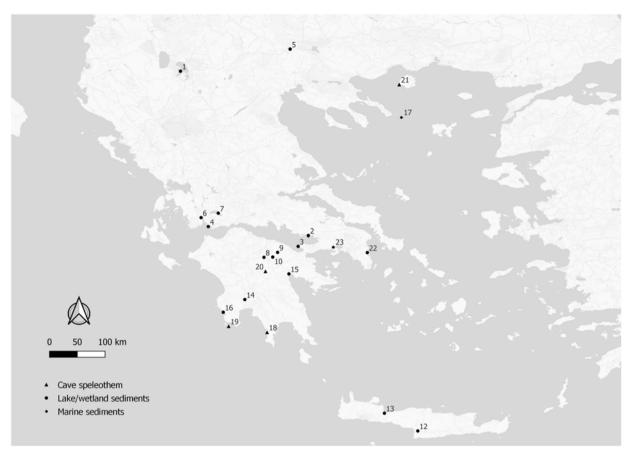
#### Introduction

The past decade has seen a growing volume of scholarship focused on climate change and societal responses to climate change in the ancient Mediterranean region, partly fuelled by our modern-day concerns about global warming. Regarding Greece, a substantial body of new palaeoclimatological proxy data (i.e. an indirect indicator of the nature of the climate at any given time) have also been published in the past 10 years and offer new opportunities for integrated perspectives on climate and societal responses in the ancient Greek world.

The aim of the current review is to highlight recent debates on climate and society in the ancient Greek world and to consider how we can move forward within the framework of integrated archaeological and palaeoenvironmental research. The paper will provide an overview of new proxy archives from Greece, published in the last 10 years, which provide data at a sufficient resolution for periods relevant to archaeologists and historians (corresponding to the Middle and Late Holocene in geological time scales encompassing approximately the past 8,000 years). The review will also present a more focused discussion on the state of the available palaeoclimatological proxy data for the first millennium BC, including the Archaic, Classical, and Hellenistic periods, i.e. periods that will be of specific interest to the readers of *Archaeological Reports* but which have not been extensively discussed within previous research on human–environment interactions in archaeology.

### Approaches to climate, environment, and society

Until recently, studies of climate and society in Greece and the eastern Mediterranean were focused primarily on the impact of climate change on societal collapse. Such research has generally been focused on the breakdown of societal organization and settlement structures in light of catastrophic climate events, which prompted periods of extraordinarily arid conditions in the Late Bronze Age (for example, Cullen *et al.* 2000; Middleton 2010; Kaniewski, Guiot and Van Campo 2015; Kaniewski and Van Campo 2017; Weiss 2017; see also the review in Weiberg and Finné 2022). In a Greek context, research has focused on the possible impact of the climate in the destruction of the Mycenaean palatial system, at the time of the so-called '3.2k event' (referring to 3200 BP in scientific dating, i.e. 1250 BC), which appears as a pronounced dry sequence in some (but not all) eastern Mediterranean palaeoenvironmental archives



Map 7.1. Sites referred to in text: 1. Lake Prespa; 2. Aliki; 3. Vouliagmeni; 4. Klisova lagoon; 5. Lake Dojran; 6. Etoliko lagoon; 7. Lake Trichonida; 8. Pheneos valley; 9. Kaisari valley; 10. Lake Stymphalos; 11. Asea valley; 12. Messara plain; 13. Lake Kournas; 14. Aghios Floros; 15. Lake Lerna; 16. Gialova lagoon; 17. M2; 18. Alepotrypa; 19. Mavri Trypa; 20. Kapsia; 21. Skala Marion; 22. Brauron; 23. Eleusis Bay. © BSA.

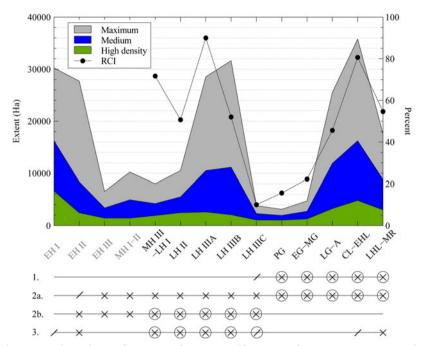
(Middleton, 2010; Drake 2012; Cline 2014; Knapp and Manning 2016; Finné et al. 2017; Vidal-Cordasco and Nuevo-López 2021; see also discussion in Weiberg and Finné 2018 with references). The focus on the interplay between climate change and collapse has at times been problematic, since it has tended to privilege climate as the primary cause behind societal breakdown without properly focusing on the nuances of socioeconomic structures that would have been impacted by climate change. Instead, the synchronicity of arid conditions and collapse has often been used as an indicator of direct climate impact. However, some of the research focusing on aspects of the Late Bronze Age collapse has been keen to stress that climate is part of a longer process prompting societal change. Brandon Drake (2012: 1,866), for example, refers to climate trajectories in the late second millennium BC as a 'gear shift in Mediterranean climate' that would not have constituted an 'event' but rather a process continuously putting stress on the system, necessitating analyses that also incorporate earlier climate trajectories and the interplay between longer processes and more rapid climate events. These issues have been treated in several studies carried out within the framework of the Domesticated Landscapes of the Peloponnese project (DoLP) at Uppsala University, Sweden. Studies of the later Bronze Age (LHIA-IIIC) carried out within the project have shown the importance of looking at the full span of the Late Helladic climate variability before the disappearance of the Mycenaean Palatial systems (Weiberg and Finné 2018; 2021). This research has shown that the build-up of socioeconomic structures and their expansion in periods of more favourable climatic conditions created agricultural vulnerabilities in the face of ensuing arid conditions, specifically in societies with limited adaptive capacity (Weiberg and Finné 2021). The focus on long- and medium-term developments, societal resilience, and climate variability has provided a more nuanced discussion on the impact of climate on Late

Bronze Age societies going beyond the synchronicity between climate events and collapse. The recent study of Riia Timonen and Ann Brysbaert (2021), published in a collection of papers stemming from a Brussels conference on climate and ancient societies in Europe and the Near East (Erdkamp, Manning and Verboven 2021), also offers a close analysis of how drier climate may have impacted specific aspects of subsistence, agricultural production, and monumental building programmes in the Argive plain in the Mycenaean period. While the study does not adopt the same long-term framework as the research by the *DoLP* group, it does however highlight the importance of examining how changes in the timing and amount of precipitation over time could have impacted specific features of the Mycenaean regional economies.

Going beyond the Late Bronze Age, scholarship on climate change and socio-environmental dynamics in the broader Mediterranean has in recent years been largely focused on different periods of Late Antiquity (see for example Haldon *et al.* 2014; 2018c; Haldon and Rosen 2018; Izdebski and Mulryan 2019). Kyle Harper's book on climate change in the later Roman Empire (2017) has prompted much critique and debate on the possible impact of climate on societal transformations in this period (Erdkamp 2019; Haldon *et al.* 2018a; 2018b). Discussions on climate change and socio-environmental trajectories in the Greek world during the historical periods have, however, been much more limited, particularly in the context of the Archaic, Classical, and Hellenistic eras (as has also been discussed in Post 2022a; Weiberg and Finné 2022). Multidisciplinary research on Egypt and the impact of volcanic eruptions on the Nile summer floods, disruptions in agricultural production, and societal responses during the Hellenistic period has been carried out by Joseph Manning and colleagues, utilizing Arctic ice core data (Manning *et al.* 2017; Ludlow and Manning 2021). This, however, represents a very distinct climatic system and the proxies used are not immediately relevant to other areas of the ancient Greek world.

Some interest in climate variability in Aegean Greece during the historical periods has been shown by historians working on ancient Greek economies. Alain Bresson, for example, offered a general discussion in his 2014 paper on climate and society in Greco-Roman antiquity, even though the palaeoclimatic proxy data that he used was of a more general and non-local nature (Bresson 2014). More recently Ruben Post utilized available proxy records from the northern Peloponnese to explore the ban on grain exports enforced by the Achaian league between ca 191 and 188 BC, arguing that increasingly dry conditions as inferred from the proxy data could have played into the restrictions imposed by the federal community (Post 2022b). In terms of research focused on the Greek archaeological record, members of the DoLP research group have further provided new comparative analyses of land use and climate in the Classical, Hellenistic, and Roman periods, particularly focused on the northeastern Peloponnese (Bonnier and Finné 2020; 2021). The approach utilized in these two studies is focused specifically on agricultural economies and on how the spatial extent of land use would have shifted in light of changes in hydroclimate, as is evident from archaeological survey data (ID13553, ID16793, ID16795, ID16682, ID10460, ID16448) and palaeoclimatic proxy records from speleothems. Unlike much of the research carried out for the Late Bronze Age and Late Antiquity, the interest in these periods has not been immediately tied to questions of societal breakdowns and fragmentation but rather how the trajectories provided by palaeoclimatic reconstructions can be connected with shifts in agricultural land use in both humid and drier periods. These studies, nevertheless, also discuss the interplay between sociopolitical changes and environmental dynamics in the Peloponnese, stressing the importance of integrating the environmental data with broader political and economic factors without privileging climate change as a primary cause.

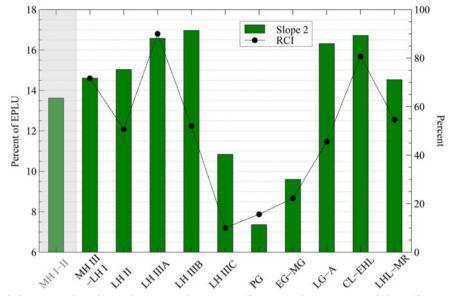
Much recent work has also taken broader diachronic perspectives on human responses to climate variability and environmental changes over longer periods in Greece and the Aegean. Such syntheses have been produced by scholars working within both archaeology and environmental sciences, highlighting the importance of understanding climate variability and socio-environmental developments both in light of negative as well as beneficial climate change, primarily in terms of dry or humid conditions (Weiberg *et al.* 2016; 2019; Weiberg, Bonnier and Finné 2021). The work carried out by the *DoLP* group, which uses GIS-based spatial analyses of survey data and palaeoclimatic sequences from cave records, displays staggering synchronicity between archaeological periods of land use expansion and above-average wet conditions in most, but not all, periods (a notable exception is the MHIII-LHI time frame). This type of



7.1. Land use and climate trends in the northeastern Peloponnese. Changes in the maximum extent, medium extent, and highdensity extent of land use as derived from GIS-based kernel density analysis are shown in hectare values together with the relative climate index (RCI). The RCI is based on the number of above-average humid data points in the Kapsia, Alepotrypa, and Mavri Trypa datasets according to the relative archaeological chronology. A higher RCI value is suggestive of more humid climate conditions (Weiberg, Bonnier and Finné 2021: fig. 2).

comparison was possible through the grouping of palaeoclimatic proxy data according to the relative archaeological periods using the proportion of data points displaying above-average wet conditions from Peloponnesian speleothems (Bonnier, Finné and Weiberg 2019; Weiberg, Bonnier, and Finné 2021; Fig. 7.1). The study thus shows the importance of adapting chronological resolution to facilitate comparison between proxy data and the archaeological record (Weiberg and Finné 2022). This research also highlights how humid climate conditions may have helped to push land use and cultivation in areas of the landscape with thinner soil cover in different periods (Bonnier and Finné 2021; Weiberg, Bonnier and Finné 2021; Fig. 7.2). Land use expansion under wetter conditions may, in turn, have increased the vulnerability of farmers operating in more marginal areas in subsequent dry periods, particularly in naturally drier areas of the Greek mainland and the Aegean such as Attica and the northeastern Peloponnese. These analyses of climate and land-use patterns should ideally also be paralleled with future research adopting more site-specific analyses of archaeological material. A recent study by Flint Dibble and Martin Finné (2021) focusing on excavated faunal assemblages highlights, for example, how climate can be understood as a possible factor of changing foodways and agricultural strategies in the transition from the Bronze Age to the Early Iron Age in Greece. Such research emphasizes the importance of integrating different forms of archaeological data with palaeoenvironmental sequences to track the various features of society that may have been impacted by climate changes over time.

In general, much of this recent research has been thoroughly interdisciplinary, involving scholars from different fields. It has also prompted the development of new comparative methods and integrated approaches. The methodological developments in turn provide possibilities for new ways of integrating and thinking about causation and socio-environmental dynamics. The work thus highlights the importance of achieving *consilience* between scholars from various disciplines working together in both project design and research, providing methodological balances (see Izdebski *et al.* 2016). In particular, all researchers of different disciplinary backgrounds need to be aware of the limitations and margins of error



7.2. Land use and climate trends in the northeastern Peloponnese. Changes in the proportion of Slope Class 2 in maximum extent of the extent of possible land uses (EPLUs) as derived from GIS-based kernel density analysis together with the RCI. Slope Class 2 is composed of sloping ground that is susceptible to erosion when cultivated without terracing. The RCI is based on the number of above-average humid data points in the Kapsia, Alepotrypa, and Mavri Trypa datasets according to the relative archaeological chronology. A higher RCI value is suggestive of more humid climate conditions (after Weiberg, Bonnier and Finné 2021: fig. 3).

present in the palaeoenvironmental proxy data as well as the complexities inherent in using historical evidence and archaeology to examine societal dynamics in light of environmental change.

#### Proxy data: new archives and new methodological approaches

The past decade has seen a substantial increase in the amount of palaeoclimatic proxy data available from Greece. Given the scarcity of ancient written testimony on weather and climate, palaeoclimatological proxies offer essential evidence for addressing questions on human–environment interactions and possible climate impact on societies in the ancient Greek world (Finné *et al.* 2011; Erdkamp 2021). The use of proxy data is, however, complicated by aspects of chronological resolution and spatial coverage as well as differences in terms of what the signals indicate with regard to climate, for example, changes in temperature and/or precipitation (Weiberg *et al.* 2016; Finné and Weiberg 2018; Finné *et al.* 2019). Environmental and geographical factors further limit the types of records that are available. In many parts of temperate Europe, tree ring data offer some of the best high-resolution climate proxies but such data is limited for Greece and the data series that do exist from northern Greece only cover later periods, spanning the Middle Ages from AD 1089 onwards (Griggs *et al.* 2007; Klippel *et al.* 2018; Esper *et al.* 2021). Most of the recently published proxy data from Greece consist, instead, of sediment records extracted from lacustrine and marine environments as well as climate proxies derived from cave speleothems (Finné *et al.* 2011; 2019; Weiberg *et al.* 2016).

#### Proxy records from lake, wetland, and marine sediments (Map 7.1)

Coring in lakes and wetland areas can provide complex and multifaceted environmental archives that include palaeoclimatic proxy data as well as other signals (Weiberg *et al.* 2016). Palaeoclimatic signals from lake records can be inferred from changes in the hydrological balance recorded by different proxies. The ratio of total organic carbon and total nitrogen stored in sediments has, for example, been used to determine depositional conditions and can potentially be tied to palaeoclimatic changes affecting lake levels (Avramidis *et al.* 2013), even if factors other than climate may also impact the ratio. Hydrogen isotopes ( $\delta^{18}$ O) from lake sediments have also been widely used in the Mediterranean region as a climate

proxy (Roberts et al. 2008). In terms of recent trends within research on lake sediments and palaeoclimatology in Greece, much new work has utilized X-ray fluorescence (XRF) analysis of geochemical elements in combination with Bayesian age-depth models – in the past decade, this method of analysis has been applied on sediment cores from Lake Prespa (Aufgebauer et al. 2012); Lake Dojran (Francke et al. 2013); Etoliko lagoon (Haenssler et al. 2013); Kotychi lagoon (Haenssler et al. 2014); Asea valley (Unkel et al. 2014); Lake Stymphalos (Seguin et al. 2019); Aliki (Boiotia) (Emmanouilidis et al. 2020b); Lake Trichonida (Seguin et al. 2020a); Pheneos and Kaisari valleys (Seguin et al. 2020b); Lake Vouliagmeni (Perachora) (Emmanouilidis 2022a); Klisova lagoon (Emmanouilidis et al. 2022b). XRF scans provide the ratio of selected elements in extracted sediments, and some of these have been linked to precipitation and lake water evaporation. Variations in the ratio of rubidium and strontium (Rb/Sr ratio) have, for example, been used in multiple studies as proxies for chemical weathering intensity (Unkel et al. 2014; Emmanouilidis et al. 2020a; Seguin et al. 2020a; 2020b). A higher ratio of Rb/Sr is suggestive of weak weathering and can be linked to increased precipitation in lake catchments while a decreasing Rb/ Sr ratio has been associated with dry conditions (Unkel et al. 2014; Emmanouilidis et al. 2020b). Clay minerals, including potassium (K) and zirconium (Zr), have also been used to determine run-off patterns and erosion, which can potentially be linked to changes in hydroclimate. Carbonate proxies, such as the ratio of calcium and strontium (Ca/Sr ratio), can further provide evidence of summer evaporation and a high Ca/Sr ratio is indicative of lower lake levels (Heymann et al. 2013; Unkel et al. 2014; Seguin et al. 2020a). Statistical approaches and, in particular, principal component analysis grouping geochemical elements derived from XRF analysis have been employed to examine variation in component groups. The groups presenting the most variation in the data (PC1) have been used in several studies as a signal related to hydroclimatic trends (Seguin et al. 2020a; 2020b; Emmanouilidis et al. 2022a).

Recent work on sediments from Greek lake records has also been focused on new methods and analyses of biological proxies. In the past 10 years, the study of diatoms as potential climate proxies has been carried out at multiple lacustrine archives in the Greek mainland: Lake Dojran (Francke *et al.* 2013); Lake Prespa (Cvetkoska *et al.* 2014); Aghios Floros (Katrantsiotis *et al.* 2016); Messara plain (Crete) (Ghilardi *et al.* 2018; 2019); Lake Kournas (Crete) (Jouffroy-Bapicot *et al.* 2021) and Lake Vouliagmeni (Emmanouilidis *et al.* 2022a). Diatoms are single-celled species of algae that exist in lake environments, and different species cluster in certain hydraulic environments. The study of diatoms in cored sediments can therefore be used to provide evidence of hydrological change, especially when complemented with data series for carbon and nitrogen isotopes (Seguin *et al.* 2020b). Diatoms may, for example, be used to examine shifts in lake levels that can be indicative of precipitation and evaporation, i.e. relating both to hydroclimate and changes in temperature as well as water depth impacted by tectonics (Norström *et al.* 2018).

Another interesting development in terms of Greek palaeoclimatic proxies from lake records is the analysis of carbon and hydrogen isotopes in leaf wax-derived *n*-alkanes from terrestrial and aquatic plants (Aghios Floros: Norström *et al.* 2017; 2018; **Gialova lagoon**: Katrantsiotis *et al.* 2018; **Lake Lerna**: Katrantsiotis *et al.* 2019; Tenaghi Philippon: Schemmel *et al.* 2017; Lake Dojran: Thienemann *et al.* 2017). *N*-alkanes are molecules that consist of carbon and hydrogen produced by plants either algae, aquatic macrophytes, or terrestrial. Different isotopes of hydrogen can be incorporated into the molecules and the measurable ratio between these forms of hydrogen (denoted  $\delta D$ ) can serve as a proxy for hydroclimate change, since variations are linked to changes in the source water that is absorbed by the plants. The isotope composition of the source water is in turn affected by both precipitation and temperature (Norström *et al.* 2018). At both Aghios Floros and Lerna, the proportion of  $\delta D_{23}$  from aquatic macrophytes has, for example, been used to determine shifts between humid and drier conditions (Norström *et al.* 2018; Katrantsiotis *et al.* 2019). Carbon isotopes ( $\delta^{13}C$ ) of terrestrial plant wax-derived alkanes have further been used at Aghios Floros to track changes in drought-adapted plant communities (Norström *et al.* 2017; 2018).

Overall, the production of new proxy series from sedimentary sequences (from lakes and wetlands) has added new data indicating climate variability that can be of use to archaeologists working on human– environment interactions in the ancient Greek world. There are, however, issues and potential challenges that need to be kept in mind and that complicate the use of these records. Changes in the hydrological environments can be linked to shifts in precipitation and temperature, while the geochemical composition of sediments can also be linked to human activities in the lake catchments (Seguin et al. 2020b). Clearance of vegetation in connection with farming may, for example, increase surface run-off and accelerate erosion in the catchments, which, in turn, may affect lake levels. Anthropogenically-forced erosion can thus provide similar signals in the lake records to changes in hydroclimate (see discussion in Seguin et al. 2020b). The recent analysis of the isotopic composition of the *n*-alkanes may in this sense be a way to overcome some of these problems as the data reflects the isotopic composition carried through the source water of the plants producing the leaf waxes. In particular, the  $\delta D_{23}$  signal can be useful as it is attributed to submerged or floating macrophytes and can therefore not be tied to run-off derived from the catchments (Katrantsiotis et al. 2019). However, a problem linked to the use of the isotopic composition of the *n*-alkanes from macrophytes is that in Greece the source water can come from karstic springs, as in the case of Lake Lerna. The input of water from karstic springs makes the interpretation more complex, since the origin in both time and space of the source water can be complex. Lake records should, nonetheless, be seen as reflecting primarily local environmental conditions that should be analysed in connection with human impact on the surrounding landscape. Archaeology can therefore play an important part in deducing the level of anthropogenic impact that may disturb the palaeoclimatic signals in the lake proxy records.

In contrast to lake records discussed above, cored sediments from marine environments contain proxy data that offer more regional signals. Methods used in the analysis of sediment cores from marine environments have included studies of stable isotopes from sediments and lipid biomarkers as well as studies of biological proxies, such as coccolithophores, foraminifera, ostracods, and dinoflagellates, to examine changes in seasonal sea surface temperature (Kuhnt *et al.* 2007; Chen, Zonneveld and Versteegh 2011; Gogou *et al.* 2016). The amount of recently published high-resolution data from Greek waters is, however, limited. A single core providing high-resolution palaeoclimatic data from the northern Aegean has been published within the past decade (multicore **M2**), but this record does not provide any data before the first millennium AD (Gogou *et al.* 2016). Several marine records published before the past decade provide evidence that span periods of antiquity (Geraga *et al.* 2000; 2005; 2010; Rohling *et al.* 2002; Kuhnt *et al.* 2007), though some of the data is at comparatively low temporal resolution, making the integration with archaeological datasets difficult.

#### **Pollen records**

A biological proxy that has been extensively sampled from both lake and marine sediment records in Greece is fossilized pollen grains, a proxy which can be used to reconstruct vegetation changes over time (Weiberg et al. 2016). Changes in the proportion of pollen have, in past research, been used as a proxy for climate changes relating both to temperature and precipitation in longer time series. Specifically, arboreal pollen has been used to examine the impact of climatic changes on regional vegetation, since specific arboreal taxa such as *pinus* and *abies* thrive under humid conditions (Aufgebauer et al. 2012). A decrease in the overall proportion of arboreal pollen and an increase in the proportion of shrubland vegetation has thus been linked to more arid conditions, particularly in the Early Holocene as well as earlier periods (Panagiotopoulos et al. 2013; Pross et al. 2015). There are, however, significant problems with using pollen as a climate signal for the Middle and Late Holocene in Greece (as well as in the Mediterranean at large) due to the anthropogenic impact on vegetation during these periods (Calò et al. 2012; Kouli 2012; Kyrikou et al. 2020). Woodland clearance due to expanding agricultural land use will, for example, have severely impacted the potential climatic signal of arboreal taxa. Previous comparisons between archaeological site data and pollen records have demonstrated that deforestation and a reduction in the proportion of arboreal taxa occur in periods when we also observe an expansion of site numbers and heavy anthropogenic impact on the landscape (Weiberg et al. 2016; 2019). Contraction of land use can further result in the regeneration of woodlands also under comparatively dry conditions. Pollen data can therefore not be used as a reliable palaeoclimatic proxy from at least the Late Neolithic/Early Bronze Age onwards in Greece.

Pollen records, nevertheless, provide crucial evidence for changes in landscape and shifts in agricultural strategies that can be used to examine societal responses to climate change, as inferred from other proxies.

The variability of different taxa provides indications of vegetation changes that may be linked to changes in land-use patterns, cultivation strategies and economic practices (Weiberg *et al.* 2019; Weiberg, Bonnier and Finné 2021); but there are issues connected with the use of pollen data for archaeological research that needs to be kept in mind. Chronology is a key factor in how we use and compare pollen data together with archaeological evidence and there are often dating issues inherent in the pollen data. As in the case of other proxy records, dating issues are important to consider, especially in connection with older records, while new records often have more robust age-depth models based on multiple  $C^{14}$  dates (Finné and Weiberg 2018).


The spatial context of pollen archives is also important to consider. Different taxa provide different spatial signals. Both *abies* and *pinus* are often present as the largest proportion in records and generally originate from a much broader area compared to cultivars such as cereals, which enter the records primarily from the local area. The spatial context of the data cannot, therefore, be solely equated with the catchment area of, for example, the lake archives providing the pollen sequences (even if this is the case for some taxa). The location of the archives should also be considered when using different datasets. Pollen grains are primarily preserved in lake, wetland, or within marine sediments, meaning that the recovery of data is largely restricted to very specific areas of the landscape that may not be situated close to where we have recorded archaeological data. Pollen records from southern Greece are currently constituted by archives primarily in lowland areas, usually coastal environments, while in northern Greece the available pollen records generally come from inland locations (Weiberg *et al.* 2016; 2019; Izdebski *et al.* 2020). The environmental context of the different areas of Greece (see discussion in Weiberg *et al.* 2019).

Recent research has also utilized statistical methods for looking beyond individual records and has instead attempted to synthesize data to examine diachronic regional trends. Weiberg and colleagues (2019), for example, have used cluster analysis of multiple archives in both southern and northern Greece in 200-year time windows (for a description of the methods, see also Woodbridge, Roberts and Fyfe 2018). The broader trends in terms of vegetation cover resulting from this study can also be linked with regional economic developments and land use pressure in both prehistory and the historical periods. Panel data models based on interpolations of values from multiple pollen records from southern Greece have recently also been used to investigate changes in cultivation patterns and links between land use and trade in ancient Greece (Izdebski *et al.* 2020). The regional approaches provide new possibilities for providing models of full data series that can be helpful when looking at the potential impact of climate change on land-use strategies and anthropogenically induced land cover change.

#### Proxy records from speleothems

Speleothems (primarily stalagmites) from Greek caves have provided different types of proxies (**Fig. 7.3**). This data has been published in the past decade and offered significant new evidence for past climate variability (**Kapsia**: Finné *et al.* 2014; **Alepotrypa**: Boyd 2015; **Mavri Trypa** cave on Schiza island: Finné *et al.* 2017; **Skala Marion** on Thasos: Psomiadis *et al.* 2018; see also Weiberg *et al.* 2016). Speleothem records are particularly useful in a Greek context, since several areas of the mainland are formed by limestone bedrock and caves containing speleothem are abundant. There is thus a great potential for expanding the volume of palaeoclimatic data from this type of archive and increasing the spatial and chronological resolution of climate reconstructions in the future. Speleothems form when surface water loaded with chemically weathered limestone bedrock enters a cave void and calcite is deposited. Calcite stalagmites drip-by-drip over long periods of time can be analysed for the composition of oxygen isotopes ( $\delta^{18}$ O). This proxy has, in a Mediterranean context, been interpreted to reflect variability precipitation amounts and soil moisture (Bar-Matthews *et al.* 2003; Finné *et al.* 2014; 2017; Cheng *et al.* 2015; Psomiadis *et al.* 2018).

The chronology of the proxy data is defined by uranium-series dating (U-Th dating) (Richards and Dorale 2003). Uranium decays into thorium at a known rate and, by measuring the ratio between the two, the age of the sample can be determined. Under favourable circumstances (high uranium and low detrital

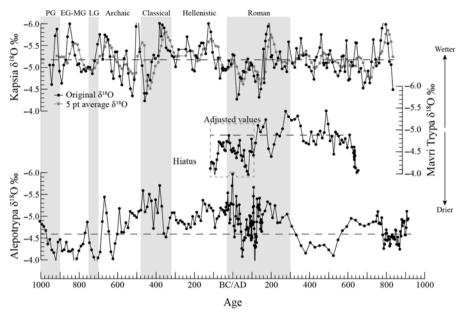


7.3. Scan of the Kapsia speleothem cut in half for analysis. © M. Finné.

input), chronologies for speleothems can be precise in comparison with radiocarbon dating, with two sigma  $(2\sigma)$  uncertainties only of around two decades. Proxy analyses in speleothems can be conducted at a sub-millimetre resolution, which, depending on the growth rate of the sample, can provide sub-decadal information about climate change (for a discussion on U-Th dating and radiocarbon dating and temporal resolution, see Finné and Weiberg 2018).

#### Climate variability in the first millennium BC

Looking specifically at palaeoclimatic trajectories in the first millennium BC, the three published cave records from the Peloponnese offer a good starting point as they provide sequences that together span most or parts of the first millennium BC. Both the Alepotrypa and Kapsia caves provide complete datasets for this time frame, while in the Mavri Trypa record, there is a growth hiatus between 2952–2067 BP (i.e. 1002–117 BC). The latter also provides only limited data for the Hellenistic to Early Roman period (Finné *et al.* 2014; 2017; Weiberg *et al.* 2016). This is unfortunate since the Mavri Trypa record has a high temporal resolution (number of samples per year) as well as relatively low dating uncertainty, unlike other

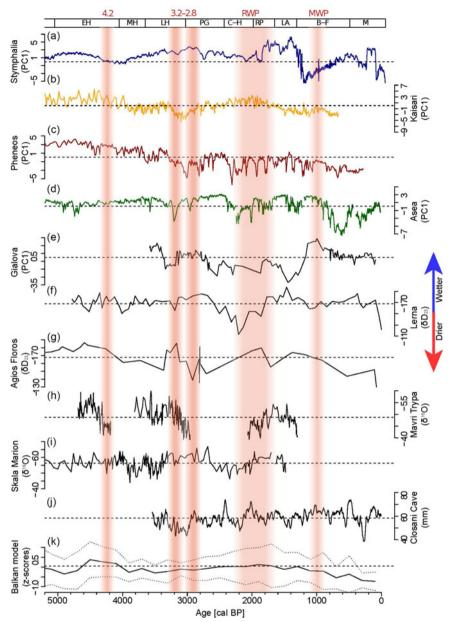


7.4. The  $\delta^{18}O$  series from the Kapsia, Mavri Trypa, and Alepotrypa speleothem records in the first millennium BC and first millennium AD. The shaded area highlights the duration of relative archaeological periods in the first millennium BC: PG = Protogeometric; EG-MG: Early to Middle Geometric; LG = Late Geometric. Adapted after Bonnier and Finné 2020: fig. 2.

records that have high sampling resolutions but also more pronounced dating uncertainties, with Kapsia being the most problematic (Finné *et al.* 2014; Finné and Weiberg 2018).

In terms of the oxygen isotopes ( $\delta^{18}$ O) series, the records nevertheless provide broader trajectories that are similar to each other even if there are some discrepancies between shorter time-slices (**Fig. 7.4**). Aboveaverage dry conditions seem to have prevailed in most of the Early Iron Age and Geometric periods, even if wetter spells also occur within this time frame. In the Archaic period, the signal seems to be more mixed, highlighting shifts between wetter and drier conditions at different times in the Kapsia and Alepotrypa records. The Classical to Early Hellenistic period, down to about 200 or 150 BC, is instead characterized by a generally humid climate, even if the Kapsia record suggests a pronounced dry spell in the first half of the fifth century BC. In the Kapsia record, dry conditions again seem to be present from the late second century BC going into the second century AD, while the Alepotrypa record suggests a dry spell slightly later, in the middle of the first century AD. The Mavri Trypa record is in turn difficult to interpret for the Late Hellenistic period due to the earlier growth hiatus but seems to indicate dry conditions also in the first century AD, even if the regrowth of the speleothem may suggest an increase of water entering the cave.

The trends provided by the Peloponnesian speleothems are not, however, mirrored in the data from the Skala Marion cave on Thasos in northern Greece (see the trend included in **Fig. 7.5**). Here we can observe almost the opposite signal for the late second and first millennium BC: the period between 1450 and 750 BC is largely characterized by humid climate conditions without any indications of the arid conditions seen in the other records for the Late Bronze Age and the Early Iron Age. A shift towards a drier climate can instead be observed in the second half of the first millennium BC, after which the oxygen isotopes ( $\delta^{18}$ O) indicate humid conditions moving into the first centuries AD (Psomiadis *et al.* 2018). The differences between the climate signal from the Peloponnesian cave archives and the Skala Marion speleothem are interesting and can be attributed either to regional differences in climate or ambiguities in proxy interpretation or to dating inaccuracies. These differences show the importance of using local records as part of archaeological research. It is, however, interesting that a recently published record from the Kocain cave in southwestern Turkey shows close similarities to the Peloponnesian records. The trends from Kocain in terms of precipitation through measurements of oxygen isotopes ( $\delta^{18}$ O) and effective



7.5. A comparison of proxy series from lake and speleothem archives: (a) geochemical proxies/PC1, Stymphalos (Peloponnese); (b) geochemical proxies/PC1, Kaisari (Peloponnese); (c) geochemical proxies/PC1, Pheneos (Peloponnese); (d) geochemical proxies/PC1, Asea (Peloponnese); (e) geochemical proxies/PC1, Gialova (Peloponnese); (f)  $\delta D_{23}$ , Lerna, Peloponnese (Greece), (g)  $\delta D_{23}$ , Agios Floros, Peloponnese; (h)  $\delta^{18}O$ , Mavri Trypa, Schiza Island; (i)  $\delta^{18}O$ , Skala Marion, Thasos; (j) autumn–winter precipitation, Closani cave (Romania), (k) Balkan synthesis based on z-scores based on 10 sedimentary archives. Shaded red areas indicate periods of potentially drier or warmer climate (RWP = Roman warm period; MWP = Medieval warm period). Seguin et al. 2020b: fig. 8.

moisture utilizing magnesium to calcium ratios (Mg/Ca) are, in particular, close to the trends seen in the isotope data from Kapsia (Jacobson *et al.* 2021).

The climate signals provided by the lake and wetland archives offer a much more heterogenous picture, even within the Peloponnese. The recent comparison of multiple lake records based on PC1 ratios carried out by Joana Seguin and colleagues is telling (Seguin *et al.* 2020b) (**Fig. 2.5**). The humid conditions visible in the Classical and Hellenistic period down to the second century BC, as suggested by the cave records, are not always reflected in the lake records, where we seem to observe instead increasing aridity and/or

higher temperatures already in the fourth century BC at both Pheneos and Asea, while the climate signal seems to be more humid and stable at both Kaisari and Stymphalos at this time (Seguin *et al.* 2020b; but for Asea, see also Unkel *et al.* 2014). At Lake Lerna, the analyses of stable isotopes from *n*-alkanes also point towards increasingly dry conditions in the Classical and Hellenistic periods, culminating in a very dry spell between the fourth and first century BC (Katrantsiotis *et al.* 2019).

A dry spell in the second half of the first millennium BC is further suggested by biological proxies (microfauna) analysed from Lake Keri, Zakynthos (Avramidis *et al.* 2017). However, in the southwestern Peloponnese, some slightly different trajectories can be inferred from multiproxy analyses of lake sediment cores. At Aghios Floros, the analysis of diatoms and geochemical elements indicates that accumulation rates seem to increase in around 850 BC following a period of dry conditions. Also, the appearance of benthic and planktonic species in the middle of the first millennium BC is indicative of the formation of a shallow body of water in the marshland, which, in turn, points to increasingly humid conditions (Katrantsiotis *et al.* 2016). The analysis of stable isotopes from *n*-alkanes of both terrestrial and aquatic plants at **Aghios Floros** also suggests dry conditions in the initial part of the first millennium BC followed by increasingly humid conditions in the Late Geometric period and onwards (Norström *et al.* 2017; 2018).

Further west in Messenia, the recorded Rb/Sr ratio in the Gialova lagoon suggests that dry conditions were present from the Late Bronze Age down to around 500 BC (Emmanouilidis *et al.* 2018), but the study of isotopes from *n*-alkanes of terrestrial plans ( $\delta D_{31}$ ) nuances these results and instead suggests a trend towards wetter and/or colder conditions in the period between *ca* 1050–750 BC. In the Archaic and Classical periods, down to the middle of the fourth century BC, the record suggests increasingly dry and/or warm conditions, but these conditions do not reach the arid conditions of the Late Bronze Age (Katrantsiotis *et al.* 2018).

North of the Peloponnese, at the Aliki salt march (by ancient Siphai on the western coast of Boiotia), for example, a multiproxy analysis indicates humid conditions in the second half of the first millennium BC, but human activities in the catchment of the marshland have also had a clear impact on the record, suggesting that any palaeoclimatic interpretation should be made with caution (Emmanouilidis *et al.* 2020b). The PC1 and Rb/Sr ratio from a core extracted at Lake Trichonida in Aitolia highlight changes in the hydrological environment indicating wet conditions in the Archaic period. After the Archaic period the record suggests instead slight shifts between drier and more humid conditions in the Classical period, followed by a progression towards drier conditions that reach their peak in the Early Roman period (Seguin *et al.* 2020a).

The arid conditions in the Late Hellenistic and Early Roman periods as suggested by the cave records are to a certain extent also highlighted by the data from the lake records, even if dry conditions seem to commence earlier in some of the archives in the northern and central Peloponnese. Dry conditions in the first centuries AD, are, for example, suggested by both hydrogen isotopes ( $\delta 18^{O}$ bulk) and geochemical proxies from Lake Vouliagmeni on the Perachora Peninsula in the northern Peloponnese, whereas the same record provides evidence of wetter conditions in the Classical period (Emmanouilidis *et al.* 2022a). At both Gialova and Aghios Floros in Messenia, there is also a shift towards drier conditions in the first centuries AD based on the multiproxy analysis (Norström *et al.* 2017; 2018; Katrantsiotis *et al.* 2018). However, at the Kaisari polje in the northern Peloponnese, the signal indicates a continuation of stable and slightly wetter conditions in the Early Roman period (Seguin *et al.* 2020b). Similarly, at Asea the geochemical proxies suggest a shift towards wetter and/or colder climate conditions in the first centuries AD (Unkel *et al.* 2014).

The diverse signals provided by different proxy records from the Peloponnese emphasize that it is difficult to build a general model of climate and climate change in the first millennium BC. The differences between the signals could reflect actual differences between local climate trajectories, but the impact of anthropogenic land use in the lake catchments must also be considered as a potential factor, particularly concerning the geochemical proxies, as discussed above. The differences between records could also be at least partly linked to the chronological uncertainties and differences in terms of chronological resolution. Geochemical proxies and the PC1 trends are provided at a higher temporal resolution compared to stable isotope data of *n*-alkanes (as discussed by Seguin *et al.* 2020a). The differences between archives and regional variations can also be tied to atmospheric circulation patterns that impact regional variations in

precipitation and temperature in the Greek mainland between the drier east and the more humid west (Katrantsiotis *et al.* 2019; Seguin *et al.* 2020a; Post 2022b).

When reading scientific reports on the proxy data, it is, however, not always straightforward to understand what the signals convey in terms of either temperature or hydroclimate. Most records nevertheless seem to be linked to precipitation variability, which is important in terms of ancient agriculture. This was dependent on winter and spring precipitation for cultivation. Grains (both wheat and barley) have thresholds connected to annual rainfall that will affect the output of the crops (Aschonitis *et al.* 2013; Bonnier and Finné 2021, with references). In years with drier conditions the output may be severely impacted, especially in the naturally drier areas of the Greek mainland, such as Attica and the northeastern Peloponnese. Olives are difficult to place in a specific climatological context, as they are, to a large extent, resilient in dry climates and more sensitive to cold temperatures and winter frosts but can nevertheless be affected by changes in precipitation. The output of olives is generally higher from trees situated in areas that receive between 400mm and 600mm of rainfall annually, even if cultivation can be successful in areas with lower rainfall. Severe droughts in 'off years' can, however, impact the biennial cycle and hinder the growth of wood, which can also impact yields in coming years (Foxhall 2007).

The expansion in the more humid phases of the first millennium BC of agricultural land use and the increased use of sloping ground with thinner soil cover can thus be suitably matched with an increase in olive cultivation (Bonnier and Finné 2020; 2021). Both individual archives and syntheses of pollen records suggest an expansion of olive cultivation in the seemingly humid Archaic, Classical, and Early Hellenistic periods followed by a subsequent reduction in the proportion of *olea* in the possibly drier Late Hellenistic and Roman period (**Brauron**: Kouli 2012; **Eleusis Bay** (marine core SP2): Kyrikou *et al.* 2020; multiple archives: Weiberg *et al.* 2019; Izdebski *et al.* 2020). These trends are also synchronic with the contraction of land use away from areas with thinner soil cover (Bonnier and Finné 2021), but care should be taken not to overemphasize these general trends and, as always, local records are important to nuance the picture.

The recent palynological analysis of a new core extracted at Lake Lerna shows an expansion in the proportion of olive cultivation during the Roman period (Vignola *et al.* 2022). Similarly, at Lake Kournas on Crete, there is no substantial change in land use during the Roman period and olive cultivation is maintained in high proportions throughout this period (Jouffroy-Bapicot *et al.* 2021). As in the case of the climate proxies, it is important to consider the local context of the land-use trajectories suggested by the pollen data. The geomorphology and topographic environment of the lake catchments could, for example, influence the possible impact that a shift in climate may have had on cultivation patterns. An increase in the volume of available high-resolution palaeoenvironmental records can therefore help to distinguish between local and regional trajectories and, in combination with archaeology, can provide a more multifaceted picture of climate and socio-environmental dynamics in the Greek world.

#### **Conclusion: moving forward**

The past decade has seen a substantial increase in the volume of research surrounding human–environment interactions in the Greek world as well as a rapid growth in the volume of available proxy data, particularly from the Peloponnese. Recent research highlights above all the synchronicity of different environmental and socioeconomic processes, as seen from both palaeoenvironmental proxies and the archaeological record. In particular, long-term perspectives have been useful in identifying patterns and recurrent issues linked to both dry and wet climate phases. The chronological uncertainties, inherent in all records, nevertheless emphasize the need for an increase in the volume of reliable proxy data with both high temporal resolution and lower chronological uncertainties to provide more secure comparisons of archaeological and palaeoenvironmental datasets through chronology. New records from sediment cores and speleothems from multiple areas of Greece and the Aegean would thus help to provide a broader picture of regional climate trajectories as well as show local variations within these trajectories. Any improvements in the chronology of archaeological datasets through new C<sup>14</sup> dates and refined ceramic

chronologies would be equally useful to enhance data comparison, as the archaeological data often sets the limits of chronological resolution of the integrated analyses.

But comparative research based solely on the comparison of times series is not enough. We also need to think further about how climate change can impact socioeconomic processes and stimulate societal responses at different societal scales. Such dynamics need to be considered at multiple scales – from the household level to regional settlement structures and associated land use – and we need to develop further methods for such integrated research. Here archaeology must play a key role. In particular, we need to improve the archaeological record and explore questions on climate and human–environment interactions when designing archaeological projects and archaeological sampling strategies. We need to increase the volume of archaeobotanical and zooarchaeological evidence arising from excavated contexts of different site types (both urban and rural) from all periods. This will help us to examine how consumption patterns and agricultural strategies may, or may not, have been impacted by climate variability. New scientific analyses of faunal and plant remains are also crucial. Stable isotope analyses can, for example, provide diachronic evidence for agricultural production strategies, patterns of manuring and irrigation as well as the seasonal mobility of herds, which is highly important for future discussions on past climate change and societal responses.

## **Bibliography**

- Aschonitis, V.G., Lithourgidis, A.S., Damalas, C.A. and Antonopoulos, V.Z. (2013) 'Modelling yields of non-irrigated winter wheat in a semi-arid Mediterranean environment based on drought variability', *Experimental Agriculture* 49, 448–60 https://doi.org/10.1017/S001447971300015X
- Aufgebauer, A., Panagiotopoulos, K., Wagner, B., Schaebitz, F., Viehberg, F.A., Vogel, H., Zanchetta, G., Sulpizio, R., Leng, M.J. and Damaschke, M. (2012) 'Climate and environmental change in the Balkans over the last 17 ka recorded in sediments from Lake Prespa (Albania/F.Y.R. of Macedonia/Greece)', *Quaternary International* 274, 122–35 https://doi.org/10.1016/j.quaint.2012.02.015
- Avramidis, P., Geraga, M., Lazarova, M. and Kontopoulos, N. (2013) 'Holocene record of environmental changes and palaeoclimatic implications in Alykes Lagoon, Zakynthos Island, western Greece, Mediterranean Sea', *Quaternary International* 293, 184–95 https://doi.org/10.1016/j.quaint.2012.04.026
- Avramidis, P., Kalaitzidis, S., Iliopoulos, G., Papadopoulou, P., Nikolaou, K., Papazisimou, S., Christanis, K. and Van Wijngaarden, G.J. (2017) 'The so called "Herodotus Springs" at "Keri Lake" in Zakynthos Island western Greece: a palaeoenvironmental and palaeoecological approach', *Quaternary International* 439, 37–51 https://doi.org/10.1016/j.quaint.2016.12.014
- Bar-Matthews, M., Ayalon, A., Gilmour, M., Matthews, A. and Hawkesworth, C.J. (2003) 'Sea–land oxygen isotopic relationships from planktonic foraminifera and speleothems in the Eastern Mediterranean region and their implication for paleorainfall during interglacial intervals', *Geochimica et Cosmochimica Acta* 67, 3,181–99 https://doi.org/10.1016/S0016-7037(02)01031-1
- Bonnier, A. and Finné, M. (2020) 'Climate variability and landscape dynamics in the Late Hellenistic and Roman north-eastern Peloponnese', *Antiquity* 94, 1,482–500 https://doi.org/10.15184/aqy.2020.34
- Bonnier, A. and Finné, M. (2021) 'Peloponnesian land use dynamics and climate variability in the first millennium BC', in P. Erdkamp, J.G. Manning and K. Verboven (eds), *Climate Change and Ancient Societies in Europe and the Near East*, (Cham) 277–99 https://doi.org/10.1007/978-3-030-81103-7\_9
- Bonnier, A., Finné, M. and Weiberg, E. (2019) 'Examining land-use through GIS-based kernel density estimation: a re-evaluation of legacy data from the Berbati-Limnes survey', *Journal of Field Archaeology* 44, 70–83 https://doi.org/10.1080/00934690.2019.1570481
- Boyd, M. (2015) Speleothems from Warm Climates: Holocene Records from the Caribbean and Mediterranean Regions (PhD thesis, Stockholm).
- Bresson, A. (2014) 'The ancient world: a climatic challenge', in F. de Callataÿ (ed.), *Quantifying the Greco-Roman Economy and Beyond, Pragmateiai* (Bari) 43–62

- Calò, C., Henne, P.D., Curry, B., Magny, M., Vescovi, E., La Mantia, T., Pasta, S., Vannière, B. and Tinner, W. (2012) 'Spatio-temporal patterns of Holocene environmental change in southern Sicily', *Palaeogeography, Palaeoclimatology, Palaeoecology* 323–25, 110–22 https://doi.org/10.1016/j. palaeo.2012.01.038
- Chen, L., Zonneveld, K.A.F. and Versteegh, G.J.M. (2011) 'Short term climate variability during "Roman Classical Period" in the eastern Mediterranean', *Quaternary Science Reviews* 30, 3,880–91 https://doi. org/10.1016/j.quascirev.2011.09.024
- Cheng, H., Sinha, A., Verheyden, S., Nader, F.H., Li, X.L., Zhang, P.Z., Yin, J.J., Yi, L., Peng, Y.B., Rao, Z.G., Ning, Y.F. and Edwards, R.L. (2015) 'The climate variability in northern Levant over the past 20,000 years', *Geophysical Research Letters* 42, 8,641–50 https://doi.org/10.1002/2015GL065397
  Climate F.H. (2014) 1177 PG, The Variability of Climate Content of Climate Climate
- Cline, E.H. (2014) 1177 BC: The Year Civilization Collapsed (Princeton)
- Cullen, H.M., deMenocal, P.B., Hemming, S., Hemming, G., Brown, F.H., Guilderson, T. and Sirocko, F. (2000) 'Climate change and the collapse of the Akkadian empire: evidence from the deep sea', *Geology* 28, 379–82 https://doi.org/10.1130/0091-7613(2000)28<379:CCATCO>2.0.CO;2
- Cvetkoska, A., Levkov, Z., Reed, J.M. and Wagner, B. (2014) 'Late Glacial to Holocene climate change and human impact in the Mediterranean: the last ca. 17ka diatom record of Lake Prespa (Macedonia/ Albania/Greece)', Palaeogeography, Palaeoclimatology, Palaeoecology 406, 22–32 https://doi.org/ 10.1016/j.palaeo.2014.04.010
- Dibble, F. and Finné, M. (2021) 'Socioenvironmental change as a process: changing foodways as adaptation to climate change in South Greece from the Late Bronze Age to the Early Iron Age', *Quaternary International* 597, 50–62 https://doi.org/10.1016/j.quaint.2021.04.024
- Drake, B.L. (2012) 'The influence of climatic change on the Late Bronze Age collapse and the Greek dark ages', *Journal of Archaeological Science* 39, 1,862–70 https://doi.org/10.1016/j.jas.2012.01.029
- Emmanouilidis, A., Katrantsiotis, C., Dotsika, E., Kokkalas, S., Unkel, I. and Avramidis, P. (2022a) 'Holocene paleoclimate variability in the eastern Mediterranean, inferred from the multi-proxy record of Lake Vouliagmeni, Greece', *Palaeogeography, Palaeoclimatology, Palaeoecology* 595, 110964 https://doi.org/10.1016/j.palaeo.2022.110964
- Emmanouilidis, A., Katrantsiotis, C., Norström, E., Risberg, J., Kylander, M., Sheik, T.A., Iliopoulos, G. and Avramidis, P. (2018) 'Middle to Late Holocene palaeoenvironmental study of Gialova Lagoon, SW Peloponnese, Greece', *Quaternary International* 476, 46–62 https://doi.org/10.1016/j.quaint.2018.03.005
- Emmanouilidis, A., Panagiotopoulos, K., Kouli, K. and Avramidis, P. (2022b) 'Late-Holocene paleoenvironmental and land-use changes in Western Greece based on a sediment record from Klisova lagoon', *The Holocene* 32, 485–500 https://doi.org/10.1177/09596836221080754
- Emmanouilidis, A., Unkel, I., Seguin, J., Keklikoglou, K., Gianni, E. and Avramidis, P. (2020a) 'Application of non-destructive techniques on a varve sediment record from Vouliagmeni Coastal Lake, eastern gulf of Corinth, Greece', *Applied Sciences* 10, 8273 https://doi.org/10.3390/app10228273
- Emmanouilidis, A., Unkel, I., Triantaphyllou, M. and Avramidis, P. (2020b) 'Late-Holocene coastal depositional environments and climate changes in the Gulf of Corinth, Greece', *The Holocene* 30, 77–89 https://doi.org/10.1177/0959683619875793
- Erdkamp, P. (2019) 'War, food, climate change, and the decline of the Roman Empire', *Journal of Late Antiquity* 12, 422–65 https://doi.org/10.1353/jla.2019.0021
- Erdkamp, P. (2021) 'A historian's introduction to paleoclimatology', in P. Erdkamp, J.G. Manning and K. Verboven (eds), *Climate Change and Ancient Societies in Europe and the Near East*, (Cham) 1–24 https://doi.org/10.1007/978-3-030-81103-7\_1
- Erdkamp, P., Manning, J.G. and Verboven, K. (eds) (2021) *Climate Change and Ancient Societies in Europe and the Near East* (Cham) https://doi.org/10.1007/978-3-030-81103-7
- Esper, J., Konter, O., Klippel, L., Krusic, P.J. and Büntgen, U. (2021) 'Pre-instrumental summer precipitation variability in northwestern Greece from a high-elevation *Pinus heldreichii* network', *International Journal of Climatology* 41, 2,828–39 https://doi.org/10.1002/joc.6992

- Finné, M. and Weiberg, E. (2018) 'Climate change and ancient societies: facing up to the challenge of chronological control', in A. Ekblom, C. Isendahl and K.-J. Lindholm (eds), *The Resilience of Heritage: Cultivating a Future of the Past. Essays in Honour of Professor Paul Sinclair* (Uppsala) 269–87
- Finné, M., Bar-Matthews, M., Holmgren, K., Sundqvist, H.S., Liakopoulos, I. and Zhang, Q. (2014) 'Speleothem evidence for late Holocene climate variability and floods in Southern Greece', *Quaternary Research* 81, 213–27 https://doi.org/10.1016/j.yqres.2013.12.009
- Finné, M., Holmgren, K., Shen, C.-C., Hu, H.-M., Boyd, M. and Stocker, S. (2017) 'Late Bronze Age climate change and the destruction of the Mycenaean Palace of Nestor at Pylos', *PLOS ONE* 12, e0189447 https://doi.org/10.1371/journal.pone.0189447
- Finné, M., Holmgren, K., Sundqvist, H.S., Weiberg, E. and Lindblom, M. (2011) 'Climate in the eastern Mediterranean, and adjacent regions, during the past 6000 years: a review', *Journal of Archaeological Science* 38, 3,153–73 https://doi.org/10.1016/j.jas.2011.05.007
- Finné, M., Woodbridge, J., Labuhn, I. and Roberts, C.N. (2019) 'Holocene hydro-climatic variability in the Mediterranean: a synthetic multi-proxy reconstruction', *The Holocene* 29, 847–63 https://doi.org/ 10.1177/0959683619826634
- Foxhall, L. (2007) Olive Cultivation in Ancient Greece: Seeking the Ancient Economy (Oxford and New York)
- Francke, A., Wagner, B., Leng, M.J. and Rethemeyer, J. (2013) 'A Late Glacial to Holocene record of environmental change from Lake Dojran (Macedonia, Greece)', *Climate of the Past* 9, 481–98 https:// doi.org/10.5194/cp-9-481-2013
- Geraga, M., Ioakim, C., Lykousis, V., Tsaila-Monopolis, S. and Mylona, G. (2010) 'The high-resolution palaeoclimatic and palaeoceanographic history of the last 24,000 years in the central Aegean Sea, Greece', *Palaeogeography, Palaeoclimatology, Palaeoecology* 287, 101–15 https://doi.org/10.1016/j. palaeo.2010.01.023
- Geraga, M., Tsaila-Monopolis, S., Ioakim, C., Papatheodorou, G. and Ferentinos, G. (2000) 'Evaluation of palaeoenvironmental changes during the last 18,000 years in the Myrtoon basin, SW Aegean Sea', *Palaeogeography, Palaeoclimatology, Palaeoecology* 156, 1–17 https://doi.org/10.1016/S0031-0182(99)00123-6
- Geraga, M., Tsaila-Monopolis, S., Ioakim, C., Papatheodorou, G. and Ferentinos, G. (2005) 'Short-term climate changes in the southern Aegean Sea over the last 48,000 years', *Palaeogeography, Palaeoclimatology, Palaeoecology* 220, 311–32 https://doi.org/10.1016/j.palaeo.2005.01.010
- Ghilardi, M., Psomiadis, D., Andrieu-Ponel, V., Colleu, M., Sotiropoulos, P., Longo, F., Rossi, A., Amato, V., Gasse, F., Sinibaldi, L., Renard, M., Bicket, A., Delanghe, D., Demory, F. and Fleury, J. (2018) 'First evidence of a lake at Ancient Phaistos (Messara Plain, South-Central Crete, Greece): reconstructing paleoenvironments and differentiating the roles of human land-use and paleoclimate from Minoan to Roman times', *The Holocene* 28, 1,225–44 https://doi.org/10.1177/0959683618771473
- Ghilardi, M., Revelles, J., Glais, A., Theodorakopoulou, K., Theodoropoulou, T., Lespez, L., Longo, F., Rossi, A., Bellier, O., Benedetti, L. and Fleury, J. (2019) 'Reconstructing human–environment interactions in the western Messara Plain (Phaistos, Crete, Greece) from the emergence of city states to Byzantine times', *Journal of Archaeological Science: Reports* 26, 101909 https://doi.org/10.1016/j.jasrep.2019.101909
- Gogou, A., Triantaphyllou, M., Xoplaki, E., Izdebski, A., Parinos, C., Dimiza, M., Bouloubassi, I., Luterbacher, J., Kouli, K. and Martrat, B. (2016) 'Climate variability and socio-environmental changes in the northern Aegean (NE Mediterranean) during the last 1500 years', *Quaternary Science Reviews* 136, 209–28
- Griggs, C., DeGaetano, A., Kuniholm, P. and Newton, M. (2007) 'A regional high-frequency reconstruction of May–June precipitation in the north Aegean from oak tree rings, AD 1089–1989', *International Journal of Climatology* 27, 1,075-89 https://doi.org/10.1002/joc.1459
- Haenssler, E., Nadeau, M.-J., Vött, A. and Unkel, I. (2013) 'Natural and human induced environmental changes preserved in a Holocene sediment sequence from the Etoliko Lagoon, Greece: new evidence from geochemical proxies', *Quaternary International* 308–09, 89–104 https://doi.org/10.1016/j. quaint.2012.06.031

- Haenssler, E., Unkel, I., Dörfler, W. and Nadeau, M.-J. (2014) 'Driving mechanisms of Holocene lagoon development and barrier accretion in Northern Elis, Peloponnese, inferred from the sedimentary record of the Kotychi Lagoon', E&G Quaternary Science Journal 63, 60–77 https://doi.org/10.3285/eg.63.1.04
- Haldon, J. and Rosen, A. (2018) 'Society and environment in the East Mediterranean ca 300–1800 CE. Problems of resilience, adaptation and transformation: introductory essay', *Human Ecology* 46, 275–90 https://doi.org/10.1007/s10745-018-9972-3
- Haldon, J., Elton, H., Huebner, S.R., Izdebski, A., Mordechai L. and Newfield, T.P. (2018a) 'Plagues, climate change, and the end of an empire: a response to Kyle Harper's *The Fate of Rome* (1): climate', *History Compass* 16, e12508 https://doi.org/10.1111/hic3.12508
- Haldon, J., Elton, H., Huebner, S.R., Izdebski, A., Mordechai, L. and Newfield, T.P. (2018b) 'Plagues, climate change, and the end of an empire: a response to Kyle Harper's *The Fate of Rome* (3): disease, agency, and collapse', *History Compass* 16, e12507 https://doi.org/10.1111/hic3.12507
- Haldon, J., Mordechai, L., Newfield, T.P., Chase, A.F., Izdebski, A., Guzowski, P., Labuhn, I. and Roberts, N. (2018c) 'History meets palaeoscience: consilience and collaboration in studying past societal responses to environmental change', *Proceedings of the National Academy of Sciences* 115 (13), 3,210–18
- Haldon, J., Roberts, N., Izdebski, A., Fleitmann, D., McCormick, M., Cassis, M., Doonan, O., Eastwood,
  W., Elton, H. and Ladstätter, S. (2014) 'The climate and environment of byzantine Anatolia: integrating science, history, and archaeology', *Journal of Interdisciplinary History* 45, 113–61
- Harper, K. (2017) The Fate of Rome: Climate, Disease, and the End of an Empire, The Princeton History of the Ancient World (Princeton)
- Heymann, C., Nelle, O., Dörfler, W., Zagana, H., Nowaczyk, N., Xue, J. and Unkel, I. (2013) 'Late Glacial to mid-Holocene palaeoclimate development of Southern Greece inferred from the sediment sequence of Lake Stymphalia (NE-Peloponnese)', *Quaternary International* 302, 42–60 https://doi. org/10.1016/j.quaint.2013.02.014
- Izdebski, A. and Mulryan, M. (eds) (2019) *Environment and Society in the Long Late Antiquity: Late Antique Archaeology* (Leiden and Boston)
- Izdebski, A., Holmgren, K., Weiberg, E., Stocker, S.R., Büntgen, U., Florenzano, A., Gogou, A., Leroy, S.A.G., Luterbacher, J., Martrat, B., Masi, A., Mercuri, A.M., Montagna, P., Sadori, L., Schneider, A., Sicre, M.-A., Triantaphyllou, M. and Xoplaki, E. (2016) 'Realising consilience: how better communication between archaeologists, historians and natural scientists can transform the study of past climate change in the Mediterranean', *Quaternary Science Reviews* 136, 5–22 https://doi.org/10.1016/ j.quascirev.2015.10.038
- Izdebski, A., Słoczyński, T., Bonnier, A., Koloch, G. and Kouli, K. (2020) 'Landscape change and trade in ancient Greece: evidence from pollen data', *The Economic Journal* 130, 2,596–618 https://doi.org/10. 1093/ej/ueaa026
- Jacobson, M.J., Flohr, P., Gascoigne, A., Leng, M.J., Sadekov, A., Cheng, H., Edwards, R.L., Tüysüz, O. and Fleitmann, D. (2021) 'Heterogenous Late Holocene climate in the eastern Mediterranean: the Kocain cave record from SW Turkey', *Geophysical Research Letters* 48, e2021GL094733 https://doi. org/10.1029/2021GL094733
- Jouffroy-Bapicot, I., Pedrotta, T., Debret, M., Field, S., Sulpizio, R., Zanchetta, G., Sabatier, P., Roberts, N., Tinner, W., Walsh, K. and Vannière, B. (2021) 'Olive groves around the lake: a ten-thousand-year history of a Cretan landscape (Greece) reveals the dominant role of humans in making this Mediterranean ecosystem', *Quaternary Science Reviews* 267, 107072 https://doi.org/10.1016/j. quascirev.2021.107072
- Kaniewski, D. and Van Campo, E. (2017) '3.2 ka BP megadrought and the Late Bronze Age collapse', in H. Weiss (ed.), *Megadrought and Collapse: From Early Agriculture to Angkor* (Oxford and New York), 161–82
- Kaniewski, D., Guiot, J. and Van Campo, E. (2015) 'Drought and societal collapse 3200 years ago in the Eastern Mediterranean: a review', *WIREs Climate Change* 6, 369–82 https://doi.org/10.1002/wcc.345

- Katrantsiotis, C., Kylander, M.E., Smittenberg, R., Yamoah, K.K.A., Hättestrand, M., Avramidis, P., Strandberg, N.A. and Norström, E. (2018) 'Eastern Mediterranean hydroclimate reconstruction over the last 3600 years based on sedimentary n-alkanes, their carbon and hydrogen isotope composition and XRF data from the Gialova Lagoon, SW Greece', *Quaternary Science Reviews* 194, 77–93 https:// doi.org/10.1016/j.quascirev.2018.07.008
- Katrantsiotis, C., Norström, E., Holmgren, K., Risberg, J. and Skelton, A. (2016) 'High-resolution environmental reconstruction in SW Peloponnese, Greece, covering the last c. 6000 years: evidence from Agios Floros fen, Messenian plain', *The Holocene* 26, 188–204 https://doi.org/10.1177/ 0959683615596838
- Katrantsiotis, C., Norström, E., Smittenberg, R.H., Finné, M., Weiberg, E., Hättestrand, M., Avramidis, P. and Wastegård, S. (2019) 'Climate changes in the Eastern Mediterranean over the last 5000 years and their links to the high-latitude atmospheric patterns and Asian monsoons' *Global and Planetary Change* 175, 36–51 https://doi.org/10.1016/j.gloplacha.2019.02.001
- Klippel, L., Krusic, P.J., Brandes, R., Hartl, C., Belmecheri, S., Dienst, M. and Esper, J. (2018) 'A 1286year hydro-climate reconstruction for the Balkan Peninsula', *Boreas* 47, 1,218–29 https://doi.org/10. 1111/bor.12320
- Knapp, A.B. and Manning, S.W. (2016) 'Crisis in context: the end of the Late Bronze Age in the Eastern Mediterranean', *AJA* 120, 99–149 https://doi.org/10.3764/aja.120.1.0099
- Kouli, K. (2012) 'Vegetation development and human activities in Attiki (SE Greece) during the last 5,000 years', Vegetation History and Archaeobotany 21, 267–78 https://doi.org/10.1007/s00334-011-0336-9
- Kuhnt, T., Schmiedl, G., Ehrmann, W., Hamann, Y. and Hemleben, C. (2007) 'Deep-sea ecosystem variability of the Aegean Sea during the past 22 kyr as revealed by Benthic Foraminifera', *Marine Micropaleontology* 64, 141–62 https://doi.org/10.1016/j.marmicro.2007.04.003
- Kyrikou, S., Kouli, K., Triantaphyllou, M.V., Dimiza, M.D., Gogou, A., Panagiotopoulos, I.P., Anagnostou, C. and Karageorgis, A.P. (2020) 'Late Glacial and Holocene vegetation patterns of Attica: a high-resolution record from Elefsis Bay, southern Greece', *Quaternary International* 545, 28–37 https://doi.org/10.1016/j.quaint.2019.05.020
- Ludlow, F. and Manning, J.G. (2021) 'Volcanic eruptions, veiled suns, and Nile failure in Egyptian History: integrating hydroclimate into understandings of historical change', in P. Erdkamp, J.G. Manning and K. Verboven (eds), *Climate Change and Ancient Societies in Europe and the Near East*, (Cham) 301–20 https://doi.org/10.1007/978-3-030-81103-710
- Manning, J.G., Ludlow, F., Stine, A.R., Boos, W.R., Sigl, M. and Marlon, J.R. (2017) 'Volcanic suppression of Nile summer flooding triggers revolt and constrains interstate conflict in ancient Egypt', *Nature Communications* 8, 900 https://doi.org/10.1038/s41467-017-00957-y
- Middleton, G.D. (2010) The Collapse of Palatial Society in LBA Greece and the Postpalatial Period (Oxford)
- Norström, E., Katrantsiotis, C., Finné, M., Risberg, J., Smittenberg, R.H. and Bjursäter, S. (2018) 'Biomarker hydrogen isotope composition (δD) as proxy for Holocene hydroclimatic change and seismic activity in SW Peloponnese, Greece', *Journal of Quaternary Sciences* 33, 563–74 https://doi. org/10.1002/jqs.3036
- Norström, E., Katrantsiotis, C., Smittenberg, R.H. and Kouli, K. (2017) 'Chemotaxonomy in some Mediterranean plants and implications for fossil biomarker records', *Geochimica et Cosmochimica Acta* 219, 96–110 https://doi.org/10.1016/j.gca.2017.09.029
- Panagiotopoulos, K., Aufgebauer, A., Schäbitz, F. and Wagner, B. (2013) 'Vegetation and climate history of the Lake Prespa region since the Lateglacial', *Quaternary International* 293, 157–69 https://doi.org/ 10.1016/j.quaint.2012.05.048
- Post, R. (2022a) 'Environment, sustainability, and Hellenic studies', *Journal of Hellenic Studies* 142, 317–33 https://doi.org/10.1017/S0075426922000143
- Post, R. (2022b) 'Warfare, weather, and the politics of grain shortage in the Early 2nd c. BC Achaian League', *Historia* 71, 188–224 https://doi.org/10.25162/historia-2022-0007

- Pross, J., Koutsodendris, A., Christanis, K., Fischer, T., Fletcher, W.J., Hardiman, M., Kalaitzidis, S., Knipping, M., Kotthoff, U., Milner, A.M., Müller, U.C., Schmiedl, G., Siavalas, G., Tzedakis, P.C. and Wulf, S. (2015) 'The 1.35-Ma-long terrestrial climate archive of Tenaghi Philippon, northeastern Greece: evolution, exploration, and perspectives for future research', *Newsletters on Stratigraphy* 48 (3), 253–76 https://doi.org/10.1127/nos/2015/0063
- Psomiadis, D., Dotsika, E., Albanakis, K., Ghaleb, B. and Hillaire-Marcel, C. (2018) 'Speleothem record of climatic changes in the northern Aegean region (Greece) from the Bronze Age to the collapse of the Roman Empire', *Palaeogeography, Palaeoclimatology, Palaeoecology* 489, 272–83 https://doi.org/ 10.1016/j.palaeo.2017.10.021
- Richards, D.A. and Dorale, J.A. (2003) 'Uranium-series chronology and environmental applications of speleothems', *Reviews in Mineralogy and Geochemistry* 52, 407–60 https://doi.org/10.2113/0520407
- Roberts, N., Jones, M.D., Benkaddour, A., Eastwood, W.J., Filippi, M.L., Frogley, M.R., Lamb, H.F., Leng, M.J., Reed, J.M., Stein, M., Stevens, L., Valero-Garcés, B. and Zanchetta, G. (2008) 'Stable isotope records of Late Quaternary climate and hydrology from Mediterranean lakes: the ISOMED synthesis', *Quaternary Science Reviews* 27, 2,426–41 https://doi.org/10.1016/j.quascirev.2008.09.005
- Rohling, E., Mayewski, P., Abu-Zied, R., Casford, J. and Hayes, A. (2002) 'Holocene atmosphere–ocean interactions: records from Greenland and the Aegean Sea', *Climate Dynamics* 18, 587–93 https://doi. org/10.1007/s00382-001-0194-8
- Seguin, J., Avramidis, P., Dörfler, W., Emmanouilidis, A. and Unkel, I. (2020a) 'A 2600-year highresolution climate record from Lake Trichonida (SW Greece)', *E&G Quaternary Science Journal* 69, 139–60 https://doi.org/10.5194/egqsj-69-139-2020
- Seguin, J., Avramidis, P., Haug, A., Kessler, T., Schimmelmann, A. and Unkel, I. (2020b) 'Reconstruction of palaeoenvironmental variability based on an inter-comparison of four lacustrine archives on the Peloponnese (Greece) for the last 5000 years', *E&G Quaternary Science Journal* 69, 165–86 https:// doi.org/10.5194/egqsj-69-165-2020
- Seguin, J., Bintliff, J.L., Grootes, P.M., Bauersachs, T., Dörfler, W., Heymann, C., Manning, S.W., Müller, S., Nadeau, M.-J., Nelle, O., Steier, P., Weber, J., Wild, E.-M., Zagana, E. and Unkel, I. (2019) '2500 years of anthropogenic and climatic landscape transformation in the Stymphalia polje, Greece', *Quaternary Science Reviews* 213, 133–54 https://doi.org/10.1016/j.quascirev.2019.04.028
- Schemmel, F., Niedermeyer, E.M., Koutsodendris, A., Pross, J., Fiebig, J. and Mulch, A. (2017) 'Paleohydrological changes in the Eastern Mediterranean region during the early to mid-Holocene recorded in plant wax n-alkane distributions and δ<sup>13</sup>CTOC: new data from Tenaghi Philippon, NE Greece', Organic Geochemistry 110, 100–09 https://doi.org/10.1016/j.orggeochem.2017.04.006
- Thienemann, M., Masi, A., Kusch, S., Sadori, L., John, S., Francke, A., Wagner, B. and Rethemeyer, J. (2017) 'Organic geochemical and palynological evidence for Holocene natural and anthropogenic environmental change at Lake Dojran (Macedonia/Greece)', *The Holocene* 27, 1,103–14 https://doi. org/10.1177/0959683616683261
- Timonen, R. and Brysbaert, A. (2021) 'Saving up for a rainy day? Climate events, human-induced processes and their potential effects on people's coping strategies in the Mycenaean Argive Plain, Greece', in P. Erdkamp, J.G. Manning and K. Verboven (eds), *Climate Change and Ancient Societies in Europe and the Near East* (Cham) 43–276 https://doi.org/10.1007/978-3-030-81103-7\_8
- Unkel, I., Schimmelmann, A., Shriner, C., Forsén, J., Heymann, C. and Brückner, H. (2014) 'The environmental history of the last 6500 years in the Asea Valley (Peloponnese, Greece) and its linkage to the local archaeological record', *Zeitschrift für Geomorphologie*, *Supplementary Issues* 58, 89–107 https://doi.org/10.1127/0372-8854/2014/S-00160
- Vidal-Cordasco, M. and Nuevo-López, A. (2021) 'Resilience and vulnerability to climate change in the Greek Dark Ages', *Journal of Anthropological Archaeology* 61, 101239 https://doi.org/10.1016/j.jaa. 2020.101239
- Vignola, C., Hättestrand, M., Bonnier, A., Finné, M., Izdebski, A., Katrantsiotis, C., Kouli, K., Liakopoulos, G.C., Norström, E., Papadaki, M., Strandberg, N.A., Weiberg, E. and Masi, A. (2022)

'Mid–Late Holocene vegetation history of the Argive Plain (Peloponnese, Greece) as inferred from a pollen record from ancient Lake Lerna', *PLOS ONE* 17, e0271548 https://doi.org/10.1371/journal.pone.0271548

- Weiberg, E. and Finné, M. (2018) 'Resilience and persistence of ancient societies in the face of climate change: a case study from Late Bronze Age Peloponnese', *World Archaeology* 50, 584–602 https://doi. org/10.1080/00438243.2018.1515035
- Weiberg, E. and Finné, M. (2021) 'Vulnerability to climate change in Late Bronze Age Peloponnese (Greece)', in P. Erdkamp, J.G. Manning and K. Verboven (eds), *Climate Change and Ancient Societies in Europe and the Near East* (Palgrave Studies in Ancient Economies) (Cham) 215–42 https://doi.org/ 10.1007/978-3-030-81103-7\_7
- Weiberg, E. and Finné, M. (2022) 'Human–environment dynamics in the ancient Mediterranean: keywords of a research field', *Opuscula. Annual of the Swedish institutes at Athens and Rome* 15, 221– 52 https://doi.org/10.30549/opathrom-15-07
- Weiberg, E., Bevan, A., Kouli, K., Katsianis, M., Woodbridge, J., Bonnier, A., Engel, M., Finné, M., Fyfe, R., Maniatis, Y., Palmisano, A., Panajiotidis, S., Roberts, C.N. and Shennan, S. (2019) 'Long-term trends of land use and demography in Greece: a comparative study', *The Holocene* 29, 742–60 https:// doi.org/10.1177/0959683619826641
- Weiberg, E., Bonnier, A. and Finné, M. (2021) 'Land use, climate change and "boom-bust" sequences in agricultural landscapes: interdisciplinary perspectives from the Peloponnese (Greece)', *Journal of Anthropological Archaeology* 63, 101319 https://doi.org/10.1016/j.jaa.2021.101319
- Weiberg, E., Unkel, I., Kouli, K., Holmgren, K., Avramidis, P., Bonnier, A., Dibble, F., Finné, M., Izdebski, A., Katrantsiotis, C., Stocker, S.R., Andwinge, M., Baika, K., Boyd, M. and Heymann, C. (2016) 'The socio-environmental history of the Peloponnese during the Holocene: towards an integrated understanding of the past', *Quaternary Science Reviews* 136, 40–65 https://doi.org/10.1016/ j.quascirev.2015.10.042
- Weiss, H. (2017) 'Megadrought, collapse, and causality', in H. Weiss (ed.), *Megadrought and Collapse from Early Agriculture to Angkor* (New York) 1–31
- Woodbridge, J., Roberts, N. and Fyfe, R. (2018) 'Pan-Mediterranean Holocene vegetation and land-cover dynamics from synthesized pollen data', *Journal of Biogeography* 45, 2,159–74 https://doi.org/10. 1111/jbi.13379