Environmental Conservation



cambridge.org/enc

Research Paper

Cite this article: Silva MP et al. (2023) Jaguars and wild pigs indicate protected area connectivity in the south-east Atlantic Forest (Brazil). *Environmental Conservation* **50**: 22–30. doi: 10.1017/S0376892922000479

Received: 24 February 2022 Revised: 28 November 2022 Accepted: 29 November 2022

Keywords:

Circuitscape; invasive species; isolation; landscape; Paraíba do Sul River Valley

Author for correspondence: Maitê Packer Silva, Email: maitepacker@gmail.com

© The Author(s), 2023. Published by Cambridge University Press on behalf of Foundation for Environmental Conservation.



Jaguars and wild pigs indicate protected area connectivity in the south-east Atlantic Forest (Brazil)

Maitê Packer Silva¹[®], Klécia Gili Massi¹, Rogério Galante Negri¹ and Felipe Pedrosa²

¹Institute of Science and Technology, Sao Paulo State University – Unesp, São José dos Campos, 12247-004, São Paulo, Brazil and ²Mão na Mata – Manejo e Soluções Ambientais, São Paulo, 05350-000, Brazil

Summary

The Atlantic Forest of South America has undergone major changes due to urban and agriculture/pasture extension, resulting in a highly fragmented biome. Protected areas, created to ensure the biodiversity conservation of this biome, need to be connected for long-term landscape integrity. We aimed to quantify connectivity among protected areas in the south-east Atlantic Forest using two species with different environmental requirements: a threatened species with high requirements, the jaguar Panthera onca; and an exotic species with low requirements, the wild pig Sus scrofa. Our methods included expert opinion, and Circuitscape and least-cost-path analyses. We hypothesized that the patchy and altered landscape would not support the connectivity of jaguars but would allow wild pigs to transit. In fact, we found connectivity for both species, but there were more connectivity opportunities for wild pigs. The connection between Serra do Mar (and Serra do Mar state park) and Serra da Mantiqueira (Mantiqueira Mosaic) is narrow but possible to traverse through some protected areas of sustainable use and private reserves, highlighting the importance of these to structural landscape connectivity for the studied species in this region. The same connectivity that allows the transit of the native jaguar with high environmental requirements also allows the invasive wild pig to move through the landscape, which is worrisome.

Introduction

Land-use planning involves the allocation of land to different uses across a landscape in a way that balances values, identifying a good combination of land uses that is best able to meet the needs of stakeholders (FAO 2021). Habitat quality and ecological processes are influenced by landscape configuration, the distribution, size and abundance of forest patches (related to habitat fragmentation) and the isolation and distancing of native vegetation (Jordano et al. 2006).

Regarding landscape conservation, resources are limited (Di Minin et al. 2013), and protection targets (i.e., sites to be restored or protected) need to be carefully selected (Fonseca & Venticinque 2018). In this context, the planning process to fill conservation gaps needs to take into consideration threatened and endemic species, ecosystem services and landscape features (Margules & Pressey 2000). This systematic conservation planning can be designed to determine priority areas for conservation purposes and protected areas.

Protected areas play an important role in biodiversity conservation, integrating elements of the landscape and allowing sustainable use of natural resources, ecosystem restoration and the provision of important ecosystem services (Silva & Prates 2020). They are responsible for safe-guarding species with high environmental requirements across a diversity of ecosystems, but alone they cannot guarantee species persistence in the long term (Sollmann et al. 2008). Therefore, improving connectivity among protected and unprotected areas is paramount for conservation (Castilho et al. 2015).

Connectivity – the degree to which a landscape allows or limits species flow between vegetation fragments – can be structural, based on the number of habitat patches and their spatial configuration in a landscape (Baudry & Merriam 1988), or functional, which refers to the behavioural response of organisms to landscape structures (Crooks & Sanjayan 2006). In both cases, the existence of an organism's habitat outside protected areas increases conservation values because larger populations have less extinction risk (Pimm et al. 1988), species could access other habitats (Hansen & Rotella 2002) and edge effects are reduced (Woodroffe & Ginsberg 1998, Brashares et al. 2001, Brooks et al. 2002, Laurance 2009).

The Atlantic Forest biome is a globally important biodiversity hotspot (Myers et al. 2000), originally located in 17 Brazilian states, from Rio Grande do Sul to Rio Grande do Norte, and also in Argentina and Paraguay (de la Sancha et al. 2021), but today supporting *c*. 72% of Brazilians and generating 70% of the national gross domestic product (MMA 2022).



Currently, only 12.4% of the original Brazilian Atlantic Forest habitat remains (Fundação SOS Mata Atlântica & INPE 2021). This biome was the first in Brazilian history to be degraded and deforested (due to its coastal location) and the first to have a protected area and specific legislation under Brazilian Federal Law n° 11.428/ 2006 (Brasil 2006). Habitat loss and degradation in this biome, resulting from intense fragmentation (Ribeiro et al. 2009, 2011), are related to anthropogenic activity (Dean 1996); vegetation remnants are surrounded by agricultural areas (MapBiomas 2021). One strategy to minimize human pressures on the Atlantic Forest is the creation of protected areas. However, in a future of urban expansion and increasing human requirements for natural resources (Starzynski et al. 2018), forest conservation inside protected areas is not guaranteed.

To maintain conservation values, connectivity corridors among protected and unprotected areas are of the utmost importance, and identifying habitat gaps is also necessary (Sanderson et al. 2002). Structurally connected landscapes ensure ecosystem functions and resilience (Saunders et al. 1991, Lundberg & Moberg 2003, Haddad et al. 2015). Deforestation and the conversion of natural ecosystems to agricultural land and urban areas threaten protected areas, natural ecosystems and biodiversity conservation (Moraes et al. 2017). Some organisms, such as large carnivores, need higher-quality environments, and protecting these species is thought to help protect other populations with less specific needs (so-called umbrella species; Begon et al. 2006). On the other hand, invasive species tend not to have competitors or predators in their new environments, and they usually have fewer environmental needs (Chantrey et al. 2014), which helps them occupy disturbed and degraded sites.

We used data on land use and land cover combined with experts' opinions about species permeability and circuit theory to identify the connectivity opportunities in the Atlantic Forest. The study area comprised a portion of the south-east Atlantic Forest biome and two species with different environmental requirements, namely the jaguar Panthera onca, a vulnerable species with high requirements (Brasil 2022), and the wild pig Sus scrofa, an invasive species with low requirements. In a study of two Felidae species in fully protected areas in this region, Castilho et al. (2015) found a narrow band of landscape that was permeable to both species. We extended that analysis to all protected areas, including private protected areas and those of sustainable use, and we included an invasive species in this analysis. We hypothesized that the patchy and altered landscape of the south-east Atlantic Forest would not support the connectivity of jaguars but would facilitate that of wild pigs. We expect our data to inform landscape management strategies in the extremely fragmented Atlantic Forest.

Methods

Study site

The study was located in the Paraíba do Sul River Valley (142.34 km²; Fig. 1), which contains 36 municipalities. The region is located between São Paulo and Rio de Janeiro, Brazil's biggest cities, with there being a current population of c. 2 million in the Paraíba do Sul River Basin (IBGE 2017). The basin region is hilly (20–45% sloped; Embrapa 1979), and it is located between two mountain ranges: the Serra da Mantiqueira and the Serra do Mar. The soil is red-yellow latosol (Lemos et al. 1960), and the vegetation is Atlantic Forest (transition between evergreen

and semi-deciduous forest) and savanna (Governo do Estado de São Paulo 2020). The climate is dry-winter subtropical (Alvares 2013), with an average annual temperature of 21°C and a relative humidity of *c*. 70% (www.cptec.inpe.br).

The landscape in the Paraíba do Sul River Valley in São Paulo State is dominated by pasture, small fragments of secondary forest and silviculture (Eucalyptus species; Sapucci et al. 2021). Sugar cane was extensively cultivated in the 17th century and coffee in the 19th century, and urban-industrial expansion along the road-railway axis (especially around Dutra highway) gave rise to an anthropogenic landscape (Dean 1996). Industry, especially that linked to pulp and paper production, and low-intensity pasture later took over the region, which has since become a focus of natural regeneration of the Atlantic Forest, the vegetation cover having increased by 2015 to more than 35% of the area (Numata et al. 2017, Silva et al. 2017, Sapucci et al. 2021). Three different land-use and land-cover (LULC) forms can be identified (Fig. 1): Forest Formation, Anthropically Modified (forest plantation, pasture and agriculture/pasture, urban infrastructure and crops) and Others (rocky outcrop, river and lake).

In Brazil, protected areas are classified as either strictly protected, aiming to preserve nature with only indirect use of natural resources, or sustainable use, where nature conservation is compatible with sustainable use of a portion of the natural resources (Brasil 2000). The data on protected areas came from the Fundação Florestal (https://www.infraestruturameioambiente.sp. gov.br/fundacaoflorestal/), which is responsible for the management of São Paulo State protected areas, the Instituto Chico Mendes de Biodiversidade (ICMBio; https://www.gov.br/icmbio/ pt-br), which is responsible for the management of national protected areas, and DataGeo (http://datageo.ambiente.sp.gov.br). The Secretaries of Environment of the municipalities of Paraíba do Sul River Valley were also contacted to identify municipal protected areas.

Our search found 50 protected areas in the Paraíba do Sul River Valley study region (Table 1). Protected areas that overlapped and were bordering others comprised a single focal node, represented by indexes (Table 1).

Study species

We focused on the native and threatened jaguar (*P. onca*: Felidae) and the invasive wild pig (S. scrofa: Suidae). The jaguar is the largest feline in the Americas (Morrison et al. 2007) and is very sensitive to habitat loss and fragmentation (Wilson & Reeder 2005, Paula et al. 2015) because it needs large areas for survival and well-conserved forests (Borrajo et al. 2017, Diniz et al. 2022). The species is considered Vulnerable (Ministério do Meio Ambiente 2022, Brasil 2022; albeit only Near Threatened by IUCN 2017) to the fragmentation of natural habitats, its numbers having declined in the Atlantic Forest of southern Brazil (De Angelo et al. 2013) and Paraguay (Diniz et al. 2022), justifying its use as an umbrella species (Zanin & Machado 2014). The wild pig, a native of Eurasia, was introduced into Brazil for commercial purposes during the 1990s and quickly became invasive (Deberdt & Scherer 2007). It is currently widespread in forested habitats and in open and cultivated areas of south, central and south-east Brazil (Pedrosa et al. 2015).

Mapping

We initially employed a 30m spatial resolution map provided by the MapBiomas Project (Souza et al. 2020; from Annual Series

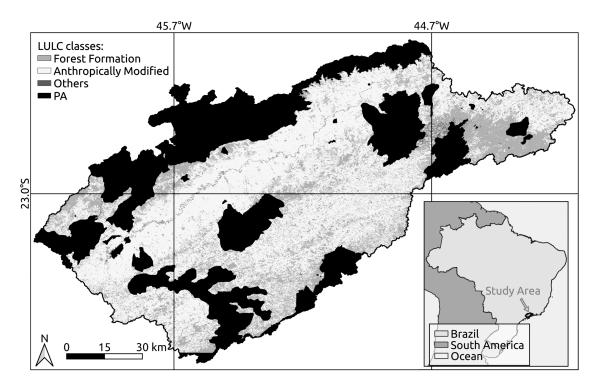


Fig. 1. Land-use and land-cover (LULC) classes of the Paraíba do Sul River Valley, São Paulo State, Brazil. Anthropogenic cover includes pasture, agriculture and urban infrastructure. PA = protected area.

of Land Use and Land Cover of Brazil – Collection 6, accessed on 17 November 2020 through www.mapbiomas.org) of the LULC classes in the study area in 2019 (Fig. 2). The 15 LULC classes in the study area were grouped into eight uses by relative importance within the study region. In addition, agriculture and pasture uses were grouped due to the similar permeability of these land covers to animals.

The permeability values relative to each LULC class were derived from the knowledge of three experts (McRae 2006) with known experience in the field of the habitat needs and landscape configurations of both wild pig and jaguar species in the Atlantic Forest and in Paraíba do Sul River Valley. These experts were a zoologist and conservation biology professor at a local university, a researcher and non-governmental organization technician working on fauna management in the region and a specialist in the region's fauna. They weighted the LULC classes' permeability for the two species with values between 0 and 100, where 100 implied the least permeability (higher resistance to animal movement) and 0 the most permeability (lower resistance to animal movement). From the suggested permeabilities of each species and LULC type, we computed the average and variation values (Fig. 3). In general, resistance to wild pigs was lower than that to jaguars, but forest formations were permeable to both species (Fig. 3), as in other studies (Pedrosa et al. 2015, Borrajo et al. 2017, Diniz et al. 2022). Pasture and agriculture had higher permeability for wild pigs (Pedrosa et al. 2015), but jaguars could also use these land covers to search for prey and move between forest patches (Paula et al. 2013).

We used isolation-by-resistance and least-cost-corridor analyses to determine the level of connectivity of the protected areas for the two focal species. The isolation-by-resistance analysis was performed using the software *Circuitscape* 4.0 (McRae et al. 2008), where the LULC maps and resistance values were the inputs to generate current maps of the potential paths for jaguars and wild pigs. Due to the dimensions of the study area, in order to alleviate the computational cost, the LULC input map was subsampled to 60 m, and four-neighbour spatial interaction was employed to compute the resistance maps. The performed subsampling and spatial interaction type do not affect the results of analyses of large areas (McRae et al. 2008).

The Circuitscape methodology uses points of analysis, not regions. All of the area inside focal nodes was defined as 0 resistance, and it was thus possible to calculate each focal node as an area. We chose the one-to-all mode (McRae et al. 2008), where the connectivity was calculated between all focal regions. In each interaction, one focal region was connected to a source, which in this study represented all other focal regions, while other places were considered inactive. This analysis showed the relative value of each grid cell for providing connectivity among protected areas and identified the routes facilitating or inhibiting species movement among the focal areas (McRae et al. 2008). Resistance isolation used circuit theory to predict connectivity in heterogeneous landscapes. This theory includes a random basis for assessing multiple dispersion contributions (Castilho et al. 2015). In each interaction, a protected area was connected to a source, while the other places were considered inactive.

The least-cost-path (LCP) corridor analysis performed with the algorithm proposed by Shirabe (2015) available for *QGIS* showed the relative value of each raster cell in relation to connectivity between focal areas, indicating what will facilitate or inhibit the movement between protected areas. The cost raster layer used was the one generated from *Circuitscape*. Origins and destinies were created for each focal area to generate the paths by the LCP approach. All corridors were clumped to underline the connections that are used more than once, identifying regions where the loss of a small area could harm landscape connectivity.



Table 1. Protected areas in the south-east Atlantic Forest, Paraíba do Sul River Valley and its municipalities, their size, management, conservation category and creation decrees, São Paulo State, Brazil. Numbers indicate focal nodes.

Indexes	Protected areas	Municipality	Area (km²)	Management	Conservation strategy	Decrees
1, 2, 3, 5, 6, 8, 9, 13 and 18	APA Bacia do Paraíba do Sul	Contains several cities	2925.97	Federal	Sustainable use	Decree n° 87561/1982
1	APA Campos do Jordão	Campos do Jordão	269.00	State	Sustainable use	Law n° 4.105/84, Decree n° 20.956/83 and Decree n° 43.285/98
11, 12 and 20	APA do Banhado	São José dos Campos	9.10	State	Sustainable use	State Law n° 11.262/02
1	APA Fernão Dias	Monteiro Lobato, São José dos Campos and São Bento do Sapucaí	1803.73	State	Sustainable use	Decree n° 38.925/997
13	APA Piracicaba Juqueris- Mirim Área II	Igaratá and São José dos Campos	2800.00	State	Sustainable use	Decree n° 26.882/87 and State Law n° 7438/91
1	APA São Francisco Xavier	São José dos Campos	115.59	State	Sustainable use	State Law n° 11.262/02
1	APA Sapucaí-Mirim	Santo Antônio do Pinhal and São Bento do Sapucaí	398.00	State	Sustainable use	Decree n° 43.285/98
1	APA Serra da Mantiqueira	Contains several cities	4375.25	Federal	Sustainable	Decree n° 91.304/85 and Law
2	APA Silveiras	Silveiras	427.00	State	use Sustainable	n° 9.097/1995 Decree n° 20.957/83 and Law
13	APA Sistema Cantareira	Igaratá and São José dos	2492.00	State	use Sustainable	n° 4.100/84 Law° 10.111/98
16	ARIE Pedra Branca	Campos Tremembé	6.35	State	use Sustainable	Decree n° 26.720/1987
7	Estação Ecológica do	Bananal	8.84	State	use Full	Decree n° 26.890/87
17	Bananal Floresta Nacional Lorena	Lorena	2.49	Federal	protection Sustainable	Ordinance n° 246/2001
1	Monumento Natural Estadual da Pedra do Baú	Queluz	31.54	State	use Full protection	Decree n° 56.613/2010
1	Monumento Natural Mantiqueira Paulista	Cruzeiro and Piquete	103.63	State	Full protection	Decree n° 65.457
1	Manuquena Paulista Monumento Natural Municipal do Pico do Itaguaré	Cruzeiro	33.38	Municipal	Full protection	Decree n° 356/2012
28	Parque Ecológico do Taboão	Lorena	2.45	Municipal	Sustainable use	Decree n° 7125/2017
1	Parque Estadual Campos do Jordão	Campos do Jordão	83.86	State	Full protection	Decree-Law n° 11.908/1941
8	Parque Estadual da Serra do Mar	Contains several cities	3153.91	State	Full	Decree n° 10.251/1977
13	Parque Estadual de Itaberaba	Igaratá	151.13	State	Full protection	Decree n° 55.662/2010
1	Parque Estadual dos Mananciais de Campos do Jordão	Campos do Jordão	5.03	State	Full protection	Decree n° 37.539/1993
4	Parque Nacional da Serra da Bocaina	Cunha and São José do Barreiro and Areias	1000.00	Federal	Full protection	Decree n° 68.172/1971
14	Parque Natural do	Pindamonhangaba	6.04	Municipal	Full	Law n° 4.900/2009
1	Trabiju Parque Natural Municipal Augusta Buschi	São José dos Campos	2.43	Municipal	protection Full	Law n° 8.195/2010
11	Augusto Ruschi Parque Natural Municipal do Banhado	São José dos Campos	1.52	Municipal	protection Full	Law n° 8.756/12
23	do Banhado Parque Natural Municipal do Volo do Itaim	Taubaté	1.25	Municipal	protection Full	Decree n° 53.227
22	do Vale do Itaim RPPN Águas Claras	São Luís de Paraitinga	0.14	Federal	protection Sustainable	ICMBio's Ordinance 22/2013
1	RPPN Alto do Deco	São José dos Campos	0.67	State	use Sustainable	SMA's Resolution n° 89/2016
29	RPPN Caburé	São José do Barreiro	1.14	Federal	use Sustainable	Ordinance n° 23/2016
1	RPPN Cachoeira Serra	Queluz	0.06	State	use Sustainable	SMA's Resolution n° 12/2013
1	Azul RPPN Céu Estrelado	Pindamonhangaba	1.16	State	use Sustainable use	SIMA's Resolution n° 004/ 2019
					430	2010

Table 1. (Continued)

Indexes	Protected areas	Municipality	Area (km²)	Management	Conservation strategy	Decrees
27	RPPN Chácara Santa Inez	Bananal	0.06	State	Sustainable use	SMA's Resolution n° 33/2015
30	RPPN Fazenda Bela Aurora	Cruzeiro	0.86	Federal	Sustainable use	IBAMA's Ordinance n° 62/ 1999
31	RPPN Fazenda Catadupa	São José do Barreiro	0.38	Federal	Sustainable use	Ordinance n° 52/2015
1	RPPN Fazenda Renópolis	Sto. Antônio do Pinhal and Pindamonhangaba	0.83	State	Sustainable use	SMA's Resolution n° 24/2011
32	RPPN Fazenda Santa Michele	Igaratá and São José dos Campos	0.41	Federal	Sustainable use	IBAMA's Ordinance n° 57/ 2001
1	RPPN Fazenda Santa Rita de Cássia	Queluz	1.98	State	Sustainable use	SMA's Resolution n° 78/2015
1	RPPN Gigante do Itaguaré	Cruzeiro	3.59	State	Sustainable use	SMA's Resolution n° 52/2018
26	RPPN Guainumbi	São Luís de Paraitinga	0.39	State	Sustainable use	SMA's Resolution n° 79
1	RPPN O Primata	São José dos Campos	3.53	State	Sustainable use	SMA's Resolution n° 05/2011
1	RPPN Pedra da Mina	Queluz	6.33	State	Sustainable use	SMA's Resolution n° 60/2013
20	RPPN Pousada Campos da Bocaina	São José do Barreiro	0.04	State	Sustainable use	SMA's Resolution n° 125/ 2010
33	RPPN Primavera	São Luís de Paraitinga	0.19	Federal	Sustainable use	IBAMA's Ordinance n° 37/ 2000
1	RPPN Reserva dos Muriquis	São José dos Campos	0.44	State	Sustainable use	SMA's Resolution n° 45/2013
21	RPPN Rio Vermelho	Bananal	0.23	Federal	Sustainable use	ICMBio's Ordinance n° 176/ 2013
19	RPPN Serra da Bocaina	São José do Barreiro	0.20	State	Sustainable use	SIMA's Resolution n° 05/2019
1	RPPN Serrinha	Queluz	2.45	State	Sustainable use	SMA's Resolution n° 59/2014
1	RPPN Sítio Cantonoeiro	Monteiro Lobato	0.09	Federal	Sustainable use	IBAMA's Ordinance n° 116/ 1994 (retif. em 29/06/1995)
1	RPPN Sítio Manacá	Guaratinguetá	0.25	State	Sustainable use	SMA's Resolution n° 95/2012
1	RPPN Travessia	Lavrinhas	2.55	Federal	Sustainable use	ICMBio's Ordinance n° 112/ 2014

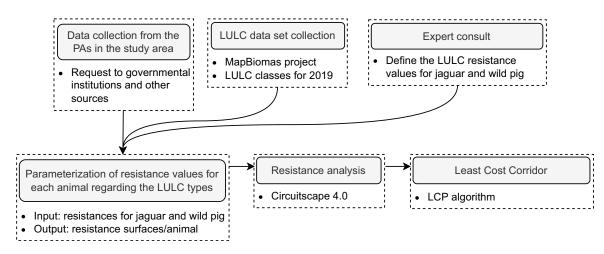


Fig. 2. Method flowchart. LCP = least cost path; LULC = land use and land cover; PA = protected area.

Results

The landscape configuration in the Paraíba do Sul River Valley showed better connectivity between protected areas for wild pigs than for jaguars (Fig. 4). Although differences were subtle, they related to the human-altered environments being less permeable to jaguars than to wild pigs (Fig. 3).

The isolation-by-resistance and least-cost-corridor results indicated that forest remnants conserved by protected areas (Table 1) are still connected by a permeable landscape for both jaguars and

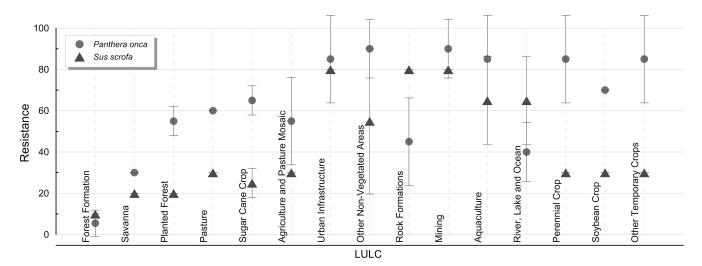


Fig. 3. Average permeability values of the different land uses and land covers (LULCs) for jaguars (Panthera onca, circles) and wild pigs (Sus scrofa, triangles) and the respective standard deviation values based on expert opinion.

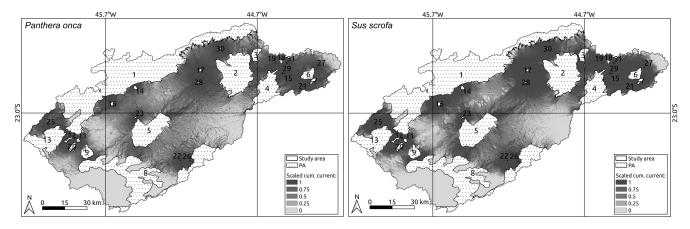


Fig. 4. Landscape connectivity for jaguars (*Panthera onca*, left) and wild pigs (*Sus scrofa*, right) showing connectivity paths among protected areas (PA) in the Paraíba do Sul River Valley. The darker shades correspond to areas most permeable to animal movement and numbers correspond to index values in Table 1. The isolation-by-resistance analyses was performed using the software *Circuitscape* 4.0, where the land-use and land-cover maps and resistance values (given by the experts) were the inputs to generate current maps of the potential paths for jaguars and wild pigs (designated under 'Scaled cum. current' in the maps).

wild pigs (Figs 4 & 5), but not across the whole territory. Although the studied landscape has more than 887.43 km² of fully protected areas and 5,085.85 km² of sustainable use protected areas, allowing species movement in a south–north direction in Serra do Mar and Serra da Mantiqueira, the links between Serra do Mar and Serra da Mantiqueira in a south–east–north-west direction are only possible through Federal APA Mananciais do Paraíba, which, despite being a focal point of connection, had a lower level of protection (Figs 4 & 5). In addition, although the protected areas covered 5,953.28 km² (41.82% of the study site), many of them overlapped completely or partially, resulting in only 2,054.00 km² of protected area (14.43% of the study site).

The first quartile of the LCP indicates the 25% of ways that had been less used, while the fourth quartile represents the 25% of paths that were being used most to connect protected areas, suggesting that they are vital to maintaining landscape connectivity (McRae et al. 2008). Among fourth-quartile connections (solid pathways in Fig. 5), focal nodes 4 (Serra da Bocaina National Park), 1 (25 protected areas altogether, which comprise the Mantiqueira Mosaic), 2 (APA Paraíba do Sul and APA Silveiras), 6 (APA Paraíba do Sul), 8 (Serra do Mar State Park and APA Paraíba do Sul), 9 (APA Paraíba do Sul) and 11 (APA do Banhado and Banhado Natural Municipal Park) are fundamental to connectivity across the Paraíba do Sul River Valley landscape. In addition, private reserves (Reserva Particular do Patrimônio Natural; RPPNs), which tend to be smaller, substantially contributed to landscape connectivity, especially in the north-east, close to Serra da Bocaina National Park. There was no preferential connection between focal nodes 5 (part of APA Paraíba do Sul) and 2 (part of APA Paraíba do Sul and APA Silveiras; Fig. 5) because the LULC between them is mainly urban (around Dutra highway).

Despite landscape connectivity differing for wild pigs and jaguars, the LCP did not show large differences between the two species (Fig. 5) because wild pigs would search for the easiest way to cross the landscape, which amounts to the most vegetated areas, although they can also cross open and deforested sites.

Fig. 5. Least cost path for jaguars (Panthera onca, left) and wild pigs (Sus scrofa, right) among protected areas (PAs) in the Paraíba do Sul River Valley. The fourth quartile (solid black line) represents the most used corridors and the numbers correspond to the index values in Table 1.

Discussion

28

We found potential connectivity for both jaguars and wild pigs, but there were more connectivity opportunities for wild pigs. The connection between Serra do Mar (and Parque Estadual Serra do Mar or Serra do Mar State Park) and Serra da Mantiqueira (Mantiqueira Mosaic) is narrow but possible to traverse through some protected areas of sustainable use and private reserves, highlighting the importance of these to structural landscape connectivity for these species in this region. The same connectivity that allows the transit of jaguars, a native species with high environmental requirements, can also facilitate the movement of the invasive wild pigs through the landscape, which is worrisome.

In the region, fully protected areas - and even those of sustainable use - are usually in mountainous locations and comprise land of low economic value. However, most of the landscape is hilly and covered by pasture and agriculture (50%), while only 36% is forest formation. In the last 35 years, demographic shifts and land abandonment are allowing some pasture areas to return to forest (Silva et al. 2017, Sapucci et al. 2021), which might explain the observed connectivity for jaguars, but this process is even better for wild pigs. The region is also the location of several restoration projects (www. observatoriodarestauracao.org.br) and payment for ecosystem service programmes around protected areas (such as Conexão Mata Atlântica; São Paulo 2021) that could improve connectivity in the future. Since the implementation of SNUC (Brasil 2000), a law that creates, protects and manages protected areas, there has been increasing concern about preventing the isolation of protected areas. We believe that if buffer zones of protected areas were fully respected as a conservation goal, the landscape connectivity of this region would be significantly greater.

The LCP and *Circuitscape* analyses complemented each other, because the former assumes that a species has perfect knowledge of the landscape, while the latter considers that animals cannot plan for even one step ahead in their transitions (Carroll et al. 2011). We found differences in landscape connectivity for the two species when considering the *Circuitscape* analysis, but not when we used the LCP analysis. Wild pigs have a more permeable landscape to move through, as their environmental requirements are not as high as those of the jaguar. Jaguars requires well-conserved forest cover (Borrajo et al. 2017, Diniz et al. 2022), and this highlights the need for protected areas and forest remnants in the region in order to have enough habitat for this species, as well as for other species with less specific needs (RBMA 2022). Wild pigs, on the other

hand, are among the most invasive alien species in the world (Global Invasive Species Database 2022). They cause damage to native fauna and flora and to crops, and they affect ecological processes, in addition to transmitting several diseases. Due to wild pigs' low level of environmental requirements, this species could travel everywhere in the region, being constrained only by rock formations and water bodies.

The Paraiba do Sul River Valley has many silviculture areas (mainly *Eucalyptus* spp.), and jaguars transit these sites (Castilho et al. 2015). However, the experts consulted here did not point to silviculture as a permeable LULC for this species. The jaguar resistance values provided by the experts diverged regarding agriculture and pasture. Therefore, the results among the given resistance numbers for the jaguar in this LULC reached a low baseline (high permeability). The expert consultation in this study was crucial to it being able to attribute resistance values that reflect reality. The experts were chosen carefully, and a standard deviation was calculated to evaluate resistance value variations among them. Wild pig values were most consistent among experts (variation was as low as 10.52%), while jaguar values were considered of medium to high consistency (26.12%), which gives credibility to the analysis performed.

Jaguars evidently prefer to use forested areas or other natural formations, avoiding anthropized areas (Paviolo et al. 2016, Thompson et al. 2021). They might in addition use pasture and agriculture areas to search for prey, especially the predation of livestock (Thompson et al. 2021). Our results do not imply that jaguars would inhabit agriculture and pasture locations but that they could potentially move (e.g., higher resistance values for Paraiba do Sul anthropized LULCs for jaguars) in a landscape that has been considered a forest and landscape restoration hub. In addition, jaguars are not commonly reported in the region (the last survey occurred in 2012 in Bocaina National Park), and this study aimed to use them as an umbrella species. However, our results could also be seen as highlighting ways of improving the habitat for Felidae species, especially regarding critical gaps and corridors for jaguar movement.

This study also highlights the importance of private protected areas, as the study site contained 42 of these. Although they are usually small in size, a network of these might promote connectivity in a landscape, as has been shown here. Public policies should encourage landowners to create more private reserves, but also a more forested landscape could be achieved through agroforestry



systems (Santos et al. 2018, Rocha et al. 2020) and other agricultural conservation practices, avoiding and/or decreasing edge effects and inbreeding depression.

Our research highlights significant gaps in our understanding of the connectivity of protected areas; these should be targets of restoration and public conservation policies in this biodiversity hotspot. Yet, while knowledge of the connections between protected areas improves and contributes to the conservation of biodiversity, these connections also facilitate the transit of exotic species such as wild pigs (Glen et al. 2013). How the conservation of jaguars can be implemented while preventing the spread of an invasive species is a challenge for managers and decision-makers.

Acknowledgements. We thank Felipe Pedrosa (Mão na Mata – Manejo e Soluções Ambientais), Adriana Prestes and Júlio Cesar Voltolini (Universidade de Taubaté), the experts that made this study possible.

Financial support. This research received no specific grant from any funding agency, commercial or not-for-profit sectors.

Competing interests. The authors declare none.

Ethical standards. None.

References

- Alvares CA, Stape JL, Sentelhas PC, Gonçalves JLM, Sparovek G (2013) Köppen's climate classification map for Brazil. *Meteorologische Zeitschrift* 22: 711–728.
- Baudry J, Merriam HG (1988) Connectivity and connectedness: functional versus structural patterns in landscapes. In: KF Schreiber (ed.), *Connectivity in Landscape Ecology* (pp. 23–28). Paderborn, Germany: Ferdinand Schöningh.
- Begon M, Townsend CR, Harper JL (2006) *Ecology: From Individuals to Ecosystems*. Liverpool, UK: Blackwell Publishing.
- Borrajo NG, Bao JVL, Palomares F (2017) Spatial ecology of jaguars, pumas, and ocelots: a review of the state of knowledge. *Mammal Review* 47: 62–75.
- Brashares JS, Arcese P, Sam MK (2001) Human demography and reserve size predict wildlife extinction in West Africa. *Proceedings of the Royal Society of London B* 268: 2473–2478.
- Brasil (2000) Lei nº 9.985, de 18 de julho de 2000 [www.document]. URL http:// www.planalto.gov.br/ccivil_03/leis/19985.htm
- Brasil (2006) Lei nº 11.428, de 22 de dezembro de 2006 [www document]. URL http://www.planalto.gov.br/ccivil_03/_ato2004-2006/2006/lei/l11428.htm
- Brasil (2022) Portaria MMA n°148, de 7 de junho de 2022 [www document]. URL https://www.icmbio.gov.br/cepsul/images/stories/ legislacao/Portaria/2020/P_mma_148_2022_altera_anexos_P_mma_443_ 444_445_2014_atualiza_especies_ameacadas_extincao.pdf
- Brooks TM, Mittermeier RA, Mittermeier CG, da Fonseca GAB, Rylands AB, Konstant WR et al. (2002) Habitat loss and extinction in the hotspots of biodiversity. *Conservation Biology* 16: 909–923.
- Carroll C, McRae BH, Brookes A (2011) Use of linkage mapping and centrality analysis across habitat gradients to conserve connectivity of gray wolf populations in western North America. *Conservation Biology* 26: 78–87.
- Castilho CS, Hackbart VCS, Pivello VR, Santos RF (2015) Evaluating landscape connectivity for *Puma concolor* and *Panthera onca* among Atlantic Forest protected areas. *Environmental Management* 55: 1377–1389.
- Chantrey J, Dale TD, Read JM, White S, Whitfield F, Jones D et al. (2014) European red squirrel population dynamics driven by squirrelpox at a gray squirrel invasion interface. *Ecology and Evolution* 4: 3788–3799.
- Crooks KR, Sanjayan M (2006) Connectivity conservation: maintaining connections for nature. In: KR Crooks (ed.), *Connectivity Conservation* (pp. 1–9). Cambridge, UK: Cambridge University Press.
- De Angelo C, Paviolo A, Wiegand T, Kanagaraj R, Di Bitetti MS (2013). Understanding species persistence for defining conservation actions: a management landscape for jaguars in the Atlantic Forest. *Biological Conservation* 159: 422–433.

- de la Sancha NU, Boyle SA, McIntyre NE (2021) Identifying structural connectivity priorities in eastern Paraguay's fragmented Atlantic Forest. *Scientific Reports* 11: 16129.
- Dean W (1996) A ferro e fogo: a história e a devastação da Mata Atlântica brasileira. AMR Sá (ed.) (pp. 558–559). São Paulo, Brazil: Companhia das Letras.
- Deberdt AJ, Scherer SB (2007) O javali asselvajado: ocorrência e manejo da espécie no Brasil. Natureza & Conservação 5: 23–30.
- Di Minin E, Hunter LTB, Balme GA, Smith RJ, Goodman PS, Slotow R (2013) Creating larger and better connected protected areas enhances the persistence of big game species in the Maputaland–Pondoland–Albany biodiversity hotspot. *PLoS ONE* 8: e71788.
- Diniz UM, Fischer N, Aguiar L (2022) Changing the main course: strong bat visitation to the ornithophilous mistletoe *Psittacanthus robustus* (Loranthaceae) in a Neotropical savanna. *Biotropica* 54: 478–489.
- Embrapa (1979) Manual de métodos de análise do solo. In: Serviço Nacional de Levantamento e Conservação de Solos. Rio de Janeiro, Brazil: Empresa Brasileira de Pesquisa e Agropecuária.
- FAO (2021) Land-use planning [www document]. URL https://www.fao.org/3/ cb5036en/cb5036en.pdf
- Fonseca CR, Venticinque EM (2018) Biodiversity conservation gaps in Brazil: a role for systematic conservation planning. *Perspectives in Ecology and Conservation* 16: 61–67.
- Fundação SOS Mata Atlântica, INPE (2021) Atlas dos remanescentes florestais da Mata Atlântica. São Paulo, Brazil: Fundação SOS Mata Atlântica.
- Glen AS, Pech RP, Byrom AE (2013) Connectivity and invasive species management: towards an integrated landscape approach. *Biological Invasions* 15: 2127–2138.
- Global Invasive Species Database (2022) 100 of the World's Worst Invasive Alien Species [www.document]. URL www.iucngisd.org
- Governo do Estado de São Paulo (2020) Inventário Florestal do Estado de São Paulo. In: MA Nalon (ed.), *Mapeamento da Cobertura Vegetal Nativa* (p. 60). São Paulo, Brazil: Instituto Florestal.
- Haddad NM, Brudvig LA, Colbert J, Davies KF, Gonzalez A, Holt RD et al. (2015) Habitat fragmentation and its lasting impact on Earth's ecosystems. *Science Advances* 1: e1500052.
- Hansen AJ, Rotella JJ (2002) Biophysical factors, land use, and species viability in and around nature reserves. *Conservation Biology* 16: 1112–1122.
- IBGE (2017) População [www.document]. URL www.cidades.ibge.gov.br
- IUCN (2017) International Union for Conservation of Nature's Red List [www document]. URL www.iucnredlist.org
- Jordano P, Bascompte J, Olesen JM (2006) The ecological consequences of complex topology and nested structure in pollination webs. In: NM Waser (ed.), *Specialization and Generalization in Plant–Pollinator Interactions* (pp. 173– 199). Chicago, IL, USA: University of Chicago Press.
- Laurance WF (2009) Conserving the hottest of the hotspots. *Biological Conservation* 142: 1137.
- Lemos RC, Bennema J, Santos RD, Iturri JO, Inclan RS, Panoso LA et al. (1960) Levantamento de reconhecimento dos solos do Estado de São Paulo (contribuição à Carta de Solos do Brasil). In: RC Lemos (ed.), *Boletim do Serviço Nacional de Pesquisas Agronômicas* (p. 634). Rio de Janeiro, Brazil: Serviço Nacional de Pesquisas Agronômicas.
- Lundberg J, Moberg F (2003) Mobile link organisms and ecosystem functioning: implications for ecosystem resilience and management. *Ecosystems* 6: 87–98.
- MapBiomas (2021) MapBiomas lança coleção de mapas anuais de toda a Mata Atlântica, abrangendo Brasil, Argentina e Paraguai [www.document]. URL www.mapbiomas.org
- Margules CR, Pressey RL (2000) Systematic conservation planning. *Nature* 405: 243–253.
- McRae BH (2006) Isolation by resistance. Evolution 60: 1551-1561.
- McRae BH, Dickson BG, Keitt TH, Shah VB (2008) Using circuit theory to model connectivity in ecology, evolution and conservation. *Ecological Society of America* 89: 2712–2724.
- Ministério do Meio Ambiente (2022) Portaria MMA 148/2022 [www document]. URL https://www.icmbio.gov.br/cepsul/images/stories/legislacao/ Portaria/2020/P_mma_148_2022_altera_anexos_P_mma_443_444_445_2014_ atualiza_especies_ameacadas_extincao.pdf
- MMA (2022) Mata Atlântica [www document]. URL www.antigo.mma.gov.br

- Moraes MCP, Mello K, Toppa RH (2017) Protected areas and agricultural expansion: biodiversity conservation versus economic growth in the southeast of Brazil. *Environmental Management* 188: 73–84.
- Morrison JC, Sechrest W, Dinerstein E, Wilcove DS, Lamoreux JF (2007) Persistence of large mammal faunas as indicators of global human impacts. *Journal of Mammalogy* 88: 1363–1380.
- Myers N, Mittermeier RA, Mittermeier CG, Fonseca GAB, Kent J (2000) Biodiversity hotspots for conservation priorities. *Nature* 403: 853–858.
- Numata I, Silva SS, Cochrane MA, d'Oliveira MV (2017) Fire and edge effects in a fragmented tropical forest landscape in the southwestern Amazon. Forest Ecology and Management 401: 135–146.
- Paula LFA, Negreiros D, Azevedo LO, Fernandes RL, Stehmann JR, Silveira FAO (2015) Functional ecology as a missing link for conservation of a resource-limited flora in the Atlantic Forest. *Biodiversity Conservation* 24: 2239–2253.
- Paula RC, Desbiez A, Beisiegel BM, Campos CB, Sana DA, Moraes EA Jr et al. (2013) Plano de Ação Nacional para a Conservação da Onça-Pintada. Série Espécies Ameaçadas 19: 1–384.
- Paviolo A, De Angelo C, Ferraz KMPMB, Morato R, Pardo JM, Srbek-Araujo AC et al (2016) A biodiversity hotspot losing its top predator: the challenge of jaguar conservation in the Atlantic Forest of South America. *Scientific Reports* 6: 37147.
- Pedrosa F, Salerno R, Padilha FVB, Galetti M (2015) Current distribution of invasive feral pigs in Brazil: economic impacts and ecological uncertainty. *Natureza & Conservação* 13: 84–87.
- Pimm SL, Jones HL, Diamond J (1988) On the risk of extinction. American Naturalist 132: 757–785.
- RBMA (2022) Estabelecendo os objetivos de conservação da Biodiversidade [www_document]. URL_http://www.rbma.org.br/anuario/mata_06_fap_ sumario_pag02.asp
- Ribeiro DB, Batista R, Prado PI (2011) The importance of small scales to the fruit-feeding butterfly assemblages in a fragmented landscape. *Biodiversity and Conservation* 21: 811–827.
- Ribeiro MC, Metzger JP, Martensen AC, Ponzoni FJ, Hirota MM (2009). The Brazilian Atlantic Forest: how much is left, and how is the remaining forest distributed? Implications for conservation. *Biological Conservation* 142: 1141–1153.
- Rocha MA, Massi KG, Mendes TSG (2020) Integridade Ecológica de propriedades agrícolas de produtores orgânicos na região do Vale do Paraíba Paulista. *Paisagem e Ambiente* 31: 1–13.
- Sanderson EW, Redford KH, Vedder A, Coppolillo PB, Ward SE (2002) A conceptual model for conservation planning based on landscape species requirements. *Landscape and Urban Planning* 58: 41–56.

- Santos J, Herrmann B, Mieske B, Krag LA, Haase S, Stepputtis D (2018) The efficiency of sieve-panels for bycatch separation in *Nephrops* trawls. *Fisheries Management and Ecology* 25: 464–473.
- São Paulo (2021) Relatório de Atividades do Projeto Conexão Mata Atlântica [www_document]. URL https://smastr16.blob.core.windows.net/ conexaomataatlantica/sites/190/2021/05/relatatividades2021-8.pdf
- Sapucci GR, Negri RG, Casaca W, Massi KG (2021) Analyzing spatio-temporal land cover dynamics in an Atlantic Forest portion using unsupervised change detection techniques. *Environmental Modeling & Assessment* 26: 581–590.
- Saunders DA, Hobbs RJ, Margules CR (1991) Biological consequences of ecosystem fragmentation: a review. *Conservation Biology* 5: 18–32.
- Shirabe T (2015) A method for finding a least-cost wide path in raster space. International Journal of Geographical Information Science 30: 1469–1485.
- Silva CA, Nanni MR, Teodoro PE, Silva GFC (2017) Vegetation indices for discrimination of soybean areas: a new approach. Agronomy, Soils & Environmental Quality 109: 1331–1343.
- Silva FT, Prates APL (2020) Possibilidade de Uso de Mecanismos de Compensação para a Regularização Fundiária de Unidades de Conservação Estaduais em Minas Gerais. *Biodiversidade Brasileira* 10: 17–35.
- Sollmann R, Tôrres NM, Silveira L (2008) Jaguar conservation in Brazil: the role of protected areas. CAT News 4: 15–20.
- Souza CM Jr, Shimbo JZ, Rosa M, Parente L, Alencar AA, Rudorff BFT et al. (2020) Reconstructing three decades of land use and land cover changes in Brazilian biomes with Landsat Archive and Earth Engine. *Remote Sensing* 12: 1–27.
- Starzynski R, Simões SJC, Soares PV, Mendel TS (2018) Demographic pressure in Serra do Mar State Park and its buffer zone, southeastern Brazil. *Environmental Monitoring and Assessment* 190: 511.
- Terra TN, Santos RF (2012) Measuring cumulative effects in a fragmented landscape. *Ecological Modelling* 228: 89–95.
- Thompson JJ, Morato RG, Niebuhr BB, Alegre VB, Oshima JEF, de Barros AE et al. (2021) Environmental and anthropogenic factors synergistically affect space use of jaguars. *Current Biology* 31: 3457–3466.
- Wilson DE, Reeder DM (2005) Mammal Species of the World: A Taxonomic and Geographic Reference. Baltimore, MD, USA: Johns Hopkins University Press.
- Woodroffe R, Ginsberg JR (1998) Edge effects and the extinction of populations inside protected areas. *Science* 280: 2126–2128.
- Zanin M, Machado N (2014) Susceptibilidade à extinção dos felinos selvagens. In: AC Barros (ed.), *VII Congresso Brasileiro de Mastozoologia* (pp. 71–72). Gramado, Brazil: Congresso Brasileiro de Mastozoologia.