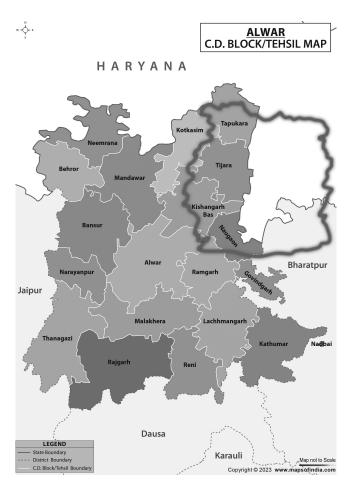
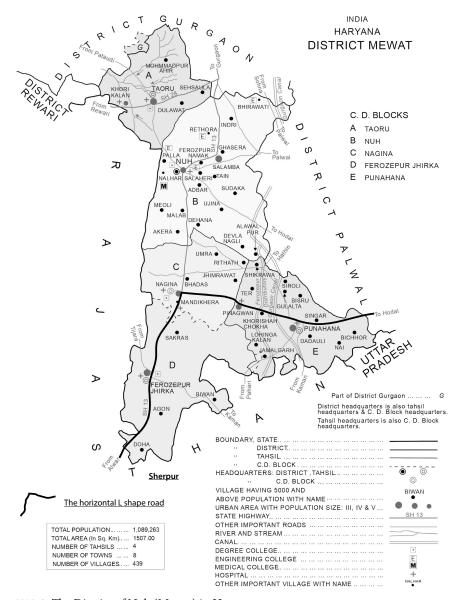
MAPS



MAP 1 The map of administrative blocks in Alwar with adjoining regions, Bharatpur and Nuh (Mewat)

 $\it Note$: The cultural region of Mewat (in dark red line) across meeting borders of Rajasthan and Haryana.

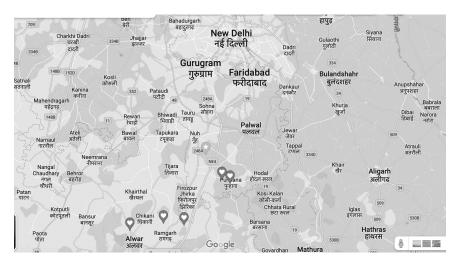
xxii MAPS



MAP 2 The District of Nuh (Mewat) in Haryana

Source: District Census, Mewat, 2011.

MAPS xxiii



MAP 3 The traditional shrines of Laldas and other field sites

Source: Google Map.

Notes: The dropped pink pins from top to bottom (*clockwise*) in the image:

- 1. Shah Chokha tomb
- 2. A new temple of Laldas, Punahana
- 3. The main shrine of Laldas, Sherpur
- 4. The shrine of Bandholi
- 5. The shrine of Dholidoob

