ARTICLE



Examining the Seventeenth-Century Copper Trade: An Analysis of Smelted Copper from Sites in Virginia and North Carolina

Christopher M. Stevenson¹, Madeleine Gunter-Bassett², and Laure Dussubieux³

¹School of World Studies, Virginia Commonwealth University, Richmond, VA, USA, ²Department of Archaeology, Virginia Museum of Natural History, Martinsville, VA, USA, and ³Negaunee Integrative Research Center, Field Museum, Chicago, IL, USA

Corresponding author: Christopher M. Stevenson; Email: cmstevenson23805@gmail.com

(Received 21 August 2023; revised 2 November 2023; accepted 5 November 2023)

Abstract

When the colonists who made up the Virginia Company of London established James Fort on the banks of the James River in 1607, they brought with them sheets of scrap copper. Based in large part on the experience of the earlier Roanoke Colony, the English knew that copper was a highly prized material among Native peoples of the Chesapeake, and they brought it with them as a trade item. Artifacts made from European smelted copper (impure copper and copper alloy) have been found at contact period sites (ca. AD 1607–1680) throughout Virginia, and James Fort has long been hypothesized to be the primary distribution point for that material. To test this hypothesis, we analyzed the elemental composition of a sample of smelted copper artifacts from James Fort (1607–ca. 1625), as well as samples of copper artifacts from five Native sites in central Virginia. We also analyzed a sample of copper artifacts from another well-known European fort site—Fort San Juan (1567–1568) in North Carolina. The results suggest that although a portion of the smelted copper that circulated through Native networks in Virginia came from James Fort, the rest of it possibly came from English, French, or Dutch distribution points to the northeast.

Resumen

Cuando los colonos que componían la Virginia Company of London establecieron James Fort a orillas del río James en 1607, trajeron consigo láminas de chatarra de cobre. Los registros documentales sugieren que los ingleses sabían que el cobre era un material muy preciado entre los pueblos nativos y lo trajeron con ellos como artículo comercial. Se han encontrado artefactos hechos de cobre fundido europeo (cobre impuro y aleación de cobre) en sitios del Período de contacto (ca. 1607-1680 dC) en toda Virginia, y durante mucho tiempo se ha planteado la hipótesis de que James Fort es el principal punto de distribución de ese material. Para probar esta hipótesis, analizamos la composición elemental de una muestra de artefactos de cobre fundido de James Fort (1607-ca. 1625), así como muestras de cobre fundido. de otro conocido fuerte europeo: el Fuerte San Juan (1567-1568) en Carolina del Norte. Los resultados sugieren que, si bien una parte del cobre fundido que circulaba a través de las redes nativas en Virginia provenía del Fuerte James, el resto posiblemente provino desde puntos de distribución ingleses, franceses u holandeses hacia el noreste.

Keywords: LA-ICP-MS; copper; exchange; trade; Spain; interaction

Palabras clave: LA-ICP-MS; cobre; intercambio; comercio; España; interacción

Copper in its raw geological form played a central role in North America's social and economic networks from the Archaic period (Hill et al. 2016, 2018; Martin 1999; Sanger et al. 2018, 2019; Stevenson 1976) through the Early, Middle, and Late Woodland periods (Ehrhardt 2005, 2009; Lattanzi 2007,

© The Author(s), 2024. Published by Cambridge University Press on behalf of the Society for American Archaeology. This is an Open Access article, distributed under the terms of the Creative Commons Attribution licence (https://creativecommons.org/licenses/by/4.0/), which permits unrestricted re-use, distribution, and reproduction in any medium, provided the original work is properly cited.

2022; Levine 1999; Penney 1985; Railey 1996; Seeman et al. 2019). During the Late Woodland period (ca. AD 900–ca. 1600), copper emerged as both a valuable trade commodity and a material expression of cosmology for Native societies of eastern North America (Bradley and Childs 1991; Erhardt 2009; Miller and Hammell 1986). During the terminal Late Woodland period, copper was prized by the Algonquian polities of the Virginia Coastal Plain (e.g., the Powhatan) and Siouan polities of the interior (e.g., the Monacan; Blanton and King 2004; Gallivan 2003, 2007, 2011, 2016; Hantman 1990, 2018; Mouer 1983, 1991; Potter 1989, 1994; Rountree 1989, 2002; Turner 1985, 2003). There are no known surface deposits of geological or "native" copper in the Virginia Coastal Plain, so the Powhatan had to acquire it through trade with their western neighbors, the Monacans (see Hantman 1990, 2018).

Scholars have long debated whether the Monacans mined copper from local deposits in the Blue Ridge Mountains or acquired it through trade. Our study of native copper artifacts from five Late Woodland sites in Virginia determined that the majority of the copper came from remote locations (e.g., Michigan, Pennsylvania, and New Jersey; Gunter-Bassett et al. 2019)—although, as we noted in the original study (Gunter-Bassett et al. 2019), it is possible that some of the copper circulating through Monacan–Powhatan networks came from sources closer to home, perhaps from deposits in western Virginia or North Carolina (e.g., Quinn et al. 2022). Whatever the source(s) of native copper, documentary records make clear that Algonquian elites (e.g., Chief Powhatan [Wahunsenacawh] and his *weroances* [chiefs]) valued it in part for its rarity, and they tightly restricted its distribution (Gallivan 2016; Mallios 1998; Potter 1989). Indeed, Chief Powhatan may have allowed the English to build James Fort in his territory (Tsenacommacah) because he saw their plentiful copper supply as an opportunity to break his "political dependence" on the Monacan (Hantman 1990:685; see also Mallios and Emmett 2004:iii–2).

Although the English were oblivious to Monacan-Powhatan political dynamics when they arrived on the north shore of the James River in 1607, they were aware of copper's value to Native peoples, and to coastal Algonquians specifically. Much of their prior knowledge of Algonquian peoples came from the short-lived Roanoke Colony (1585-1590), an English settlement established 133.5 km (83 mi.) south of the mouth of the James River along the North Carolina coast. Roanoke colonists produced sketches, watercolors, and written accounts, many of which featured copper (see Hariot 1588, 1972 [1590]). Ralph Lane of the first Roanoke expedition wrote in 1585 that for Carolina Algonquians, "copper carieth ye price of all" (Quinn 1977:209). John White of the second Roanoke expedition in 1587 produced sketches and watercolors of Native men, women, and children, some of them wearing pierced sheet copper. Details of the expedition were published in 1588 (Hariot 1588), followed by an expanded publication that included replicate prints of White's watercolors (Hariot 1972 [1590]). Planners of the Jamestown venture likely had these publications in mind when they stipulated that ships bound for Virginia bring copper sheeting in the form of "10 seven-inch squares and five seven-inch circles, 40 four-inch squares and 20 four-inch circles, [and] 100 three-inch squares" (Quinn 1977:432-434). The planners also tasked the colonists with finding new zinc-rich sources of calamite stone for the production of brass. A large amount of metallurgical equipment has been recovered from Jamestown, and its analysis shows that these early experiments were unsuccessful in locating new deposits (Martinón-Torres and Rehren 2007; Veronesi et al. 2019).

John Smith's 1624 account of the Jamestown expedition (Barbour 1986; Smith 1624) offers insights into the role of copper in Powhatan–English interactions (see also Mallios 1998, 2006; Mallios and Emmett 2004). During the early years of the Fort (between 1607 and 1609), the English were able to acquire key food resources through trade with the Powhatan ("Their manner of trading is for copper, beads, and such like, [for] which they give such commodities as . . . skins, foule, fish, flesh, and their Country Corne" [Smith 1624:34]). This was in large part due to copper's purchasing power in Powhatan territory ("for a copper kettle [the Powhatans] will sell you a whole Countrey" [Barbour 1986:3:276]). But lavish gifts of copper to Chief Powhatan and his chiefs (Mallios 1998:57–58, 238), combined with unrestricted trade to nonelites (Mallios 1998:263), quickly flooded the Powhatan market with copper. By 1609, as the quantity of copper in circulation spiked and relations between Chief Powhatan and the English soured, Native demand for copper had plummeted ("But in a short time it followed, that [corn] could not be had for a pound of Copper, which before was sold [to] us for an ounce" [Smith 1624:51]). Copper excavated from feature contexts at James Fort provides another line of evidence for the crash in Native demand for copper. Through an analysis of copper scrap found in features at James Fort, Mallios and Emmett (2004) determined that the highest proportions of copper (relative to other diagnostic artifacts) were found in features that were used and filled in the first 17 years of the fort's occupation (Mallios and Emmett 2004:iii–3). They used these copper proportions to construct a timeline of copper supply and demand, noting four key phases: during phase 1 (pre-1607), before the English arrive, there was low supply and high demand; during phase 2 (1607–ca. 1610), there was high supply and high demand; during phase 3 (1610–1620), there was high supply and diminishing demand (and, from ca. 1615 to 1620, diminishing supply and diminished demand); and finally, during phase 4 (ca. 1620–1650), there was low supply and low demand. Because of the large volume of English copper alloy that entered Native trade networks in phase 2 (1607–ca.1610), archaeologists have hypothesized that James Fort was the main supplier of copper alloy artifacts found at contact-period Native sites across Virginia.

In this article, we use laser ablation-inductively coupled plasma-mass spectrometry (LA-ICP-MS) to test the hypothesis that objects made from European smelted copper (impure copper and copper alloy) were traded to Native peoples in the Virginia Coastal Plain between 1607 and approximately 1610 and then circulated through Native networks that extended to sites in central and southwest Virginia. Specifically, we analyze the elemental composition of a sample of smelted copper artifacts from Native sites in central and southwest Virginia, as well as a sample of smelted copper artifacts from two well-known European Fort sites—James Fort in Virginia (1607–1625) and Fort San Juan in North Carolina (1567–1568). We find that a portion of the impure copper from Native sites is chemically similar to that of the James Fort sample; however, some of the impure copper is elementally distinct from that supply. We raise the possibility that these elementally distinct metals (impure copper and copper and copper alloy) came from an alternate European supplier located to the north of Virginia.

Elemental Characterization of Copper Alloy

Other than iron-based items, metal artifacts imported to the Americas from Europe consisted principally of smelted copper (impure copper) and copper alloy, with lesser occurrences of bronze, latten, and gunmetal (Hudgins 2004, 2006a). Simple visual assessments cannot reliably distinguish artifacts made from native copper (hereafter, also called American native copper [ANC]) from those made from smelted copper because of corrosion. This ambiguity has prompted chemical studies to determine compositional differences. Trace element studies have been successful at distinguishing between ANC and European smelted copper. Various regional studies have noted that smelted European impure copper contains a suite of trace elements such as nickel (Ni), indium (In), cadmium (Cd), and cobalt (Co) that cannot be detected in American native copper (Fleming and Swann 2000; Hancock et al. 1991).

Significant advances have been made in matching copper artifacts to geological sources of ANC in the American/Canadian Midwest (Anselmi et al. 1997; Mulholland and Pulford 2007; Rapp et al. 2000), the Southeast (Goad 1979, 1980; Goad and Noakes 1978), the Northeast (Anselmi 2008; Levine 1999, 2007a, 2007b), and Pennsylvania and New Jersey (Lattanzi 2007, 2022). The source attributions of ANC within the assemblages studied here were completed by Gunter-Bassett et alia (2019), who established that sources of ANC in Virginia included the upper Midwest as well as geological deposits in New Jersey and Pennsylvania. In this follow-up analysis of European trade copper, two artifacts from Fort San Juan were identified as ANC, but a provenance assignment was not attempted.

The process of determining the source of European smelted copper (impure copper and copper alloy) is also a complex undertaking. The use of additives during smelting, as well as recycling of metal, can prevent a determination of geological provenance in European smelted copper, given that elements such as silver (Ag), arsenic (As), gold (Au), and antimony (Sb) become enriched (Hancock et al. 1991; Hancock et al. 1995). When tin (Sn) is introduced, additional trace element enrichment can also occur (Hancock et al. 1995). On the other hand, copper alloy can be easily identified by the concentration of introduced zinc (Zn) because zinc ranges between 5% and 20% in "red" brass and between 20% and 36% in "yellow" brass (Anselmi et al. 1997).

Elemental characterization studies in the Middle Atlantic region have largely concentrated on distinguishing ANC from European impure and alloy copper. An early scanning electron microscope / energy dispersive spectrometer (SEM/EDS) study of trade copper from the Graham-White (44RN21) and Hurt Power Plant (44PY144) sites was successful in recognizing two compositional groupings (high and low Zn concentration) within the analyzed sample of copper alloy (Barber et al. 1996, 1998). The study also found that copper alloy in the sample possessed inclusions that were highly enriched in tin and lead. Based on these results, the authors hypothesized that smelted copper at interior sites such as Graham-White and Hurt Power Plant originally came from James Fort (Barber et al. 1998). Fleming and Swann (2000) also proposed a James Fort connection in their analysis of copper trade beads from Governor's Land or Paspahegh Village (44JC308).

The next significant advancement in copper provenance studies in Virginia was the use of major and minor elements to identify the manufacturing location and date range of impure copper and copper alloy artifacts. Investigations into the patents, business records, and chemistry of European mining and smelting have identified when particular metal "recipes" were invented and have established the characteristic variations in minor element concentrations between country manufacturers (Hudgins 2005, 2006a). Minor element concentrations of less than 4% are thought to represent accidental or minor additions to create an impure copper. Major element concentrations of more than 4% in the metal are thought to reflect purposeful additions. More substantial additives to the bulk copper, such as Zn (along with Sn and Pb), can result in a "weak brass" (defined as having a concentration of 4%–20% Zn) or strong brass (20%–30% Zn). The amount of brass in copper alloy can provide a terminus post quem (TPQ) for brass. According to the patent records, brass that contains less than 30% Zn must date to the seventeenth century or earlier, given that it was only technologically possible to produce brass with higher zinc content after AD 1723 (TPQ of 1723).

In all cases, minor elements (0.10%-3.99%) and trace elements (of less than 0.1%) in copper ore are transferred to the final metal to make an impure copper. These minor elements and trace elements can reflect geographical differences due to distinctions in regional geology. Elemental variation at this level has been used to discriminate between the three major manufacturers of impure copper and copper alloy (brass) in the seventeenth century: the Falun Mining Complex in Sweden, the central European mines (e.g., Harz Mountains, Saxony; Mansfeld, Thuringia; Schwaz region, Austria; Zips Mountains and Neusohl [Banská Bystrica], Slovakia), and the English mines (e.g., Cornish region, Cumbria; Hudgins 2005). Nickel (Ni), As, and Ag are the discriminating elements. Nickel is present at greater than a 0.1% concentration in continental European metals and As is correspondingly low at concentrations of less than 0.1%. In contrast, English and Swedish metals are low in Ni (<0.1%), but they are distinguished from each other by their relative As concentrations (Swedish copper has less than 0.7% As). Low As concentrations in Swedish copper result from Swedish metallurgical techniques, in which metallurgists roasted the copper sulfide prior to smelting, allowing the volatile As to vaporize and be released from the ore. An additional source of minor element variation is attributed to the desilvering of copper melt in order to extract the more precious metal. Desilvered bulk copper has an Ag concentration of 0.10%–0.15%, whereas metal that retains its original integrity may have Ag well in excess of 0.15%. Although compositional variation is informative about the smelting process, concentration levels cannot be currently linked to specific manufacturers (Hudgins 2005).

Using these criteria, Hudgins (2005) compared a sample of copper from James Fort to copper found at Native sites in the immediate region. Hudgins first analyzed a sample of 258 pieces of James Fort copper by ICP-AES (inductively coupled plasma-atomic emission spectroscopy) and found that 80% of the unalloyed, impure copper came from England. He then used the same methods and protocols to analyze a sample of copper from two nearby sites: Werowocomoco (44GL32) and Kiskiak (44YO687, 44YO693). Werowocomoco and Kiskiak are both seventeenth-century Powhatan sites located on the York River (Figure 1), and Werowocomoco is believed to be the seat of the Powhatan Chiefdom (Gallivan 2016). Hudgins's analysis of a sample of the 22 pieces of copper recovered from Werowocomoco determined that the assemblage consists of both impure copper and copper alloy—the impure copper had not been desilvered, and the low Ni concentration (0.002%–0.099%) reflected an English origin (Hudgins 2006b; see also Gallivan 2016:159). The results of Hudgins's

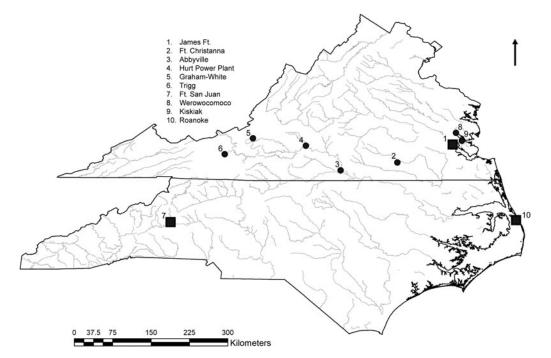


Figure 1. Late Woodland and contact period sites in Virginia and North Carolina.

analysis of a sample of copper-based artifacts from Kiskiak remain unpublished, but summaries of the results suggest that copper scraps excavated by Dennis Blanton from a midden context at Kiskiak likely came from James Fort (see Erickson 2004).

Methodology of Provenance Studies

Once research questions have been formulated, provenance studies are generally conducted in three distinct steps (Mulholland and Pulford 2007). The first step is to establish the universe of geological sources from which the copper comprising the artifacts in question may originate. In the case of European-made copper artifacts, geological ores and smelting practices combine to form unique chemical profiles that are diagnostic of a region (e.g., Sweden, Continental Europe, England) and on occasion, temporal period [pre-1723/post-1723]; see Hudgins 2005).

The second step involves the selection of the analytical technique. This is usually guided by the detection sensitivity and the degree of artifact destruction. We utilized laser ablation–inductively coupled plasma–mass spectrometry (LA-ICP-MS) for this project because the detection levels are in the low parts-per-million (ppm) for many elements (Supplemental Table 1). In addition, this technique is minimally destructive, with surface alteration of the artifact occurring at the micron scale (less than 100 μ). An advantage of the LA-ICP-MS method is that ablation of the artifacts can penetrate through surface corrosion to expose unaltered bulk metal. However, spot sampling techniques can be nonrepresentative, which are minimized by bulk analytical techniques such as neutron activation (Anselmi et al. 1997; Levine 2007a) or ICP-AES (Hudgins 2005).

Smelted metal from this period is characteristically inhomogeneous, with dispersed particles of smelting by-products that can include Pb and As (Barber et al. 1998; Deraisme et al. 2008; Fleming and Swann 2000). Pre-analysis trials by the authors using LA-ICP-MS on smelted artifacts show that immiscible Pb particles can result in nonrepresentative values for the bulk metal, given that the narrow focal point of the laser may target an inclusion rather than averaging a large surface area. Pre-analysis trials also found that Zn concentrations for corroded copper alloy are significantly lower than polished bulk metal as a result of surface depletion even with pre-ablation by the laser

(Dussubieux et al. 2008). With the results of these trials in mind, we will omit Pb from the statistical analysis. We will, however, still use Zn concentrations as a guide for identifying copper alloy, and for distinguishing between "weak" brass and "strong" brass, given that the amount of depletion is low compared to the overall starting concentration.

The last step in provenance studies involves the treatment of the dataset to develop the statistical parameters or "elemental fingerprints" of the source groups. Here again, analytical difficulties can arise that may include the presence of undocumented sources, or sources that are chemically unrepresentative as a result of poor sampling (Mulholland and Pulford 2007). Our statistical procedure uses multivariate discriminant analysis (MDA; Koch 2013) to guide the assignment of archaeological artifacts to the specific compositional groups represented (e.g., impure smelted copper, copper alloy).

Archaeological Context of Impure Copper and Copper Alloy Artifacts

The copper artifacts analyzed in this study come from six archaeological sites in Virginia and one site in North Carolina. The site locations are shown in Figure 1. Copper items from three contact period sites—Governor's Land or Paspahegh Village (44JC308), James Fort (VLR 047-0009), and Werowocomoco (44GL32)—were analyzed previously (Fleming and Swann 2000; Hudgins 2005, 2006a). Copper items are also found at Kiskiak (44YO687; Blanton et al. 2005), but results of their analysis are not published (but see Erickson 2004). Results of those chemical analyses are discussed here, but because of differences in instrumentation and calibration, their published elemental data are not integrated into our dataset.

Copper artifacts from Native sites with contact period (AD 1607–1680) components include the following: Abbyville (44HA65), Graham-White (44RN21), Hurt Power Plant (44PY144), and Trigg (44MY3). These sites provided the majority of the copper samples included in this analysis. These sites also included other forms of evidence for direct or down-the-line exchange with Europeans in the late sixteenth and early to mid-seventeenth centuries, including glass trade beads.

Copper from the central water well at James Fort is represented by a deposit of European copper that was imported between AD 1607 and 1609. Also included is the early eighteenth-century site of Fort Christanna (44BR3), because it was purposefully established to trade with Native groups of the Virginia Piedmont. Finally, copper samples from Fort San Juan, a late sixteenth-century Spanish military outpost in western North Carolina (Beck et al. 2006, 2016), were tested. Copper from Fort San Juan was primarily included in this study to assess the possibility of a Spanish source of copper, which seemed plausible to us given the proximity of investigated Native sites to North Carolina (Figure 1). The archaeological contexts at each site (Table 1) are discussed in Supplemental Text 1.

LA-ICP-MS Analytical Protocol

The elemental composition—including major, minor, and trace elements—was determined by LA-ICP-MS at the Field Museum (Chicago, Illinois) with an ICAP Q inductively coupled plasma—mass spectrometer (ICP-MS) coupled to an ESI-Elemental Scientific Lasers NW213 laser for direct introduction of vaporized solid samples. The analytical protocol used for this study is derived from the one described by Dussubieux (2007).

The laser operates at a wavelength of 213 nm. A CCD (charged-coupled device) camera allows for the observation of the surface of the sample prior to ablation in the sample chamber. Helium is used as a carrier gas at a flow rate of 0.20 l/min. Stability and sensitivity requirements for the signal are met when the laser operates at 70% of its maximum energy (0.4 mJ) and at a pulse frequency of 20 Hz. The single point analysis mode was selected. When a noncorroded surface is ablated, a laser beam diameter of 60 μ is selected. A 20-second pre-ablation time is set to be sure that possible surface contamination does not affect the results of the analysis and to eliminate the transient part of the signal. When the surface of the artifact is corroded, two ablations are performed at the same location. The laser beam diameter is set to 70 μ m for a first ablation and 60 μ m for a second one. The laser beam is focused on the bottom of the first crater before starting the second ablation. Only the signal acquired during the second ablation is recorded. The average of four measurements corrected from the blank is considered for the calculation of the concentrations.

Site Name and Age	Site Number	No. of Samples	Sample Context	Object Types	Copper Form	Brass Form ^a	Country of Origin
Abbyville AD ~1620-1650	44HA65	20	Burials	Bead, Hawk Bell, Tinkler, Pendant	Alloy (5) Impure (15)	SB (1) WB (4)	Continental (6) England (4) Sweden (10)
Fort San Juan AD 1567–1568	31BK22	10	Plowzone	Fragments	Alloy (7) Impure (1) Native (2)	SB (4) WB (3)	Continental (2) England (1) Sweden (4)
Fort Christanna AD 1713–1719	44BR3	20	Plowzone	Ribbon, Ring, Sheet, Tinkler	Alloy (15) Impure (5)	SB (8) WB (7)	Continental (0) England (12) Sweden (2)
Graham-White 17th century	44RN21	9	Plowzone	Bead, Pendant, Sheet	Alloy (8) Impure (1)	SB (6) WB (2)	Continental England Sweden
Hurt Power Plant AD ~1607–1644	44PY144	12	Plowzone	Bead, Sheet	Alloy (5) Impure (7)	SB (1) WB (4)	Continental England Sweden
James Fort AD 1607–1609	VLR 047-0009	35	Well	Sheet	Alloy (21) Impure (13)	SB (10) WB (11)	Continental (16) England (0) Sweden (5)
Trigg AD ~1620-1650	44MY3	16	Burials, Storage Pit	Bead, Cone, Hawk Bell, Pendant, Sheet	Alloy (2) Impure (13)	SB (0) WB (2)	Continental (8) England (4) Sweden (3)

Table 1. Archaeological Sites with Copper Artifacts Analyzed in This Work.

^a SB = Strong brass; WB = Weak brass.

Quantitative results were obtained by comparing the signal intensity measured for a given element in a sample to the signal intensity for the same element in a standard reference material (SRM) with certified concentrations. We selected seven different SRMs with the largest number of elements and the widest range of concentrations possible: B10 and B12 from the Centre de Développement des Industries de Mise en Forme des Matériaux, France; 71.32-4 and 51.13-4 from the Bureau of Analysed Samples Ltd, England; and 500, C1123, and 1275 from the National Institute for Standards and Technology. Fully quantitative analysis is possible for 20 elements using the following isotopes: ⁹Be, ²⁴Mg, ²⁷Al, ²⁹Si, ³¹P, ⁵³Cr, ⁵⁵Mn, ⁵⁷Fe, ⁵⁹Co, ⁶⁰Ni, ⁶⁵Cu, ⁶⁶Zn, ⁷⁵As, ⁷⁸Se, ¹⁰⁷Ag, ¹¹⁸Sn, ¹²¹Sb, ¹²⁵Te, ²⁰⁶Pb, ²⁰⁷Pb, ²⁰⁸Pb, and ²⁰⁹Bi. The concentrations of the elements present in the samples are calculated assuming that the sum of their concentrations, in weight percent, is 100%. The calculation method is adapted from Gratuze (1999). To improve reproducibility of measurements, ⁶⁵Cu was selected as the internal standard to correct for possible instrument drift or changes in the ablation efficiency.

More details, including limits of detection and the performance of our protocol, are available in Dussubieux (2019). A full listing of the dataset is available in Supplemental Table 1.

Analytical Results

The 122 samples included in this analysis were derived from Late Woodland period (AD 900–1607) and contact period (1607–1680) Native sites in Virginia, as well as from European fort sites (sixteenth, seventeenth, and eighteenth century) in Virginia and North Carolina (Table 1; Supplemental Table 1). This investigation revealed that three forms of copper were represented in the present data. American native copper (ANC) was identified in two instances in the sample of copper from Fort San Juan in North Carolina (082-490, 082-526). Impure copper was the next most frequent and was identified in 42 instances. The most frequent compositional category consisted of copper alloy, with 78 instances (Supplemental Tables 2–8). The assignment of individual artifacts to one of these three categories was based upon the following: (a) the results of the prior analyses on ANC that document very high purities in Cu and low trace element abundances and (b) the presence of additions such as zinc that clearly distinguish impure copper from copper alloy (Hudgins 2005, 2006a).

To examine these compositional differences, the entire sample was initially grouped using a statistiXL (version 2.0) discriminant analysis (www.statistixl.com) using the elemental values of Cu, Ni, Ag, As, Sb, Sn, and Zn (Supplemental Table 1). An initial analysis revealed that the early eighteenth-century Fort Christanna samples were chemically different from the sixteenth- and seventeenth-century copper samples, so they were removed to facilitate the statistical analysis of the remaining artifacts. Next, the groups were plotted to show the dispersion for each of the major copper compositional forms (Figure 2). Impure copper from the James Fort sample and impure copper from the archaeological sample overlap substantially, but the dispersion is not identical. One artifact from Fort San Juan appears to be impure copper group. The impure copper group is distinct from the copper alloy group on the left side of the plot. In the upper left quadrant, there are two outliers from Fort San Juan that represents the ANC samples.

Copper alloy from Fort San Juan, James Fort, and the central Virginia archaeological sites are all chemically similar in their major elements. Specimens determined to be copper alloy were then grouped a second time with discriminant analysis using low-concentration trace elements that are not intrinsic to geological copper (Ni through Bi in supplemental data) and not added during smelting (i.e., Pb, Sn, and Zn were excluded). This resulted in two groups—the James Fort alloy and Native archaeological alloy—that exhibited almost no overlap (Figure 3). Two of the Fort San Juan alloy artifacts have chemistries similar to the Native alloy and James Fort alloy, but the remaining five samples are different.

A further review of the elemental data (Supplemental Tables 2–8) shows that the James Fort alloy comes exclusively from continental Europe (89%) and Swedish (11%) sources (Hudgins 2005). The Native copper alloy artifacts in our sample come from continental Europe (n = 38), English (n = 32), and Swedish sources (n = 44; Supplemental Tables 2, 5, 6, 8). Samples from the Abbyville,

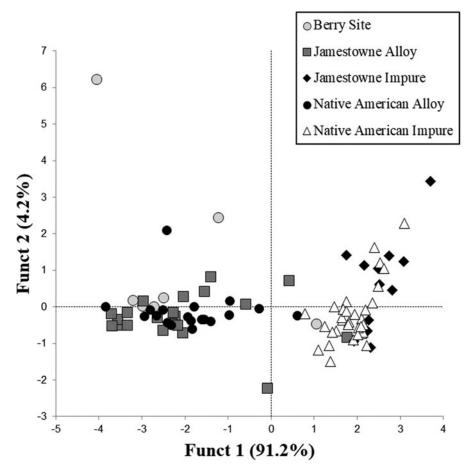


Figure 2. Discriminant analysis plot of archaeological impure copper and copper alloy, with reference samples from James Fort and the Fort San Juan.

Hurt Power Plant, and Trigg sites included artifacts made from all three regional metals. However, the nine artifacts from the Graham-White site all come from Sweden (Supplemental Table 5). A review of the elemental data shows that seven of the nine artifacts from Graham-White are highly similar, and one may infer that a single supply of copper alloy was used to fashion most of the artifacts.

Copper alloy specimens from the Native sites are a mixture of both "weak" brass and "strong" brass. Weak brass accounts for 87% (n = 52) of the alloy artifacts, whereas strong brass occurs 13% (n = 16) of the time. The low frequency of strong brass is a reversal of the proportions found at James Fort, where strong brass was three times more frequent. These ratios argue for a hinterland copper supply other than James Fort. Last, the samples from Fort San Juan consists of three weak brass, four strong brass, and a single occurrence of impure smelted copper dispersed among the three countries of origin.

Discussion

The English Virginia Company arrived on the banks of the James River with an abundance of sheet copper to engage in trade with local Native populations. Evidence for this trade in sheet copper comes from documentary records, James Fort's many archaeological features, and chemically similar artifacts found at nearby contact period sites, such as Governor's Land or Paspahegh Village (44JC308), Werowocomoco (44GL32), and Kiskiak (44YO687; Figure 1). Previous elemental analyses of sheet copper scraps from James Fort suggest that most of the English supply of sheet copper consisted of smelted and impure copper that was produced in England and supplied by the Society of Mines

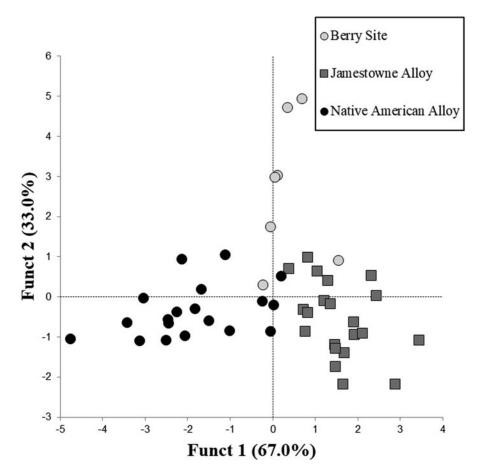


Figure 3. Discriminant plot of Native American archaeological alloy and alloy from James Fort and Fort San Juan.

Royal and the Society of Mineral and Battery Works (although a small percentage of their copper originated from continental Europe and Swedish manufacturers; Hudgins 2005). Although much of this copper arrived in 1607, two resupplies of copper were delivered in 1608 (Mallios 1998:207).

Results of our analysis suggest that the English at James Fort were a major source of the copper found at Native sites in central Virginia, and that the Spanish at Fort San Juan were not a source. Although much of the copper found at Native sites in central Virginia likely came from an English source, the sample of James Fort scrap that we analyzed does not account for the wide range of European compositional types found at Native sites. The wide range of European compositional types for finished artifacts, as represented by variation in elemental similarity (Figures 2 and 3), leads us to infer that copper sheeting was either from one trading partner with access to different types of impure and alloy copper over time or from multiple trading partners with distinct supplies. We suspect that some combination of these scenarios is at play, especially for hinterland sites. It is possible that the two 1608 resupplies of copper to James Fort account for some variation in the compositional types represented at hinterland sites—*and* that alternative trading partners with distinct supplies also account for variation. The presence of Swedish impure copper, which was not originally present at James Fort (Hudgins 2005), bolsters the interpretation that European copper came from multiple trading partners with distinct supplies.

James Fort copper found at hinterland sites likely entered circulation between 1607 and 1609, when Native demand for English copper was highest (Mallios and Emmett 2004), and prior to the start of the Anglo-Powhatan Wars (ca.1609–1614; 1622–1633; Potter 1989, 1994; Rountree and Turner 2002).

The unraveling of Powhatan social hierarchies followed. Within this context of extended violence, Potter (1989) attributes the loss in political authority of the Powhatan chief and his *weroances* to multiple factors that include intentional population displacement and loss of land, the inability to combat European diseases, population decline, interruption of the traditional hereditary system (Potter 1989:225), and weakening of social authority. The latter can be inferred from Potter's (1989) analysis of pre- and postcontact mortuary contexts, through which he is able to show that copper and other European trade goods become more frequent mortuary items in the graves of nonelite individuals. As European copper flooded the coastal market and lost its value, Powhatan elites and commoners alike may have sought to offload it to other Native groups to their west. From there, it would have been transported into the Piedmont and Blue Ridge Mountains via a network of land routes.

But from where, and by what processes, did other sources of metal make it to hinterland sites? We suggest that smelted and alloy copper arrived at sites in central and western Virginia by way of the same trade networks through which native copper and marine shell flowed during earlier periods. As we discussed in our previous phase of research (Gunter-Bassett et al. 2019), native copper found at sites in central and southwest Virginia is compositionally consistent with geological sources in the Northeast and Great Lakes regions and could have been transported via one of a series of north–south trade routes, such as the paths that later become the Great Wagon Road (Farrell 2010; Hofstra and Mitchell 1993; Tietze Larson 2014). This is not to say that all artifacts with compositions matching Great Lakes sources necessarily originated in the Great Lakes copper away from their original source rock and deposited them much farther to the south. That said, the dominance of Northeast and Great Lakes copper in the Native copper artifacts found at hinterland sites (Gunter-Bassett et al. 2019) suggests strong ties between western Virginia and the northeast and northern Middle Atlantic. We suspect that these ties persisted through later periods and that European copper objects circulated through the same north–south networks through which native copper flowed during earlier periods.

It is certainly possible that further chemical analysis of copper artifacts, perhaps in conjunction with an analysis of other artifact types, will lead to the identification of European suppliers north of James Fort. Documentary and archaeological evidence hint at this possibility. When Captain John Smith first met with the Susquehannocks in 1608, he noticed that they had iron hatchets and inferred that they were in contact with a Dutch supplier to their north (Donehoo 1995). Connections to Dutch suppliers north of Virginia (perhaps in Pennsylvania) are also suggested by the types of glass trade beads found at sites in central and western Virginia, such as the polychrome beads found at the Trigg site (Wells 2002). Copper and glass were likely exchanged jointly in the same social contexts. Therefore, one fruitful line of inquiry in the reconstruction of trading relationships may be to examine diagnostic glass bead types alongside copper. We will pursue this lead in the next phase of analysis.

Acknowledgments. We are grateful to Leah Stricker (Preservation Virginia) and David Moore (Warren Wilson College) for providing copper samples for this phase of analysis.

Funding Statement. This research was funded by the Virginia Department of Historic Resources (VDHR), Richmond, Virginia, and the Virginia Museum of Natural History (VMNH) in Martinsville, Virginia.

Data Availability Statement. The analytical data generated by this research are fully available to researchers upon request.

Competing Interests. The authors declare none.

Supplemental Material. For supplemental material accompanying this article, visit https://doi.org/10.1017/aaq.2023.99.
Supplemental Table 1. Elemental data collected by LA-ICP-MS on Virginia copper artifacts.
Supplemental Table 2. Copper artifacts from the Abbyville Site (44HA65).
Supplemental Table 3. Copper artifacts found at Fort San Juan (31BK22).
Supplemental Table 4. Copper artifacts found at Fort Christanna (44BR3).
Supplemental Table 5. Copper artifacts from the Graham-White Site (44RN21).
Supplemental Table 6. Copper artifacts from the Hurt Power Plant Site (44PY144).
Supplemental Table 7. Copper artifacts found at the James Fort water well.
Supplemental Table 8. Copper artifacts from the Trigg Site (44MY3).
Supplemental Text 1. Archaeological Site Descriptions.

References Cited

- Anselmi, Lisa M. 2008. Native Peoples Use of Copper-Based Metals in NE North America: Contact Period Interactions. KS OmniScriptum, Bonn, Germany.
- Anselmi, Lisa M., Martha A. Latta, and Ronald G. V. Hancock. 1997. Instrumental Neutron Activation Analysis of Copper and Brass from the Auger Site (BDGW-3), Simcoe County, Ontario. *Northeast Anthropology* 53:47–59.
- Barber, Michael B., Michael F. Barber, and Christopher L. Bowen. 1998. The Phase III Excavations at the Hurt Power Plant Site (44PY144), Pittsylvania County, Virginia: A Protohistoric Village on the Middle Roanoke (Staunton) River. Preservation Technologies Inc., Salem, Virginia. Report on file at the Virginia Department of Historic Resources, Richmond.

Barber, Michael B., Todd N. Solberg, and Eugene B. Barfield. 1996. The Composition of Copper Recovered from Contact Native American Sites in the Lower Piedmont and Southern Ridge and Valley, Virginia. Virginia Journal of Science 47(1):9–18.

- Barbour, Phillip (editor). 1986. The Complete Works of Captain John Smith, 1580–1631, Vols. 1–3. University of North Carolina Press, Chapel Hill.
- Beck, Robin A., David G. Moore, and Christopher B. Rodning. 2006. Identifying Fort San Juan: A Sixteenth-Century Spanish Occupation at the Berry Site, North Carolina. *Southeastern Archaeology* 25(1):65–77.
- Beck, Robin A., Christopher B. Rodning, and David G. Moore (editors). 2016. Fort San Juan and the Limits of Empire: Colonialism and Household Practice at the Berry Site. University Press of Florida, Gainesville.
- Blanton, Dennis B., and Julia A. King (editors). 2004. Indian and European Contact in Context: The Mid-Atlantic Region. University Press of Florida, Gainesville.
- Blanton, Dennis. B., John R. Underwood, Courtney Burkett, David W. Lewes, and William H. Moore. 2005. Archaeological Evaluation of Eight Prehistoric-Native American Sites at Naval Weapons Station Yorktown, Virginia. Report submitted to the Atlantic Division, Naval Facilities Engineering Command, Norfolk, Virginia.
- Bradley, James W., and Terry S. Childs. 1991. Basque Earrings and Panther's Tails: The Form of Cross-Cultural Contact in Sixteenth Century Iroquoia. In *Metals in Society: Theory beyond Analysis*, edited by Robert M. Ehrenreich, pp. 7–77. MASCA Research Papers in Science and Archaeology 8(II). University of Pennsylvania Museum of Archaeology and Anthropology, Philadelphia.
- Deraisme, Aurelie, Laure Dussubieux, Gerard Frot, Christopher M. Stevenson, Amy Creech, and Yves Bienvenu. 2008. Copper-Based Artefacts from Virginian Sites: Microstructures and Compositions. *Historical Metallurgy* 42:39–49.
- Donehoo, George P. 1995. Indian Villages and Place Names in Pennsylvania. Gateway Press, Baltimore, Maryland.
- Dussubieux, Laure. 2007. LA-ICP-MS Analysis of Copper Alloy Artifacts. In Archaeological Chemistry: Analytical Technique and Archaeological Interpretation, edited by Michael D. Glascock, Robert J. Speakman, and Rachel S. Popelka-Filcoff, pp. 337–348. ACS Publication Series. American Chemical Society, Washington, DC.
- Dussubieux, Laure. 2019. Comparison of Different Sets of External Standards for the LA-ICP-MS Analysis of North American Copper Artifacts. *Journal of Archaeological Science: Reports* 24:1076–1082.
- Dussubieux, Laure, Aurelie Deraisme, Gerard Frot, Christopher M. Stevenson, Amy Creech, and Yves Bienvenu. 2008. LA-ICP-MS, SEM-EDS and EPMA Analysis of Eastern North American Copper-Based Artifacts: Impact of Corrosion and Heterogeneity on the Reliability of the LA-ICP-MS Compositional Results. Archaeometry 50:643–657.
- Ehrhardt, Kathleen L. 2005. European Metals in Native Hands: Rethinking Technological Change 1640–1683. University of Alabama Press, Tuscaloosa.
- Ehrhardt, Kathleen L. 2009. Copper Working Technologies, Contexts of Use, and Social Complexity in the Eastern Woodlands of Native North America. *Journal of World Prehistory* 22: 213–235.
- Erickson, Mark St. John. 2004. John Smith's Neighborhood: Unearthing a Tale of Early Commerce. *Chicago Tribune*, June 28. https://www.chicagotribune.com/dp-xpm-20040629-2004-06-29-0406290092-story.html, accessed May 15, 2022.
- Farrell, C. B. 2010. More Than Just a Pretty Picture: The Map Collection at the Library of Virginia. *Cartographic Perspectives* 65:59–62.

Fleming, Stuart J., and Charles P. Swann. 2000. Distinguishing between Native and Smelted Coppers Using PIXE Spectrometry: A Case History from Early Colonial America. *Nuclear Instruments and Methods in Physics Research* B161–163:709–713.

Gallivan, Martin. 2003. James River Chiefdoms: The Rise of Social Inequality in the Chesapeake. University of Nebraska Press, Lincoln.

- Gallivan, Martin. 2007. Powhatan's Werowocomoco: Constructing Place, Polity, and Personhood in the Chesapeake, CE 1200–CE 1609. *American Anthropologist* 109(1):85–100.
- Gallivan, Martin. 2011. The Archaeology of Native Societies in the Chesapeake: New Investigations and Interpretations. *Journal of Archaeological Research* 19(3):281–325.
- Gallivan, Martin. 2016. The Powhatan Landscape: An Archaeological History of the Algonquian Chesapeake. University Press of Florida, Gainesville.
- Goad, Sharon. 1979. Middle Woodland Exchange in the Prehistoric Southeastern United States. In Hopewell Archaeology: The Chillicothe Conference, edited by Naomi O. Greber and David S. Brose, pp. 239–246. Kent State University Press, Kent, Ohio.
- Goad, Sharon. 1980. Chemical Analysis of Native Copper Artifacts from the Southeastern United States. *Current Anthropology* 21(2):270–271.
- Goad, Sharon, and John E. Noakes. 1978. Prehistoric Copper Artifacts in the Eastern United States. In *Archaeological Chemistry II*, edited by Giles F. Carter, pp. 335–346. American Chemical Society, Washington, DC.
- Gratuze, Bernard. 1999. Obsidian Characterization by Laser Ablation ICP-MS and Its Application to Prehistoric Trade in the Mediterranean and the Near East: Sources and Distribution of Obsidian within the Aegean and Anatolia. *Journal of Archaeological Science* 26:869–881.

- Gunter-Bassett, Madeleine, Christopher M. Stevenson, and Laure Dussubieux. 2019. Re-Examining Trade Networks in Late Woodland Virginia (900–1600 CE): An LA-ICP-MS Analysis of Copper Artifacts. *Journal of Archaeological Science: Reports* 27:101967.
- Hancock, Ronald G. V., Laurence A. Pavlish, Ron M. Farquhar, R. Salloum, William A. Fox, and Graham C. Wilson. 1991. Distinguishing European Trade Copper and Northeastern North American Native Copper. *Archaeometry* 33:69–86.
- Hancock, Ronald G. V., Laurence A. Pavlish, William A. Fox, and Martha A. Latta. 1995. Chemical Analysis of Copper Alloy Trade Metal from a Post-Contact Huron Site in Ontario, Canada. *Archaeometry* 37:339–350.
- Hantman, Jeffrey L. 1990. Between Powhatan and Quirank: Reconstructing Monacan Culture and History in the Context of Jamestowne. *American Anthropologist* 92:676–690.
- Hantman, Jeffrey L. 2018. Monacan Millennium: A Collaborative Archaeology and History of a Virginia Indian People. University of Virginia Press, Charlottesville.
- Hariot, Thomas. 1588. A Brief and True Report of the New Found Land of Virginia. Zea E-Books in American Studies 4. Electronic document, https://digitalcommons.unl.edu/zeaamericanstudies/4, accessed July 26, 2023.
- Hariot, Thomas. 1972 [1590]. A Briefe and True Report of the New Found Land of Virginia: The Complete 1590 Theodor De Bry Edition. Introduction by Paul Hulton. Dover, New York.
- Hill, Mark A., Diana M. Greenlee, and Hector Neff. 2016. Assessing the Provenance of Poverty Point Copper through LA-ICP-MS Compositional Analysis. *Journal of Archaeological Science: Reports* 6:351–360.
- Hill, Mark A., Mark F. Seeman, Kevin C. Nolan, and Laure Dussubieux. 2018. An Empirical Evaluation of Copper Procurement and Distribution: Elemental Analysis of Scioto Valley Hopewell Copper. *Journal of Archaeological and Anthropological Sciences* 10:1193–1205.
- Hofstra, W. R., and R. D. Mitchell. 1993. Town and Country in Backcountry Virginia: Winchester and the Shenandoah Valley, 1730–1800. *Journal of Southern History* 59(4):619–646.
- Hudgins, Carter C. 2004. Old World Industries and New World Hope: The Industrial Role of Scrap Copper at Jamestowne. Journal of the Jamestowne Rediscovery Center 2. Electronic document, https://historicjamestowne.org/wp-content/uploads/ Old_World_Industries_and_New_World_Hope.pdf, accessed May 23, 2021.
- Hudgins, Carter C. 2005. Articles of Exchange or Ingredients of New World Metallurgy? Early American Studies 3:32-64.
- Hudgins, Carter C. 2006a. Elizabethan Industries in Jacobean Virginia? An Examination of the Industrial Origins and Metallurgical Functions of Scrap Copper at Early Jamestown (c. 1607–1610). PhD dissertation, Royal Holloway, University of London, London.
- Hudgins, Carter C. 2006b. An Interim Report Concerning the Chemical Analysis of Copper Base Artifacts Recovered from the Werowocomoco Site (44GL32). Report on file at the Department of Anthropology, College of William and Mary, Williamsburg, Virginia.
- Koch, Inge. 2013. Analysis of Multivariate and High-Dimensional Data. Cambridge University Press, Cambridge.
- Lattanzi, Gregory D. 2007. The Provenance of Pre-Contact Copper Artifacts: Social Complexity and Trade in the Delaware Valley. *Archaeology of Eastern North America* 35:125–137.
- Lattanzi, Gregory D. 2022. Archaeology, Copper, and Complexity in the Middle Atlantic Region. Lexington Books, Lanham, Maryland.
- Levine, Mary A. 1999. Native Copper in the Northeast: An Overview of Potential Sources Available to Indigenous Peoples. In *The Archaeological Northeast*, edited by Mary A. Levine, Kenneth E. Sassaman, and Michael S. Nassaney, pp. 183–199. Bergin and Garvey, Westport, Connecticut.
- Levine, Mary A. 2007a. Determining the Provenance of Native Copper Artifacts from Northeastern North America: Evidence from Instrumental Neutron Activation Analysis. *Journal of Archaeological Science* 34:572–587.
- Levine, Mary A. 2007b. Overcoming Disciplinary Solitude: The Archaeology and Geology of Native Copper in Eastern North America. *Geoarchaeology* 22:51–58.
- Mallios, Seth W. 1998. In the Hands of "Indian Givers": Exchange and Violence at Ajacan, Roanoke, and Jamestown. PhD dissertation, Department of Anthropology, University of Virginia, Charlottesville.
- Mallios, Seth. 2006. The Deadly Politics of Giving: Exchange and Violence at Ajacan, Roanoke, and Jamestowne. University of Alabama Press, Tuscaloosa.
- Mallios, Seth, and Shane Emmett. 2004. Demand, Supply, and Elasticity in the Copper Trade at Early Jamestowne. *Journal of the Jamestowne Rediscovery Center* 2. Electronic document, https://historicjamestowne.org/wp-content/uploads/Demand_Supply_ and_Elasticity_Copper_Trade.pdf, accessed May 21, 2021.
- Martin, Susan R. 1999. Wonderful Power: The Story of Ancient Copper Working in Lake Superior Basin. Wayne State University Press, Detroit, Michigan.
- Martinón-Torres, Marcos, and Thilo Rehren. 2007. Trials and Errors in Search of Mineral Wealth: Metallurgical Experiments in Early Colonial Jamestown Rittenhouse. *Journal of the American Scientific Instrument Enterprise* 21:82–97.
- Miller, Christopher L., and George R. Hammell. 1986. A New Perspective on Indian-White Contact. *Journal of American History* 73:299–327.
- Mouer, L. Daniel. 1983. A Review of the Archaeology and Ethnohistory of the Monacans. In *Piedmont Archaeology: Recent Research and Results*, edited by John M. Wittkofski and Lyle E. Browning, pp. 21–39. Archeological Society of Virginia, Richmond.
- Mouer, L. Daniel. 1991. The Archaic to Woodland Transition in the Piedmont and Coastal Plain Sections of the James River Valley, Virginia. PhD dissertation, Department of Anthropology, University of Pittsburgh, Pittsburgh, Pennsylvania.

- Mulholland, Susan C., and Mary H. Pulford. 2007. Trace-Element Analysis of Native Copper: The View from Northern Minnesota, USA. *Geoarchaeology* 22:67–84.
- Penney, David W. 1985. Continuities of Imagery and Symbolism in the Art of the Woodlands. In Ancient Art of the American Woodland Indians, edited by David S. Brose, James A. Brown, and David W. Penney, pp. 147–198. Harry N. Abrams, New York.
- Potter, Stephen R. 1989. Early English Effects on Virginia Algonquian Exchange and Tribute in the Tidewater Potomac. In *Powhatan's Mantle: Indians in the Colonial Southeast*, edited by Peter H. Wood, Gregory A. Waselkov, and M. Thomas Hatley, pp. 151–172. University of Nebraska Press, Lincoln.
- Potter, Stephen R. 1994. Commoners, Tribute, and Chiefs: The Development of Algonquian Culture in the Potomac Valley. University of Virginia Press, Charlottesville.
- Quinn, Colin P., Emily Walker, and Alice Wright. 2022. Late Woodland Settlement Ecology of the Appalachian Summit. Southeastern Archaeology 41(1):32–52.

Quinn, David B. 1977. North America from Earliest Discovery to First Settlement. Alfred Knopf, New York.

- Railey, Jimmy A. 1996. Woodland Cultivators. In Kentucky Archaeology, edited by R. Barry Lewis, pp. 79–126. University Press of Kentucky, Lexington.
- Rapp, George R., James Allert, and Vanda Vitali. 2000. Determining Geological Sources of Artifact Copper: Source Characterization Using Trace Element Patterns. University Press of America, New York.
- Rountree, Helen. 1989. The Powhatan Indians of Virginia: Their Traditional Culture. University of Oklahoma Press, Norman.
- Rountree, Helen, and E. Randolph Turner III. 2002. *Before and after Jamestown: Virginia's Powhatans and Their Predecessors*. University Press of Florida, Gainesville.
- Sanger, Matthew C., Mark A. Hill, Greggory D. Lattanzi, Brian D. Padgett, Clark S. Larsen, Brendon J. Culleton, Douglas J. Kennett, et al. 2018. Early Metal Use and Crematory Practices in the American Southeast. PNAS 115(33):E7672–E7679.
- Sanger, Matthew C., Brian D. Padgett, Clark S. Larsen, Mark A. Hill, Gregory D. Lattanzi, Carol E. Colaninno, Brendon J, Culleton, et al. 2019. Great Lakes Copper and Shared Mortuary Practices on the Atlantic Coast: Implications for Long-Distance Exchange during the Late Archaic. American Antiquity 84(4):591–609.
- Seeman, Mark F., Kevin C. Nolan, and Mark A. Hill. 2019. Copper as an Essential and Exotic Hopewell Metal. *Journal of* Archaeological Science: Reports 24:1095–1101.
- Smith, John. 1624. The Generall Historie of Virginia, New-England, and the Summer Isles: with the Names of the Adventurers, Planters, and Governors from their first beginning Ano: 1584 To this Present 1624. Printed by I. D. and I. H. for Michael Sparkes, London.
- Stevenson, Christopher M. 1976. Patterns on Old Copper Artifacts. Wisconsin Archeologist 57(2):138-140.
- Tietze Larson, Victoria. 2014. Surveying the Scene, Staking Claim: Thomas Jefferson, Traveler. Studies in Travel Writing 18(3):211-232.
- Turner, E. Randolph. 1985. Socio-Political Organization within the Powhatan Chiefdom and the Effects of European Contact, A.D. 1607–1646. In Cultures in Contact: The Impact of European Contacts on Native American Cultural Institutions, A.D. 1000, edited by William W. Fitzhugh, pp. 193–224. Smithsonian Institution, Washington, DC.
- Turner, E. Randolph. 2003. Werowocomoco: Ye Seate of Powhatan. Notes on Virginia 47:40-45.
- Veronesi, Umberto, Thilo Rehren, Beverly Straube, and Marcos Martinón-Torres. 2019. Testing the New World: Early Modern Chemistry and Mineral Prospection at Colonial Jamestown, 1607–1610. Archaeological and Anthropological Sciences 11:6851– 6864.
- Wells, John H. 2002. Abbyville: A Complex of Archaeological Sites in John H. Kerr Reservoir, Halifax County, Virginia. Archeological Society of Virginia, Richmond.

Cite this article: Stevenson, Christopher M., Madeleine Gunter-Bassett, and Laure Dussubieux. 2024. Examining the Seventeenth-Century Copper Trade: An Analysis of Smelted Copper from Sites in Virginia and North Carolina. *American Antiquity* **89**(1):119–132. https://doi.org/10.1017/aaq.2023.99.