Radiocarbon, Vol 65, Nr 3, 2023, p 771-788

© The Author(s), 2023. Published by Cambridge University Press for the Arizona Board of Regents on behalf of the University of Arizona. This is an Open Access article, distributed under the terms of the Creative Commons Attribution licence (http://creativecommons.org/licenses/by/4.0/), which permits unrestricted re-use, distribution and reproduction, provided the original article is properly cited.

REVISITING ARCHIVED RYE GRAINS DISCOVERED AT THE NEOLITHIC SITE CUNEŞTI (ROMANIA)

Mihaela Golea¹ • Ana García-Vázquez² • Cristina Mircea³ • Marin Cârciumaru⁴ • Gabriela Sava⁶ • Johannes Mueller⁵ • Wiebke Kirleis⁵ • Cătălin Lazăr²*

¹'Vasile Pârvan' Institute of Archaeology, the Romanian Academy, Bucharest, Romania

²Research Institute of the University of Bucharest (ICUB), University of Bucharest, Bucharest, Romania

³Babeş-Bolyai University, Cluj Napoca, Romania

⁴Valahia University of Târgoviște, Târgoviște, Romania

⁵Institute of Prehistoric and Protohistoric Archaeology, Kiel University, Kiel, Germany

⁶Horia Hulubei National Institute for R&D in Physics and Nuclear Engineering, Măgurele, Romania

ABSTRACT. Direct accelerator mass spectrometry (AMS) dating is crucial for a correct integration of plant remains in the (pre)history of crops, particularly for those that do not belong to the Neolithic package and are known to arrive in Europe much later. This paper reviews one of the earliest records of rye from Romania. The grains were discovered in the tell settlement of Cuneşti, which belongs to the Gumelnita communities (ca. 4600–3900 BC). In 1954, due to Danube flooding, a large portion of the south part of the tell collapsed, and between the burnt dwelling visible in the resulting profile, a large number of sherds from three typical Gumelnita pots were identified. According to the excavation's author, rye grains were found in association with those sherds, and it was assumed that a batch was stored in these Eneolithic vessels. Consequently, the rye was published as belonging to the Gumelnita period. Our reanalysis led to two radiocarbon (¹⁴C) dates, from two different laboratories, which indicate that the Cuneşti rye is not prehistoric but dates to the medieval period. To correct this error concerning this rye batch and the implications for European archaeology, we decided to republish these grains in an updated chronological framework. In addition, we performed stable isotope analyses on the charred grains, confirming they were cultivated on dry land, as well as a 3D morphometric investigation. Our research brings new and original data on rye cultures from the medieval period in southeastern Europe.

KEYWORDS: Balkans, ¹⁴C, 3D morphometric analysis, Middle Ages, rye, stable isotopes.

INTRODUCTION

Secale cereale L. (rye) in Europe is a secondary crop. Its wild progenitors originate from the eastern mountains of Turkey and northwestern part of Iran and Transcaucasia (Zohary 1971; Hillman 1978; Behre 1992; Zohary et al. 2012; Nesbitt 2002). Rye is a crop that can grow under difficult environmental conditions. It has a wide ecological amplitude, can cope with frost as well as with drought much better than other cereals (Miedaner 2014;66). It is considered that the introduction of rye in Europe happened unintentionally with the Neolithic spread of domestic hulled wheats as a weedy species. The rare earliest archaeobotanical finds in Europe date to LBK times and are interpreted as a (tolerated) weed. It was not until the Bronze Age and more specifically the Iron Age for rye to start to be a crop in its own right that was cultivated on a regular base in Europe. Only in the Roman Iron Age did it become a main crop, during the fourth and fifth centuries AD, especially northeast of the river Rhine (Behre 1992; Jones 2007; Zohary et al. 2012). Technological innovations like harvesting close to the ground and the invention of the mouldbord-plough (Behre 1992) as well as the inclusion of rye into Mediterranean bread-baking techniques during the Roman period (Sigaut 2014:110) triggered the full-fledged cultivation of rye. It eventually developed to become one of the main crops in many parts of Europe during the Middle Ages (e.g., Behre 1992; Rösch 1998; Jones 2007; Grabowski 2011; Reuter 2020) and it is argued to have

^{*}Corresponding author. Email: catalin.lazar@icub.unibuc.ro

emerged as a crop independently at different times and places (Hillman 1978; Behre 1992). The specificities of the genetic differences between the wild ancestor and the domesticated species of rye have been analyzed thoroughly elsewhere (Behre 1992; Zohary et al. 2012; Hagenblad et al. 2016; Skuza et al. 2019; Filatova et al. 2021; Rabanus-Wallace et al. 2021).

The earliest rye discoveries in Europe, in the form of grains were made in Germany, Austria (Ladenbauer-Orel 1953; Piening 1982; Kreuz 1990), and Hungary (Gyulai 2014) and date to the Neolithic period. The Bronze Age is better represented, with rye finds from Germany (Effenberger 2018; Hopf and Blankenhorn 1987), Hungary (Gyulai 2014), UK (Barclay and Fairweather 1984; Greig 1991), and eastern Europe (Wasylikowa et al. 1991). From the Iron Age, rye is considered to be cultivated. Supporting evidence are the discoveries from Austria (Werneck 1954), Poland (Wasylikowa et al. 1991), Germany (Körber-Grohne and Piening 1979; Rösch 1998) etc. By the medieval period, after 1000 AD, rye had become one of the most important crops, especially for central and northern Europe (Behre 1992; Rösch 1998; Grabowski 2011; Gyulai 2014; Grikpėdis and Motuzaite Matuzevičiūtė 2016; Filatova et al. 2021), and its cultivation parallels specific agrarian techniques like crop rotation or eternal rye cultivation. Monoculture of rye in Germany included the cultivation of rye for up to 20 years in a row, manured by *plaggen* soils, but without fallow or rotation, a practice that is known as eternal cultivation of rye (Ewiger Roggenbau in German). It was realized in particular on the poor morainic soils in NW Germany through the so-called *Plaggenwirtschaft*, a technique where earthen sods are extracted from heathlands, enriched with nitrogen and phosphates in cattle stables and in the following year brought as manure on the arable fields for rve cultivation. This technique led to heavy devastation and soil erosion where sods were extracted and the establishment of so-called Eschböden where the sods were accumulated (Behre 2000).

In Romania, rye is relatively well documented starting as a possible weed most probably associated with hulled wheat in the Neolithic and becomes a main crop in the Middle Ages, with a different ratio in the plant economy used by different human communities. The discoveries of rye at Văleni and Mănăstioara sites assigned to the final stages of the Neolithic period (also known as Eneolithic, Copper Age or Chalcolithic) are curious due to the high quantities found (Table 1). At Văleni, rye was found in two samples mixed with common wheat (*Triticum aestivum*), emmer (*Triticum dicoccum*), barley (*Hordeum vulgare*) (Cârciumaru 1996), and at Mănăstioara, rye is the dominant species (Monah 2007).

In comparison to the rest of the Balkan Peninsula, the cultivation of rye is of interest due to its high proportions, compared to other cereal grains in the Early Medieval Period. These values could be linked to the migrations and poor conditions of living in the northern Balkan area (Reuter 2020).

This paper focuses on the rye deposit from Cunești site in Romania, assigned to the final stage of the Neolithic–Eneolithic (Anghelescu 1955; Comșa 2001). It was discovered in 1954 and is considered one of the oldest rye discoveries in Romania (Cârciumaru 1996:169). After more than 50 years, this material has been reanalyzed. Our approach included archaeobotanical re-evaluation, stable isotopic analysis, 3D morphometric analysis, and radiocarbon (¹⁴C) dating.

Site	Period	Quantity	Reference
Lumea Nouă	Eneolithic	1	Ciută 2009:85
Hârșova-tell	Eneolithic	1	Monah 2007
Mănăstioarea-Cetățuia	Eneolithic	760	Monah 2007
Văleni	Eneolithic	101	Cârciumaru 1996:125
Oarța de Sus	Bronze Age	29	Cârciumaru 1996:93
Cheile Turzii-Peștera Ungurească	Bronze Age	1	Ciută 2009:102
Cândești	Bronze Age/Iron Age	972	Cârciumaru 1996:70
Popești	Iron Age	1088	Cârciumaru 1983
Piatra Craivii	Iron Age	54500	Ciută, 2009:106
Căpâlna	Iron Age	100,000	Ciută 2009:108
Grădiștea Muncelului	Iron Age	<515	Cârciumaru 1996:80-82
Grădiștea	Iron Age	37	Cârciumaru 1996:79
Cârcea	Antiquity	18	Cârciumaru 1996:71
Alba Iulia	Antiquity	6	Cârciumaru1996:61
Histria	Antiquity	17483	Cârciumaru 1996:85
Murighiol	Antiquity	58	Cârciumaru 1996:92
Roșiești	Late Antiquity	533	Cârciumaru, Dincă 2000
Sucidava-Celei	Late Antiquity	<1000	Cârciumaru 1996:118
Dinogeția	Middle Age	<71	Cârciumaru, Dincă 2000
Oradea-Salca	Middle Age	71	Cârciumaru, Dincă 2000

Table 1 Some examples of rye finds in Romania, along with rye quantity, and their chronological distribution.

MATERIALS AND METHODS

The Site

The site is a tell-type settlement (Măgura Cuneşti), located on the gentle slope of the Danube terrace, on the bank of the Belicîne gorge, at the southern limit of Cuneşti village, Romania, ca. 10 km north of the Danube (Figure 1). It was investigated in the 1930s and the 1980s, and the stratigraphy had approximately 4 m height, with 11 occupational levels that belong to the Gumelnita culture, A2 and B1 phases (ca. 4500–4000 cal. BC). The top levels of the tell settlement were affected by a late feudal necropolis (Comşa 2001; Ştefan 2011; Lazăr et al. 2013), which also is disturbed by the current cemetery of Cuneşti village (only the western edge). Before the damming of the Danube (in the 1970s), the mound was frequently flooded and eroded. The damming works, completed by 1980, led to the destruction of a significant part of the southern part of the tell site (Culică 1973; Comşa 2001).

Flooding in the spring of 1954 occurred when the Danube over spilled in the lower plain area and reached the village of Cuneşti. A large portion of the southern part of the tell collapsed, but this event made a burnt dwelling visible. In this feature, a large quantity of sherds was found and collected, as well as several complete pots (n=3). According to the excavation's author, the charred grains were found in three large pots, each of 60 L volume, which is typical for Gumelnita communities (Anghelescu 1955; Comşa 2001).

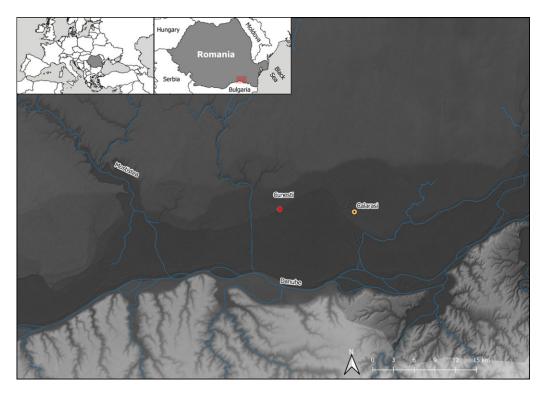


Figure 1 Geographical location of the Cunești site.

Archaeobotanical Samples

The archaeobotanical batch from Cuneşti contains more than 1000 grains of charred rye (Figure 2), without any other associated seeds or fruits.

Morphometric Analysis

The morphometric analysis was conducted on 10 charred caryopses, analyzed using a binocular magnifier (Olympus Stereo Zoom Binocular Microscope, Olympus Corporation, Tokyo, Japan) at Babeş-Bolyai University in Cluj-Napoca (Romania). The standard morphological analysis was based on the shapes of the dorsal, ventral, lateral, and cross-section views, the position and shape of the embryo on the dorsal face, and the hilum on the ventral face (Figure 2). The length (L), breadth (B), and height (H) of the caryopses were measured using the stereomicroscope. The average, median, and variance were determined following Jacomet (2006).

Radiocarbon Dating

From the identified rye grains from Cuneşti, 4 were selected for radiocarbon analysis: 1 was sent to RoAMS Laboratory of Applied Nuclear Physics Department (Măgurele, Romania), and 3 to the Leibniz Laboratory for Radiometric Dating and Stable Isotope Research (Kiel, Germany). The Kiel lab produced the date on a combination of 2 grains. Radiocarbon dates were calibrated using the R package oxcAAR (Martin et al. 2021) with the calibration curve from Reimer et al. (2020).




Figure 2 (A) Secale cereal grains from Cuneşti site (scale bar = 1 cm). (B) 3D plotting of the length, breadth, and height of the 10 analyzed rye caryopses.

Stable Isotopes

Eight charred grains were selected for stable isotope analysis (δ^{13} C and δ^{15} N). From these samples, one was selected (C-1) to check for external contamination of the grains following Vaiglova et al. (2014). C-1 was crushed and analyzed by Fourier transform infrared spectroscopy with attenuated total reflection (FTIR-ATR) using a Vector 22 from Bruker from the Unit of Molecular Spectroscopy (UEM) of the Services of Support to Research (SAI) of the University of A Coruña (UDC). The sample was measured once, and the background was subtracted, and a baseline correction was carried out using the software OPUS. The spectrum was normalized. To test for contamination the following peaks were observed: 870 and 720 for carbonates; 3300, 1450, and 1085 for nitrates and 3690, 1080, and 1010 for humic acids.

As no peaks were detected at those wavelengths, the grains were subjected directly to isotoperatio mass spectrometry (IRMS). The IRMS analyses were carried out in the Unit of Instrumental Techniques of Analysis (UTIA) of the SAI of the UDC. The samples were combusted and analyzed directly at the DeltaV Advantage (ThermoScientific) coupled with an interphase ConfloIV to an elemental analyzer Flash IRMS EA IsoLink CNS (Thermo Scientific), with an analytical reproducibility greater than 0.2‰ for carbon and greater than 0.2‰ for nitrogen. Stable carbon and nitrogen isotope compositions were calibrated relative to VPDB and AIR.

As secondary standards the following standards were employed: USGS 40 (-4.52‰), USGS41a (+47.55‰), IAEA-N-1 (+0.4‰), IAEA-N-2 (+20.3‰) and USGS-25 (-30.4‰) for δ^{15} N, and USGS 40 (-26.39‰), USGS41a (+36.55‰) NBS 22 (-30.031‰), IAEA-CH-6 (-10.449‰) and USGS 24 (-16.049‰) for δ^{13} C. To test the precision (standard deviation) acetanilide was employed as the internal standard, resulting in ± 0.15‰ (n=10). Quantifications of each sample were done by duplicate. The results are presented under the delta (δ) notation, which reflects the proportion between both isotopes in the sample concerning the proportion in an international standard (Vienna PeeDee Belemnite (VPDB) for carbon and atmospheric air (AIR) for nitrogen), as shown in the following equation: δX (‰) = (R_{sample}/R_{standard})-1*1000, where X is the heavier isotope and R is the ¹⁵N/¹⁴N or ¹³C/¹²C ratio.

To check if the grains show diagenetic alteration, the correlation of δ^{13} C vs. C:N, δ^{13} C vs. %C, δ^{15} N vs. C:N and δ^{15} N vs. %N, have been checked as suggested in Vaiglova et al. (2022). To analyze how these plants were cultivated, we used δ^{15} N and the carbon isotope discrimination (Δ^{13} C), which are related to the amount of manure (Fraser et al. 2013) and water availability during the period of growth (Farquhar et al. 1982, 1989; Araus et al. 1997) respectively. Δ^{13} C is calculated with this equation from Farquhar et al. (1982): Δ^{13} C (‰) = [(δ^{13} C_{air} – δ^{13} C_p)/(1+ δ^{13} C_p)]*1000, where δ^{13} C_{air} of the seed radiocarbon date are -6.4‰ (data from the CU-INSTAAR/NOAA-CMDL database http://web.udl.es/usuaris/x3845331/AIRCO2_LOESS. xls) (Ferrio et al. 2005), and δ^{13} C_p is the plant carbon isotope composition.

As the studies on stable isotopes of archaeological rye are scarce, we could compare our results with those from Hamerow et al. (2020) (England, late 9th–mid 12th AD) and Treasure (2020) (East Iberia, 10th–12th AD). Statistical calculations and plots were made using Past 4.05 (Hammer et al. 2001). Plots were edited with Adobe Illustrator CS3.

RESULTS

Grain Measurements

The obtained values for length, breadth, and height (Figure 2 and Table 2) fit into the ranges previously described in the literature for *Secale cereale* archaeological caryopses. The variance in the length shows the typical traits of a secondary crop (Jacomet 2006; Westling and Jensen 2020).

Radiocarbon Dates

RoAMS-5110.1 yielded a date of 683 ± 24 BP, which calibrated (2 σ) is 1276–1314 AD (63.44%) and 1361–1388 AD (32.01%), so between the 13th and 14th centuries AD. On the other hand, KIA-56767 produced a date of 973 ± 23 BP, which calibrated (2 σ) is 1022–1054 AD (28.31%) to 1076–1158 AD (67.14%), so 11th and 12th centuries AD. Both ¹⁴C dates (Table 3 and Figure 3) indicate that those rye grains are not from the Neolithic period, but from the Middle Age, and that aligns this material with the expansion of rye as the main crop in Europe (Behre 1992; Filatova et al. 2021) during this period of time.

Rye caryopses	Length (mm)	Breadth (mm)	Height (mm)
1	× /	· · /	
I	6	2.1	2
2	5.5	2	1.5
3	4.7	2	1.9
4	4.8	1.9	2.1
5	5.8	1.9	1.75
6	5.4	2	1.6
7	5.9	2	2.1
8	4.3	1.9	1.9
9	6	2.1	1.8
10	5.7	1.9	2
Average	5.41	1.98	1.865
Median	5.6	2	1.9
Variance	0.33	0.01	0.04

Table 2 Average, median, and variance of measurements on the 10 analyzed rye caryopses.

Stable Isotopes

Isotopic results are shown in Table 4 with the correction for charred plants suggested by Nitsch et al. (2015) of +0.31% for δ^{15} N and -0.11% for δ^{13} C. The average values of this rye grains are 8.7‰ (± 1.0) for δ^{15} N, -21.3% (± 1.3) for δ^{13} C, 14.2 (± 2.8) for atomic C:N, and 15.2 (± 1.3) for Δ^{13} C.

DISCUSSION

Archaeological "Context": the Err of "Intuitive" Chronology

Invariably, the archaeological context is the key to achieving higher accuracy of resulted data regardless of the sample or investigation type, including radiocarbon. This case from Cuneşti proves the veracity of this assertion. According to the research author (Anghelescu 1955), the great floods of the spring of 1954 required the museum team to supervise the district sites, especially those in the Danube valley, which were exposed to the destruction. On March 12, 1954, when the flooding reached the base of the Cuneşti tell settlement, some burnt levels, hearth, and wall fragments were observed in the mound center. The rescue operations were performed in challenging conditions (working in the water, ice, and low temperatures) in order to recover the artifacts and ecofacts in the time available.

Consequently, considering how the rescue excavation at Cuneşti was carried out, it is not difficult to explain how the medieval seeds were mixed among the Neolithic ceramics and to assume that the rye batch was stored in Gumelnita vessels. Specific post-depositional processes, especially the great floods, played a significant role in the movement of the grains between different layers. In addition, the accidental nature of the discovery could also explain the two different ¹⁴C ages obtained for this batch (see the section "Reconsidering the Chronology of Rye in Romania").

Lab ID	¹⁴ C yr BP	$\delta^{13}C_{\%0}$	1σ	2σ	3σ
RoAMS-5110.1	683 ± 24	-40.7	1282–1302 AD (51.87%) 1370–1378 AD (16.4%)	1276–1314 AD 63.44%) 1361–1388 AD (32.01%)	1270–1325 AD (66.11%) 1354–1394 AD (33.62%)
KIA-56767	973 ± 23	-18.7	1028–1047 AD (21.95%) 1084–1126 AD (40.22%) 1141–1148 AD (6.09%)	1022–1054 AD (28.31%) 1076–1158 AD (67.14%)	994–1006 AD (0.81%) 1016–1162 AD (98.92%)

Table 3 ${}^{14}C$ dates obtained on rye grains from Cuneşti site. $\delta^{13}C$ was measured on the AMS.

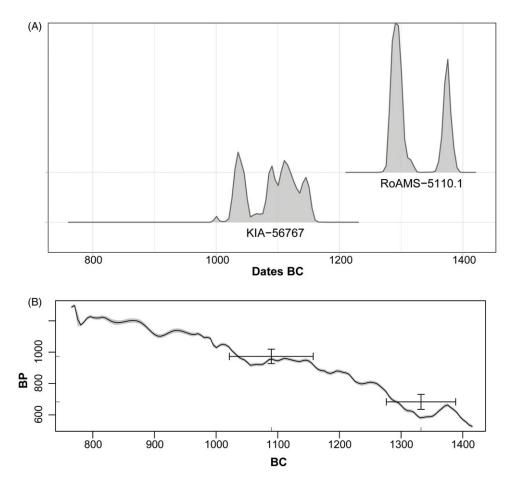


Figure 3 (A) Calibrated dates. (B) Dates plotted in the calibration curve.

Radiocarbon Dating: Clarifying the Chronology

The KIA-56767 measurement had a δ^{13} C of -18.7‰, and RoAMS-5110.1 of -40.7‰. Although, apparently, we must consider with caution the dating of RoAMS-5110.1 because it is outside the δ^{13} C range of C3 plants (-34‰ to -22‰ (O'Leary 1995), the value reported by the RoAMS lab is correct. This $\delta^{13}C$ data obtained on the AMS was used for ¹⁴C age correction. Moreover, the higher negative value of the RoAMS 5110.1 sample (-40.7%) is explained by the beam fractionation in the High Voltage 1 MV AMS system and during the graphite generation in AGE3 system. On the other hand, the rye grain used as sample for ¹⁴C dating could have suffered from an unidentified process which caused a depletion of the heavy isotopes of carbon. One possible explanation is that the decomposition of the tissue by methanogenic bacteria (Schenk et al. 2021) may have occurred in an anaerobic environment, such as during flooding or due to the preservation of the sample itself. Also, the decomposition process could alter the ¹⁴C composition by adding younger carbon. Notwithstanding, we consider both radiocarbon dates reliable. The ¹⁴C age differences between KIA-56767 and RoAMS-5110.1 are the result of the archaeological context explained in the sections "Archaeological 'Context': the Err of 'Intuitive' Chronology" and "Reconsidering the Chronology of Rye in Romania".

Lab ID	% N	$\delta^{15}N_{AIR}$ (‰)	% C	δ ¹³ C _{VPDV} (‰)	C:N	$\Delta^{13}C$
C-1	4.1	7.3	51.0	-20.3	14.4	14.1
C-2	5.6	8.2	51.9	-19.6	10.8	13.4
C-3	5.3	8.5	52.8	-19.8	11.7	13.7
C-4	4.6	10.4	53.9	-21.9	13.6	15.8
C-5	3.5	9.6	52.1	-23.3	17.3	17.2
C-6	3.1	7.9	52.5	-21.2	19.7	15.1
C-7	4.9	9.6	52.5	-22.9	12.5	16.9
C-8	4.6	8.3	53.1	-21.2	13.6	15.0
Mean	4.5	8.7	51.0	-21.3	14.2	15.2
SD.	0.8	1.0	51.9	1.3	2.8	1.3
Max.	5.6	10.4	52.8	-19.6	19.7	17.2
Min.	3.1	7.3	53.9	-23.3	10.8	13.4

Table 4 Stable isotope results of rye grains from Cuneşti. $\delta^{15}N$ and $\delta^{13}C$ are corrected following Nitsch et al. (2015).

Reliability of the Isotopic Results

The correlation of δ^{13} C vs. C:N, δ^{13} C vs. %C, δ^{15} N vs. C:N and δ^{15} N vs. %N have been checked (Figure 4). The relation between the different parameters of the isotopic results shows no correlation, which indicates that the isotopic values do not change with %N, %C, or C:N, pointing to the preservation of these grains being good.

Cultivation Conditions of the Cunesti Rye

To graphically compare our results with other published data, we represented our values in a bivariate plot together with rye data from the British Isles (Hamerow et al. 2020) (Figure 4). Due to the scarcity of rye isotopic studies, it was not possible to compare with a more similar environment. In Figure 5A, the rye from Cuneşti is divided into two groups: group 1 with higher δ^{15} N and lower δ^{13} C (C-4, C-5, and C-7), and group 2 with lower δ^{15} N and less negative δ^{13} C (C-1, C-2, C3, C-6, and C-8). Group 1 is similar to English rye, but with a slightly higher δ^{15} N, and group 2 has more positive δ^{13} C values.

Figure 5B represents the conditions when the plants grew. Our δ^{15} N values suggest that the rye from Cuneşti was cultivated in fields with a high amount of manure, following the classification from Fraser et al. (2013), and that it was higher for group 1 than group 2. Δ^{13} C shows higher water availability for group 1 than group 2. There are no established thresholds for the amount of watering in rye, as exist for wheat, barley and pulses (Araus et al. 1997; Wallace et al. 2013). In the experiment of Kottmann et al. (2014) with modern rye, the authors found that the average Δ^{13} C of the crops subject to severe drought was 17.1, of mild drought was 19.2, and for well-watered crops, 21.3. Except for C-5 which is 17.2, all of our values are lower than 17.1. The rye data from the East of the Iberian Peninsula (10th–12th) (n: 10; 15.7 ± 1.1; range: 17.8–13.6) (Treasure 2020) and England (n: 13; 16.5 ± 0.5; range: 17.7–15.7) (Hamerow et al. 2020) indicate that this cereal was cultivated in dryland farming during this time, as expected. While both groups 1 and 2 show that they grew in dryland, group 1 received more manure and water. This could be due to the previous status of the fields more than different management. We can suggest that these grains come from at least two different fields, one more fertilized and irrigated than the other, or from different areas of

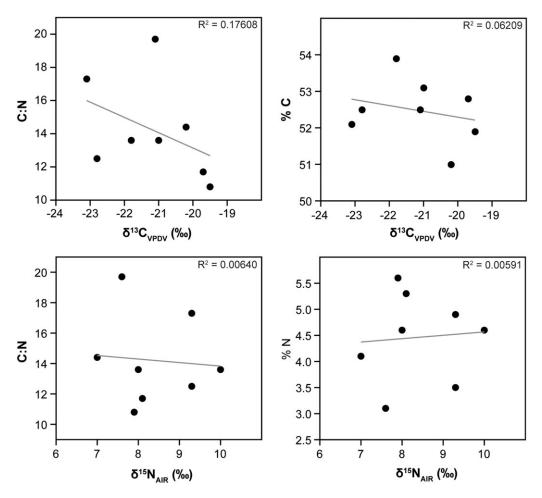


Figure 4 Correlations between the different isotopic parameters.

the same field with different conditions. These grains were found in two pits, which indicate they were part of some kind of reserve or storage, which makes sense if the grains come from different harvest fields.

The KIA-56767 dating of the rye from Cuneşti falls into the Medieval Climate Anomaly (MCA) (950–1250 AD), a period characterized by warmer climate conditions (Mann et al. 2009). In Romania, there were gradually wetter conditions between 950 and 1150 AD (Feurdean et al. 2015), with warmer winters and summer temperatures similar to the present (Landrum et al. 2013). After the MCA period, the climate became dry until the 18th century (Feurdean et al. 2015), which includes the period in which RoAMS-5110.1 is dated.

Local conditions could explain why the archaeological rye shows smaller Δ^{13} C values than in the modern experiment from Kottmann et al. (2014). East Iberian and Cuneşti ryes are from areas with less precipitation than the British Isles (Wibig 1999), so the differences in Δ^{13} C could

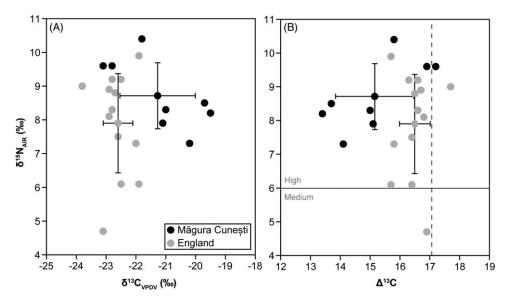


Figure 5 (A) Bivariate plot of δ^{13} C vs. δ^{15} N and the mean and standard deviation of rye grains from Cuneşti site and data from England from Hamerow et al. (2020). (B) δ^{15} N and Δ^{13} C from the same data. Gray continuous line indicates the limit between medium and high manure contribution. Gray dashed line represents the mean of rye crops subject to severe drought in the experiment of Kottmann et al. (2014).

just be related to the influence of the Atlantic Ocean more than a different management of the rye.

Reconsidering the Chronology of Rye in Romania

The accidental nature of the rye discovery from Cunești explains the ¹⁴C age differences, as stated in the section "Archaeological 'Context': the Err of 'Intuitive' Chronology". Moreover, this archaeological situation indicates the existence of at least two medieval features (probably pits) for storing rye with two different dates. This means that the archaeobotanical discovery from Cunești must be reconsidered as coming from at least two batches from historical periods placed a few hundred years apart. On that basis, our interpretative scenario regarding the Cunești case follows this model:

- In the proximity of the Neolithic mound, 400 m east of the tell settlement, an early medieval settlement contemporary with our rye grains was documented. The medieval settlement was identified in the erosion caused by the floods in the Danube terrace in 1954, during the same archaeological rescue works (Anghelescu 1955). This medieval site has never been archaeologically investigated. The numerous floods of the Danube and the creation of the system of dams during the communist period have led to drastic changes in the configuration of the landscape. The medieval site is now completely destroyed.
- In the Middle Age, in the south of Romania, cereals were stored in supply pits, usually dug in high places located in areas above risk of flooding. In the case of Cunești, the Neolithic tell was a mound and the highest point in the zone.

- Storing grains over the winter in the medieval period did not involve depositing the seeds in pots (as in antiquity or other eras) but in burnt pits. These features were not recorded directly by the archaeologists who recovered the materials in 1954 during the Danube floods. On the other hand, the "burnt pieces of the earth" identified in the area where the carbonized rye also appeared, as Anghelescu (1955) notes, represent possible evidence for our scenario. Taking into account the fact that rye grains were found in the vicinity of the hearth of a "burnt pit-house, where the shapes of vessels could be seen in situ under the broken adobe walls" (Anghelescu 1955:311), we consider that the confusion could easily have been made by anyone, in the difficult conditions of archaeological research.
- We explain the presence of rye seeds in association with Neolithic ceramics based on postdepositional processes. The base of the medieval pits where the grains were stored touched the Neolithic levels, and the "sliding" of the rye vertically is natural. As it was a rescue operation of some archaeological materials from a great flood rather than an archaeological excavation, the Cunești situation can be accepted, but conveys an important lesson.
- The difference in the ¹⁴C data obtained in the two laboratories (Magurele and Kiel) shows that the grains come from at least two medieval features, which are not contemporary but are both dated in the Middle Ages, on the same horizon as the nearby early medieval settlement.
- Therefore, the early medieval settlement 400 m from the tell site functioned for several hundred years, and the people there used the Neolithic mound as a winter storage area for cereals because it was the highest non-flooding point in the area. The tell was about 5–6 m higher than the area of the early medieval settlement, based on analysis of the Romanian Artillery Firing Plans (1915–1959, 1:20.000) dated before the 1970s, when the process of damming the Danube at Cuneşti was carried out, which affected the entire landscape.

Regarding the other Romanian finds of rye so far dated to the Eneolithic through archaeological contextualisation, these remains are suspicious for not belonging to the period in question due to the sparsity of cultivated rye findings elsewhere in the Fertile Crescent and Europe. For instance, the rye from Văleni (Cârciumaru 1996) was found in two samples, each with common wheat as the predominant species but with broomcorn millet (Panicum miliaceum) and corn cockle (Agrostemma githago) in each. Other documented species in these batches are white mustard (Sinapis alba) and gold-of-pleasure (Camelina sativa). At Mănăstioara, the predominant species found was rye, but mixed with wheat, barley and also corn-cockle (Monah 2007). Following the big dating programme on ancient millet grains (Filipović et al. 2020) it is known that the spread of millet to Europe happened only in the 2nd half of the 2nd mill. BC. The occurrence of millet, together with gold-of-pleasure, a typical Iron Age crop, first cultivated in Europe in the 2nd millennium BC (Zohary et al. 2012; Effenberger 2018; Brock et al. 2022) and corn cockle growing as weed species in arable fields since Bronze Age and being a prominent weed of medieval and early modern times winter crops, at least for Văleni suggests a date much younger than Eneolithic for the plant remains, more likely from the range of Bronze Age to medieval or early modern times.

This sporadic documentation of rye in the Eneolithic (Gumelnița and Cucuteni sites) has been viewed with caution since the time of the first archaeobotanical analyses of these batches

(Cârciumaru 1996) because such an early appearance of this species is not supported by the continuation of its cultivation in the historical stages immediately following, as would be expected. For instance, the appearance of rye in the northern Balkans Bronze Age was only recorded at a few sites (Table 1). With that in mind, we must question the discoveries of rye from Neolithic contexts, especially in the absence of direct ¹⁴C dating on the plant remains (Cârciumaru 1996:168–169).

CONCLUSIONS

This paper presents a re-evaluation of charred plant remains archived in a museum collection. Cereal caryopses represent the most direct evidence of past human activity related to crop cultivation. These materials are thus of high value for reconstructing the history of the domestication process. However, archived material from long-ago excavations often come along with specific research biographies. Thus, sometimes remains were mistakenly confirmed as domestic crops, erroneously identified as certain species, or incorrectly ascribed to a specific archaeological period (e.g., Grikpedis et al. 2018). In general, understanding the complex stratigraphies of multi-period sites and the archaeological deposits' formation is challenging to be critically assessed (Schiffer 1987). This sometimes is hampered by sparse documentation of the circumstances of artifact and ecofact recovery making bias difficult to track. For the rye example from the multi-period site of Cunesti, we could show that the rescue "excavation" during a flood event hindered the ascription to the correct (pre)historical time since the archaeological contextualisation was hardly possible and adequate documentation difficult. The current situation proves that discoveries of archaeological grains without radiocarbon dates are insufficient to infer past human activity. In particular, tiny, charred plant remains are prone to move through stratigraphic sequences through root channels, affected by bioturbation or of past and/or modern human activities like burning, tilling or digging (e.g., Motuzaite Matuzeviciute et al. 2013). Millet is an excellent example of how direct dating has enabled an improved interpretation of the use of crops in (pre)history. Based on direct AMS dating, the existence of "Neolithic" millet grains in Europe could be excluded. A coherent chronological localisation of the distribution of millet in Europe is now assured, falling into the second millennium BC (Filipović et al. 2020). The case of rye from Cunești touches on the earliest stages of agriculture in the region. Its appearance in the Eneolithic did not correspond to expectations or knowledge about its domestication history (Zohary et al. 2012). Direct AMS dating now shows that the history of rye domestication does not have to be rewritten, and investigated charred grains belong to the Middle Ages according to the current state of research.

The resulting ¹⁴C dates (11th–12th/13th–14th centuries AD) revealed that the investigated rye grains come, in fact, from at least two features (so minimum two batches). Considering this situation, we will target new radiocarbon dates on this rye discovery in the future to clarify the archaeological entanglements.

In this historical period rye was one of the most important main crops in Europe due to its high tolerance to drought and cold that this species has alongside its ability to grow in conditions that are not suitable for wheat cultivation (Gyulai 2014). However, the differences between the two ¹⁴C dates confirm this at least for the Early Middle Ages in southern Romania. Moreover, the resemblance of our isotopic data with those from other parts of Europe with an analogous chronology suggests that rye was possibly managed in a similar way. It was cultivated in

dryland and taking advantage of the fact that the fields had been fertilized for the cultivation of other cereals in previous years.

Last but not least, the current study represents an initial step to eliminate rye as a specific Eneolithic plant species in Europe. To further this intention, in the near future, we will also revisit the rye batches from Mănăstioarea and Văleni (Table 1), thus far considered to belong to the Cucuteni communities.

ACKNOWLEDGMENTS

Thanks to Aurora Grandal d'Anglade for the access to the laboratory of Molecular Paleontology of the University Institute of Geology (IUX) of the University of A Coruña (Spain). Many thanks also to Tiberiu Sava (Horia Hulubei National Institute for R&D in Physics and Nuclear Engineering, Romania) for clarification about δ^{13} C value reported by RoAMS lab, Cristina Covataru (ICUB, Romania) for support with old maps, and Steve Mills (Cardiff University, UK) for proofing the text.

FUNDING

The work of the University of Bucharest and Horia Hulubei National Institute for R&D in Physics and Nuclear Engineering teams (Romania) were supported by two grants from the UEFISCDI and Ministry of Research, Innovation, and Digitization, contract number 351PED/2020 (CALIB-RO) and 41PFE/2021 (ACCENT), within PNCDI III. The Kiel University team was supported by the Deutsche Forschungsgemeinschaft (German Research Foundation) within the programs CRC 1266 "Scales of Transformations in Prehistoric and Archaic Societies" (project number 2901391021—SFB1266) and the EXC 2150 ROOTS "Social, Environmental, and Cultural Connectivity in Past Societies" (project number 390870439). A. García-Vázquez was supported by a Research Fellowship for Visiting Professors within the Research Institute of the University of Bucharest (ICUB) under the project "Multi-isotopic approach to the life at the Gumelnița site" (515/10.01.2022).

REFERENCES

- Anghelescu, N. 1955. Cercetări şi descoperiri arheologice în raioanele Călăraşi şi Slobozia. Studii şi Cercetări de Istorie Veche VI(1–2):311– 328.
- Araus JL, Febrero A, Buxo R, Camalich MD, Martin D, Molina F, Rodriguez-Ariza MO, Romagosa I. 1997. Changes in carbon isotope discrimination in grain cereals from different regions of the western Mediterranean Basin during the past seven millennia. Palaeoenvironmental evidence of a differential change in aridity during the late Holocene. Global Change Biology 3:107–118. doi: 10.1046/j.1365-2486.1997.00056.x.
- Barclay GJ, Fairweather AD. 1984. Rye and ergot in the Scottish later Bronze Age. Antiquity 58:126. doi: 10.1017/S0003598X00101796.
- Behre K-E. 1992. The history of rye cultivation in Europe. Vegetation History and Archaeobotany 1(3):141–156. https://www.jstor.org/stable/ 23416112.

- Behre K-E. 2000. Frühe Ackersysteme, Düngermethoden und die Entstehung der nordwestdeutschen Heiden. Archäologisches Korrepondenzblatt 30:135–151.
- Brock JR, Ritchey MM, Olsen KM. 2022. Molecular and archaeological evidence on the geographical origin of domestication for Camelina sativa. American Journal of Botany 109:1177–1190. doi: 10.1002/ajb2.16027.
- Cârciumaru M. 1983. Considerații paleoetnobotanice și contribuții la agricultura geto-dacilor. Thraco-Dacica IV(2):126–134.
- Cârciumaru M. 1996. Paleoethnobotanica. Iași: Minerva, Glasul Bucovinei Press. doi: 10.13140/ 2.1.4129.5682
- Cârciumaru M, Dincă R. 2000. Studiul botanic al unor semințe carbonizate din câteva așezări arheologice aparținând evului mediu. Cercetări Arheologice XI(2): 589–598. doi: 10.46535/ca. 11.27.

- Ciută B. 2009. Cultivarea plantelor în pre- și protoistoria bazinului intracarpatic din România: analize statistice și spațiale efectuate asupra macroresturilor vegetale. Alba Iulia: Altip.
- Comşa E. 2001. Aşezarea gumelniţeană "Măgura Cuneştilor". Materiale şi Cercetări Arheologice S.N. 1:7–40. https://www.persee.fr/doc/mcarh_ 1220-5222_2001_num_1_1_1979.
- Culică V. 1973. Obiecte ceramice cu aspect de calapod din așezarea neolitică de la Cunești. Studii și Cercetări de Istorie Veche 24(1):103–108. https:// biblioteca-digitala.ro/?tip-publicatie=periodic& volum=12231-studii-si-cercetari-de-istorie-vechesi-arheologie-sciva-1-24-1973
- Effenberger H. 2018. The plant economy of the Northern European Bronze Age—more diversity through increased trade with southern regions. Vegetation History and Archaeobotany 27:65–74. doi: 10.1007/s00334-017-0621-3.
- Farquhar GD, O'Leary MHO, Berry JA. 1982. On the relationship between carbon isotope discrimination and the intercellular carbon dioxide concentration in leaves. Australian Journal of Plant Physiology 9:121–137. doi: 10. 1071/PP9820121.
- Farquhar GD, Ehleringer JR, Hubick KT. 1989. Carbon isotope discrimination and photosynthesis. Annual Review of Plant Physiology and Plant Molecular Biology 40:503–537. doi: 10.1146/annurev.pp.40.060189. 002443.
- Ferrio JP, Araus J, Buxó R, Voltas J, Bort J. 2005. Water management practices and climate in ancient agriculture: inference from the stable isotope composition of archaeobotanical remains. Vegetation History and Archaeobotany 14:510–517. doi: 10.1007/ s00334-005-0062-2.
- Feurdean A, Galka M, Kuske E, Tantau I, Lamentowicz M, Florescu G, Liakka J, Hutchinson SM, Mulch A, Hicker T. 2015. Last millennium hydro-climate variability in central-eastern Europe (Northern Carpathians, Romania). The Holocene 25(7):1179–1192. doi: 10.1177/0959683615580.
- Filatova S, Claasen B, Torres G, Krause-Kyora B, Holtgrewe Stukenbrock E, Kirleis W. 2021. Toward an Investigation of Diversity and Cultivation of Rye (Secale cereale ssp. Cereale L.) in Germany: methodological insights and first results from early modern plant material. Agronomy 11:2451. doi: 10.3390/agronomy 11122451.
- Filipović D, Meadows J, Dal Corso M, Kirleis W, Alsleben A, Akeret Ö, Bittmann F, Bosi G, Ciută B, Dreslerová D, et al. 2020. New AMS ¹⁴C dates track the arrival and spread of broomcorn millet cultivation and agricultural change in prehistoric Europe. Scientific Reports 10(1):13698. doi: 10.1038/s41598-020-70495-z.

- Fraser RA, Bogaard A, Charles M, Styring AK, Wallace M, Jones G, Ditchfield P, Heaton THE. 2013. Assessing natural variation and the effects of charring, burial and pre-treatment on the stable carbon and nitrogen isotope values of archaeobotanical cereals and pulses. Journal of Archaeology Science 40(12):4754–4766. doi: 10.1016/j.jas.2013.01.032.
- Grabowski R. 2011. Changes in cereal cultivation during the Iron Age in southern Sweden: a compilation and interpretation of the archaeobotanical material. Vegetation History and Archaeobotany 20:479–494. doi: 10.1007/ s00334-011-0283-5.
- Greig J. 1991. The botanical remains. In: Needham ST, editor. Excavation and salvage at Runnymede Bridge 1978: the Late Bronze Age waterfront site. London: British Museum/ English Heritage. p. 234–261.
- Grikpėdis M, Motuzaite Matuzeviciute G. 2018. A review of the earliest evidence of agriculture in Lithuania and the earliest direct AMS date on cereal. European Journal of Archaeology 21(2):264–279. doi: 10.1017/eaa.2017.36
- Grikpėdis M, Motuzaite Matuzevičiūtė G. 2016. The beginnings of rye (Secale cereale) cultivation in the East Baltics. Vegetation History and Archaeobotany 25:601–610. doi: 10.1007/ s00334-016-0587-6.
- Gyulai F. 2014. Archaeobotanical overview of rye (Secale cereale L.) in the Carpathian-basin I. From the beginning until the Roman Age. Columella-Journal of Agricultural and Environmental Sciences 1(2):25–35. doi: 10.18380 /SZIE.COLUM.2014.1.2.25.
- Hagenblad J, Oliveira HR, Forsberg NEG, Leino MW. 2016. Geographical distribution of genetic diversity in Secale landrace and wild accessions. BMC Plant Biology 16:23. doi: 10.1186/s12870-016-0710-y.
- Hamerow H, Bogaard A, Charles M, Forster E, Holmes M, McKerracher M, Neil S, Ramsey CB, Stroud E, Thomas R. 2020. An integrated bioarchaological approach to the medieval "Agricultural Revolution": a case study from Stafford, England, c. AD 800–1200. European Journal of Archaeology 23(4):585–609. doi: 10.1017/eaa.2020.6.
- Hammer Ø, Harper DAT, Ryan PD. 2001. PAST: Paleontological Statistics Software Package for Education and Data Analysis. Palaeontologia Electronica 4(1):1–9. http://palaeo-electronica. org/2001_1/past/issue1_01.htm.
- Hillman G. 1978. On the origin of domestic rye Secale cereale: the finds from aceramic Can Hasan III in Turkey. Anatolian Studies 28:157– 174. doi: 10.2307/3642748.
- Hopf M, Blankenhorn B. 1987. Kultur- und Nutzpflanzen aus vor- und frügenschichtlichen Grabungen Süddeutschlands. Ber Bayr Bodendenkmalpflege 24/25:76–111.

- Jacomet S. 2006. Identification of cereal remains from archaeological sites. Basel: Basel University.
- Jones M. 2007. Feast—why humans share food. Oxford: Oxford University Press.
- Kottmann L, Schittenhelm S, Giesemann A. 2014. Suitability of carbon isotope discrimination, ash content and single mineral concentration for the selection of drought-tolerant winter rye. Plant Breed 133:579–587. doi: 10.1111/pbr.12198.
- Kreuz AM. 1990. Die ersten Bauern Mitteleuropas. Eine archäobotanische Untersuchung zu Umwelt und Landwirtschaft der ältesten Bandkeramik. Analecta Praehistorica Leidensia 23. Leiden. https://www.sidestone.com/open access/9789073368033.pdf.
- Körber-Grohne U, Piening U. 1979. Verkohlte Nutzund Wildpflanzenreste aus Bondorf, Kreis Böblingen. Fundber Baden-Württemberg 4: 152–169.
- Landenbauer-Orel H. 1953. Der vollneolithische Roggenfund von Wien-Vösendorf. Veröff Historisches Museum Wien Ur- ud Frügeschichte Abteilung H 2:19–29.
- Landrum L, Bliesner BO, Wahl ER, Conley A, Lawrence PJ, Rosenbloom N, Teng H. 2013. Last millennium climate and its variability in CCSM4. Journal of Climate 26(4):1085–1111. doi: 10.1175/JCLI-D-11-00326.1
- Lazăr C, Ștefan CE, Vasile G. 2013. Considerații privind resturile osteologice umane din cadrul unor așezări eneolitice din sud-estul României. Studii de Preistorie 10:67–88. http://arheologie. ro/doc/sp10/4_Lazar_etalii.pdf.
- Mann ME, Zhang Z, Rutherford S, Bradley RS, Hughes MK, Shindell D, Ammann C, Faluvegi G, Ni F. 2009. Global signatures and dynamical origins of the Little Ice Age and Medieval Climate Anomaly. Science 326(5957):1256–1260. doi: 10.1126/science.1177303.
- Martin H, Schmid C, Knitter D, Tietze C. 2021. oxcAAR: Interface to "OxCal" Radiocarbon Calibration. R package version 1.1.1. https:// CRAN.R-project.org/package=oxcAAR.
- Miedaner T. 2014. Kulturpflanzen. Botanik-Geschichte-Perspektiven. Berlin, Heidelberg: Springer. doi: 10.1007/978-3-642-55293-9.
- Monah F. 2007. Nouvelles déterminations archéobotaniques pour la Roumanie. Arheologia Moldovei XXX:333–342.
- Motuzaite Matuzeviciute G, Staff RA, Hunt HV, Liu X, Jones MK. 2013. The early chronology of broomcorn millet (*Panicum miliaceum*) in Europe. Antiquity 338(87):107. doi: 10.1017/ S0003598X00049875.
- Nesbitt M. 2002. When and where did domesticated cereals first occur in southwest Asia? In: Cappers R, Bottema S, editors. The dawn of farming in the Near East. Studies in early Near Eastern production, subsistence and environment 6. Berlin, Germany: Ex Oriente:113–132.

- Nitsch EK, Charles M, Bogaard A. 2015. Calculating a statistically robust δ^{13} C and δ^{15} N offset for charred cereal and pulse seeds. STAR Science & Technology of Archaeolology Research 1(1): 1–8. doi: 10.1179/2054892315Y.0000000001.
- O'Leary MH. 1995. Environmental effects on carbon isotope fractionation in terrestrial plants. In: Wada E, Yoneyama T, Mingawa M, Ando T, Fry BD, editors. Stable Isotopes in the Biosphere. Kyoto, Japan: Kyoto University Press. p. 78–91.
- Piening U. 1982. Botanischte Unterschungen an verkohlten Pflanzenresten aus Nordwürttemberg. Neolithikum bis Römische Zeit. Früdber Baden-Württemberg 7:289–271.
- Rabanus-Wallace MT, Hackauf B, Mascher M, Lux T, Wicker T, Gundlach H, Baez M, Houben A, Mayer KFX, Guo L. 2021.Chromosome-scale genome assembly provides insights into rye biology, evolution and agronomic potential. Nature Genetics 53:564–573. doi: 10.1038/ s41588-021-00807-0.
- Reimer PJ, Austin WEN, Bard E, Bayliss A, Blackwell PG, Ramsey CB, Butzin M, Cheng H, Edwards RL, Friedrich M, et al. 2020. The IntCal20 Northern Hemisphere radiocarbon age calibration curve (0–55 cal kBP). Radiocarbon 62:725–757. doi: 10.1017/RDC.2020.41.
- Reuter AE. 2020. Food production and consumption in the Byzantine Empire in light of the archaeobotanical finds. In: Waksman SY, editor. Multidisciplinary approaches to food and foodways in the Medieval Eastern Mediterranean. Lyon, France. MOM Éditions:343–354. doi: 10.4000/books. momeditions.10239.
- Rösch M. 1998. The history of crops and crop weeds in south-western Germany from the Neolithic period until modern times, as shown by macrobotanical evidence. Vegetation and History and Archaeobotany 7(2):109–125. doi: 10.1007/BF01373928.
- Schenk J, Sawakuchi HO, Sieczko AK, Pajala G, Rudberg D, Hagberg E, Fors K, Laudon H, Karlsson J, Bastviken D. 2021. Methane in lakes: variability in stable carbon isotopic composition and the potential importance of groundwater input. Frontiers in Earth Science 9:722215. doi: 10.3389/feart.2021.722215.
- Schiffer MB. 1987. Formation processes of the archaeological record. Albuquerque: University of New Mexico Press.
- Sigaut F. 2014. Crops and agricultural developments in Western Europe. In: Chevalier A, Marinova E, Peña-Chocarro L, editors. Plants and people: choices and diversity through time. Oxford: Oxbow Books. p. 107–112.
- Skuza L, Szučko FE, Strzała T. 2019. Genetic diversity and relationship between cultivated, weedy and wild rye species as revealed by chloroplast and mitochondrial DNA non-coding

regions analysis. PloS ONE 14:e0213023. doi: 10. 1371/journal.pone.0213023. eCollection 2019.

- Ştefan, CE. 2011. Aşezarea gumelniţeană de la Cuneşti "Măgura Cuneştilor". Noi consideraţii. Materiale şi Cercetări Arheologice (serie nouă) VII:25–50. doi: 10.3406/mcarh.2011.903.
- Treasure ER. 2020. The frontier of Islam: an archaeobotanical study of agriculture in the Iberian Peninsula (c.700-1500 CE). Durham theses, Durham University. Durham E-Theses Online: http://etheses.dur.ac.uk/13617/.
- Vaiglova P, Snoeck C, Nitsch E, Bogaard A, Lee-Thorp J. 2014. Impact of contamination and pre-treatment on stable carbon and nitrogen isotopic composition of charred plant remains. Rapid Communications Mass Spectrometry 28:2497–2510. doi: 10.1002/rcm.7044.
- Vaiglova P, Lazar NA, Stroud EA, Loftus E, Makarewicz CA. 2022. Best practices for selecting samples, analyzing data, and publishing results in isotope archaeology. Quaternary International. In press. doi: 10.1016/ j.quaint.2022.02.027.
- Wallace M, Jones G, Charles M, Fraser R, Halstead P, Heaton THE, Bogaard A. 2013. Stable carbon isotope analysis as a direct means of inferring crop water status and water management practices. World Archaeology 45(3):388–409. doi: 10.1080/ 00438243.2013.821671.

- Wasylikowa K, Cârciumaru M, Hajnalová E, Hartyányi BP, Pashkevich A, Yanushevich ZV. 1991. East-Central Europe. In: Zeist W, van Wasylikowa K, Behre K-E, editors. Progress in Old World palaeoethnobotany. Rotterdam/ Brookfield: Balkema. p. 207–239.
- Werneck HL. 1954. Kulturpflanzen aus Lauriacum Lorch bei Enns. Foschungen in Lauriacum 2: 85–96.
- Westling S, Jensen CE. 2020. Indications of rye (Secale cereale) cultivation from 7th century south-western Norway. Archaeobotanical studies of past plant cultivation in Northern Europe. Advances in archaeobotany. Groningen: Barkhuis. p. 83–100. doi: 10.2307/j.ctv19qmf01.9.
- Wibig J. 1999. Precipitation in Europe in relation to circulation patterns at the 500 hPa level. International Journal of Climatolology 19:253– 269. doi: 10.1002/(SICI)1097-0088(19990315)19: 3<253::AID-JOC366>3.0.CO;2-0.
- Zohary D. 1971. Origin of southwest Asiatic cereals: wheats, barley, oats and rye. In: Davis PH, Harper PT, Hedge I, editors. Plant life of southwest Asia. Edinburgh, UK: Botanical Society of Edinburgh. p. 235–260.
- Zohary D, Hopf M, Wiess E. 2012. Domestication of plants in the Old World. 4th ed. Oxford, UK: Oxford University Press. doi: 10.1093/acprof: osobl/9780199549061.001.0001.