# THE OCCUPATION HISTORY OF THE REGION BETWEEN THE DVINA AND LOVAT RIVERS IN RELATION TO THE DYNAMICS OF ENVIRONMENTAL CHANGE

## G. I. ZAITSEVA

The Institute of the History of Material Culture of the Russian Academy of Sciences Dvortsovaya Naberezhnaya 18, St. Petersburg 191065 Russia

# A. M. MIKLIAEV<sup>1</sup> and A. N. MAZURKEVICH

The State Hermitage, Dvortsovaya Naberezhnaya 36, St. Petersburg 191065 Russia

ABSTRACT. We show how <sup>14</sup>C dating may be combined with palynological and paleogeographical research to correlate human occupation history with environmental change, focusing on archaeological sites in the Dvina-Lovat River region of Russia. Cultures in this region range from Early Neolithic to the Middle Ages, *ca.* 5500 BC-AD 100, based on calibrated <sup>14</sup>C ages. The dynamics of water basins in the region, related to climatic change, are one cause of population migration.

## INTRODUCTION

Many archaeological sites are a rich resource for paleoecological research, as the history of material culture is closely connected with environmental change. One of the tasks of archaeology is to clarify the relation between man and nature at different stages of human development, relying on a complex analysis and synchronization of archaeological, paleogeographical and palynological data. Such an approach was used by A. M. Mikliaev, who, for more than 30 years, led State Hermitage research teams, studying the evolution of different archaeological cultures from the Early Neolithic to the Middle Ages in the Dvina and Lovat Rivers region. This region is of great interest because its archaeological sites are concentrated within the limits of glacial-lake plains, with topography directly dependent on the dynamics of Holocene lake basins (Dolukhanov and Mikliaev 1989; Dolukhanov, Zaitseva and Mikliaev 1991). For millennia, the hydrology of the region has made the rivers and lakes not only the principal source of water and food, but also vehicles of human communication (Mikliaev 1992). Depending on varying precipitation, the rivers and lakes sometimes overflow or become shallow, thus compelling people to migrate following the water. Such migrations provide clues to comparative chronology, the absolute chronology is based on a large number of <sup>14</sup>C dates determined mainly at the Radiocarbon Laboratory of the Institute of the History of Material Culture of the Russian Academy of Sciences. The time scales obtained for specific sites were synchronized with the periods of transgression and regression over the whole region, providing us with a general scheme of the chronological evolution of prehistoric cultures against the background of changing environment.

## **METHODS**

<sup>14</sup>C dates from sites in the Dvina-Lovat region were obtained on wood samples, charcoal, peat and gyttja. Samples were pretreated using standard acid and alkali solutions with a concentration of ≤0.5%. Wood samples buried in peat show a chemical composition close to that of contemporary wood (Zaitseva 1992). Early Iron Age dates were obtained on charcoal samples from iron workshops found at the Mosti and Mezhuevo sites (Mikliaev, Mazurkevich and Korotkevich 1989). <sup>14</sup>C activity was measured using two-channel liquid scintillation counters with quartz vials of 3.2- and 6.8-ml capacities. To define the periods of transgression and regression more accurately, we also dated peat,

<sup>1</sup>Deceased 29 January 1993

Proceedings of the 15th International <sup>14</sup>C Conference, edited by G. T. Cook, D. D. Harkness, B. F. Miller and E. M. Scott. RADIOCARBON, Vol. 37, No. 2, 1995, P. 251–257

## 252 G. I. Zaitseva, A. M. Mikliaev and A. N. Mazurkevich

gyttja and wood from stratigraphic horizons. The bottom deposits of basins were lithologically analyzed on the control cross-sections and correlated with the cultural layers of sites. Climate periods were determined according to palynological, diatomic and paleogeographical analysis (Dolukhanov and Mikliaev 1986; Dolukhanov, Zaitseva and Mikliaev 1991; Mikliaev 1992). We converted <sup>14</sup>C dates to calibrated calendar date ranges using the computer program CAL15 (van der Plicht 1993).

#### DISCUSSION

All the archaeological sites we studied were located near the borders of the Pskov and Smolensk oblasts of Russia and the Vitebsk oblast of Byelorussia, in the forest zone of the former USSR (Fig. 1). Table 1 presents <sup>14</sup>C dates with calibrated date ranges at 1  $\sigma$  and 2  $\sigma$  confidence levels. Figure 2 shows the chronological sequence of archaeological cultures against the background of environmental changes. The paleogeographical scale was reconstructed by A. Mikliaev, based on data from different archaeological sites (Mikliaev and Minasyan 1971; Mikliaev 1972; Mikliaev and Semenov 1979; Dolukhanov and Mikliaev 1986). Calibrated <sup>14</sup>C dates obtained for different archaeological cultures were summarized and combined with the paleogeographical data in a common scheme. The schema presented suggests that settlement of the region depended on the fluctuation of water levels

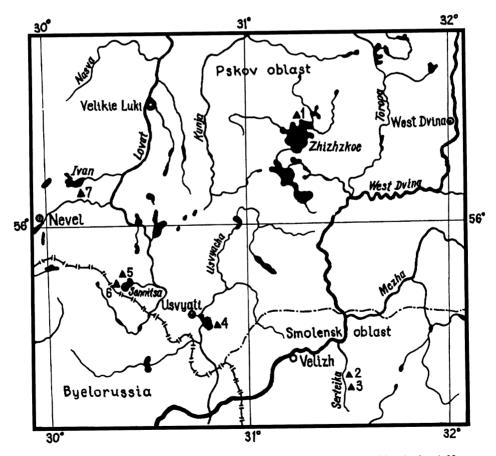


Fig 1. The location of archaeological sites in the region of the Dvina and Lovat River basins. 1. Naumovo; 2. Rudnya Serteiskaya; 3. Serteya; 4. Usvyati; 5. Dubokray; 6. Mosti; 7. Mezhuevo.

in the rivers and lakes over a 7-ka period. The region was occupied during the Upper Paleolithic and was deserted at the beginning of the Würmian (Mikliaev 1992). This territory has been continuously inhabited since the Late Pleistocene, when the water level reached maximum (transgression 1). However, no <sup>14</sup>C dates are available for the initial settlement period. Typological features of pottery have traditionally been the main criteria in identifying archaeological cultures (Mikliaev 1992; Mikliaev, Mazurkevich and Korotkevich 1989).

		<sup>14</sup> C age	Calibrate	Calibrated age BC/AD*		
Lab no.	Material	(yr BP)	1 σ	2σ		
Rudnya S	Serteiskaya					
Le-3054	Wood	6240 ± 40	5246-5048 вс	5282-5002 вс		
Le-2568	Wood	$6230 \pm 40$	5230–5080 BC	5256–5070 вс		
Le-2569	Wood	$6180 \pm 70$	5220–5008 BC	5354–4946 вс		
Le-2579	Wood	$6130 \pm 40$	5196-4960 BC	5208–4940 BC		
Le-2566	Wood	$5940 \pm 60$	4908–4774 BC	4946–4698 вс		
Le-4101	Wood	5940 ± 75	4912-4726 вс	5040-4612 BC		
Le-2568	Gyttja	5890 ± 60	4894–4712 BC	4912–4602 вс		
Le-4100	Wood	5850 ± 70	4800-4606 BC	4902–4538 BC		
Le-2577	Wood	5780 ± 50	4710-4572 BC	4770–4522 вс		
Le-2570	Wood	$5770 \pm 60$	4702–4546 BC	4770–4472 BC		
Le-4104	Wood	$5560 \pm 75$	4462–4342 BC	4540–4248 BC		
Le-4107	Wood	$5540 \pm 145$	4540–4170 BC	4710–4040 BC		
Le-2580	Wood	$5570 \pm 60$	4456-4356 BC	4526–4270 BC		
Le-2578	Wood	$5530 \pm 40$	4450–4342 BC	4458–4270 BC		
Le-4102	Wood	$5490 \pm 65$	4450–4252 BC	4460-4166 BC		
Le-3000	Wood	$5480 \pm 60$	4444-4248 BC	4456–4168 BC		
Le-3020	Wood	$5390 \pm 40$	4326-4164 BC	4338–4092 BC		
Le-3001	Wood	$5390 \pm 60$	4330–4154 BC	4346–4044 BC		
Le-4111	Wood	$5440 \pm 139$	4450–4090 BC	4530–3980 BC		
Le-4103	Wood	$5320 \pm 75$	4234-4040 BC	4530–3980 BC		
Le-4105	Wood	$5370 \pm 75$	4328–4086 BC	4346–4000 BC		
Le-3674	Wood	$5180 \pm 80$	4214–3814 BC	4224–3794 BC		
Le-2567	Wood	$4870 \pm 40$	3694–3640 BC	4224-3794 BC 3762-3536 BC		
Le-2585	Gyttja	$4440 \pm 50$	3296–3640 вс			
Le-2587	Gyttja	$4320 \pm 40$	3018–2884 вс	3762–3536 вс		
Le-2571	Wood	$4020 \pm 40$	2610-2562 вс	3034–2878 вс 2862, 2048 вс		
Le-3002	Wood	$3980 \pm 70$	2478–2350 BC	2862–2948 вс 2858–2206 вс		
Le-2562	Peat	$3790 \pm 40$	2280–2140 вс			
Le-2562 Peat $3790 \pm 40$ 2280–2140 BC 2992–2044 BC Serteya II, VII, XI						
Le-4113	Wood	5120 ± 80	3986-3800 вс	1011 2710		
TA-242	Wood	$4830 \pm 30$	3650–3542 BC	4214–3710 BC		
Le-4112	Wood	$4760 \pm 100$	3640–3380 BC	3692-3532 вс		
Le-4108	Wood	4590 ± 75	3500–3106 BC	3780–3140 BC		
Le-4110	Wood	$4620 \pm 100$	3610–3110 вс	3618–3040 BC		
Le-4109	Wood	$4020 \pm 100$ $4000 \pm 140$	2860–2290 вс	3630–3040 BC		
Le-3676	Wood	$3980 \pm 70$	2578–2350 вс	2890–2140 BC		
Le-2572	Wood	3790 ± 40	2378–2350 BC 2280–2140 BC	2358-2206 вс		
		5790 ± 40	2200-2140 BC	2392-2044 вс		

TABLE 1. The Chronology of Archaeological Sites of the Dvina-Lovat River Region

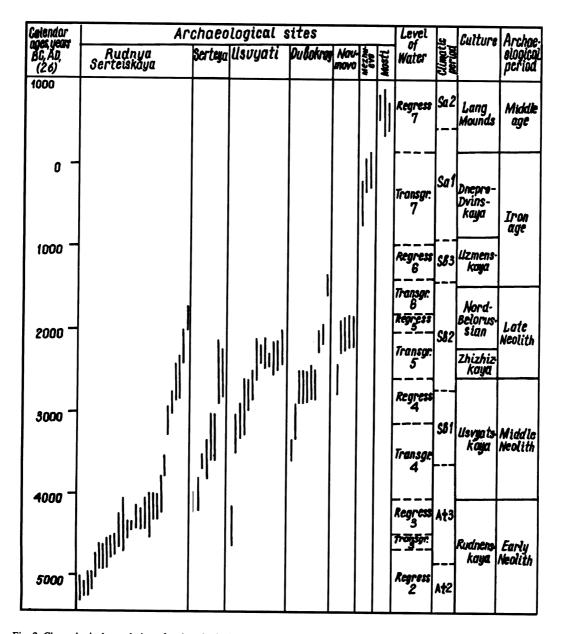
TABLE	1. (Continue		Calibrated age BC/AD*				
Lab no.	Material	<sup>14</sup> C age _ (yr BP)	1σ	2σ			
	Iviaterial	(уг вг)	10				
Dubokrai			0 (00 00 <b>7</b> 0	0/00 0070 pc			
Le-3003	Charcoal	$4720 \pm 40$	3620-3378 вс	3630–3372 вс			
Le-3891	Wood	$4430 \pm 60$	3290-2924 вс	3334–2916 BC			
TA-202	Wood	$4210 \pm 70$	2890-2628 вс	2918–2586 BC			
TA-817	Wood	$4150 \pm 80$	2872-2616 вс	2896-2494 вс			
TA-633	Wood	$4120 \pm 60$	2866-2580 вс	2876-2494 вс			
TA-202	Wood	$4100 \pm 70$	2864-2502 вс	2874-2474 вс			
Le-2994	Charcoal	4080 ± 40	2854-2500 вс	2854-2486 вс			
Le-2840	Wood	3720 ± 40	2184-2036 вс	2268–1976 вс			
Le-2839	Wood	3240 ± 40	1522–1442 вс	1608–1416 BC			
Le-3838	Wood	3660 ± 40	2124-1968 вс	2136-1914 вс			
Naumovo							
Le-1006	Wood	4920 ± 50	3764-3650 вс	3896-3634 вс			
Le-1007	Wood	4030 ± 50	2586-2468 вс	2860-2408 вс			
Le-816	Wood	3700 ± 70	2190–1974 вс	2282-1890 вс			
TA-634	Wood	3650 ± 70	2132–1914 вс	2198–1780 вс			
TA-756	Wood	3620 ± 70	2120–1882 вс	2184–1760 вс			
Le-1004	Wood	3690 ± 70	2186-1966 вс	2282–1884 вс			
Usvyati							
Le-651	Wood	5530 ± 90	4462–4258 вс	4550-4098 вс			
TA-105	Wood	4570 ± 70	3488-3106 вс	3508–3056 вс			
TA-244	Wood	4510 ± 70	3340-3098 вс	3370-2926 вс			
TA-243	Wood	4310 ± 80	3078–2706 вс	3298–2622 вс			
TA-203	Wood	4110 ± 70	2866-2508 вс	28762490 вс			
Le-649	Wood	3920 ± 90	2558-2208 вс	2846-2052 вс			
Le-2840	Wood	3870 ± 40	2452–2282 вс	2458-2202 вс			
Le-2833	Wood	3830 ± 40	2330-2152 вс	2452-2140 вс			
Le-2675	Wood	3790 ± 40	2280-2140 вс	2392-2044 вс			
TA-466	Wood	3905 ± 70	2468-2212 вс	2568-2144 вс			
TA-469	Wood	3860 ± 60	2452-2204 вс	2466-2140 вс			
TA-467	Wood	3800 ± 80	2394-2048 вс	2460-1984 вс			
Mezhuevo	)						
Le-3677	Charcoal	2340 ± 80	748–208 вс	762–194 вс			
Le-3678	Charcoal	$2200 \pm 100$	380-120 вс	410-60 вс			
Le-3679	Charcoal	2080 ± 100	200-60 вс	370-120 вс			
Mosti							
Le-4211	Charcoal	1390 ± 80	ad 596–718	ad 466-874			
Le-4633	Charcoal	$1460 \pm 130$	ad 430-690	ad 270–880			
Le-4634	Charcoal	1490 ± 90	ad 450-654	ad 392–760			

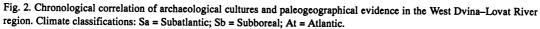
TABLE 1. (Continued)

\*In the case of multiple calibrated ranges, only the extreme high and low dates are given here.

The main site, dating from the Early Neolithic, is Rudnya Serteiskaya, with two Early Neolithic cultures (Dolukhanov and Mikliaev 1989). At present, no material for <sup>14</sup>C dating is available for the oldest Serteiskaya culture. The subsequent Rudnenskaya culture, genetically connected with Serteiskaya, developed in several stages during *ca*. 1 ka synchronous with regression 2 and transgression 3. At the beginning of transgression 3, the population moved to higher elevations. The appearance of the Dubokrai site can be dated from the same period. At present, this site is underwater and is being studied by underwater archaeologists (Mikliaev 1990). Rudnenskaya pottery of the middle phase exhibits some features characteristic of the Narva culture from the Baltic late phase which has parallels with the Upper Volga cultures, indicating that the region was a link between the Baltic and Upper Volga regions.

Transgression 4, following regression 3, corresponds to the transition from Early to Middle Neolithic. The main site of this period is the peat site Usvyati, containing several occupation stages.





## 256 G. I. Zaitseva, A. M. Mikliaev and A. N. Mazurkevich

Material from this site, as well as from the Serteya site, provides evidence for a 500-yr development of the Usvyati Neolithic culture which, based on pottery, went through three phases of development. Its initial period, according to samples from pile-dwellings, dates from the late 5th millennium BC. As transgression 4 continued, it led to the building of dwellings on high ground, characteristic of the Dubokray and Naumovo site, where the Usvyati culture came into its next phase (Mikliaev and Dolukhanov 1984).

Regression 4 lasted for a short time and was followed by transgression 5, when pile settlements were built at the Naumovo site. These structures and materials are connected with the Late Neolithic Zhizhizkaya culture that followed the Usvyatskaya culture dating from the 3rd millennium BC (Mikliaev and Semenov 1979). The subsequent North-Byelorussian culture was excavated in the upper layers of the Naumovo, Serteya and Dubokray sites (Mikliaev 1972). It developed during regression 5, following by transgression 6, which washed away all the pile structures. The big log stuck in the remains of pile constructions (Dubokray settlement) is thought to have washed away during the flood. <sup>14</sup>C dates on these wood samples suggest that a disastrous flood took place *ca*. 1500 BC.

The schema presented here has a gap of ca. 700 yr in <sup>14</sup>C dates. Unfortunately, material for <sup>14</sup>C dating was not retrievable from corresponding stratigraphic layers, which contained practically no organic materials. The border between regression 6 and transgression 7 and their durations were determined only by paleogeographical and palynological analysis. The lack of material for <sup>14</sup>C dating hinders us from precisely tracing the developmental stages of the Uzmen culture. The sequence of archaeological cultures was researched by stratigraphic and typological methods, and the conclusions are valid (Mikliaev 1992). But it is necessary to note that the archaeological cultures of the Early Iron Age for the Forest zone of Russia, i.e., the Uzmen culture, have been studied less than those of the Neolithic. One can assume that the lower boundary of the Uzmen culture corresponds to the upper layers of North-Byelorussian culture, and the upper boundary connects with the beginning of the Dnieper-Dvina culture. Thus, the duration of the Uzmen culture is ca. 1500-1000 BC. Insufficient material is available to trace the evolution of the Uzmen culture into the subsequent Dnieper-Dvina culture, from which artifacts have been found at the Mezhuevo site (Korotkevich and Mazurkevich 1992). Remains of an iron-extracting workshop have been uncovered here. Falling temperatures and an increasingly humid climate worsened living conditions in the lake valleys, stimulating migration to neighboring hills. The tops of hills ceased to be used for settlements, but were sometimes used for workshops to extract and process iron.

Beginning *ca.* the first millennium AD, regression 7 developed at a time of rising temperatures; decreasing levels in rivers, lakes and subsoil water made it possible to expand pasture area and to use fertile plots for farming, the development of which can be established by a number of indirect features. Favorable climatic conditions and the development of ferrous metallurgy, farming and stock-breeding promoted the appearance of communities on an advanced social level, manifested in the separation of trade from farming. All of this gave impetus to the transformation of Dnieper-Dvina culture into the Long Mounds culture that developed during regression 7. In Lake Sennitsa, frame foundations of an iron-extracting workshop with the remains of slag have been uncovered. Based on dates from charcoal samples incorporated into the slag, the Long Mounds culture appears to have existed in the region beginning in the 6th century AD, before its eventual transformation into one of the components of ancient Russian culture (Mikliaev, Mazurkevich and Korotkevich 1992).

#### CONCLUSION

Research into a wide range of archaeological sites in the region of the Dvina and Lovat Rivers allowed us to retrace schematically the history of cultural development beginning with the Early Neolithic. Although changes in the water level of lakes and rivers were not the only reason for the evolution of material culture, they certainly influenced local migration. Generalization of archaeological, paleogeographical, palynological and <sup>14</sup>C data available enabled us to correlate the environmental changes and the transformation of different archaeological cultures. The research presented here was limited to the Dvina and Lovat basins, but one can hope that it will be possible in the future to connect the same data to that from the neighboring regions of the Baltic and the Upper Volga, and to synchronize the occupation history over a wider territory.

## ACKNOWLEDGMENT

Our colleague Dr. A. M. Mikliaev is no longer among us; the importance of his contribution to this investigation is difficult to describe. This article is dedicated to his memory.

### REFERENCES

- Dolukhanov, P. M., Gey, N. A., Mazurkevich, A.N. and Mikliaev, A. M. 1986 Prehistoric lacustrine piledwellings in the North-West Part of the USSR. *Fennoscandia Archaeologica* 3: 81–90.
- 1989 Rudya-Serteya: A stratified dwelling-site in the Upper Dvina Basin (multidisciplinary research). *Fennoscandia Archaeologica* 6: 23–27.
- Dolukhanov, P. M., Zaitseva, G. I., Gey, N. A. and Mikliaev, A. M. 1991 The development of vegetation and climate in the East Dvina Basin and the evolution of primitive cultures. In Gaigalas, A., ed., Geochronological and Isotope-Geochemical Research into Quaternary Geology and Archaeology. Vilnius, Vilnius University Press: 116–122 (in Russian).
- Korotkevich, B. S. and Mazurkevich, A. N. 1992 Five variations of Dnieper-Dvina culture. *In* Schyukin, M., ed., *Petersburg Archaeological Vestnik*. St. Petersburg, PhARN Press: 63–82 (in Russian).
- Mikliaev, A. M. 1972 Some archaeological cultures in northwest Russia (3rd-2nd centuries BC). Reports of the State Hermitage 35: 54-57 (in Russian).
- \_\_\_\_1990 Underwater research in Lake Sennitsa in the years 1982–87. *Reports of the State Hermitage* 54: 17–21 (in Russian).
- \_\_\_\_1992 The Stone-Iron Age in the Dvina and Lovat River Basin. Extended abstract of Ph.D. dissertation, St. Petersburg: 36 p. (in Russian).
- Mikliaev, A. M. and Dolukhanov, P. M. 1984 Usvyati IV, Naumovo are lake sites of the Neolithic and Bronze Age in the Upper West Dvina River region. In Archaeology and Paleogeography of the Mesolithic and the

Neolithic of the Russian Plain. Moscow, Nauka: 67–81 (in Russian).

- Mikliaev, A. M., Mazurkevich, A. N. and Korotkevich, B. S. 1989 The results of archaeological research in the south of Pskov Oblast and the north of Smolensk Oblast in the years 1963–1987. In Smirnova, G., ed., The Results of Archaeological Expeditions of the State Hermitage. Leningrad, State Hermitage Press: 9–18 (in Russian).
- \_\_\_\_\_1992 The Dvina-Lovat River Basin in the Stone-Iron Ages (the experience of paleogeographical periodization) *In* Yanin, V., ed., *Novgorod and Novgorod Land: History and Archaeology.* Novgorod, Novgorod Museum Press: 29–37 (in Russian).
- Mikliaev, A. M. and Minasyan 1971 The work of the Northwest Expedition of the State Hermitage. In Archaeological Discoveries in the Year 1970. Moscow, Nauka: 3-4 (in Russian).
- Mikliaev, A. M. and Semenov, V. A. 1979 The Pile-Dwellings in Lake Zhizhizkoe. In Piotrovskii, B., ed. The Works of the State Hermitage. Vol. 20. Leningrad, Art Press: 5-22 (in Russian).
- van der Plicht, J. 1993 The Groningen Radiocarbon Calibration Program. In Stuiver, M., Long, A. and Kra, R. S., eds., Calibration 1993. Radiocarbon 35(1): 231– 237.
- Zaitseva, G. I. 1992 Evaluating the degree of decomposed wood and methods of pretreatment for radiocarbon dating. In Sobotovich, E., ed., Radioisotopes in Ecological Research. Kiev, Naukova Dumka: 130– 138 (in Russian).