# Renewable Agriculture and Food Systems

cambridge.org/raf

## **Research Paper**

**Cite this article:** Birhanu BZ, Traoré K, Sanogo K, Tabo R, Fischer G, Whitbread AM (2022). Contour bunding technology-evidence and experience in the semiarid region of southern Mali. *Renewable Agriculture and Food Systems* **37**, S55–S63. https://doi.org/10.1017/S1742170519000450

Received: 27 March 2019 Revised: 31 October 2019 Accepted: 5 December 2019 First published online: 20 February 2020

#### Key words:

Contour bunding; crop yield; erosion control; Southern Mali; water productivity

Author for correspondence:

Birhanu Zemadim Birhanu, E-mail: z.birhanu@ cgiar.org; birhanuzem@yahoo.com

© The Author(s), 2020. Published by Cambridge University Press. This is an Open Access article, distributed under the terms of the Creative Commons Attribution licence (http://creativecommons.org/licenses/by/4.0/), which permits unrestricted re-use, distribution, and reproduction in any medium, provided the original work is properly cited.



# Contour bunding technology-evidence and experience in the semiarid region of southern Mali

Birhanu Zemadim Birhanu<sup>1</sup> , Kalifa Traoré<sup>2</sup>, Karamoko Sanogo<sup>1</sup>, Ramadjita Tabo<sup>1</sup>, Gundula Fischer<sup>3</sup> and Anthony Michael Whitbread<sup>4</sup>

<sup>1</sup>International Crops Research Institute for the Semi-Arid Tropics (ICRISAT), West and Central Africa (WCA), BP 320, Bamako, Mali; <sup>2</sup>Institut d'Economie Rurale (IER), Laboratoire Sol-Eau-Plante Sotuba, BP 262, Bamako, Mali; <sup>3</sup>International Institute of Tropical Agriculture (IITA), Arusha, Tanzania and <sup>4</sup>ICRISAT, Patancheru, India

### Abstract

Land and water management practices have been widely implemented in rural Mali since the 1980s to improve agricultural productivity and erosion control. Under conditions of recurring droughts, these practices are expected to increase farmers' ability to cope with shocks. One of the most common practices applied in the central and southern parts of Mali is contour bunding (CB). In this study the impact of the CB technology is evaluated with a focus on biophysical and socio-economic benefits. Data were collected in two agro-ecologies of southern Mali and were generated through field experimentation and household survey. Field experimentation involved implementation of contour lines with farm ridges, agronomic trails and runoff and erosion measurements. Agronomic data was collected on sorghum, maize, groundnut and millet for three consecutive years (2015 to 2017). Socio-economic data on the use of CB was obtained from individual farmer surveys. CB involves the layout of contour lines with land leveling devices to identify points of equal elevation and construction of contour lines with draught animals and human labor. The majority of the labor input to construct and maintain the CB comes from adult men who are head of the household (58%) and youth male (33%). Results indicate that with the application of CB yield of crops was higher with the highest increase in grain yield and biomass obtained for maize and millet (P < 0.01). CB application was useful in retaining soil water and reduced erosion rate. In treatment fields, 162 mm of rainfall per year was saved as soil moisture and on average 13,090 kg per hectare of soil was lost from farm fields without CB, and CB implementation significantly reduced the soil loss by 163% (P < 0.01). The improvements in crops yield and biomass, and the retention of soil nutrients positively changed farm level productivity conditions. The majority of farmers (78%) perceived higher income from the sale of crops grown on CB plots. These results suggest the landscape wide application of CB.

### Introduction

Rainfed agriculture is the mainstay of rural peoples' livelihood in Mali, engaging almost 70% of Mali's labor force and contributing about 40% to the gross domestic product. The semiarid climatic conditions and the fragile soils of Mali have until now supported production of maize (*Zea mays*), cotton (*Gossypium hirsutum*), sorghum (*Sorghum bicolor*), millet (*Pennisetum glaucum*), fonio (*Digitaria exilis*), cowpeas (*Vigna unguiculata*) and peanuts (*Arachis hypogaea*) as field crops (Cooper and West, 2017). The agricultural system however has been challenged by several factors of which water scarcity, land degradation and loss of ecosystems constitute the main. Unpredictable and unreliable precipitation, reduction in the amount of light rainfall, a delay in the onset of the rainy season and lengthening of periods with no rainfall during the wet season, water runoff and a resulting loss of soil nutrients make rainfed agriculture a risky undertaking throughout much of West Africa (Doraiswamy *et al.*, 2007; Feed the Future, 2012). In addition, droughts both between and within seasons, increasingly erratic rains and shallow formations of sandy loams with gravel soils often overlying impenetrable iron pan or laterite are major constraints to improve agricultural productivity in most west African regions (Ellis-Jones *et al.*, 2012).

Documented evidence (Traoré *et al.*, 2017; Birhanu *et al.*, 2019) reveal that in southern Mali for example runoff from agricultural fields often reaches 20 to 40% of the total annual rainfall, in spite of gentle slopes (1 to 3%). This important runoff reduces the availability of water for crops, which are sensible to drought, and crop yields are affected. Thus agricultural yields and water productivity (WP) are low, often 10% or less of potential (Traoré *et al.*, 2004). There were several attempts of increasing crop production by increasing production area. However, increasing crop productivity has further been challenged by factors such as rising temperature and absence of storage structures for supplementary irrigation (Andersen *et al.*,

2008; Ollenburger *et al.*, 2016). There is a strong need to constantly improve and support emerging crop demand in the region through improving soil fertility and soil water availability during the greater part of the rainy season (Ellis-Jones *et al.*, 2012; Birhanu *et al.*, 2019). This requires an approach that considers improving crops yield and WP, maintaining the health of the natural ecosystems and understanding the social and economic gains from farm based implemented practices in the smallholder farming community.

Contour bunding (CB) is one technique among the many farm based practices implemented in southern Mali. CB was first introduced in the early nineties by the Institut d'Economie Rurale (IER) in Mali and Centre de Coopération Internationale en Recherche Agronomique pour le Développement (CIRAD) (Birhanu et al., 2014). Both IER and CIRAD with the participation of small scale farmers promoted a renewed approach of this well-known technique, adapted to the management of individual fields and to agriculture with animal draught. The CB technology gained quick acceptance and adopted by the Malian cotton company Compagnie Malienne de Developpment des Textiles (CMDT) to increase the productivity of cotton in southern Mali (Birhanu, 2015). With the CMDT intervention a total of 2562 cotton producing villages benefited from CB until 2000. The support from CMDT discontinued in the year 2000, and since then individual farmers have taken own initiative to implement CB practices in their fields (Birhanu et al., 2019). Previously few studies (Gigou et al., 2004, 2006; Traoré et al., 2017) reported the usefulness of CB on crop yield performance and soil water conservation in specific farm level settings. Evidence is lacking on the usefulness of CB in different agro-ecologies on system components that include productivity, environment and socio-economic interactions. Therefore, the objective of this paper is demonstrating the impact of CB technique on system components that include crops and WP, environmental gains and social and economic outcomes in two different agro-ecologies of southern Mali.

#### **Materials and methods**

The methodology adopted in the study involved biophysical characterization of the study site and implementation of suitable land and water management technology that is preferred by rural communities and documenting its impact. Two on-farm experimental stations were established in Bougouni district (Flola village) and Koutiala district (M'Pessoba) village for agronomic and environmental monitoring. Agronomic field experimentation on crop productivity was conducted to determine grain yield and biomass for sorghum, maize, groundnut and millet for 3 consecutive years (2015 to 2017). Based on crop yield data and the total amount of rainfall during the growing season WP was calculated. Previous surveys conducted to understand environmental benefits of improved land and water management practices in central and southern Mali were reviewed and additional environmental variables like water runoff and erosion data were collected from the experimental stations using methodologies described in recently published papers (Traoré et al., 2017; Birhanu et al., 2019). The social and economic outcomes of CB were analyzed using data obtained from the household survey conducted in nine villages.

#### Description of the study area

The study was conducted in nine villages located in two districts (Bougouni and Koutiala) of the Sikasso region in southern Mali (Fig. 1). The Sikasso region with a 70,280 km<sup>2</sup> land area and a population of about 2.63 million (Institut National de la Statistique, 2009) is located in southern Mali and is divided into seven major districts namely: Bougouni, Kadiolo, Kolendieba, Koutiala, Sikasso, Yanfolila and Yorosso. The ecosystem of Sikasso is best defined as a Sudanean savanna (Cooper and West, 2017) and agriculture characterized by rainfed, small-scale crop, livestock and integrated crop-livestock/agro-pastoral farming systems dominates the economy (IITA, 2016). The Sikasso region receives higher amounts of rainfall in the range of 800 to 1200 mm and considered as the breadbasket of Mali (Ebi *et al.*, 2011). Despite this title, 34% of the Mali's poor and 45% of the Mali food poor live in the region (Dury and Bocoum, 2012; Eozenou *et al.*, 2013).

Figure 2 presents the long term (1970–2018) seasonal rainfall and temperature patterns in the two studied districts, with months of June to September as the main rainfall season contributing 80% of the mean annual rainfall in each district (Table 1). The long term (1970–2018) mean annual rainfall of Bougouni district is 1060 mm, and that of Koutiala is 862 mm. The long term (1970–2018) average monthly maximum and minimum air temperatures in the two districts are 33 & 22°C in Bougouni and 34 & 23°C in Koutiala respectively. The four villages that constitute the study area in Bougouni district are Dieba, Flola, Madina and Sibirila. In Koutiala district the studied villages include M'Pessoba, Nampossela, N'Golonianasso, Sirakélé and Zanzoni (Fig. 1). The geographic coordinates along with population and growing season (June to September) mean annual rainfall over the study villages are presented in Table 1.

# Biophysical (agronomic and environmental) field experimentation

Community participation was vital for monitoring biophysical variables that involve agronomic, water runoff and soil erosion data. Agronomic data on crops yield and biomass, and data on water runoff and erosion were monitored in fields with and without contour bunds. Four water runoff and erosion monitoring stations were established (Fig. 3a and 3b) in each experimental site for water runoff and erosion monitoring. The stations were installed from 1 to 30 June 2015 and data monitoring started immediately. Five rain gauges were installed in each intervention village in both districts.

The protocol for the design and installation of runoff and erosion monitoring equipment in Flola and M'pessoba experimental sites was obtained from the IER (Birhanu et al., 2019). A runoff and erosion monitoring device was constructed locally. The equipment consists of: (i) an oblique 40 cm long and 33 cm wide iron sheet, (ii) a water supply pipe of 60 cm length, (iii) two tanks of up to 200 liters and (iv) a cover sheet of  $180 \text{ cm} \times 100 \text{ cm}$ . These were placed in a pit  $(150 \text{ cm} \times 70 \text{ cm} \times 130 \text{ cm})$  to capture runoff and erosion data from an area of  $63 \text{ m}^2$  (Fig. 3a and 3b). In each of the experimental sites, water runoff and erosion were monitored in the two adjacent fields. Each field was divided into two parts and four sets of water runoff and erosion equipment were installed. In the first field, ridges followed the CBT while in the second field, traditional farmer practices labelled as non-contour bunding (NCB) were considered as a control. Two replications were implemented in the CB field and two others in the NCB field. The treatment and control plots were homogeneously managed in terms of field operations and crop species. Agronomic data on yield of crops and biomass has been collected in each field and

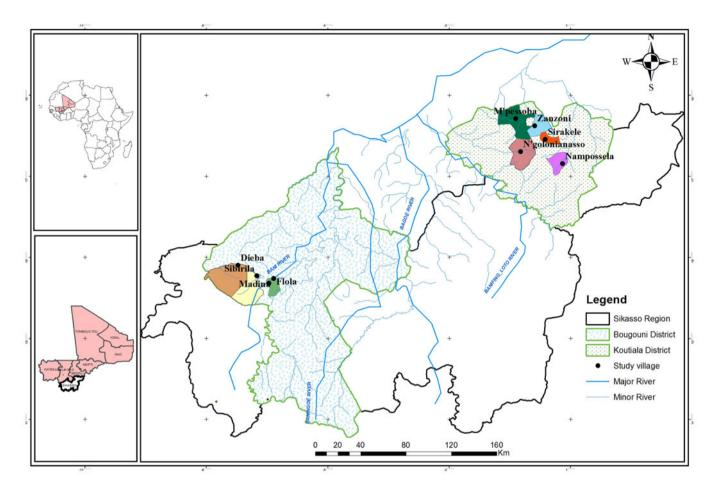
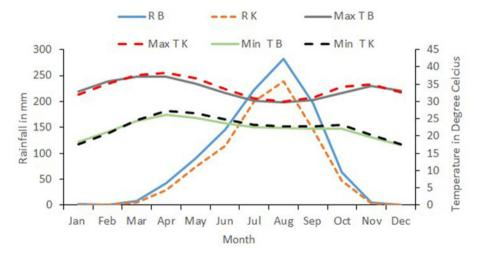


Fig. 1. Study area.



**Fig. 2.** Seasonal variation of rainfall and temperature data in Bougouni and Koutiala districts (data from 1970 to 2018).

*Note*: RB and RK refer to long term seasonal rainfall in Bougouni and Koutiala districts respectively. Max TB and Max TK refer to long term seasonal maximum temperature in Bougouni and Koutiala respectively. Min TB and Min TK refer to long term seasonal minimum temperature in Bougouni and Koutiala districts respectively.

environmental data on water runoff and soil erosion was collected immediately after each rainfall event. The runoff rate (R) was determined for each rainfall event using equations presented below (Equations 1 and 2):

$$R = \frac{\text{Runoff water(mm)}}{\text{Rainfall received(mm)}}$$
(1)

Runoff water = 
$$\frac{\text{Volume of water generated (m}^3)}{\text{Measurement area (m}^2)}$$
 (2)

Soil erosion was computed from a product of water runoff and sediment concentration. Runoff water containing sediment samples were taken to the soil plant and water laboratory of IER to determine sediment concentration and nutrient content. Soil chemical properties that were mostly adversely influenced by erosion or topsoil removal include organic carbon content (C), total nitrogen (N), available phosphorus (P), calcium (Ca), magnesium (Mg) and potassium (K) (Mhango *et al.*, 2013). A total of 40 soil samples were collected from each experimental site and laboratory analysis was done at the soil and plant laboratory of IER to

Table 1. Geographic location, population and mean annual rainfall of the study villages

		Coordinate			Population <sup>b</sup>		
Commune <sup>a</sup>	Farming community	Latitude	Longitude	Male	Female	Total	MAR <sup>c</sup>
Danou	Dieba	11.51	-7.93	533	588	1121	578
Faradiele	Flola	11.42	-7.64	219	246	465	611
Kouroulamini	Medina	11.35	-7.69	773	809	1582	1182
Faragouaran	Sibirila	11.42	-7.77	440	489	929	869
M'Pessoba	M'pessoba	12.67	-5.71	4709	5153	9862	541
Sincina	Namposela	12.34	-5.34	1157	1286	2443	703
N'golonianaso	N'golonianaso	12.42	-5.67	2157	2226	4383	$ID^{d}$
Songoua	Sirakele	12.54	-5.46	2207	2295	4502	625
Fakolo-Kou	Zanzoni	12.61	-5.57	1672	1791	3463	357

<sup>a</sup>Commune is a lower administrative structure next to a district.

<sup>b</sup>Population data source: Institut National de la Statistique, 2009.

<sup>c</sup>MAR is the growing season (June to September) rainfall data (averaged from ordinary rain gauges installed in each study village (2015–2017)). <sup>d</sup>Insufficient data.

determine nutrient content of the soil. The procedure for runoff water collection, soil sampling protocol and analysis of sediment concentration was conducted according to the methodology described in the recently published work of Traoré and Birhanu (2019).

#### Water productivity

WP is defined most often as the average amount of output per unit of water applied on a field (Equation 3) for irrigated systems or per unit of water evapo-transpired (Equation 4) in rainfed systems (Wichelns, 2014).

WPAW
$$\left(\frac{\text{kg}}{\text{m}^3}\right) = \text{Output}\left(\frac{\text{kg}}{\text{ha}}\right) / (\text{Water Applied})\left(\frac{\text{m}^3}{\text{ha}}\right)$$
 (3)

WPET 
$$\left(\frac{\text{kg}}{\text{mm}}\right) = \text{Output}\left(\frac{\text{kg}}{\text{ha}}\right) / (\text{Water Evapotranspired}) (\text{mm})$$
  
(4)

According to Cook *et al.* (2006) the time period over which WP is estimated is determined by the cycle of agricultural production that drives the system. Normally, this would include at least one complete crop cycle, extended over a complete year to account for productive and non-productive water use.

For agricultural systems the output function (numerator) of Equations 3 or 4 is the primary yield data generated from direct measurement or by crop survey. A key distinction when computing WP is to differentiate between water input to an agricultural system and water depleted by it. WP is estimated from the amount of water directly consumed by the agricultural system (that is, evaporation and transpiration), not simply the amount of water supplied (Cook *et al.*, 2006). For dryland cropping systems however the water consumed (denominator of Equation 4) is simply calculated as:

$$Et = P_{\text{Growing season}} + \Delta S \tag{5}$$

where *Et* is the water consumed or evapo-transpired,  $P_{\text{Growing}}_{\text{season}}$  is the total amount of rainfall in a growing season and  $\Delta S$  is the change in soil moisture in a growing season. In dryland systems, changes in soil water at the beginning and end of growing season may be assumed to be insignificant, so that water consumption is simply estimated as the rainfall amount during the growing season (Cook *et al.*, 2006).

#### Survey procedure

For the socio-economic aspects, data were collected from a subsample of 45 respondents (27 men, 18 women) from the nine villages in which contour bunds were introduced. Since the sample size restricts the representativeness of the results, we validated our findings against evidence from other research and showed avenues for further investigation. Information collected included: (i) decision-making on the introduction of contour bunds, (ii) labor contributions to the establishment and maintenance of bunds, (iii) the use of draught animals and (iv) the control of income from fields in which contour bunds were established. All data pertaining to these aspects were sex dis-aggregated for gender, allowing the differences in how men and women view such systems to be investigated.

### Results

#### Productivity

From the studied villages the crops maize, sorghum, millet and groundnut accounted for 60% of production. Cotton is the main cash crop with production representing 35% in Bougouni and 29% in Koutiala district (Fig. 4) and reflecting the *Compagnie Malienne Pour le Développement des Textiles* scheme. Experimental results (Table 2) of CB application on productivity and statistical variations highlighted that the average grain yield of sorghum with the CB plot was 1826 kg ha<sup>-1</sup> and 1371 kg ha<sup>-1</sup> in a farm without CB (an increase of 33% with P < 0.05). Sorghum biomass increased by 42% in a CB plot (P < 0.05) from 3402 kg ha<sup>-1</sup> in a non CB plot (Table 2). For groundnut, the grain yield without CB was 1147 kg ha<sup>-1</sup> and an increase of 44% (P < 0.05)



Fig. 3. (a) Structural layout of water runoff and erosion monitoring device and (b) water runoff collection chamber.

was obtained with the use of CB (1661 kg ha<sup>-1</sup>). A 42% biomass yield advantage (from 1985 kg ha<sup>-1</sup>) was obtained for groundnut in a CB field as well. Similarly grain yield and biomass of maize increment was obtained for maize by 63 and 71% (P < 0.01) respectively with the use of CB. Grain yield and biomass of millet increased by 78 and 81% (at P < 0.01) with the use of CB. This result is in agreement with a 2 year experimental study (2012 and 2013) with CB at the Cinzana research station in southern Mali that reported the use of CB increased the yield of millet by 72% (Traoré *et al.*, 2017).

WP of the four crops were also presented in Table 2 using the mean annual rainfall (MAR) of 611 mm for Bougouni (Flola experimental station) and 541 mm for Koutiala (M'Pessoba experimental station) (data presented in Table 1). Observations on WP highlighted that WP is higher in crops grown in CB fields. In addition, in Koutiala WP was found to be higher than that of Bougouni. Wichelns (2014) highlighted that estimates of WP provide limited insight regarding farm-level crop production in rainfed and irrigated settings. Higher estimates of WP are not necessarily associated with higher yields or larger amounts of

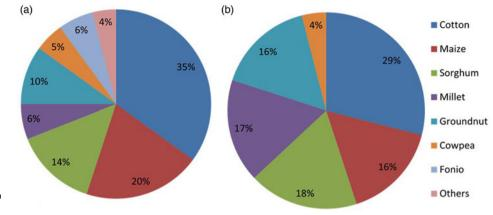


Fig. 4. Crop production in Bougouni and Koutiala district.

Table 2. Grain yield of crops in fields with and without CB.

		Yield (kg ha <sup>-1</sup> ) and WP (kg mm <sup>-1</sup> )							
		Во	ugouni			Ko	Koutiala		
Crop	NCB	WP	СВ	WP	NCB	WP	СВ	WP	
Sorghum	1292	2.11	1530*	2.50	1450	2.68	2120*	3.92	
Maize	1360	2.22	2310**	3.78	1300	2.40	2020**	3.73	
Millet	1370	2.24	2130**	3.48	1350	2.49	2720**	5.02	
Groundnut	1180	1.93	1400*	2.29	1114	2.06	1920**	3.54	

WP refers to water productivity; CB refers to contour bunding; NCB refers to no contour bunding.

\*Statistically significant at P < 0.05, \*\*Statistically significant at P < 0.01.

production for sale or home consumption. However, estimates of WP enhance understanding of farm level water management (Wichelns, 2014) and in depth research that integrates risk, uncertainty, prices, opportunity costs of farm level benefits need to be studied further.

#### Environmental aspects

After each rainfall event data collected on water runoff showed higher values (more than 45%) in non-treated fields than the CB fields. The magnitude of runoff in non-treated field was more than 100% during the heavy rainy seasons of July and August. The runoff coefficient was significantly higher (P < 0.01) in non-treated fields (ranging from 35 to 39%) to 17 to 21% in CB fields. Data records for 2 years (2016 to 2017) showed that in treatment fields, on average, 162 mm of rainfall per year was saved as soil water and soil loss was reduced by 163% (P < 0.01). On average 13,090 kg ha<sup>-1</sup> of soil was lost from farm fields without CB and CB implementation significantly reduced the soil loss (Table 3).

When the magnitude of rainfall was higher as in the case of Bougouni (with a mean annual rainfall of 1060 mm) than Koutiala (with a mean annual rainfall of 862 mm) the corresponding volume of soil loss was higher by 98% (P < 0.01). Soil loss varied among the years (P < 0.05) with the highest values observed in 2016 (+92%) which had 24% more rain than the year 2017 (Table 3).

Nutrient losses in CB and non CB plots showed significant differences with higher nutrient losses recorded in farms without CB. Losses of organic carbon, nitrogen and phosphors were at least two times higher in non CB fields. Losses of calcium, magnesium and potassium in the non CB plots, were 80, 66 and 75% higher than that of CB plots respectively (Table 4). Results further indicated that there are no distinctive nutrient losses between the two districts (P > 0.05) signifying comparable soil texture and rate of degradation. Except for phosphorous (P = 0.12), nutrient losses was significantly higher in 2016 than 2017 (Table 4). Nutrient losses were recorded on a farm land whose slope is described relatively as flat (1.5 to 2%) in both districts. The soil characteristics of the sites are described as similar in terms of granulometric soil composition. It is obvious that nutrient losses would be higher than the current recorded values in farmlands located at higher slope areas and non-treated with CB. It is therefore important to expand the study of CB in a wider heterogeneous landscape and record the benefits.

#### Social aspects

In the social domain, we investigated household decision-making on the introduction of contour bunds, labor contributions and the use of draught animals to establish and maintain bunds. A total of 89% of the respondents from male-headed households indicated that the head had made the decision to establish contour bunds. In five out of the seven female-headed households, the female head had opted for the technology, while in the remaining two a male spouse who was not currently living on the farm had made the decision to establish CB. Prominent male decision-making on technology and land use is confirmed by other studies in the Malian context (Grosz-Ngaté, 2000; Wooten, 2003; Doka *et al.*, 2014).

Respondents indicated that contour bunds, for the most part, were established and maintained by young men or adult male household members along with limited labor contributions by women (Table 5). This is contrary to other findings, which

 Table 3. Runoff coefficient and soil loss in Bougouni and Koutiala districts during 2016 and 2017 cropping season

		Runoff coefficient (%)	Soil loss kg ha <sup>-1</sup> yr <sup>-1</sup>
Technique	СВ	19.25 b	4970 b
	No CB	35.62 a	13090a
	P value	0.004	0.02
Site	Koutiala	23.75 b	5733 b
	Bougouni	31.12 a	11,332 a
	P value	0.03	0.04
Year	2016	30.87 a	11,228 a
	2017	24 b	5837 b
	P value	0.05	0.04

Note: values with different letters are statistically different at P = 0.05. Column means represent runoff coefficient and soil loss; row values show technology, experimental site and year of data record.

describe married women (but not unmarried youth) as important part of the agricultural labor force (Grosz-Ngaté, 2000; Doka et al., 2014). Three reasons could explain the discrepancy: first, 93% of the households in our sample employ draught animals for the construction of bunds, animals predominantly being handled by men. In male-headed households, women did not own draught animals and joint ownership was negligible (1%; for similar results refer to de Groote and Coulibaly, 1998). However, six out of the seven women heads were in possession of draught animals. Second, we focused on one labor step only. Subsequent investigations should capture more labor steps (including access to various implements) to better assess the overall contribution of men and women in the cultivation process. Third, contour bunds seem to be established mainly for staple crops. In the socio-cultural contexts of this study, men are responsible for the provision of staple crops to the household (including labor in respective fields), while women often focus on the cultivation of vegetables (Wooten, 2003).

#### Economic aspects

In terms of the control of income from crop sales, in male-headed households the head controlled income from maize (79%), followed by groundnut (77%), cotton (74%), millet (63%) and sorghum (58%). Groundnut and cotton are cultivated as cash crops. Overall, women in male-headed households had less control over income than men. Women in female-headed households indicated a high level of decision-making power with regard to income. Interestingly, the three crops men heads controlled the strongest (maize, cotton and groundnut), were the crops respondents perceived as having the highest income increase after the introduction of contour bunds. Further studies should more clearly distinguish between income from household fields (often controlled by the head) and income from individually cultivated fields with individual income control (see de Groote and Coulibaly, 1998). It should be noted that women's individual income is often threatened by the following gender dynamics in the study context: Men have a high level of land ownership and control. This results in insecure land tenure for women's individually cultivated fields and the danger that fields women have rehabilitated (for instance through contour bunds) are appropriated by male relatives, as has happened in some cases during the intervention investigated in this paper (refer Doka *et al.*, 2014 for similar processes). The findings for the social and economic domains show gender imbalances that future agricultural interventions should consider and act against, for example through household methodologies (Bishop-Sambrook and Farnworth, 2014).

#### Discussion

Most of the arable lands in Mali are degraded and prone to heavy erosion due to rain downpours and other factors such as deforestation and population growth (Traoré and Birhanu, 2019). With the application of CB practices in their fields farmers saw that soil and water were conserved, soil erosion and gulley formation was reduced and fertility of the soil has been improved. The ridges of CB increased infiltration of rainwater by up to 10% of the total annual rainfall (960 mm) with one to two percent slopes (Traoré et al., 2004). Recent studies (Traoré et al., 2017; Birhanu et al., 2019) also confirm the use of CB significantly reduces runoff from farm fields and reduce erosion by 73%. The result of the present study showed improvements in a small experimental sites (farm fields) that are characterized with an average slopes of 1.5 to 2% and with similar soil texture (Traoré and Birhanu, 2019). It is recommended to evaluate the application of CB across a wider heterogeneous landscape to understand the benefits.

The experimental results in crop productivity showed that implementation of CB in farmers' field provided higher yield increase mainly for millet and maize crops than sorghum. Apart from improvements in soil water and nutrient retention, genetic variety of crops used for experimentation and suitability of soil for the type of crops grown could be factors for higher yield gains for millet and maize in CB fields. In an area where the soil is dominated by sandy loam soil, millet is more resilient to soil water variations than sorghum and a better yield could be obtained for millet than sorghum. Maize production is more favorable in areas with better rainfall record (Bougouni district) and improved presence of soil water as in the case of CB fields. The choice of right planting dates, presence of adequate soil moisture over an extended period during the crop physiological growth result in variations in yield gains by different crops. However, this concept requires crop physiological study and further agronomic research is recommended.

Findings from the social and economic investigation show that farmers perceive to gain higher incomes from CB fields than from those cultivated under conventional practice. Men predominantly control these incomes. Also, a high labor involvement of men in the application of the technology was reported. However, a broader investigation (combining quantitative and qualitative methods) should shed more light on women's opportunities and constraints to practice soil and water management and benefit from it. This would demand more attention to women's access to land, their tenure security and their room to generate own income from rehabilitated fields. Women's lack of decisionmaking power on land constitutes a barrier for the adoption of the technology on their individually managed fields as well as on household fields. Furthermore, if women want to establish CB with draught animals on their individual fields, they depend on men for labor support. Therefore, a transformation of underlying inequitable norms and rules is needed to promote climate-smart technologies and to ensure equitable outcomes.

The findings presented in this study conforms with results presented by Chai *et al.* (2014) who reported positive interaction among productivity, social, economic and environmental components with the application of CB in the arid and semiarid

Description		С	Ν	Р	Ca	Mg	К
Technique	СВ	45b	5b	4b	5b	3b	4b
	No CB	106a	11a	8a	9a	5a	7a
	P value	0.04	0.006	0.02	0.01	0.01	0.02
Sites	Koutiala	75	7	4	8	4	5
	Bougouni	76	8	6	7	4	6
	P value	0.97	0.98	0.06	0.6	0.62	0.76
Year	2016	112a	10a	7a	10a	5a	7a
	2017	39b	5b	4b	5b	3b	3b
	P value	0.02	0.01	0.12	0.008	0.003	0.01

Table 4. Nutrient losses in eroded soil (kg ha<sup>-1</sup> yr<sup>-1</sup>) under CB and non CB in Bougouni and Koutiala districts during 2016 and 2017 cropping season

Note: values with different letters are statistically different at P = 0.05.

**Table 5.** Labor contribution to the establishment and maintenance of contour bunds

		Unpaid household labor					
Respondent group	Adult men	Adult women	Young men	Young women	Men	Women	Total
Who contributed labor (establishment)?	36	7	32	2	1	1	79
Who contributed most labor?	28	2	16	3	0	0	49
Who contributed labor (maintenance)?	34	3	8	1	0	0	46
Total	98	12	56	6	1	1	174

northwestern China. In Nepal, system interactions with the application of CB have also been reported and smallholder farming communities used CB to control soil erosion, promote water retention and increase crop production (Regmi *et al.*, 2001).

Interactions between components of sustainability that include productivity, environment, social and economic aspects (Pretty, 1997; Laris et al., 2015) provide important avenues for future research. Especially trade-offs between soil and water retention and potentially increased labor merit a closer investigation. Land preparation with CB may be more labor-intensive than under flat cultivation. It remains open whether the initial high labor investment is offset in later labor steps (for instance through a decreased need for weeding). A comparison between the drudgery involved in various labor steps under CB and under flat cultivation could yield further insights. Another potential trade-off relates to the question whether livestock trample bunds in the dry season thereby making maintenance more difficult. At this point conflicts between livestock keepers and cultivators could be fuelled. All in all, to facilitate climate change adaptation in a sustainable manner (Vanlauwe et al., 2014; Stevenson et al., 2019), investigations and interventions have to broaden their scope to take account of questions related to productivity, environment and the social and economic domains and their interaction. With regard to barriers of adoption, particularly from the perspective of gender and labor, there is a need to continuously sensitize the farming community on better and adaptable climate change practices (Rao et al., 2016; Regmi et al., 2001).

#### **Conclusions and recommendations**

Low agricultural productivity and poor soil fertility in part due to land degradation have been threatening the livelihoods of rural Malians since decades. The increasing population pressure on the natural eco-system and variability of the erratic rainfall call for action to reverse the poor living conditions. The study highlighted the benefit of implementing CB on farmer's fields to improve crop productivity, increase gains in environmental and socio-economic outcomes. Though experimental results are limited to two agro-ecologies in southern Mali, the information helped to increase awareness to land managers, decision makers and farmers on the existing threats related to land degradation and the potential benefits of farm level intervention practices like that of CB. To improve the wider application of CB in rural Mali, awareness campaign and special support programs need to be provided to rural smallholder farming communities to increase landscape wide application of CB.

Acknowledgement. This work was supported by the CGIAR program on Water, Land and Ecosystem (WLE) and the Africa Research in Sustainable Intensification for the Next Generation (Africa RISING) project in Mali. The authors are very grateful to the financial support provided by the International Water Management Institute (IWMI) and the United States Agency for Development (USAID) through the International Institute of Tropical Agriculture (IITA). We are also thankful to the two anonymous reviewers whose constructive comments and suggestions improved the scientific content of the study. The rural communities of Bougouni and Koutiala in southern Mali deserve special thanks and the engagement of the two local NGOs, AMEDD and FENABE during the initial stages of data collection is greatly appreciated.

#### References

#### Andersen I, Dione O, Jarosewich-Holder M, Jean-Claude O and Golitzen KJ (2008) The Niger River Basin: A Vision for Sustainable Management [Internet]. Water P-Notes; No. 16. World Bank, Washington, DC.

Available at https://openknowledge.worldbank.org/handle/10986/11747 (Accessed 11 October 2019).

- Birhanu Z (2015) Contours of a success story: Expanding Contour Bunding Technology for Improved Livelihood Benefits in Mali, Inclusive Market Oriented Development. Demand Driven Innovation Benefitting the Poor. ICRISAT IMOD Exemplars 2, 75–82. Available at http://www.icrisat.org/ PDF/IMOD-Exemplars-Volume-II.pdf.
- Birhanu ZB, Tabo R, Sogoba B, Nicolas F and Wani SP (2014) Assessment of Contour Bunding Technology for Improved Land and Water Management in Mali: Resilient Dryland Systems Research Report No 63. Patancheru 502 324, Telangana, India: International Crops Research Institute for the Semi-Arid Tropics (ICRISAT). p. 34. Available at http:// oar.icrisat.org/8763/1/RDS%20Research%20Report.pdf.
- Birhanu ZB, Traoré K, Gumma MK, Badolo F, Tabo R and Whitbread AM (2019) A watershed approach to managing rainfed agriculture in the semiarid region of southern Mali: integrated research on water and land use. *Environment, Development and Sustainability* **21**, 2459–2485.
- Bishop-Sambrook C and Farnworth CR (2014) Household methodologies: harnessing the family's potential for change, IFAD [Internet]. Available at https://www.ifad.org/documents/38714170/40198517/Household+methodologie+-+harnessing+the+family%27s+potential+for+change.pdf/cb0ab278-bfb4-4b4c-a237-e7841bc9e9aa (Accessed 14 October 2019).
- Chai, Q, Gan, Y, Turner, NC, Zhang, RZ, Yang, C, Niu, Y and Siddique, KHM (2014) Chapter Two—water saving innovations in Chinese agriculture. In: Sparks, DL (Ed.). Advances in Agronomy 126, 149–201. https:// doi.org/10.1016/B978-0-12-800132-5.00002-X
- **Cook S, Gichuki F and Turral H** (2006) Agricultural water productivity: Estimation at plot, farm and basin scale [Internet]. Basin Focal Project Working Paper 2. Available at http://www.waterandfood.org/publications/ basin-focal-projects.html (Accessed 21 October 2019).
- **Cooper MW and West CT** (2017) Unraveling the Sikasso Paradox: agricultural change and malnutrition in Sikasso, Mali. *Ecology of Food and Nutrition* **56**, 1–23.
- De Groote H and Coulibaly N (1998) Gender and generation: an intrahousehold analysis on access to resources in Southern Mali. *African Crop Science Journal* **6**, 79–95.
- **Doka MD, Madougou D and Diouf A** (2014) Food Crisis, Gender and Resilience in the Sahel. Oxfam Research Reports [Internet]. Available at https://www.oxfam.org/en/research/food-crisis-gender-and-resilience-sahel (Accessed 13 October 2019).
- Doraiswamy PC, McCarty GW, Hunt Jr ER, Yost RS, Doumba M and Franzluebbers AJ (2007) Modeling soil carbon sequestration in agricultural lands of Mali. *Agricultural Systems* **94**, 63–74.
- Dury S and Bocoum I (2012) Le 'paradoxe' de Sikasso (Mali): pourquoi 'produire Plus' ne Suffit-Il Pas Pour Bien Nourrir Les Enfants Des Familles D'agriculteurs ? *Cahiers Agricultures* 21, 324–336.
- Ebi KL, Padgham J, Doumbia M, Kergna A, Smith J, Butt T and McCarl B (2011) Smallholders adaptation to climate change in Mali. *Climatic Change* **108**, 423–436.
- Ellis-Jones J, Larbi A, Hoeschle-Zeledon I, Dugje IY, Teli IA, Buah SSJ, Kanton RAL, Kombiok MJ, Kamara AY and Gyamfi I (2012) Sustainable intensification of cereal-based farming systems in Ghana's Guinea savanna: constraints and opportunities identified with local communities [Internet]. Project report. Available at https://cgspace.cgiar.org/ handle/10568/27937 (Accessed 16 March 2019).
- Eozenou P, Madani D and Swinkels R (2013) Poverty, Malnutrition and Vulnerability in Mali [Internet]. Policy Research Working Paper no. WPS 6561, The World Bank. Available at http://documents.worldbank.org/ curated/en/676141468280154043/Poverty-malnutrition-and-vulnerabilityin-Mali (Accessed 15 March 2019).
- Feed the Future (2012) Feed the Future Helps Scale-Up Ridge Tillage in Mali [Internet]. Available at https://reliefweb.int/report/mali/feed-future-helps-scale-ridge-tillage-mali (Accessed 11 November 2018).
- Gigou J, Giraudy F, Doucoure CO, Healy S, Traore K and Guindo O (2004) L'âge des champs: un indicateur du passage de la culture itinérante à la culture permanente dans le bassin cotonnier du Mali. *Cahiers Agricultures* 13, 467–472.

- Gigou J, Traoré K, Giraudy F, Coulibaly H, Sogoba B and Doumbia M (2006) Aménagement paysan des terres et réduction du ruissellement dans les savanes africaines. *Cahiers Agricultures* **15**, 116–122.
- Grosz-Ngaté M (2000) Labor migration, gender, and social transformation in Rural Mali [Internet]. In Bingen RJ, Robinson, D and Staatz, J.M (eds), Originally published in *Democracy and Development in Mali*. East Lansing: Michigan State University Press, pp. 84–104. Available at https:// it.b-ok2.org/book/2780481/e50de7 (Accessed 19 March 2019).
- IITA (2016) Africa Research in Sustainable Intensification for the Next Generation West Africa Regional Project [Internet]. Proposal for a second phase, 2016–2021. Nairobi, Kenya: ILRI. Pp51. Available at https://hdl.handle.net/10568/77116 (Accessed 19 February 2019).
- Institut National de la Statistique (2009) "4 Ème Récensement General de La Population et de l'Habitat Du Mali (RGPH)" [Internet]. Available at http:// www.instat-mali.org/contenu/rgph/repvil09\_rgph.pdf doi: 10.1080/ 03670244.2016.1263947 (Accessed 10 October 2019).
- Laris P, Jeremy D, Foltz B and Voorhees B (2015) Taking from cotton to grow maize: the shifting practices of small-holder farmers in the cotton belt of Mali. *Agricultural Systems* 133, 1–13.
- Mhango WG, Snapp SS and Phiri GY (2013) Opportunities and constraints to legume diversification for sustainable maize production on smallholder farms in Malawi. *Renewable Agriculture and Food Systems* 28, 234–244.
- Ollenburger MH, Descheemaeker K, Crane TA, Sanogo OM and Giller KE (2016) Waking the sleeping giant: agricultural intensification, extensification or stagnation in Mali's Guinea Savannah. Agricultural Systems 148, 58–70.
- Pretty JN (1997) The sustainable intensification of agriculture. Natural Resources Forum 21, 247–256.
- Rao, C, Gopinath, KA, Prasad, JUNS, Prasannakumar and Singh, AK (2016) Chapter Four—climate resilient villages for sustainable food security in tropical India: concept, process, technologies, institutions and impacts. In: Sparks, DL (Ed.). Advances in Agronomy 140, 101–214.
- Regmi BR, Aryal KP, Subedi A, Shrestha PK and Tamang BB (2001) Indigenous knowledge of farmers in the shifting cultivation areas of western Nepal. Pokhara, Nepal: L-BIRD. Available at http://lib.icimod.org/record/ 28264/files/Appr1.pdf (Accessed 22 November 2019).
- Stevenson J, Vanlauwe B, Macoursch K, Johnsona N, Krishnana L, Place F, Spielman, Hughes K and Vlekg P (2019) Farmer adoption of plot- and farm-level natural resource management practices: between rhetoric and reality. *Global Food Security* 20, 101–104.
- Traoré K and Birhanu BZ (2019) Soil erosion control and moisture conservation using contour ridge tillage in Bougouni and Koutiala, Southern Mali. Journal of Environmental Protection 10, 1333–1360.
- Traoré KB, Gigou JS, Coulibaly H and Doumbia MD (2004) Contoured ridge-tillage increases cereal yields and carbon sequestration [Internet]. In: Conserving Soil and Water for Society: Sharing Solutions. Paper no 126. ISCO 2004 – 13th International Soil Conservation Organization Conference, Brisbane, July 2004, [cited November 6 2017]. Available at http://tucson.ars.ag.gov/isco/isco13/PAPERS%20R-Z/TRAORE.pdf.
- Traoré K, Sidibe DK, Coulibaly H and Bayala J (2017) Optimizing yield of improved varieties of millet and sorghum under highly variable rainfall conditions using contour ridges in Cinzana, Mali. Agriculture and Food Security 6, 11. https://doi.org/10.1186/s40066-016-0086-0.
- Vanlauwe B, Coyne D, Gockowski J, Hauser S, Huising J, Masso C, Nziguheba G, Schut M and Van Asten P (2014) Sustainable intensification and the African smallholder farmer. *Current Opinion in Environmental Sustainability* 8, 15–22.
- Wichelns D (2014) Water productivity: Not a helpful indicator of farm-level optimization [Internet]. Available at http://www.globalwaterforum.org/ 2014/11/11/water-productivity-not-a-helpful-indicator-of-farm-level-optimization/ (Accessed 21 October 21 2019).
- Wooten S (2003) Losing ground: Gender relations, commercial horticulture and threats to local plant diversity in rural Mali. In Howard P (ed.), Women and Plants: Gender Relations in Biodiversity Management and Conservation [Internet]. London: Zed Books [Internet], pp. 229–242. Available at https:// www.academia.edu/34838902/Women\_and\_Plants.\_Gender\_Relations\_ in\_Biodiversity\_Management\_and\_Conservation (Accessed 19 October 2019).