
Marconi Marine sales and service throughout the world






No other organisation on earth can match Marconi's experience in marine electronics - from the birth of radio to the hunt for offshore minerals.

We have the widest range of equipment. We have total capability in marine communication, radar, echosounding, direction-finding and other navigational aids, shipborne sound and colour television systems.

We have more than 350 regional offices, bases and accredited agents throughout the world, providing expert installation service wherever you build and prompt maintenance wherever you sail.

And we provide total back-up from initial planning to on-going administration and the settlement of traffic accounts.

That's our business - exclusively. Call us for whatever you need.



Marconi Marine sales and service

The Marconi International Marine Co. Ltd. Chelmsford, Essex, England

Tel: (0245) 61701 Telex: 99228 · A GEC-Marconi Electronics Company







More than 20 navies and coast guards around the world use Magnavox 1100 series Satellite Navigators. On duty, day in and day out. In submarines, frigates, and coastal patrol boats. The models they use are off-the-shelf commercial production units. The same reliable, hardworking equipment you'd buy for your commercial fleet.

Those navies bought Magnavox for a very good reason. They know Magnavox is number one in satnav because we're number one where it really counts. In reliability.

Commercial Reatures, Military Quality.

Our satnavs are the top performers in the world market. And for good reason. We build them to commercial requirements with high quality components that also

meet the toughest military-grade specifications.

Unmatched Satnav Experience.

That practice has paid off. Since Magnavox pioneered microprocessor-based satnavs in 1976, we've sold more of them than anyone else. More than 4,000 are now in service.



In every type of vessel afloat. From pleasure yachts to supertankers. And the fleets of 26 navies. That's satnav experience no one can equal.

Fast Service Worldwide.

Magnavox reliability is backed by a multi-million-dollar spare parts inventory and the most extensive satnav service organization in the business, with Magnavox-trained technicians in more than 31 countries worldwide. To find out more about why 26 navies have chosen Magnavox, contact Marine Systems Operation, Magnavox Advanced Products and Systems Co., 2829 Maricopa St., Torrance, Calif., U.S.A. 90503. Tel. (213) 328-0770. Telex 696101. Cable MAGNAMAR.

Magnay Advanced in Products and Systems Company

Number One In Satnav



Approach with care.

The Racal-Decca Survey Pilotage Guidance System enables ships' movements in and out of harbours and narrow approach channels to be monitored and guided to a high degree of accuracy, thus improving safety.

On the ship the pilot has a hand-held display which gives him numerical readouts of:

- ■Off-track error
- ■Port/starboard of line indication
- ■Speed over ground
- ■Distance to next turning point
- ■Bearing to acquire or maintain line
- ■Sense of motion across track

The pilot takes aboard this hand held display and a self contained masthead-mounted receiving unit which is simply hauled aloft on a signal halyard. Position data is transmitted ashore to a control centre computer; guidance data is relayed back to the

pilot's hand held display—all by UHF radio link. The shore control centre operator has a VDU presentation of all ships operating within the system. For ships that regularly use a particular port there's a permanent ship's equipment installation available.

One of several Racal-Decca radio positioning systems may be used as the basis of the Racal-Decca Survey Pilotage Guidance System including the well known Hi-Fix/6 equipment. So there's an added advantage in that the Hi-Fix/6 transmissions may be used simultaneously to give high accuracy positioning control for survey, dredging and other marine engineering work in the area.

The Racal-Decca Survey Pilotage Guidance System is a major contribution to the efficiency and safety of port operations. More details from the address below.

طَة

RACAL-DECCA SURVEY LIMITED

RACAL

Kingston Road Leatherhead Surrey KT22 7ND England Tel: Leatherhead 76971 Telex: 928437

Also at Aberdeen Cork Bahrain Bergen Cagnes-sur-Mer Copenhagen Great Yarmouth Houston Jakarta Kuala Lumpur Lagos RiodeJaneiro Rotterdam Santander Singapore Stockholm Sydney Tokyo

(iii)

The Institute of Mathematics and its Applications Conference Series

Mathematical Aspects of Marine Traffic

edited by S. H. Hollingdale

1979, x+252pp., £19.40 (UK only)|\$47.00, 0.12.352450.4

This book contains papers that were presented at a two-day conference held at London University and organized by the Institute of Mathematics and its Applications in collaboration with the Royal Institute of Navigation and several other organizations. The two-fold purpose of the conference was: to bring marine traffic to the attention of applied mathematicians as a rewarding field of research, and to inform marine navigators and technologists of the varied contributions that a mathematical approach can make in their field.

With the post-war growth of marine traffic there has been increasing need for some means of traffic control in congested waters. This usually takes the form of 'linear routeing' as used in the Dover Straits and occasionally of more complex 'areal' arrangements such as are to be found in Tokyo Bay. Most of the studies in this book make use of the technique of mathematical modelling. This enables the effects of changes in the 'real world', for example of traffic density or control procedures, to be examined 'on paper' before operational decisions are taken. Several papers deal with collection and analysis of statistical data on traffic flow or casualties; others with special problems, for example those posed by the Su'ez Canal or Japanese waters.

All prices are subject to change without notice

Academic Press



A Subsidiary of Harcourt Brace Jovanovich, Publishers
London New York Toronto Sydney San Francisco
24–28 Oval Road, London NW1 7DX, England
111 Fifth Avenue, New York, NY 10003, USA

ONLY



AUTOMATIC RADAR PLOTTING AID

Provides the Shipowner a

5 YEAR WARRANTY*



During 1980 the average MTBF was in excess of 9000 hours for all DIGIPLOTS

TRUE RELIABILITY

At the LOWEST COST OF OWNERSHIP

When Full Spares Kit is purchased with equipment, Iotron will provide all replacement parts (inluding spares) and labor for 5 years from date of installation. Standard warranty covers 2 year parts and 1 year labor from date of installation. Full 2 year and 4 year warranties are available with standard and supplementary spares kit.



SYSTEMS DESIGNED FOR SAILORS

>TRON CORPORATION, 5 Alfred Circle, Bedford, Mass., 01730 USA Telephone (617) 275-0340 able: lotron Boston Telex: 6817012

THE INTERNATIONAL HYDROGRAPHIC REVIEW

Half-yearly, 160 pages (approx.) 18 × 27 cm. Price 65 French francs* Yearly subscription 120 French francs*

Among the papers of interest in the July 1981 issue are:

-Nautical astrofix in rectangular coordinates and analytical shifting (transfer) for spaced observations

(A. VASSALLO)

-Horizontal datums for nautical charts

(T. J. Vogel)

-World surface currents from ship's drift observations (C. P. DUNCAN & S. G. SCHLADOW)

PUBLISHED BY THE

INTERNATIONAL HYDROGRAPHIC BUREAU

7. av. President J. F. Kennedy. .B.P. 345 - MC - MONACO

The Bureau also publishes monthly

THE INTERNATIONAL HYDROGRAPHIC BULLETIN

A bilingual journal - English and French - giving news of hydrographic activities worldwide. Lists in detail charts published by Member States of the International Hydrographic Organization, and contains a selective bibliography of recent works in the fields of hydrography, descriptive oceanography, navigation, cartography, etc.

> Approx. 30 pages, 21 × 30 cm, 8.50 French francs per copy* Yearly subscription: 85 French francs*

> > * Postage extra in all cases

'NAVIGATION (USA)'

Navigation, the quarterly Journal of the American Institute of Navigation, is available to Members of the Institute at a reduced subscription of £7.00 a year. Volume 27, No. 3 (Fall 1980) contains the following papers.

Optimal Processing of GPS Signals

E. M. Copps, G. J. Geier, W. C. Fidler and P. A. Grundy

Flight Test Investigation of Loran-C for Civil Aviation Applications R. H. Pursel

Evaluation of Loran-C for Non-Precision Approach Applications E. D. McConkey

The Design and Evaluation of Complex Systems: Application to a Man-Machine Interface for Aerial Navigation

D. B. Beringer

Design of an Adaptive Autopilot for Commercial Marine Use

A. L. Coleman and B. P. Wang

John Churchman and the Longitude Problem

Charles H. Cotter

Analysis of Helicopter Operations and the Use of MLS in the Offshore Environment

R. Loh

The Institute's Professional Forum

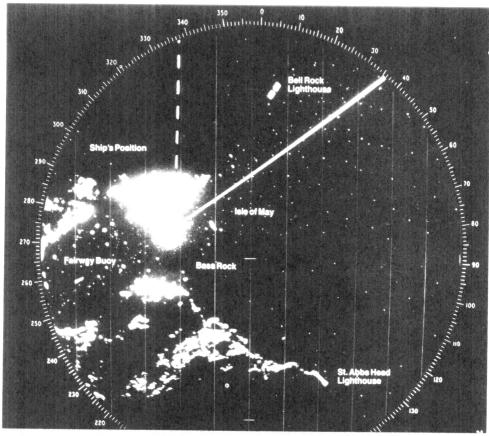
W. L. Abler

The Institute's Professional File

'NAVIGATION' No. 114

Navigation (Paris), the quarterly Journal of the French Institute of Navigation, is available to Members of the Institute at the preferential subscription rate of £10.00. The April 1981 issue contains the following papers.

- I. Les nouveautés techniques
 - 1 Le SINTAC et ses performances en localisation, par LJ. MILOSEVIC, M. RONSIN et J.-C. CHARAVIT
 - 2 Emploi des signaux Decca monofréquence pour la localisation à grande distance, par J. D. LAST
 - 3 Le MLS Un exemple d'utilisation du microprocesseur, par B. LÉTOQUART et J.-M. SKRZYPCZAK
- II. LA CHRONIOUE DU NAVIGANT
 - 1 Les perspectives de l'utilisation civile du Navstar/G.P.S., par W. C. EULER et L. J. JACOBSON
 - 2 Utilisation des INS en percée dirigée indirecte, par G. DUGUET
 - 3 Épuration et dépollution des hydrocarbures, par P. MARCHAND
 - 4 Une traversée mouvementée, par M. W. RICHEY
 - 5 Un calculateur d'orientation polaire, par J. HAMELIN
- III. Informations
- IV. CHRONIQUE DES LIVRES ET REVUES



Courtesy of Northern Lighthouse Board


Like having a signpost in the middle of the sea

All the signs point to the success of Marconi's new Seawatch Accord radar beacon.

It's a step ahead of any Seawatch racon we've so far developed, because the new beacon automatically tunes each response to 'accord' with the frequency of interrogation. So the racon's coded response signal shows up faster and firmer on radar screens, with no doubts about identity and location.

The new Seawatch Accord is just one of a new range of Marconi radar beacons and transponders for use around the world.

As racons they mark marine hazards, traffic separation schemes, oil rigs (where special Zone 2 models are



available) and lighthouses. Use them as transponders on fishery support ships, patrol aircraft, submarine cable layers and to protect valuable seismic cables.

Weatherproof and virtually maintenance-free like all Seawatch racons they are suitable for operation in exposed marine conditions.

X no longer marks the spot. It's been replaced by a racon from Marconi.

For information about racons. marine transponders and other Marconi Radar products, please contact:

Marconi Radar Systems Limited. New Parks, Leicester LE3 1UF, England. Telephone: 0533 871481 Telex: 34551.





THE JOURNAL OF NAVIGATION

Volume 34 1981

PUBLISHED UNDER THE AUTHORITY OF THE COUNCIL EDITED BY M. W. RICHEY

THE ROYAL INSTITUTE OF NAVIGATION

AT THE ROYAL GEOGRAPHICAL SOCIETY

1 KENSINGTON GORE, LONDON SW7 2AT

SCOTTISH ACADEMIC PRESS LTD., 33 MONTGOMERY STREET, EDINBURGH EH7 5JX

THE ROYAL INSTITUTE OF NAVIGATION

PATRON

H.R.H. THE PRINCE PHILIP DUKE OF EDINBURGH, KG, KT, OM

OFFICERS AND COUNCIL 1980-81

PRESIDENT

Captain R. Maybourn

VICE-PRESIDENTS
Captain G. Dudley
W. H. McKinlay

HONORARY TREASURER
Mrs. M. Pera

CHAIRMAN OF THE TECHNICAL COMMITTEE Dr. J. F. Kemp

CHAIRMAN OF THE MEMBERSHIP AND FELLOWSHIP COMMITTEE Rear-Admiral D. W. Haslam, CB, OBE

Other Members of Council

Captain B. H. G. M. Baynham, RN (ret) Squadron Leader D. W. Broughton, RAF Commander A. E. Fanning, MBE, DSC, RN (ret) E. R. Hargreaves Commander P. Le Pla, RN Commander M. R. H. Llewellyn, RD, RNR (ret)
Wing Commander E. Matthews,
OBE, RAF (ret)
Commander J. Paton, RN (ret)
M. G. Pearson
W. P. Robinson, MBE

DIRECTOR
M. W. Richey, MBE

CONTENTS

ARCTIC NAVIGATION PAST, PRESENT AND FUTURE. R. MAYBOURN	1
A CRYOGENIC NUCLEAR MAGNETIC RESONANCE GYROSCOPE. SUSAN P.	
Potts and John Preston	19
MARINE TRAFFIC FLOW AND CASUALTIES ON THE HUMBER. T. G. COLDWELL	. 38
THE PROGRAMMED TRAVERSE LIGHT. N. L. SPOTTISWOODE AND R. B.	
Richardson	53
POLITICAL ASPECTS OF THE CHARTING OF THE SEAS. T. C. HAILE	61
AIRLINE NAVIGATION PLANNING. D. M. PAGE	68
THE EVALUATION OF AIRCRAFT COLLISION PROBABILITIES AT INTERSECTING	
AIR ROUTES. D. A. Hsu	78
THE FLIGHT ASSESSMENT AND APPLICATIONS OF DME/DME. R. C. RAWLINGS	103
CHARACTERIZING CROSS-TRACK ERROR DISTRIBUTIONS FOR CONTINENTAL	
JET ROUTES, Neil W. Polhemus and Dale Livingston	134
BANDED CONTOUR CHARTS (Forum). A. J. WRIGHT	142
THE ESTIMATION OF COLLISION RISK FOR MARINE TRAFFIC (Forum). A. N.	
COCKCROFT	145
THE ANALYSIS OF GREAT-CIRCLE TRACKS (Forum). M. L. JOFEH	148
SOME COMMENTS ON NAVIGATION IN THE RED SEA (Forum). R. A. CAHILL .	150
RECENT DEVELOPMENTS IN MARINE SIMULATION. J. A. H. PAFFETT	165
THE VALIDATION OF RADAR AND SIMULATOR RESULTS. R. G. CURTIS AND	
M. J. BARRATT	187
PERSONALITY FACTORS AND SHIP HANDLING BEHAVIOUR. J. HAGART AND	
C. M. Crawshaw	202
THE FREQUENCY OF OVERTAKING MANOEUVRES IN SHIPPING LANES.	
W. G. P. LAMB	207
A COMPARISON OF SAFETY RECORDS. A. N. Cockcroft	215
COLLISION AVOIDANCE AS A GAME OF CO-ORDINATION. W. P. CANNELL .	220
INTEGRATION OF NAVIGATIONAL INFORMATION IN AIRCRAFT. V. DAVID	
Hopkin	240
A TABLE OF LATITUDE PARTS. R. WILLIAMS	247
THE TROUBLESOME VOYAGE. MICHAEL RICHEY	251
SOLO NAVIGATION IN A LIGHT AIRCRAFT. D. CYSTER	260
PRE-COMPUTED FLIGHT PLANNING IN AUSTRALIA. P. C. S. JACKSON	269
THE INSTRUMENTS OF NAVIGATION. CHARLES H. COTTER	280
A COLLISION AVOIDANCE SYSTEM. T. DEGRÉ AND X. LEFÈVRE	294
THE USE OF RADAR IN POLAR AREAS. BIRGER BISKOPSHAVN	303
THE LONDON YEARS OF FELIPE BAUZÁ: SPANISH HYDROGRAPHER IN EXILE,	
1823–1834. URSULA LAMB	319
THE OPTIMUM SPEED OF SHIPS. P. M. ALDERTON	341
THE MEASUREMENT OF SHIP SPEED AND ITS APPLICATIONS. W. D. G. BARKER	356
EDMUND GUNTER (1581-1626). CHARLES H. COTTER	363
MONITORING ARCTIC ICE MOVEMENTS WITH SATELLITE DOPPLER. A. HITTEL	368
MARINE TRAFFIC OFF THE COAST OF EAST ANGLIA. R. F. CHALK, S. C. DARE	
AND G. R. G. LEWISON	379
ROUTING IN THE ENGLISH CHANNEL. A. N. COCKCROFT	392
WERE COMPASSES USED IN ANTIQUITY? W. E. MAY	414

CONTENTS

HYP	ERBOLIC (ORIGI	NS. C.	Pow	ELL		•	•				•		•	424
THE	RELATIO	N BE	TWEE	N AI	RCRA	FT .	FUEL	RESE	RVES	AN	ND N	IAVIGA	TIC	ON.	
	V. W. ATT	wooli	_												437
CAL	CULATOR	S FOR	MAR	INE N	IAVIC	ATI	ON. B	. D'O	LIVEII	RA					452
A SIN	APLE RAD	AR FC	R NA	VIGA [*]	TION	ACC	URAC	Y ME	ASUI	REM	ENTS	. S. Na	GAO	KA,	
	E. Yoshioi	A ANI	P. T.	Мит	o										462
PRO	BABILITY	MODE	LS FO	RNA	VIGA	TIO	NAL D	ATA	(Foru	ım).	J. B.	Parke	R		470
PRO	GRAMMEI	O TRA	VERS	e lig	HT (F	orun	n). S . 1	Ratcl	.IFFE						471
VALI	DATION	OF I	RADAI	R SIM	1ULA	TOR	RESU	JLTS	BY	CO	MPAF	RISON	W	ITH	
	OBSERVAT	ΓΙΟNS	OF (OVER	TAKI	NG	MANO	DEUV	RES	ΑT	SEA	(Forun	1).	P. V	
	Davis .														471

THE ROYAL INSTITUTE OF NAVIGATION

THE OBJECT of the Institute is to unite in one body those who are concerned with or who are interested in the science and art of navigation. Membership is not restricted to those who hold professional qualifications, but is open to others who wish to further the aims of the Institute.

By coordinating the knowledge and achievements of marine and air navigators, scientists and those associated with the development and production of navigational equipment, the work of the Institute is directed towards raising the standard of navigation. In the field of education it is the aim of the Institute to bring practical navigators into contact with teachers and research workers to increase a common appreciation of the issues involved. It is an object of the Institute to encourage research in equipment and methods; through its publications it gives a wide circulation to original work on navigation so that new developments and suggestions can be appreciated by those most directly concerned with them.

The activities of the Institute include the holding of monthly meetings to discuss specific problems, the publication of a Journal and of other works concerned with different aspects of navigation, and such other activities as the Council may deem necessary to promote knowledge in navigation and its associated sciences.

The Journal of Navigation is issued free to all Members and contains a full account of the Institute's proceedings. It prints the papers which are presented at meetings, together with their ensuing discussion, and other original papers contributing to the science of navigation. It also contains record of current navigational work, reviews of important books, and general papers of interest to navigators and those with similar interests.

The work of the Institute is coordinated with that of similar societies abroad, whose proceedings are available to members.

Membership. There are five classes of membership of the Institute:

- (1) HONORARY MEMBERS, who shall be distinguished persons upon whom the Council may see fit to confer an honorary distinction.
- (2) FELLOWS, who shall be members, of at least three years' standing who, in the opinion of the Council, have made a contribution of value to navigation.
- (3) MEMBERS, who shall be persons over twenty-one years of age who can satisfy the Council of their interest in navigation.
- (4) STUDENT MEMBERS, who shall be persons under twenty-five years of age studying with a view to making navigation, or an allied interest, their career.
- (5) CORPORATE MEMBERS, who shall be companies, universities, navigation schools, government departments and other organizations, here and abroad, who are directly or indirectly interested in the science of navigation. Corporate Members are entitled to send representative to all Institute meetings and to receive six copies of the *Journal*, and other publications. They are encouraged to take an active part in the Institute's work. Applications should be sent by letter addressed to the Director.

Subscriptions. Annual subscriptions to the Institute are payable in advance as follows:

Members and Fellows					1.0	£17.00
Student Members .	•	•	•	•		£7.00
Corporate Members			121			£140.00

The Institute's financial year begins on 1 July. Members in any category who are elected after 1 January in any year are only due for one half of their subscription until 1 July, when the full subscription for the next year becomes due.

Printed in Great Britain at the University Press Cambridge https://doi.org/10.1017/S0373463300047949 Published online by Cambridge University Press