Research Article



From the earliest farmers to the first urban centres: a socio-economic analysis of underground storage practices in north-eastern Iberia

Georgina Prats^{1,2,*}, Ferran Antolín¹ ^[] & Natàlia Alonso²

¹ Integrative Prehistory and Archaeological Science, Department of Environmental Sciences, University of Basel, Switzerland

² Grup d'Investigació Prehistòrica, Department of History, University of Lleida, Catalonia, Spain

* Author for correspondence: 🗷 georgina.pratsferrando@unibas.ch



The evolution of storage features in prehistory has been linked to larger socio-economic and demographic changes. The investigation of such an evolution in the archaeological record, however, is restricted in scope, both geographically and chronologically. This article offers a comparative approach to understanding the development of Neolithic to Late Iron Age (*c.* 5600–50 BC) farming communities in north-eastern Iberia, based on diachronic changes in the volume and shape of underground storage silos. Results indicate that variations in silo capacity and morphology correlate with archaeological evidence for long-term socio-economic changes within these prehistoric and protohistoric farming communities.

Keywords: Mediterranean, Iberian Peninsula, Neolithic, Bronze Age, Iron Age, agricultural production, storage silos

Introduction

The adoption and development of crop-storage features, notably silos, among early agricultural populations are linked to profound changes in social and economic organisation and in demographic and settlement patterns (e.g. Halstead 1989, 2014; Bogaard 2017). Archaeological research, however, has so far only examined the variation in storage features in specific geographic locations or periods, and hence limited our ability to understand long-term trends on a broader spatial scale.

Received: 8 March 2019; Revised: 4 August 2019; Accepted: 14 August 2019

[©] Antiquity Publications Ltd, 2020. This is an Open Access article, distributed under the terms of the Creative Commons Attribution licence (http://creativecommons.org/licenses/by/4.0/), which permits unrestricted re-use, distribution, and reproduction in any medium, provided the original work is properly cited.



Figure 1. Storage silos: 1) experimental silo from Els Estinclells, Verdú, Lleida (Camp d'Experimentació Protohistòrica, CEP); 2) ethnographic silo from Tikopia, Melanesia, Oceania (Kirch 1980: 46, fig. 5); 3) cross-section of an archaeological silo from Els Vilars, Arbeca, Lleida (Grup d'Investigació Prehistòrica, GIP-UdL); 4) silo and pit excavated below its base at Can Gambús, Sabadell, Barcelona (Roig & Coll 2005); 5) assemblage of four silos in a dwelling at L'Era del Castell, El Catllar, Tarragona (Molera et al. 2000: 12, fig. 4); 6) example of a 'silo field' at La Rosella, Tàrrega, Lleida (Escala et al. 2011).

Crop-storage techniques include the use of containers, such as amphorae or sacks, and structures, such as granaries (e.g. Gransar 2001). This article focuses on the specific category of pits or underground silos, which are designed to control atmospheric conditions (Figure 1). These features are by far the most common type of storage technology attested archaeologically in the Mediterranean area (Sigaut 1988; Frere-Sautot 2006), and they are the only features that allow for large-scale quantitative analyses of volumetric capacity, informed by consideration of silo shape, to provide insight into the cultural, technological and economic organisation of agricultural societies.

Underground silos are generally considered to have functioned as containers for storing plant products, particularly cereals (e.g. Sigaut 1978), and they are most often characterised by their shape and volume. Traditionally, their morphology is determined by a combination of factors (e.g. Reynolds 1988; Prats 2017), and has been linked to their underlying geology and the product intended for storage (Sigaut 1978; Villes 1981). Several interpretations explaining variability in silo volume have been advanced. Smaller storage pits, for example, may have been used by a family or household, while larger silos are linked to collective use (e.g. Vaquer 1989: 83). Ethnographic studies suggest that volume may relate to the type of product being stored, or to the yield of a particular harvest (e.g. Alonso *et al.* 2017: 47; Arranz *et al.* 2017: 73). Thus, the literature tends to identify a direct relationship between silo capacity and the production of adjacent fields. Other scholars emphasise the symbolic nature of new techniques within prehistoric societies (Bradley 2005). In this perspective, the shape and volume of a silo potentially reflect social norms transmitted from generation to generation. The construction of a storage pit is therefore neither a random act, nor is it always designed to maximise efficiency. Ethnographic studies ascribe the digging of silos

to both men (Murdock 1967) and women (Alonso 2016: 33), suggesting that the latter play a crucial role in fashioning storage structures associated with domestic structures, while men construct the larger pits that exceed the needs of individual households (i.e. for the community).

In this article, we demonstrate that an evaluation of the shape and capacity of underground storage features offers important insights into socio-economic change. Our study area comprises the north-eastern Iberian Peninsula (Catalonia and Andorra), and the chronological framework ranges from the earliest agricultural communities of the Neolithic (*c*. 5600 BC) to the emergence of urban societies in the Iberian period (or Second Iron Age), in the sixth to second centuries BC (Ruiz & Molinos 1998; Bonet-Rosado & Mata-Parreño 2015; Sanmartí 2015), and to the expansion of the Roman Empire (*c*. 50 BC). This long time span allows us to evaluate the evolution of storage techniques at a domestic scale, as well as across periods of major change. These include successive episodes of agricultural extensification (the process of decreasing farming input relative to land area) that were the prerequisite for urban development in the Mediterranean and the introduction of technological innovations, such as ploughing and metalworking. Despite the extended period under consideration, we believe that these different agrarian societies can be compared on the basis of storage capacity, as each was based on a predominantly self-sufficient economic model.

Theoretical model: storage and socio-economic context

Several approaches can be used to assess the average annual production capacity of a household unit (defined as a unit of economic and social cooperation; see online supplementary material (OSM)), that is, the quantity of grain necessary to maintain a family for a year. Ethnographic research suggests this to be between 1000 and 3000 litres of grain (e.g. Clark & Haswell 1966: 49; Kramer 1982; Halstead 2014: 162), allowing a margin for possible losses, including those incurred during processing. Archaeological work at the Neolithic site of Çatalhöyük in central Anatolia indicates an average storage capacity of approximately 1000 litres (Bogaard *et al.* 2009: 661), a value similar to that observed in the Iberian Peninsula for more recent periods (Alonso 1999: 231; Pérez 2013: 141).

Household production, however, varies by socio-economic context, as households respond to changing circumstances. In general, large households represent an adaptation to situations in which production among members is diversified, and the quantity of resources is highly variable over time. By contrast, small households often practise a form of production that is uniform among its members; there is no pooling of products; or it is not shared because production between individuals is so diverse that pooling would only benefit some household members (Wilk & Rathje 1982: 622–24). Vaquer's research (1989: 83) suggests that domestic silos in Iron Age southern France contain less than 3000 litres, while larger examples represent collective reserves.

The clear variation in household units and production across different socio-economic contexts reinforces the need for robust parameters to interpret storage capacity. To address this, we focus on average and maximum silo capacities, the aim being to identify significant changes in the household production of grain over time in north-eastern Iberia (Table 1).

656

Table 1. Theoretical scheme indicating the capacity of silos by type of socio-economic organisation based on the archaeological evidence in the study area (Prats 2017).

Group	Type of agriculture	Type of settlement	Level of decision- making	Silo location	No. of silos per site	Average silo capacity	Maximum silo capacity	Ownership of produce
1	Subsistence agriculture (intensive)	Scattered	Household	Storage inside the settlement	Low (approximately 20)	= Average productivity of one of the fields of a household	= Maximum productivity of the fields of a household	Household
2	Subsistence agriculture (intensive)	Grouped (semi-scattered)	Household	Storage inside the settlement	Medium (approximately 50)	= Average productivity of one of the fields of a household	= Maximum productivity of the fields of one or more households	Household
3	Surplus agriculture (extensive)	Grouped (semi-scattered)	Chief or household	Storage inside the settlement	High (<50)	= Average surplus of a household	= Surplus accumulated by several households	Household/ collective
4	Surplus agriculture (extensive)	Concentrated (settlement)	Chief	Specialised storage space	High (<100) silo fields	= Average surplus of a household	= Surplus that can exceed the production of a settlement/ community	Household/ elites

Chronological periods	No. of sites	Average silos per site	Max. no. of silos per site	No. of silos	No. of silos— morphology	No. of silos— volume
Early Neolithic (5600–4500 cal BC)	15	3	17	50	46	42
Middle Neolithic (4500–3200 cal BC)	33	5	36	163	151	142
Late Neolithic–Chalcolithic (3200–2300 cal BC)	19	6	43	109	101	102
Early Bronze Age (2300–1300 cal BC)	43	11	173	454	427	391
Late Bronze Age (1300–750/700 cal BC)	27	11	96	299	292	119
Early Iron Age (750/700–575/550 BC)	29	13	78	374	362	142
Early Iberian Period (575/550–450/400 BC)	9	8	27	76	74	41
Middle Iberian Period (450/400–200 BC)	52	7	83	370	339	291
Late Iberian Period (200–50 BC)	73	7	42	537	492	379

Table 2. Absolute totals of sites and silos per period, and number of silos used in the morphological and volumetric study, including their average size and maximum number per site.

Storage features and methods

The current study is based on a corpus of 2500 storage features from 300 sites (Prats 2017). These include 300 silos from Neolithic sites, 750 from Bronze Age sites and more than 1300 from Iron Age and Iberian period sites (Table 2). All were recorded following previously published identification criteria, including an index of the upper diameter and preserved depth of the silos (e.g. Carozza *et al.* 2005).

The typological classification of underground silos is based on their profile in section, and is divided into two major categories (Reynolds 1988: 85): a) closed or converging; b) open or cylindrical. These categories can be further separated into subtypes (Figure 2). To simplify the current study, we do not take into account subtypes represented by fewer than 50 structures, reducing silo diversity to six morphological types: bell-shaped, cylindrical, spherical, ellipsoidal, hemispherical and divergent bell-shaped (Prats 2013: 103).

The volumetric capacity of a silo is given by its shape and calculated by geometric formulae (e.g. Prats 2017: 122–23). Inevitably, however, the storage pits' actual capacities are underestimated, as most silos do not have an exact geometric shape and their walls (especially around the silos' openings) suffer from erosion (Bogaard *et al.* 2009: 661). It must also be noted that only features exceeding a depth of 0.35m were considered to represent storage pits (following Beeching *et al.* 2010: 148).

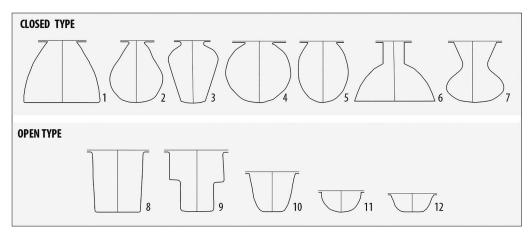


Figure 2. Morphological types and subtypes of silos. Closed types: 1) bell-shaped; 2) biconcave; 3) bottle; 4) spherical; 5) ellipsoidal; 6) funnel; 7) biconical. Open types: 8) cylindrical; 9) bicylindrical; 10) divergent bell-shaped; 11) hemispherical; 12) trapezoidal (figure by G. Prats).

Results

The number of storage pits varies by period. Overall, we observe an increase in the mean and median capacity values of storage pits over time $(r^2 = 0.90$ for the mean and 0.97 for the median) (Figure 4). The average and total numbers of silos per site in the Early Neolithic (5600–4500 cal BC) is relatively low (Table 2). This period is dominated by cylindrical silos (Figure 3 & Table S1 in OSM) with an average capacity of 575 litres (Figure 4), and maximum volumes of almost 2000 litres. Both the number of features (Table 2), comprising mainly bell-shaped pits (Figure 3), and their average capacity (almost 800 litres) increase (Figure 4) during the Middle Neolithic (4500–3200 cal BC).

While there are fewer sites documented for the Late Neolithic and Chalcolithic periods (3200–2300 cal BC), those recorded have higher numbers of silos, with higher maximum volumes (of up to approximately 4000 litres) (Figure 4). The Early Bronze Age (2300–1300 cal BC) saw the introduction of ellipsoidal silos to complement the characteristic bell-shaped and cylindrical examples. The average and maximum number of storage pits per site increases (Table 2), with average capacity over 1000 litres (Figure 4) and maximum capacity exceeding 7000 litres. The Late Bronze Age (1300–750/700 cal BC) sees a decrease in the number of settlements and silos, but the average number of the latter per site remains stable (Table 2), and the average volume increases remarkably (to 2063 litres) compared with earlier periods (Figure 4).

The average number of silos per settlement in the Early Iron Age (750/700–575/550 BC) increases in comparison to the previous periods (Table 2). Moreover, at this time, bell-shaped silos were the most prevalent morphology (Table S1 in the OSM), with an average volume of 2251 litres (Figure 5) and a maximum capacity exceeding 7000 litres (Figure 4). The onset of the Iberian period (Early Iberian; 575/550–450/400 BC) coincides with a reduction in both the number of sites with storage pits and a marked decrease in the number of such features per

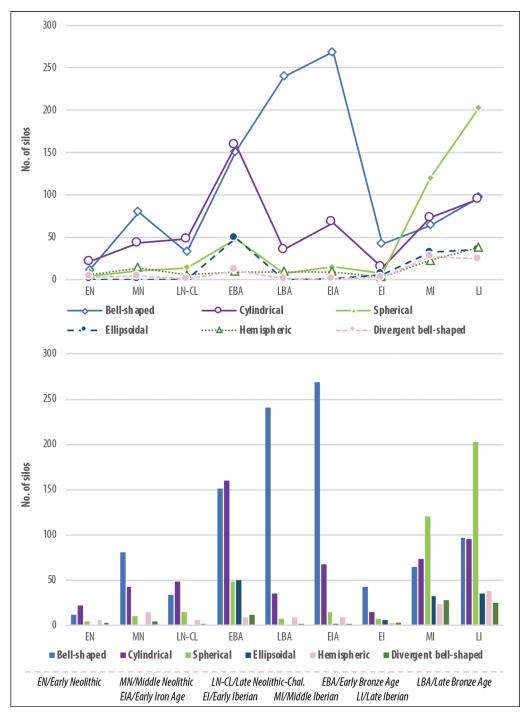


Figure 3. Line chart illustrating changes in silo shape by period (figure by G. Prats).

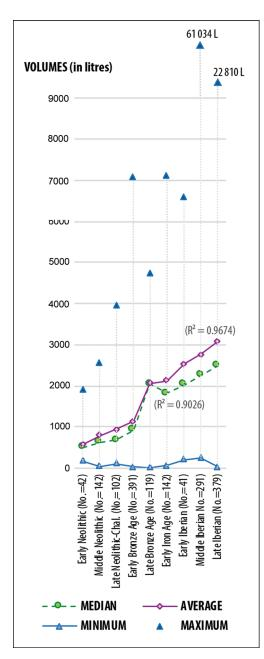


Figure 4. Graph showing the medians and averages, and minimum and maximum values of silos by period (figure by G. Prats).

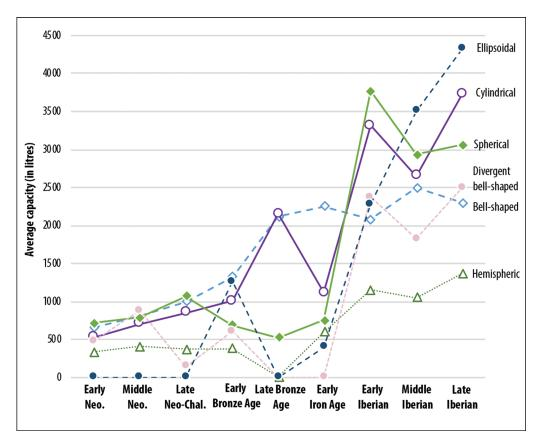
site (see Table 2). Unlike those of the previous period, cylindrical and spherical silos have the highest average volumes (3310 and 3772 litres, respectively), initiating a trend that remains stable throughout the Iberian period (Figure 5). There is also a general rise in average capacity to 2529 litres (Figure 4).

The Middle Iberian period (450/ 400-200 BC) is characterised by a proliferation of settlements with silos and an increase in the number of storage pits per site (Table 2), with a maximum of 83 silos per site and an average volume of 2769 litres (Figure 4). Their maximum capacity increases greatly, with one exceptional example containing 61 034 litres. This is also one of the periods with the greatest variety in silo types (Figure 3), the spherical variant being the most commonly encountered (Figures 3 & 6). Finally, the Late Iberian phase (200-50 BC) is marked by an increasing number of settlements with silos (Table 2) and an increase in domestic production evidenced by an average silo capacity of 3080 litres, a value surpassing that of the previous phases (Figure 4). While spherical silos now clearly dominate (n = 203; Table S1 in the OSM), ellipsoidal pits contain the highest average volume (4325 litres) for this period (Figure 5).

Discussion

The modest volumes (<600 litres) observed for the Early Neolithic period suggest small, domestic and self-sufficient agricultural units scattered throughout north-

eastern Iberia. The cultivation of a variety of cereals, such as naked wheat (*Triticum aesti-vum/durum*), barley (*Hordeum vulgare*) and hulled wheat (*Triticum monococcum/dicoccum*) (Antolín 2016), implies that the domestic units possessed several small storage features,



From the earliest farmers to the first urban centres: underground storage practices in north-eastern Iberia

Figure 5. Average capacity (in litres) by silo type and period (figure by G. Prats).

each destined to contain a specific crop, suggesting, as noted by some authors, production on a small scale (Antolín 2016; Terradas *et al.* 2017). Nonetheless, the maximum volumetric value (up to approximately 2000 litres) indicates either a capacity to generate a certain amount of surplus, a considerable variability in annual productivity or the existence of larger or cooperative household units.

The Middle Neolithic increase in the number of features and their capacity may indicate the presence of larger settlements. The higher average and maximum capacity values suggest a greater crop yield, due either to more intensive fertilisation or irrigation, or to improved climatic conditions. Unfortunately, the dearth of weeds in the carpological record and lack of stable isotope analyses of crop remains prevent us from testing these hypotheses (Antolín 2016).

The current evidence indicates a decrease in settlement size during the Late Neolithic– Chalcolithic, and a tendency to reoccupy mountainous areas. This could be linked to a climatic change towards greater aridity in the study region at the outset of this period (Barceló 2008). This reduction in settlement size has even led specialists to question whether climatic change affected the ability of communities to generate surpluses (Soriano 2010: 144). The Late Neolithic decrease in agricultural productivity has been the subject of debate for

CHRONOLOGICAL PERIODS										
Ea	rly Neolithic	Middle Neolithic	Late Neolithic - Chal.	Early Bronze Age	Late Bronze Age	Early Iron Age	Early Iberian	Middle Iberian	Late Iberian	
560	00 - 4500 cal BC No. = 13	4500 - 3200 cal BC No. = 33	3200 - 2300 cal BC No. = 16	2300 - 1300 cal BC No. = 43	1300 - 750/700 BC No. = 26	750/700 - 575/550 BC No. = 28	575/550 - 450/400 BC No. = 9	450/400 - 200 BC No. = 52	200 - 50 BC No. = 57	
	40%	79%	53%	40%	81%	76%	67%	38%	32%	
1	53%	52%	68%	60%	44%	48%	56%	40%	48%	
	20%	24%	26%	30%	11%	28%	33%	56%	63	
				21%		3%	33%	35%	23%	
_ _	33%	27%	16%	19%	22%	17%	11%	27%	26%	
	7%	12%	5%	16%	4%	3%	11%	23%	21%	
_	MORPHOLOGY MORPHOLOGY BELL-SHAPED CYLINDRICAL CYLINDRICAL ELLIPSOIDAL DIVERGENT BELL-SHAPED				% percentage of each frequency in re number of	lation to the	less 25 % betw 25% - 50 %	reen 50% - 75 %		

Figure 6. Diagram showing the various silo types with regard to the number of sites (figure by G. Prats).

© Antiquity Publications Ltd, 2020

https://doi.org/10.15184/aqy.2019.153 Published online by Cambridge University Press

662

other areas of Europe (e.g. Stevens & Fuller 2012; Bishop 2015). Our findings from storage structures in north-eastern Iberia, however, led to an alternative interpretation. Although the number of silos and settlements containing them (Table 2) decreased, and sites with great concentrations of storage pits disappeared, the average number and maximum volume (up to approximately 4000 litres) of silos per site (Figure 4) increased slightly. This growth in volume could reflect collective use, or greater production capacity possibly linked to larger households and an increased availability of labour (Wilk & Rathje 1982: 622).

The Early Bronze Age saw the appearance of large settlements (Alonso & López 2000) and major increases in the average and maximum number of silos per site (Table 2). This corresponds to a growth in the number of settlements occupied by a larger number of domestic units. Some scholars have proposed that this period coincided with innovations such as short-term (annual or biannual) fallow periods, the use of draught animals and ploughing (e.g. Alonso 1999: 288). It is also possible that high-status individuals were able to accumulate a surplus.

The silo phenomenon during the Late Bronze Age appears to follow a new trajectory (Prats in press), in which each domestic unit increased its productivity thanks to the expansion of arable land (less labour, more land; Netting 1993). This hypothesis is supported by zooarchaeological data that indicate a gradual change in the pattern of slaughter (of older cattle) resulting from the progressive specialisation of livestock as draught animals (Albizuri *et al.* 2011: 24) and agricultural extensification.

During the Early Iron Age, the previous increase in the number of silos at some sites gives way to the so-called phenomenon of 'silo fields' (large clusters of storage pits in a separate area of a settlement; see the OSM). The maximum storage capacity reached on some sites transcends the scale associated with the domestic domain and achieved a level compatible with the production of a surplus for exchange (Asensio *et al.* 2002). Moreover, bell-shaped silos are clearly dominant (Figure 6)—a widespread phenomenon also noted elsewhere in Europe (Cunliffe 1991; Croutsch *et al.* 2011; Gašpar 2013). This increase in capacity stems from a cereal-based agricultural system (already known in the Bronze Age), alongside a diversification in the types of millet (Alonso & Bouby 2017) and the use of spring-sown and short-cycle crops.

The archaeological and archaeobotanical data available for the Early Iberian period are scarce (López *et al.* 2011). It is possible that during this period the domestic nucleated unit evolved into a larger unit designed to increase productivity (Table S2 in the OSM). While cooperation between nuclear households cannot be discounted, this period is a pivotal moment in agricultural practice, which includes the introduction of iron farming tools, the potter's wheel and hand-driven rotary querns—all factors that altered both the volume and means of production (Alonso 1999).

The scenario changes once again in the Middle Iberian period, which, from its outset, is characterised by a very high density and concentration of rural settlements, combined with an extensive agricultural exploitation of the region (e.g. Sanmartí 2015). Some sites even contain large silo fields, usually extending beyond the settlement area, that are interpreted as spaces designated for the storage of agricultural and animal products. The extremely high maximum capacity values suggest that produce was reserved for commercial exchange within a complex hierarchical society (Asensio 2013). The observed increase in spherical, ellipsoidal and

cylindrical pits may indicate that the need for greater storage capacity is linked to the silos' changing shapes (Figures 5–6).

As for the Late Iberian period, some scholars consider that the Roman arrival could have reduced the ability of the local elites to concentrate and hoard cereal production (Burch & Sagrera 2009: 82). This could explain the maximum capacity of 22 820 litres (Figure 4)— a smaller value than that of the previous phase.

Conclusion

This study reveals that foodstuff storage was an essential element in the socio-economic trajectory of prehistoric and protohistoric north-east Iberia, and that further research in other regions is required to deepen our understanding of this development and to test our theories concerning the diachronic fluctuations in silo type and storage capacity. Furthermore, our research clarifies that changes in silo morphology over time can be linked to both wideranging cultural phenomena and to technological requirements (i.e. the need to increase storage capacity).

Our results show that while the increase in average storage capacity is usually coupled with an increase in maximum values, smaller silos continued to be used. It is therefore plausible that there were no uniform exploitation strategies in any of the periods. This is especially true for the Late Bronze Age onwards, and thus equal access to subsistence resources and produce by all households cannot be assumed. As our study does not cover the full range of scenarios for the arrangement, typology and capacity of underground storage facilities, further research is necessary. For example, silo phenomena different from those observed in our study exist elsewhere, such as the thousands of Iron Age storage pits in Central Europe (Biel 2015). Interpretation of the socio-economic implications of these requires further theoretical consideration.

This study also correlates variations in average and maximum silo volume with changes in agriculture and domestic unit productivity. The range of silos with average capacities below 1000 litres concurs with other archaeological evidence for small, self-sufficient households, presumably practising intensive small-scale farming. Storage pits with capacities of between 1000 and 3000 litres reflect, as attested by other indicators, more complex societies; these were possibly organised in larger household units or in cooperative structures, and practised extensive farming characterised by crop-rotation systems, the use of draught animals and the provision of specialised storage areas outside the settlements.

Our use of quantitative values to define storage capacity has been identified on the basis of the dataset available for north-eastern Iberia. Nevertheless, the results seem to be consistent with studies of nearby regions. An average capacity of 830 litres for the Neolithic period, for example, has been documented in eastern Iberia (Gómez *et al.* 2004). Gransar (2001) proposes 4300 litres as the average capacity for Iron Age silos in France. The values in Late Iron Age (fifth to third centuries BC) Germany are lower, with average and maximum capacities of 3000 and 3500 litres, respectively (Biel 2015). The significance of citing these values lies in the use of average values rather than the volumes of single features.

Our study identifies a dynamic, diachronic trend in maximum storage capacity, showing a dramatic increase from the Neolithic (with silos containing up to 2000 litres) to the Late Iron Age, when some silos contain up to 20 000, or even 60 000 or 80 000 litres (Asensio *et al.* 2009). Although we are aware of possibly larger-capacity storage pits (of up to 10 000 litres; Pérez 2013) in the Neolithic in eastern Iberia, the high values we document in the Late Iron Age are remarkable in comparison with other regions. This emphasises the importance and impact of trade or exchange on the agricultural development of north-eastern Iberia. Similarly, Iron Age silos in Britain (400–100 BC) can contain up to 12 500 litres (Sharples 1991). In France, figures of 6000–14 000 litres of maximum capacity are cited for the Late Iron Age (Viand *et al.* 2008; Levillayer *et al.* 2013); silos of up to 8000 litres are documented around the first century BC, and up to 13 000 and 16 000 litres around the first century AD (Cayn *et al.* 2017).

We contend that measuring the volume and shape of the numerous storage pits excavated all over Europe can reveal patterns of exploitation of the landscape over the *longue durée*. In our region, that pattern includes diversified approaches to agricultural production over the last five millennia BC, and a general increase in storage capacity with dramatic leaps in the Early Bronze and Iron Ages reflecting increased social complexity. We hope that this study will serve to encourage future systematic analyses of storage features from other regions of Europe and beyond.

Acknowledgements

This study is based on the doctoral research of Georgina Prats (2017, University of Lleida), which was financed by grants FI-2011 and SGR2017-1714 from the Generalitat de Catalunya. The research is linked to two projects supported by the Spanish Ministry of Economy and Competitiveness: 'Production, Consumption and Power in the Segre Valley and in the North-western Mediterranean During the 3rd to 1st Millennium BC' (HAR2012-36877, PI: Emili Junyent) and 'Farming and Food Practices, Settlements and Domestic Spaces: Relations and Evolution in the Plains of the Southern Pyrenees (3rd-1st millennium BC)' (HAR2016-78277-R, PI: Natàlia Alonso). The writing of this article was funded by the Swiss National Science Foundation project 'Small Seeds for Large Purposes: an Integrated Approach to Agricultural Change and Climate During the Neolithic in Western Europe' (AgriChange) (PP00P1_170515, PI: Ferran Antolín). T.J. Anderson helped to translate the article into English.

Supplementary material

To view supplementary material for this article, please visit https://doi.org/10.15184/aqy. 2019.153

References

ALBIZURI, S., N. ALONSO & F.J. LÓPEZ CACHERO. 2011. Economia i canvi social a Catalunya durant l'edat del bronze i la primera edat del ferro, in S. Valenzuela-Lamas, N. Padrós, M.C. Belarte & J. Sanmartí (ed.) *Economia agropecuària i canvi* social a partir de les restes bioarqueològiques: el primer millenni aC a la Mediterrània occidental: actes de la V Reunió Internacional d'Arqueologia de

Calafell 16–18 April 2009 (Arqueo Mediterrànea 12): 11–36. Barcelona: Universitat de Barcelona.

- ALONSO, N. 1999. *De la llavor a la farina: els processos agrícoles protohistòrics a la Catalunya Occidental* (Monographies d'Archéologie Méditerranéenne 4). Lattes: Centre National de la Recherche Scientifique.
- 2016. En busca del trabajo de las mujeres en la cultura pre- y protohistórica, in A. Delgado & M. Picazo (ed.) Los trabajos de las mujeres en el mundo antiguo: cuidado y mantenimiento de la vida: 23–36. Tarragona: Institut Català d'Arqueologia Clàssica.
- ALONSO, N. & L. BOUBY. 2017. Plant resources from the Bronze Age and the first Iron Age in the north-western arc of the Mediterranean Basin. *Comptes Rendus Palevol* 16: 363–77. https://doi.org/10.1016/j.crpv.2017.01.004
- ALONSO, N. & J.B. LÓPEZ. 2000. Minferri (Juneda, les Garrigues): un nou tipus d'assentament a l'aire lliure a la plana occidental catalana, durant la primera meitat del segon milleni cal. BC. *Tribuna d'Arqueologia* 1997–1998: 279–306.
- ALONSO, N., F. CANTERO, D. LÓPEZ, R. JORNET,
 E. MONTES, G. PRATS & S. VALENZUELA. 2017.
 Etnoarqueología de la basura: almacenaje en silos y su reaprovechamiento en la población Ouarten de El Souidat (el Kef, Túnez), in J. Fernández,
 J.A. Mujika, A. Arrizabalaga & M. García (ed.) Miscelánea en homenaje a Lydia Zapata Peña (1965–2015): 37–61. Bilbao: Universidad del País Vasco.
- ANTOLÍN, F. 2016. Local, intensive and diverse? Early farmers and plant economy in the north-east of the Iberian Peninsula (Advances in Archaeobotany 2). Groningen: Barkhuis.

https://doi.org/10.2307/j.ctt20p56hs

- ARRANZ, A., J.J. IBÁÑEZ & L. ZAPATA. 2017. La explotación de plantas en el Jabal Al-Arab (sur de Siria) una aproximación etnobotánica, in
 J. Fernández, J.A. Mujika, A. Arrizabalaga & M. García (ed.) *Miscelánea en homenaje a Lydia Zapata Peña (1965–2015)*: 63–82. Bilbao: Universidad del País Vasco.
- ASENSIO, D. 2013. El poblament rural en les comunitats ibèriques del nord-est de la Península Ibèrica entre els segles VI i III aC. Documents d'Archéologie Méridionale 36: 321–28.
- Asensio, D., J. Francès & E. Pons. 2002. Les implicacions econòmiques i socials de la

concentració de reserves de cereals a la Catalunya costanera en època ibèrica. *Cypsela* 14: 125–40.

- ASENSIO, D., X. CELA, C. MIRÓ, M.T. MIRÓ & E. REVILLA. 2009. El nucli ibèric de Montjuïc: les sitges de Magòria o de Port. Barcelona. *Quarhis: Quaderns d'Arqueologia i Història de la Ciutat de Barcelona* 5: 15–85.
- BARCELÓ, J.A. 2008. La incertesa de les cronologies absolutes en Arqueologia: probabilitat i estadística. *Cypsela* 17: 23–33.
- BEECHING, A., J.L. BROCHIER, S. RIMBAULT & J. VITAL. 2010. Les sites à fosses circulaires du Néolithique et de l'Âge du bronze ancien en moyenne vallée du Rhône: approches typologiques et fonctionnelles, implications économiques et sociales, in A. Beeching, E. Thirault & J. Vital (ed.) *Économie et société à la fin de la préhistoire: actualité de la recherche* (Documents d'Archéologie en Rhône-Alpes et en Auvergne 34): 147–69. Lyon: ALPARA: Maison de l'Orient et de la Méditerranée.
- BIEL, J. 2015. Die eisenzeitliche Siedlung in der Flur Reps und andere vorgeschichtliche Fundstellen von Eberdingen-Hochdorf (Kreis Ludwigsburg). Stuttgart: Landesamt für Denkmalpflege im Regierungspräsidium Stuttgart.
- BISHOP, R.R. 2015. Did Late Neolithic farming fail or flourish? A Scottish perspective on the evidence for Late Neolithic arable cultivation in the British Isles. *World Archaeology* 47: 834–55.

https://doi.org/10.1080/00438243.2015. 1072477

- BOGAARD, A. 2017. The archaeology of food surplus. World Archaeology 49: 1–7. https://doi.org/10.1080/00438243.2017. 1294105
- BOGAARD, A. *et al.* 2009. Private pantries and celebrated surplus: storing and sharing food at Neolithic Çatalhöyük, central Anatolia. *Antiquity* 83: 649–68.

https://doi.org/10.1017/S0003598X00098896

BONET-ROSADO, H. & C. MATA-PARREÑO. 2015. Who lives there? Settlements, houses and households in Iberia, in A. Knapp & P. van Dommelen (ed.) *The Cambridge prehistory of the Bronze and Iron Age Mediterranean*: 471–87. Cambridge: Cambridge University Press. https://doi.org/10.1017/CHO9781139028387. 034

© Antiquity Publications Ltd, 2020

BRADLEY, R. 2005. *Ritual and domestic life in prehistoric Europe*. Abingdon: Routledge.

BURCH, J. & J. SAGRERA. 2009. *Els sitjars: excavacions arqueològiques a la muntanya de Sant Julià de Ramis*. Girona: Universitat de Girona i Ajuntament de Sant Julià de Ramis.

CAROZZA, L., C. GEORJON & A. VIGNAUD (ed.). 2005. La fin du Néolithique et les débuts de la métallurgie en Languedoc central: les habitats de la colline du Puech Haut à Paulhan, Hérault (Archives d'Écologie Préhistorique 3). Toulouse: Archives d'Écologie Préhistorique.

CAYN, P., J. KOTARBA, C. PELLECUER,
H. POMARÈDES & D. LOPEZ. 2017.
Céréaliculture, élevage et viticulture en Languedoc méditerranéen: nouvelles données pour une relecture des systèmes de production en Gaule Narbonnaise, in F. Trément (ed.) Produire, transformer et stocker dans les campagnes des Gaules romaines: problèmes d'interprétation fonctionnelle et économique des bâtiments d'exploitation et des structures de production agro-pastorale (Suppléments Aquitania 38): 215–37. Bordeaux: Fédération Aquitania.

CLARK, C. & M. HASWELL. 1966. *The economics of* subsistence agriculture. London: Macmillan.

CROUTSCH, C., W. TEGEL, T. NICOLAS,
É. PASCUTTO, C. LEPROVOST, M. BILLOT,
B. GRATUZE, T. LOGEL & O. PUTELAT. 2011. Les sites protohistoriques d'Erstein 'Grasweg-PAE' (Alsace, Bas-Rhin): l'occupation
Rhin-Suisse-France Orientale. *Revue* Archéologique de l'Est 60: 83–146.

CUNLIFFE, B. 1991. *Iron Age communities in Britain*. London: Routledge.

ESCALA, O., A. MOYA, E. TARTERA & A. VIDAL. 2011. El jaciment de la Rosella (Tàrrega, Urgell): un camp de sitges associat a un hàbitat de l'ibèric tardà (segles II i I a. de la n. e.). *Urtx* 25: 212–41.

FRERE-SAUTOT, M.-C. (ed.). 2006. Des trous ... Structures en creux pré- et protohistoriques. Actes du Coll. de Dijon & Baume-les-Messieurs, 24–26 mars 2006 (Préhistoires 12). Montagnac: Monique Mergoil.

GAŠPAR, A. 2013. Obilné jamy v praveku Slovenska [Cereal pits in prehistoric Slovakia]. Unpublished BA dissertation, Constantine the Philosopher University, Nitra.

Góмez, M. *et al.* 2004. El yacimiento de Colata (Montaverner, València) y los 'poblados de silos' del IV milenio en las comarcas centromeridionales del País Valenciano. *Recerques del Museu d'Alcoi* 13: 53–128.

GRANSAR, F. 2001. Le stockage alimentaire à l'âge du Fer en Europe tempérée. Unpublished PhD dissertation, Université Paris I Panthéon-Sorbonne.

HALSTEAD, P. 1989. The economy has a normal surplus: economic stability and social change among early farming communities of Thessaly, Greece, in P. Halstead & J. O'Shea (ed.) *Bad year economics: cultural responses to risk and uncertainty:* 68–80. Cambridge: Cambridge University Press. https://doi.org/10.1017/CBO9780511521218.006

 2014. Two oxen ahead: pre-mechanized farming in the Mediterranean. Chichester: Wiley-Blackwell.

KIRCH, P. V. 1980. Polynesian prehistory: cultural adaptation in island ecosystems: oceanic islands serve as archaeological laboratories for studying the complex dialectic between human populations and their environments. *American Scientist* 68: 39–48.

KRAMER, C. 1982. Village ethnoarchaeology: rural Iran in archaeological perspective. New York: Academic.

LEVILLAYER, A., A. BORVON & J.-Y. HUNOT. 2013. Du Hallstatt final à La Tène ancienne en Anjou: les batteries de structures de stockage de Luigné et de Cizay-la-Madeleine (Maine-et-Loire). *Revue Archéologique de l'Ouest* 30: 113–42. https://doi.org/10.4000/rao.2086

LÓPEZ, D., S. VALENZUELA-LAMAS & J. SANMARTÍ. 2011. Economia i canvi socio-cultural a Catalunya durant l'edat del ferro, in
S. Valenzuela-Lamas, N. Padrós, M.C. Belarte & J. Sanmartí (ed.) Economia agropecuària i canvi social a partir de les restes bioarqueològiques: el primer millenni aC a la Mediterrània occidental. Actes de la V Reunió Internacional d'Arqueologia de Calafell 16–18 April 2009 (Arqueo Mediterrànea 12): 71–92. Barcelona: Universitat de Barcelona.

MOLERA, S., A. OLLÉ, P. OTIÑA, J.M. VERGÈS & J. ZARAGOZA. 2000. L'Era del Castell (El Catllar): un assentament de la primera Edat del Ferro al Camp de Tarragona. *Tribuna d'Arqueologia* 1997–1998: 7–17.

Микроск, G.P. 1967. Ethnographic atlas: a summary. *Ethnology* 6: 109–236. https://doi.org/10.2307/3772751

NETTING, R. 1993. Smallholders, householders: farm families and the ecology of intensive, sustainable agriculture. Stanford (CA): Stanford University Press.

PÉREZ, G. 2013. La agricultura en el País Valenciano entre el VI y el I milenio a.C. Unpublished PhD dissertation, Universitat de València.

PRATS, G. 2013. Typological and functional approach to the negative structures of the Bronze Age site of Minferri (Juneda, les Garrigues): storage and preservation in western Catalonia. *Revista d'Arqueologia Ponent* 23: 89–126.

 2017. L'emmagatzematge en sitja entre el neolític i l'època ibèrica (del 5500 ANE al I ANE): aproximació socioeconòmica a les comunitats del nord-est de la Península Ibèrica. Unpublished PhD dissertation, Universitat de Lleida.

 In press. Underground silo storage during the Late Bronze and Early Iron Ages: an approach to the different realities of the northeast of the Iberian Peninsula. *Journal of Archaeological Science: Reports.*

REYNOLDS, P.J. 1988. Arqueologia experimental: una perspectiva de futur. Barcelona: Eumo Editorial.

Roig, J. & J.M. Coll. 2005. Intervenció arqueològica a Can Gambús 1 (Sabadell, Vallès Occidental): memòria campanyes Maig 2003– Desembre 2005. Unpublished report. Servei d'Arqueologia i Paleontologia, Generalitat de Catalunya, Barcelona.

RUIZ, A. & M. MOLINOS. 1998. *The archaeology of the Iberians*. Cambridge: Cambridge University Press.

SANMARTÍ, J. 2015. Long term social change in Iron Age northern Iberia (c. 700–200 BC), in B. Knapp & P. van Dommelen (ed.) *The Cambridge prehistory of the Bronze and Iron Age Mediterranean*: 454–70. Cambridge: Cambridge University Press. https://doi.org/10.1017/CHO9781139028387. 033

SHARPLES, N.M. 1991. Maiden Castle: excavations and field survey 1985–1986 (Archaeological Report 19). London: English Heritage. SIGAUT, F. 1978. Les réserves de grains à long terme: techniques de conservation et fonctions sociales dans l'histoire (Publications de l'Université de Lille III). Paris: Maison des Sciences de l'Homme.

 – 1988. A method for identifying grain storage techniques and its application for European agricultural history. *Tools & Tillage* 6: 3–32.

SORIANO, I. 2010. Producción metalúrgica prehistórica en el nordeste de la Península Ibérica (mediados del IV–II milenio cal ANE): aportaciones cronoculturales, tecnológicas y funcionales. Unpublished PhD dissertation, Universitat Autònoma de Barcelona.

STEVENS, C.J. & D.Q. FULLER. 2012. Did Neolithic farming fail? The case for a Bronze Age agricultural revolution in the British Isles. *Antiquity* 86: 707–22.

https://doi.org/10.1017/S0003598X00047864

TERRADES, X., R. PIQUÉ, A. PALOMO, F. ANTOLÍN, O. LÓPEZ, J. REVELLES & R. BUXÓ. 2017. Farming practices in the Early Neolithic according to agricultural tools: evidence from La Draga Site (north-eastern Iberia), in O. García-Puchol & D. Salazar-García (ed.) *Times of Neolithic transition along the Western Mediterranean*: 199–220. Cham: Springer. https://doi.org/10.1007/978-3-319-52939-4_8

VAQUER, J. 1989. Silos et stockage du grain à Carsac, in J. Guilaine, J. Vaquer & G. Rancoule (ed.) *Carsac et les origines de Carcassone*: 83. Carcassone: Musée des Beaux-Arts de la Ville de Carcassonne.

VIAND, A., A. GINETTE & D. BARDEL. 2008. L'habitat hallstattien de Milly-la-Forêt ' Le Bois Rond' (Essonne). *Revue Archéologique d'Ile-de-France* 1: 133–68.

VILLES, A. 1981. Les silos de l'habitat protohistorique en Champagne crayeuse, in M. Gast & F. Sigaut, *Les techniques de conservations des grains à long terme II*: 194–225. Paris: Éditions du Centre national de la recherche scientifique.

WILK, R.R. & W. RATHJE. 1982. Household archaeology. American Behavioural Scientist 25: 617–40. https://doi.org/10.1177/000276482025006003