# The JOURNAL of NAVIGATION

Vol. 29, no. 1 January	1976
Navigation and Technology Presidential Address by G. E. Beck	ı
Nautical Astronomy and the Mercator Principle CHARLES H. COTTER	14
Route Finding by Desert Aborigines in Australia DAVID LEWIS	2 1
Manœuvres in Fog Compatible with the Collision Regulat O. I. MITROFANOV	ions 39
The Course of Navigation Douglas J. LINDSAY	49
Navigation for the Fishing Industry GREGORY HAINES	57
On Error Distributions in Navigation O. D. Anderson	69
Misalignment Angle and Calibration of a Two-component Electromagnetic Log M. J. R. FASHAM	76
An Automated Integrated Ship's Bridge Layout C. ABRAMOWSKI	8 2
FORUM	
Rate and Ratio in Radar Collision Avoidance J. VENDRELL	90
Education and the Sea L. W. J. FIFIELD	93
Automatic Radar Plotting Systems F. J. WYLIE	94
Multiple Sun Sights with One Reduction JOHN P. BUDLONG	95
Further Comments on the Calculation of Position Line Data with a Computer Calculator JOHN A. READ	97
Record	100
Reviews	106

#### THE ROYAL INSTITUTE OF NAVIGATION AT THE ROYAL GEOGRAPHICAL SOCIETY I KENSINGTON GORE LONDON SW7

SCOTTISH ACADEMIC PRESS LTD., 25 PERTH STREET, EDINBURGH EH3 5DW

PRICE TWO POUNDS FIFTY (£2.50)

#### THE ROYAL INSTITUTE OF NAVIGATION

Patron H.R.H. THE PRINCE PHILIP DUKE OF EDINBURGH, K.G., K.T., O.M.

#### **OFFICERS AND COUNCIL 1975-6**

President Sir Edward Fennessy, C.B.E.

> Vice-Presidents Captain B. J. Calvert Mrs. Mary Pera

Honorary Treasurer Lieut-Cmdr. R. B. Richardson,

Chairman of the Technical Committee Captain R. Maybourn

Chairman of the Membership and Fellowship Committee Captain C. H. Cotter

Other Members of Council

Prof. A. N. Black Rear Admiral D. W. Haslam, O.B.E. A. H. Jessell Dr. J. F. Kemp S. Ratcliffe Group Captain H. L. Sheppard, R.A.F. F. S. Stringer Captain R. J. Turner Captain A. J. R. Tyrrell Lieut.-Cmdr. D. W. Waters

Director M. W. Richey, M.B.E.

Secretary D. Nicolson

#### The Journal of Navigation

THE Journal is published quarterly by the Institute and is edited by M. W. RICHEY. It contains original papers contributing to the science of navigation, including those presented at meetings of the Institute together with the ensuing discussion. In addition the Journal includes a record of current navigational work, reviews of important books, and other matters of concern to those interested in navigation. The views expressed in the Journal are not necessarily those of the Institute, or of any organization or department to which the authors may belong. Crown Copyright may be reserved.

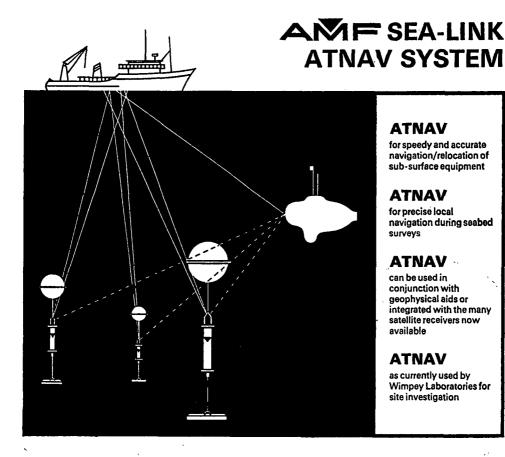
The *Journal* is issued free to all members of the Institute. It is sold to the public at two pounds fifty per copy or, by subscription, at ten pounds fifty per annum (post free) and may be obtained through all booksellers and Scottish Academic Press Ltd., 25 Perth Street, Edinburgh EH3 5DW. Back numbers dated two years prior to the current volume may be obtained from William Dawson & Sons, Ltd., (Back Issues Department), Cannon House, Folkestone, Kent.

Enquiries for advertising space should be addressed to the Institute offices.

The postal address of the Institute is The Royal Institute of Navigation, at The Royal Geographical Society, 1 Kensington Gore, London SW7. (Telephone: 01-589 5021).


Volumes of the *Journal* can be bound for two pounds. The parts should be sent to William Clowes & Sons Ltd., 15 Cavendish Square, London, W1M oHT.

### Key to exploration



ATNAV is obtainable from Marconi Space and Defence Systems Limited, specialists in underwater systems, and sole UK Distributors and European Servicing Agents for AMF Sea-Link Equipment.

Marconi Space and Defence Systems Limited Naval and Ocean Engineering Division Chobham Road, Frimley, Camberley, Surrey. Telephone: Camberley (0276) 63311 Telex: 85289 Telegrams: Spadef, Camberley.



A GEC-Marconi Electronics Company

### SEA-LAND SELECTS DIGIPLOT

### COLLISION AVOIDANCE FOR 12 CONTAINERSHIPS





FULLY AUTOMATIC MARINE RADAR PLOTTER

- Chartlike presentation on bright 16" CRT display.
  Automatic acquisition and tracking.
- Automatic acquisition and tracking.
  Automatic plotting continuously updated without the second second
- manual assistance. • Potential collision threats assessed at a glance at
- Automatic CPA Alarm and trial manauver facili-
- · World-wide Installation and service.



IOTRON CORPORATION + 5 ALFRED CIRCLE + SEDFORD, MA. U.S.A. CABLE: IOTRON BOSTON + TELEX: 82-3426

### INTRODUCING





AUTO-<u>MATE</u><sup>o</sup>, lotron's modular bridge data system, is a complete integrated bridge automation package that applies the most advanced computer techniques to the solution of the demanding problems which confront operators of today's ships. lotron Corporation, manufacturer of DIGIPLOT, the world's leading marine collision avoidance equipment, has developed AUTO-<u>MATE</u> as an evolutionary extension to the capabilities of DIGIPLOT. This new system will provide the same efficient and easy use as DIGIPLOT.

### DUAL FUNCTIONS -DUAL COMPUTERS

#### ANTI-COLLISION

#### DIGIPLOT®

NEW FEATURES

- BRIGHT INTRINSIC RADAR PICTURE
- TRUE MOTION-TRIAL MANEUVER
- COMPUTER DRAWN CHART LINES FROM NAV SYSTEM

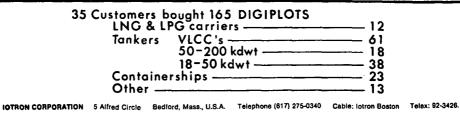
NAVIGATION

#### 

- AUTOMATIC WORLD WIDE POSITION FIXING FROM SAT-NAV & SKYWAVE CORRECTED OMEGA
- DECCA-LORAN C CHART LINE POS-ITIONING FOR COASTAL HAZARD AVOIDANCE
- DIGIPILOT ADAPTIVE AUTOPILOT


#### 

• OPTIONAL RECORDING




https://doi.org/10.1017/S0373463300043265 Published online by Cambridge University Press

### DECCA for the greater efficiency and safety of ships at sea



## INFALLIBILITY



## PREDICTOR II-the most advanced marine radar in the world

Radar plotting is as easy as pressing a button. 'Predictor' radar tracks and plots every target on the screen continuously, automatically and with infallible accuracy. True or relative tracks are presented as 4 plots equally spaced in time, up-dated every 10 seconds.


And before you alter course or speed, 'Predictor' will work out the new triangle of velocities for every target and plot the *impending* situation—before you alter.

Marconi Marine radar

The Marconi International Marine Co. Ltd. Chelmsford Essex England Tel (0245) 61701 Telex 99228 • A GEC-Marconi Electronics Company



## DEPENDABILITY



### RADIOLOCATOR-radar designed throughout for simplicity and reliability

Conventional . . . yes, but the best of its kind. 'Radiolocator' gives you really dependable, workaday radar at the right price. Solid-state circuitry. Only two thermionic devices—a long-life magnetron.

Solid-state circuitry. Only two thermionic devices—a long-life magnetron and choice of 12-inch or 16-inch CRT. All normal marine radar facilities, plus true bearing indication, are standard; and options include True Motion, compass stabilisation, reflection plotter, dual displays, and full or partial interswitching of dual installations.

### Marconi Marine radar

The Marconi International Marine Co. Ltd. Chelmsford Essex England Tel (0245) 61701 Telex 99228 • A GEC-Marconi Electronics Company



COMMUNICATION NAVIGATION RADAR SOUND AND TV

### **USEFUL BOOKS ON NAVIGATION**

### AND SHIPPING LAW

### NICHOLLS'S SEAMANSHIP AND NAUTICAL KNOWLEDGE

Revised by H. H. Brown, D.S.C., R.D. Extra Master £6.75 Per post £7.37

### **RADAR OBSERVER'S HANDBOOK**

By WILLIAM BURGER, M.Sc. (Wales) Extra Master £4.80 Per post £5.09

### THE DOCKS REGULATIONS 1934 EXPLAINED

Revised by CHARLES A. COTTER, B.Sc. Extra Master 75p Per post 95p

### SHIPBROKERS AND THE LAW

By E. J. EDWARD, LL.B. (Lond.) £1.50


Per post £1.80

### NICHOLLS'S CONCISE GUIDE VOLUME I

Revised by H. H. BROWN, D.S.C., R.D. Extra Master £8.00 Per post £8.62

Catalogue "N", giving further titles and details, free on request.

### BROWN, SON & FERGUSON, LTD., 52 DARNLEY STREET, GLASGOW, G41 2SG



### 'NAVIGATION'

NAVIGATION (Paris), the quarterly Journal of the French Institute of Navigation, is available to Members of the Institute at the preferential subscription rate of  $\pounds_{5,00}$  per annum. The October 1975 issue contains the following papers.

I. LES NOUVEAUTES TECHNIQUES-

- 1. Transformation d'un gyro compas stabilisé en navigateur inertiel par C. REMUZZI & A. LEHRER (Sperry Gyroscope Cy)
- 2. Le point astronomique sans éphémérides par P.H.
- 3. La navigation de surface par J. PLAIGNAUD (ITA)
- 4. Le premier système anti-collision sol, opérationnel pour la navigation aérienne: le GP.W.S. par F. BENOIT (STNA)

II. CHRONIQUE DU NAVIGANT-

- 1. La navigation des petits bateaux par M. W. RICHEY (suite et fin)
- 2. Le service des Phares & Balises par J. PRUNIERAS
- 3. L'OMEGA et le système hybride "OMEGA-INERTIE" par J. DARVENNE & R. DEBRAS
- Navigation au plus près des batiments phéniciens par J. C. DEMERLIAC

III. INFORMATIONS-

IV. CHRONIQUE DES LIVRES & REVUES-

### THE INTERNATIONAL HYDROGRAPHIC REVIEW

160 pages (approx), 18×27 cm. Price 50 French francs.

Among the papers of navigational interest in the number of January 1976 are :

- -- Developments in narrow-beam echo-sounders (S. B. MACPHEE)
- Identified submerged objects (JAMES DAWSON)
- Satellite navigation in hydrography (R. M. EATON et al.)
- Chart design considerations for the navigators of today and tomorrow (A. J. KERR)
- 500 years of graphical and symbolical representation on marine charts (G. S. RITCHIE)

PUBLISHED BY THE

#### **INTERNATIONAL HYDROGRAPHIC BUREAU**

Avenue Président J. F. Kennedy, Monte-Carlo, Monaco

#### The Bureau also publishes monthly

### THE INTERNATIONAL HYDROGRAPHIC BULLETIN

A bi-lingual journal — English and French — giving news of hydrographic activities worldwide. Lists in detail all new charts published by Member States of the International Hydrographic Organization, and contains an extensive monthly bibliography on Oceanography, Navigation, etc.

> Approx. 30 pages, 21 × 30 cm Yearly subscription: 60 French Francs Individual issue: 6 French Francs

### **Institute Publications**

### The Haven Finding Art

by E. G. R. Taylor.

'A better book on the art of navigation down to Captain Cook's days has not been written in the English language.' (*Mariner's Mirror.*)

This new edition contains an appendix by Joseph Needham, F.R.s., on the history of navigation in China. (Hollis & Carter, £2.50. Members £2.00 plus postage.)

### The Use of Radar at Sea

A Handbook on Marine Radar. (Hollis & Carter, £3.75 plus postage.)

### The Geometrical Seaman

An illustrated work on early navigational instruments, by E. G. R. Taylor & M. W. Richey. (Hollis & Carter,  $\pounds_{1}$ ,  $\mathfrak{s}_{0}$  plus postage.)

### The Mathematical Practitioners of Tudor and Stuart England

by E. G. R. Taylor.

(Cambridge University Press, £10.00 Members £8.50 plus postage.)

An account of the ideas, instruments and methods in navigation and surveying between 1485 and 1715 with lists of the mathematical practitioners with biographical notes and details of their work.

### In the Wake of the Torrey Canyon: Reflections on a Disaster

by L. Oudet

An investigation of all the implications for shipping today of the great oil-spill of 1967. (Hollis & Carter,  $\pounds_{1\cdot00}$ . Members 75 p plus postage.)

