Cambridge Prisms: Coastal Futures

www.cambridge.org/cft

Review

Cite this article: Reimann L, Vafeidis AT and Honsel LE (2023). Population development as a driver of coastal risk: Current trends and future pathways. *Cambridge Prisms: Coastal Futures*, **1**, e14, 1–12 https://doi.org/10.1017/cft.2023.3

Received: 18 July 2022 Revised: 09 January 2023 Accepted: 11 January 2023

Keywords:

Coastal population development; Population exposure; Coastal risk; Shared Socioeconomic Pathways (SSPs); Social vulnerability

Author for correspondence: Lena Reimann, Email: lena.reimann@vu.nl

Population development as a driver of coastal risk: Current trends and future pathways

Lena Reimann¹, Athanasios T. Vafeidis² and Lars E. Honsel²

¹Institute for Environmental Studies (IVM), Vrije Universiteit Amsterdam, Amsterdam, The Netherlands and ²Department of Geography, Kiel University, Kiel, Germany

Abstract

Coastal areas are subject to hazards that can result in severe impacts due to the high concentration of people and assets in exposed locations. While climate-induced sea-level rise will exacerbate these hazards in the course of the 21st century, future dynamics in socioeconomic development will play an important role in driving impacts – as well as adaptation responses – in particular in countries with rapid population growth in low-lying coastal areas. Here, we synthesize the current state of knowledge related to current and future population development in coastal locations and the underlying trends in socioeconomic development affecting coastal impacts at continental to global scales. Currently, 2.15 billion people live in the near-coastal zone and 898 million in the low-elevation coastal zone globally. These numbers could increase to 2.9 billion and 1.2 billion, respectively, depending on the socioeconomic scenario (i.e., Shared Socioeconomic Pathway [SSP]) considered. Nevertheless, although these numbers indicate a rapid increase in exposure of population and assets to coastal hazards, they bear limited information about the actual impacts as they do not include information on the vulnerability of coastal population. Based on these insights, we stress the need to account for dynamics in socioeconomic development in coastal risk assessments, including exposure as well as vulnerability, and additionally exploring potential feedbacks due to adaptation responses and migration decisions. Last, we propose action points for future work that can inform long-term coastal planning for managing coastal risks.

Impact statement

Coastal risks will increase in the course of the 21st century due to climate change, the future impacts of which will largely be driven by socioeconomic developments in coastal locations. Coastal zones have been attractive for human settlement for centuries, resulting in higher population growth in coastal compared to inland locations. Globally, these trends are expected to continue in the future, resulting in an increase in coastal exposure, the extent of which depends on changes in socioeconomic conditions that drive population growth and coastal migration processes. These processes have thus far not been accounted for in continental- to global-scale coastal risk assessments in a systematic manner. Beyond illustrating the need to mainstream the use of socioeconomic scenarios to explore future coastal exposure, this review highlights the importance to additionally account for aspects of social vulnerability in assessing coastal risks, including socioeconomic characteristics of exposed populations (e.g., age, education levels, and ethnicity), adaptation responses, and migration decisions. Furthermore, more systematic reporting of data and methods used in such assessments is necessary to enable comparison of the outcomes of various continental- to global-scale studies. By establishing hotspots of exposure and vulnerability, the results of such assessments can inform coastal policies and risk management strategies that are sustainable under a wide range of coastal futures.

© The Author(s), 2023. Published by Cambridge University Press. This is an Open Access article, distributed under the terms of the Creative Commons Attribution licence (http:// creativecommons.org/licenses/by/4.0), which permits unrestricted re-use, distribution and reproduction, provided the original article is properly cited.



Introduction

Coastal areas are susceptible to various natural and climatic hazards such as coastal erosion, saltwater intrusion into soils and coastal aquifers, and coastal flooding due to extreme sea levels (Brown et al., 2013; Oppenheimer et al., 2022). In particular, in river mouth locations, these coastal hazards can be compounded by fluvial (i.e., river) flooding due to increased river discharge during conditions of heavy precipitation or increased snow melt upstream (Zscheischler et al., 2020). Furthermore, coastal areas are increasingly prone to pluvial (i.e., rain) flooding as a consequence of soil sealing and altered hydrology associated with urbanization (Dodman et al., 2022). These hazards are expected to aggravate in the course of the 21st century and well beyond as climate change gradually leads to changes in precipitation patterns and river discharge regimes, as well as to rises in sea levels, thus resulting in an increase in

the frequency and intensity of coastal flooding and other coastal hazards (IPCC, 2021; Oppenheimer et al., 2022).

The impacts of these hazards can be significant due to the high concentration of population and assets in exposed areas as coastal regions have historically been attractive locations for human settlement, for example, for trading, fisheries, and tourism (Neumann et al., 2015; Kummu et al., 2016). Future socioeconomic development will determine the severity of coastal impacts in places where high increases in population and urbanization levels are expected, thereby leading to an increase in coastal assets (Merkens et al., 2016; Hoornweg and Pope, 2017). Impacts are largely driven by the socioeconomic trajectory taken (Rohat, 2018; Rohat et al., 2019): more equitable development and high economic growth will likely result in an increase in coastal assets (hence exposure) globally, while high inequalities and dampened economic growth may result in high population growth, particularly in poorer countries, with large shares of vulnerable populations affected during extreme events, particularly due to a lack of adaptive capacity (Hinkel et al., 2014; 2018). Additionally, human-induced land subsidence related to groundwater extraction and exploitation of oil or gas reservoirs (Shirzaei et al., 2021) as well as the weight of buildings (Nicholls et al., 2011) further exacerbates coastal risks, particularly in delta regions (Nicholls et al., 2021; Magnan et al., 2022). The uncertainties in future impacts related to future changes in socioeconomic conditions in the coastal zone can be explored with the help of socioeconomic scenarios such as the Shared Socioeconomic Pathways (SSPs), which are the current standard socioeconomic scenarios used in climate change research (O'Neill et al., 2020; Box 1).

Although the importance of socioeconomic development in driving coastal impacts is well established, future changes in impacts are often assessed by combining future hazard projections with current population numbers, particularly at continental to global scales (e.g., Muis et al., 2017; Kulp and Strauss, 2019); or by accounting for the dynamics of socioeconomic development, but without considering differences in attractiveness between inland and coastal locations (e.g., Hinkel et al., 2014; Brown et al., 2016; Nicholls et al., 2018; Vafeidis et al., 2019). Few studies, however, do account for internal migration processes such as rural–urban and inland–coastal migration (e.g., Neumann et al., 2015; Merkens

Box 1. The Shared Socioeconomic Pathways (SSPs).

The SSPs are one component of the current scenario framework in climate change research, which consists of climate scenarios (Representative Concentration Pathways, RCPs), socioeconomic scenarios (SSPs), and climate policy scenarios (Shared Policy Assumptions, SPAs) (van Vuuren et al., 2014; O'Neill et al., 2020). Five SSPs describe plausible alternative trends in global-scale societal development in the course of the 21st century based on their socioeconomic challenges for mitigation and adaptation (O'Neill et al., 2014; Figure 1). Each SSP has an underlying narrative that qualitatively describes a broad range of socioeconomic developments in the form of a story (O'Neill et al., 2017). In SSP1, challenges are low as society develops sustainably; in SSP2, historic patterns in socioeconomic development continue, leading to moderate challenges; SSP3 has high challenges due to resurgent nationalism and limited global cooperation; SSP4 has high challenges for mitigation. Several key variables of socioeconomic development have been quantified with the help of the assumptions described in each SSP narrative, resulting in national-level projections of population, age, education (KC and Lutz, 2017), urbanization (Jiang and O'Neill, 2017), and Gross Domestic Product (GDP) (Crespo Cuaresma, 2017; Dellink et al., 2017) until 2100. These projections as well as their underlying qualitative assumptions provide boundary conditions for downscaling exercises that account for trends such as internal migration and urban development patterns, which influence the spatial distribution of the population.

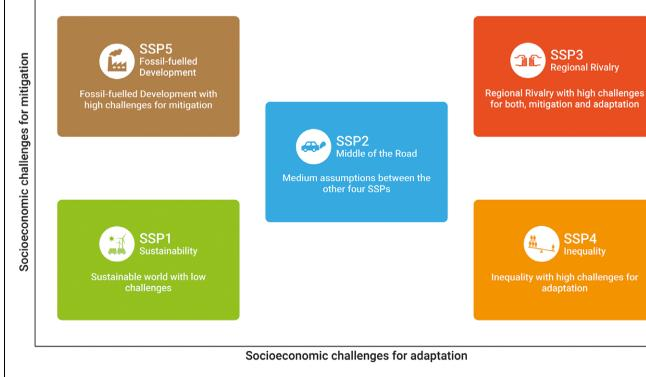


Figure 1. The five SSPs with their challenges for mitigation and adaptation (adapted from O'Neill et al., 2017).

et al., 2018) or dynamics in the development of urban settlements (e.g., Tiggeloven et al., 2020; Vousdoukas et al., 2020) in driving coastal impacts. Despite these advancements, recent work has pointed out the persisting bias in coastal impact assessments toward focusing on the hazard rather than on changes in socioeconomic conditions, thereby stressing the need to account for dynamics in socioeconomic development in a more systematic manner (Hinkel et al., 2021; Oppenheimer et al., 2022; Rasmussen et al., 2022).

This review article aims to take a first step toward addressing this need by synthesizing the literature related to current and future population development in coastal locations at continental to global scales. Building on the methods used in previous studies (see section "Coastal population analysis"), we present current (see section "Observed population development in coastal locations") and future (see section "Projections of future coastal population development") spatial population distributions by distance from the coast and by elevation. To illustrate the uncertainty related to future coastal development and to provide a first estimate of how socioeconomic development may drive future coastal impacts, we present differences in future coastal population for each SSP. Furthermore, we discuss the importance of incorporating aspects of social vulnerability to characterize socioeconomic processes in a comprehensive manner in section "Beyond exposure - Consider aspects of vulnerability." Last, we propose a number of action points for future research in section "Action points for future work," addressing uncertainties that have hampered the inclusion of socioeconomic development in continental- to global-scale coastal impact assessments in previous work.

Coastal population analysis

We enhanced the coastal population numbers reported in the literature with results from additional analysis that we conducted using recently published datasets. To enable comparison with the numbers presented in the literature (mainly Small and Nicholls, 2003; Kummu et al., 2016), we analyzed both the current and future population distributions by distance from the coast (up to 100 km) as well as by elevation (up to 100 m). We used this inclusive definition of the coast as urban settlements, in particular megacities, can extend several tens of kilometers inland (see MacManus et al., 2021 for an example) and constitute an important migration factor (Hugo, 2011; Seto, 2011). Furthermore, as uncertainty in future coastal population development is high due to the multitude of factors that drive socioeconomic development in general (O'Neill et al., 2017) and internal migration more specifically (Black et al., 2011a), using smaller distance increments than the 10 km increments used here would give a false sense of certainty related to such drivers of spatial population patterns.

To assess the current population distribution, we calculated these numbers based on the WorldPop population dataset of 2020 (constrained version), which modeled spatial population by distributing it across settlements as established based on satellite imagery (Bondarenko et al., 2020). We first merged the data for each country into one raster layer with a spatial resolution of ~100 m (3 arc sec, WGS 84). To calculate the population by elevation (in 10 m increments), we used the Multi-Error-Removed Improved-Terrain Digital Elevation Model (MERIT DEM) (Yamazaki et al., 2017) and overlaid each elevation increment with the population at the native spatial resolution (i.e., 3 arc sec). To assess population distributions by distance, we calculated the

Euclidean distance from the coast based on a water mask derived from MERIT DEM, and then summed up the population by 10 km distance increment. We used the same procedure to analyze the future population (in 2100) based on the spatial population projections of Merkens et al. (2016) who accounted for inland-coastal as well as rural-urban migration processes per SSP. As these projections were produced at a spatial resolution of 30 arc sec (approximately 1 km at the equator), we conducted the same analysis steps as described above after aggregating all data to this resolution.

Observed population development in coastal locations

In 1990, about 1.2 billion people lived in the near-coastal zone, defined as all land within 100 km from the coast at an elevation of up to 100 m, meaning that 23% of the global population lived in 9% of the global land area (Small and Nicholls, 2003). By 2010, over 27% of the global population (~1.9 billion) lived in the near-coastal zone (Kummu et al., 2016), which further increased to 2.15 billion in 2020 (based on WorldPop). Considering the low-elevation coastal zone (LECZ), defined as land with an elevation of up to 10 m in hydrological connection to the sea and often used as a proxy for all land potentially affected by future coastal hazards, over 10% (634 million) of the global population lived in this low-lying coastal zone in 2000, covering 2% of the global land area (McGranahan et al., 2007; Balk et al., 2009; MacManus et al., 2021). Almost 75% of the global LECZ population lived in Asia, with less than 10% in all other world regions (Merkens et al., 2016). In 2015, the LECZ population amounted to 815 million, corresponding to almost 12% of the world population (MacManus et al., 2021), and grew to 898 million in 2020 (based on WorldPop). We must note that the numbers presented here may not be fully consistent due to the use of different population, urban settlement, and elevation datasets employed in each study (Table 1).

Analyzing the number of people by distance from the coast, we find almost 1 billion people living within 10 km of the coastline, with a continuous decrease in the population living further away from the coast (Figure 2a). In total, more than one-third (2.75 billion) of the world's population lives within 100 km from the coast. We observe similar patterns when assessing the distribution of global population by elevation increment: almost half (3.5 billion) of the global population lives up to 100 m above sea level, with the largest share in the 10-m elevation increment (i.e., the LECZ) (Figure 2b). While these spatial population patterns closely match those reported in previous work (Small and Nicholls, 2003), the number of people living in each 10-km distance and 10-m elevation increment has increased considerably from 1990 to 2020.

In line with these population patterns, coastal locations are more urbanized compared to inland locations, with 34% of the global urban population living in the near-coastal zone in 2010 (Kummu et al., 2016). The urban population living in the LECZ increased from 360 million in 2000 (McGranahan et al., 2007) to 487 million in 2015, corresponding to over 14% of the global urban population (MacManus et al., 2021). Similarly, almost 40% of all cities with more than 1 million inhabitants are located in the near-coastal zone (Kummu et al., 2016) and more than two-thirds of all megacities (over 8 million inhabitants) in the LECZ (Brown et al., 2013). Furthermore, urban land located in the LECZ has been observed to expand at a significantly faster rate than in inland areas (Seto et al., 2011). The concentration of urban areas in coastal locations also results in a high concentration of infrastructure such as airports

Table 1. Overview of reviewed studies including their assumptions and datasets used (extended from Merkens, 2019)

Study	Coastal definition	Population data	Urban data	Elevation data	Scenarios
Small and Nicholls (2003)	Near-coastal zone	GPW v2 ^a	-	GTOPO30 ^b	-
McGranahan et al. (2007)	LECZ	GRUMP ^c	GRUMP ^d	SRTM ^e	-
Neumann et al. (2015)	LECZ	GRUMP ^c	MODIS ^f	SRTM ^e	Foresight scenarios A–D
Jones and O'Neill (2016)	LECZ	GPW v3 ^g	GRUMP ^d	SRTM ^e	SSP1-5
Kummu et al. (2016)	Near-coastal zone	HYDE ^h	HYDE ^h ; Major cities ⁱ	GTOPO30 ^b	-
Merkens et al. (2016)	LECZ	GRUMP ^c	GRUMP ^d	SRTM ^e	SSP1-5
MacManus et al. (2021)	LECZ	GHS-POP ^j	GHS-SMOD ^k	MERIT DEM	-

^aCIESIN (2000). ^bUSGS (1996). ^cCIESIN et al. (2011). ^dCIESIN (2011). ^fSchneider et al. (2007). ^fSchneider et al. (2009). ^gCIESIN et al. (2005). ^hKlein Goldewijk et al. (2010). ⁱSchaivina et al. (2019). ^kFlorczyk et al. (2019). ⁱYamazaki et al. (2017).

(Yesudian and Dawson, 2021), roads and railways (Koks et al., 2019), economic assets (Kummu et al., 2016), and cultural assets (Marzeion and Levermann, 2014; Reimann et al., 2018b) in locations potentially at risk from coastal hazards.

Projections of future coastal population development

Future coastal population growth is driven by different aspects of socioeconomic development (e.g., demographic changes, economic growth, policies, and institutions); internal migration, including rural–urban and inland–coastal migration; as well as spatial development patterns (i.e., more sprawling *versus* compact development). The SSPs (Box 1) are a suitable tool for exploring future changes in socioeconomic development based on the five narratives (O'Neill et al., 2017) as well as the national-level population (KC and Lutz, 2017) and urbanization projections (Jiang and O'Neill, 2017).

Merkens et al. (2016) developed spatially explicit population projections based on the SSPs, accounting for rural-urban as well as inland-coastal migration. Their results project 2.1 billion (SSP1) to 2.9 billion (SSP3) people to live in the near-coastal zone by 2100, which corresponds to a 3.5% decrease (SSP1) to 36% increase (SSP3) compared to 2020. As shown in Figure 3a, the population living within 100 km of the coastline is almost consistently higher under all SSPs in 2100 compared to 2020, except for locations 70-100 km away from the coastline under SSP1. The largest differences, compared to the current distribution of population, are projected under SSP3, where the cumulative population is roughly 1.5 times higher per distance increment. Considering elevation (Figure 3b), we see more people living in locations up to 100 m above sea level in 2100 under SSP2 and SSP3, and fewer people under SSP1 and SSP4 compared to 2020. In SSP5, the population in the 10-m elevation increment (i.e., the LECZ) is slightly higher (2.5%) in 2100 than today, but consistently lower in all other elevation increments, reflecting the widespread assumption that the LECZ will remain attractive for human settlement in the future (Nicholls, 2004; Neumann et al., 2015; Merkens et al., 2016; Reimann et al., 2021a).

Other global-scale studies project future population in a spatially explicit manner, accounting for inland-coastal migration, but not using the SSPs (Nicholls, 2004; Nicholls et al., 2008; Neumann et al., 2015); or accounting for spatial development patterns only (Jones and O'Neill, 2016). Based on the so-called Foresight scenarios that describe four worlds (A–D) of varying future economic growth and political, social, and economic governance (Foresight, 2011), Neumann et al. (2015) project up to 1.4 billion people to live in the LECZ by 2060. These results stem from distinct population growth rates in coastal versus inland locations, which are based on the assumption that coastal areas are more attractive for human settlement than inland areas, the intensity of which depends on the scenario. Not accounting for coastal migration, but assuming differences in sprawling versus compact spatial development per SSP, Jones and O'Neill (2016) estimate a LECZ population of 493 million (SSP4) to 1.1 billion (SSP3) in 2100. These numbers are lower than those projected by Merkens et al. (2016) where the global LECZ population ranges from 830 million (SSP4) to 1.2 billion (SSP3) in 2100 due to continued migration toward the coast under all SSPs, the assumptions of which they derived from coastal SSP narratives specifically developed for their study. Two continental (i.e., Mediterranean)-scale studies account for inland-coastal migration (Reimann et al., 2018a, based on Merkens et al., 2016) and additionally for spatial development patterns (Reimann et al. 2021a, based on Jones and O'Neill, 2016) under the SSPs, based on the coastal SSP narratives extended with socioeconomic development drivers specific to the Mediterranean region. Both studies project Mediterranean LECZ population numbers that are comparable to those produced by their respective global counterparts, but also show marked differences with deviations ranging from -15% to 25% in Mediterranean LECZ population, stemming from the refined scenario assumptions (Reimann, 2021). Considering both inland-coastal migration and urban sprawl, Reimann et al. (2021a) find that migration toward the coast has a larger effect on the future LECZ population than spatial changes in settlement patterns.

Although future estimates of urban population in the LECZ are not reported in the global-scale literature, coastal population

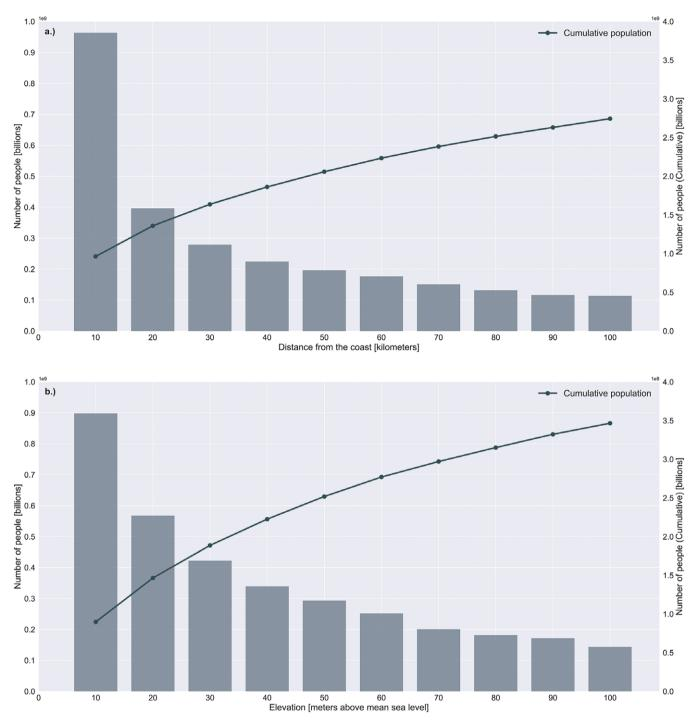


Figure 2. Global population (in billions) in 2020 by (a) distance from the coast and (b) elevation.

patterns are largely driven by the urbanization assumptions underlying the SSPs. In 2100, more than 90% of the world population is projected to live in urban areas in SSP1, 4, and 5; around 60% in SSP3; and roughly 80% in SSP2 (Jiang and O'Neill, 2017). These urbanization rates combined with the attractiveness of coastal locations for human settlement will likely amplify the currently observed higher urbanization levels in coastal locations (Merkens et al., 2018), as projected for the Mediterranean region (Reimann et al., 2021a). Several other studies have developed spatial population projections based on the SSPs at global (e.g., van Huijstee et al., 2018; Murakami and Yamagata, 2019; Boke-Olén and Lehsten, 2022) to continental scale (e.g., Batista et al., 2016; Boke-Olén et al., 2017; Lückenkötter et al., 2017; Terama et al., 2019), which we do not include here as they do not report numbers of coastal population development.

Future coastal population development differs markedly across world regions, with a 2.5- (SSP5) to almost 5-fold (SSP3) increase in LECZ population in African countries projected until 2100 (Merkens et al., 2016). In Asia and Latin America, the highest increase of 66% and 105%, respectively, is expected in SSP3; while

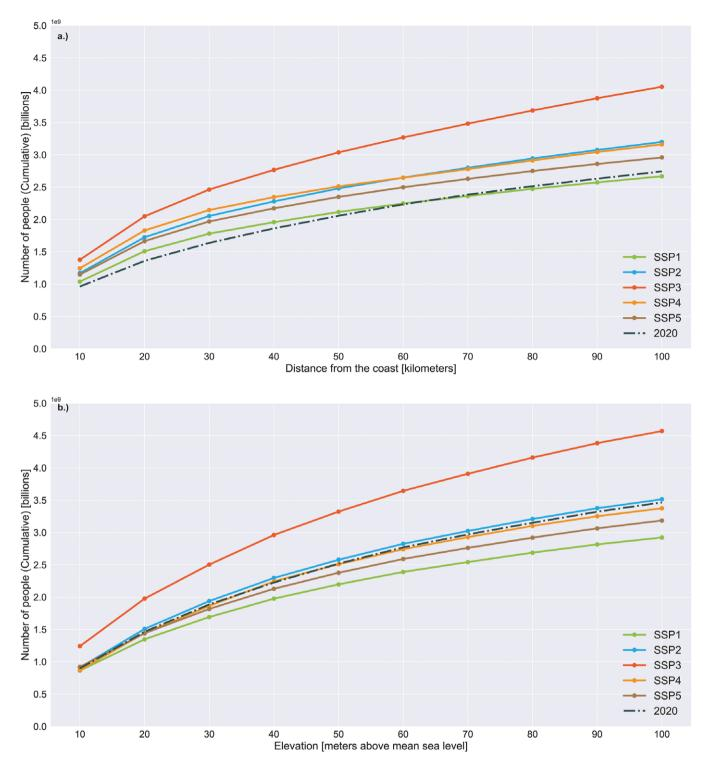


Figure 3. Global population (in billions) in 2020 versus 2100 by (a) distance from the coast and (b) elevation.

in North America, Oceania, and Europe the highest growth is projected under SSP5, with a more than 3-, 4.5-, and 2-fold increase, respectively. Furthermore, North America and Europe are expected to see an up to 28% decrease in LECZ population in SSP3. The highest total number of people living in the LECZ (784 million; SSP3) in 2100 is projected in Asia, corresponding to 66% of the global LECZ population, followed by Africa that makes up 22% (265 million). Despite the substantial increase in LECZ population in African countries, the share of the population living in the LECZ (6-8%) is projected to be lower than in most other world regions where it constitutes up to 18% (Oceania; SSP5) of the total population (Merkens et al., 2016).

These coastal population patterns are further disaggregated in Figure 4 which shows population shares (2100) and growth (2000– 2100) in the LECZ for each SSP and country. Figure 4 illustrates that the future LECZ population varies not only between world regions,

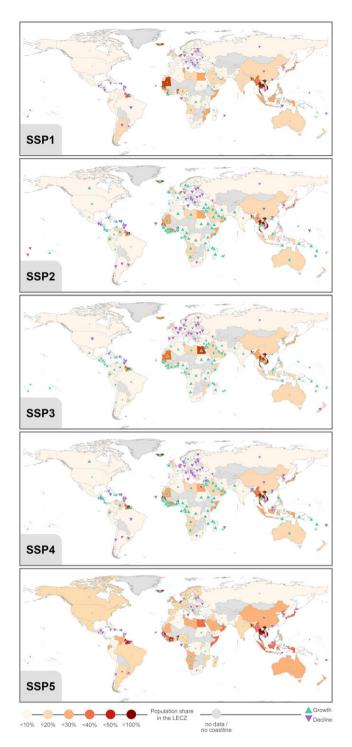


Figure 4. Population share (%; year 2100) and growth (%; from 2000 to 2100) in the lowelevation coastal zone (LECZ) under the five SSPs.

but also across countries within the same region; and that future coastal population patterns differ considerably across the five SSPs. For example, we see marked differences on the African continent where coastal population development is largely dominated by the Nile delta; however, coastal population may experience rapid growth (e.g., SSP3) or an increase in the share of people living in the LECZ despite population decline (e.g., SSP5), in particular in western Africa and varying greatly by SSP. In countries of the

Global North, opposite patterns in population distribution may occur, with a decline in coastal population under SSP3 and an increase under SSP5, for instance in the USA (Zoraghein and O'Neill, 2020a; Zoraghein and O'Neill, 2020b).

Beyond exposure - Consider aspects of vulnerability

Globally, the population in the near-coastal zone as well as in the LECZ is expected to continue growing throughout the 21st century, leading to increased exposure to coastal hazards under all SSPs (Merkens et al., 2016). Coastal population growth patterns differ considerably across world regions and countries (Figure 4); this trend is primarily driven by the socioeconomic developments per SSP (O'Neill et al., 2017), but also by geographical (e.g., the spatial distribution of cities) or local climatic conditions (e.g., heat and humidity). The prevailing global trends suggest that socioeconomic development and human pressure at the coast will be the main driver of coastal risks throughout the 21st century. However, an increase in exposure does not necessarily equate to increased impacts, as impacts are additionally driven by the socioeconomic characteristics of the exposed population that drive their vulnerability and adaptive capacity (Field, 2012; Hardy and Hauer, 2018; IPCC, 2022).

Aspects of social vulnerability are inherent in the SSPs that have been developed based on their challenges for adaptation, with highest challenges (i.e., low adaptive capacity) in SSP3 where high exposure and vulnerability coincide (O'Neill et al., 2017). However, impacts may differ considerably across world regions: Africa, Asia, Latin America, and Caribbean are projected to experience the highest growth in coastal population exposure under SSP3 (low adaptive capacity), while Europe, North America, and Oceania experience the lowest growth or even decline under this scenario, potentially leading to substantially lower impacts in the Global North compared to the Global South, thereby reinforcing already existing global disparities. Conversely, in the Global North the highest increase in coastal population is projected under SSP5, where high adaptive capacity (e.g., due to rapid economic growth) makes potential impacts more manageable (Merkens et al., 2016; Figure 4).

Similarly, urban areas are expected to experience different development pathways in each SSP, with poorly managed urban settlements in SSP3 and large shares of informal settlements in SSP4 driven by high inequalities, especially in lower-income countries (Jiang and O'Neill, 2017; O'Neill et al., 2017). With a high concentration of urban settlements in coastal areas, such developments may considerably increase future vulnerability to coastal hazards in these settings. Current coastal impact assessments at continental to global scale do not account for such vulnerability characteristics in a systematic manner due to a lack of consistent data (Hinkel et al., 2021; Oppenheimer et al., 2022; Rasmussen et al., 2022). However, if such aspects of vulnerability are not considered in studies assessing coastal risks, these studies may potentially over- or underestimate future risk. Therefore, extended SSP narratives that explicitly account for vulnerability characteristics specific to coastal (urban) locations (for instance the work of Merkens et al. (2016) and Reimann et al. (2018a)) can form an important basis for more comprehensive assessments of future coastal risks.

Climate change impacts such as sea-level rise will further exacerbate future coastal exposure and vulnerability, thus requiring adaptation responses (Hauer et al., 2020; Oppenheimer et al., 2022) and/or migration to reduce coastal risk (Black et al., 2011b; McMichael et al., 2020; Lincke and Hinkel, 2021). However, the SSPs – by definition – do not account for feedbacks between climate change and socioeconomic development (O'Neill et al., 2014) that may affect the attractiveness of coastal locations for human settlement (Horton et al., 2021). For example, multiple or more frequently occurring events, coastal squeeze in locations where coastal infrastructure inhibits wetland migration (Schuerch et al., 2018) or gradual decline of available land due to land subsidence can affect livelihoods at the coast by exacerbating risk, potentially driving migration away from the coast (Chen and Mueller, 2018; Hauer et al., 2020). Although people may move out of the hazard zone in the future, it is likely that they will remain in the proximity of the wider coastal zone (Hauer et al., 2020).

As the response of people to coastal hazards depends on the interactions of a multitude of factors that include, among others, the implementation of adaptation policies, socioeconomic characteristics and social networks (Black et al., 2011a), potential feedbacks between increasing risk, policy responses (adaptation) and migration need to be considered and explored when projecting future coastal population development (Wrathall et al., 2019; Duijndam et al., 2022). In this context, the SPAs (Box 1) can be combined with the SSPs to explore such policy-related feedbacks; however, the integration of SSPs and SPAs has received very limited attention in previous work. A recent study, which explores the potential effects of adaptation policies on sea-level rise-related internal migration patterns based on combinations of SSPs and SPAs, shows that future migration patterns may be substantially influenced by the type of adaptation policies pursued (e.g., naturebased versus highly engineered solutions) (Reimann et al., 2023). This raises questions regarding the possible role of socioeconomic thresholds or tipping points in coastal development, where increased coastal risk could result in a positive feedback loop of migration away from the coast, possibly resulting in abandonment of some coastal stretches, while potentially increasing the proportion of vulnerable populations (Benveniste et al., 2022); however, current understanding of these issues is limited (McLeman, 2011; McLeman, 2018; van Ginkel et al., 2022; Duijndam et al., 2023).

In order to reduce future coastal risk, it is likely that densely populated urban areas will rely on hard protection measures, particularly in the developed world (Lincke and Hinkel, 2018), which may enhance population growth in protected locations (so-called "levee effect") (Di Baldassarre et al., 2015). However, maintaining safe human settlements in poorer rural areas will be challenging (Lincke and Hinkel, 2018), potentially leading to migration away from the coast (Lincke and Hinkel, 2021), which will often occur autonomously, that is, without policy support (Black et al., 2011b; Hauer et al., 2020). Policies addressing managed retreat are, however, not well developed due the complexity of issues surrounding retreat (e.g., compensation, liability for loss and damage, equity) (Hauer et al., 2020; Mach and Siders, 2021). As the coastal adaptation solution space shrinks with rising sea levels, managed retreat becomes a serious option in some low-lying coastal areas (Haasnoot et al., 2021); and its effects on the distribution of coastal population needs to be explored in order to increase the effectiveness of adaptation policies (Reimann et al., 2023).

A systems approach to early adaptation planning with a longterm perspective, also beyond 2100 (Brown et al., 2014), is instrumental for avoiding disruptive changes in coastal systems that can lead to tipping points such as the abandonment of coastal stretches. To achieve this objective, long-term adaptive planning will be essential in order to avoid maladaptation, lock-ins, increased residual risk (e.g., levee effect) and lack of resources (e.g., sufficient sediment for beach nourishment; de Schipper et al., 2021). Otto et al. (2020) discuss several social tipping interventions that can help promote societal transformation to sustainable development, with spatial planning being a potentially powerful tool in the coastal context.

Action points for future work

Estimating current coastal population and projecting its future development is essential for assessing future coastal risk. Different continental to global studies, however, have produced varying results, stemming from different definitions of the coastal zone (e.g., defined by elevation, distance, and combinations); and from different input data and methods employed for the analyses (e.g., elevation and population data uncertainties, definition of the coastline, methods for addressing data mismatches, scenario assumptions, methods for distributing population) (Lichter et al., 2010; Hinkel et al., 2021; MacManus et al., 2021; see also Table 1). As differences in results due to these methodological choices are very difficult to comparatively assess, we emphasize the importance of clear reporting of the underlying definitions, assumptions, data, and methods employed. Regarding the use of population and urban settlement data, for instance, the POP-GRID Data Collaborative offers an effective overview to guide application of these datasets in policy and research (Levk et al., 2019; POPGRID, 2020).

As coastal population development will continue being a major driver of coastal risks in the future, we emphasize the need to mainstream the use of socioeconomic scenarios (i.e., the SSPs) in order to address uncertainties related to these drivers of risk, while accounting for both, changes in exposure as well as vulnerability. One step toward addressing this need is the development of globally consistent, spatially explicit datasets to characterize both, current and future vulnerability, including indicators such as age, gender, ethnicity, education, and income (Cutter et al., 2003; Hardy and Hauer, 2018; Madajewicz, 2020). Furthermore, uncertainties related to feedbacks between changes in climatic conditions (e.g., sea-level rise), adaptation responses, and migration in driving future coastal population and vulnerability need to be explored more systematically. While the assessment of climate- and sea-level rise-related migration at continental to global scale has received increasing attention in recent years (e.g., McLeman and Gemenne, 2018; Rigaud et al., 2018; Cattaneo et al., 2019; Lincke and Hinkel, 2021), the majority of studies focus on estimating the total number of migrants rather than spatial patterns of migration (exceptions are Rigaud et al., 2018, 2021; Clement et al., 2021), rarely accounting for potential effects of adaptation on migration decisions (Wrathall et al., 2019; Horton et al., 2021).

Reducing epistemic uncertainties, related to limited knowledge of the system (de Moel et al., 2015), would involve better understanding the factors that drive migration to and from the coast. Although the attractiveness of the coast is well established in the literature, it is unclear which factors exert the highest influence in this process. At the same time, there are several studies that analyze what drives migration away from the coast, particularly in response to natural disasters, but these patterns vary considerably depending on the geographic, climatic and socioeconomic context and are still not well understood. These knowledge gaps can be addressed by conducting empirical surveys, aiming at establishing specific factors that drive migration decisions (Duijndam et al., 2022). The insights of such survey results can be implemented in modeling approaches that combine bottom-up (i.e., individual decisions) and top-down (i.e., aggregate human behavior) methods (Wrathall et al., 2019, Horton et al., 2021). A further epistemic uncertainty is the potential effect of shocks such as pandemics or war on socioeconomic development and coastal population, which may be beyond the plausible ranges projected as part of the SSPs. Such events are deliberately excluded from the SSPs; our understanding of these processes is limited, but can be explored in extreme scenarios (so-called "wildcards") (O'Neill et al., 2020).

The points raised above highlight the complexities associated with the process of coastal population development and its role as a determinant of risk. Importantly, they also suggest the need for a shift from projecting population numbers to better accounting for the characteristics of these populations with respect to their vulnerability to coastal hazards, including demographic characteristics such as age and gender, as well as aspects of inequality in shaping adaptive capacity in urban versus rural locations and how these inequalities may affect the ability and willingness to migrate. Such work can build on insights from local studies that have focused on characterizing social vulnerability (e.g., Rohat et al., 2021; Balk et al., 2022) and scale these up to the continental to global scale, thus allowing for a more integrative approach to understanding the temporal and spatial evolution of risk in coastal areas. Therefore, we would encourage future work that aims to extend and/or update the SSPs, to account for the specific characteristics of socioeconomic development in coastal locations in order to facilitate risk assessments that explore the uncertainties related to these developments and their influence on future population exposure and vulnerability in coastal locations.

Open peer review. To view the open peer review materials for this article, please visit http://doi.org/10.1017/cft.2023.3.

Data availability statement. All datasets used for the analysis are publicly available at the corresponding references.

Author contributions. L.R. developed the paper concept and outline in collaboration with A.T.V. L.E.H. conducted the data analysis and prepared the figures. L.R. and A.T.V. wrote the manuscript with input from L.E.H. All authors reviewed and approved the final manuscript draft.

Financial support. L.R. was supported by the ERC-funded project COAST-MOVE (Grant No. 884442). A.T.V. was supported by the CoCliCo project, which is funded by the European Union's Horizon 2020 research and innovation program (Grant No. 101003598).

Competing interest. The authors declare no competing interests.

References

- Balk D, Montgomery MR, McGranahan G, Kim D, Mara V, Todd M, Buettner T and Dorélien AD (2009) Mapping urban settlements and the risks of climate change in Africa, Asia and South America. In Guzmán JM (ed.), *Population Dynamics and Climate Change*. New York; London, England: UNFPA, pp. 80–103.
- Balk D, Tagtachian D, Jiang L, Marcotullio P, Cook EM, Jones B, Mustafa A and McPhearson T (2022) Frameworks to envision equitable urban futures in a changing climate: A multi-level, multidisciplinary case study of New York City. Frontiers in Built Environment 8, 1–25.
- Batista E, Silva F, Dijkstra L, Martinez PV and Lavalle C (2016) Regionalisation of Demographic and Economic Projections, vol. 27924. Luxembourg: Publications Office.
- Benveniste H, Oppenheimer M and Fleurbaev M (2022) Climate change increases resource-constrained international immobility. *Nature Climate Change* 12, 634–641.

- Black R, Adger WN, Arnell NW, Dercon S, Geddes A and Thomas D (2011a) The effect of environmental change on human migration. *Global Environmental Change* 21, S3–S11.
- Black R, Bennett SRG, Thomas SM and Beddington JR (2011b) Migration as adaptation. *Nature* 478, 447–449.
- Boke-Olén N, Abdi AM, Hall O and Lehsten V (2017) High-resolution African population projections from radiative forcing and socio-economic models, 2000 to 2100. *Scientific Data* **4**, 160130.
- Boke-Olén N and Lehsten V (2022) High-resolution global population projections dataset developed with CMIP6 RCP and SSP scenarios for year 2010– 2100. Data in Brief 40, 107804.
- Bondarenko M, Kerr D, Sorichetta A and Tatem AJ (2020) Census/projectiondisaggregated gridded population datasets for 189 countries in 2020 using Built-Settlement Growth Model (BSGM) outputs. WorldPop.
- Brown S, Nicholls RJ, Hanson S, Brundrit G, Dearing JA, Dickson ME, Gallop SL, Gao S, Haigh ID, Hinkel J, Jiménez JA, Klein RJT, Kron W, Lázár AN, Neves CF, Newton A, Pattiaratachi C, Payo A, Pye K, Sánchez-Arcilla A, Siddall M, Shareef A, Tompkins EL, Vafeidis AT, van Maanen B, Ward PJ and Woodroffe CD (2014) Shifting perspectives on coastal impacts and adaptation. *Nature Climate Change* 4, 752–755.
- Brown S, Nicholls RJ, Lowe JA and Hinkel J (2016) Spatial variations of sea-level rise and impacts: An application of DIVA. *Climatic Change* **134**, 403–416.
- Brown S, Nicholls RJ, Woodroffe CD, Hanson S, Hinkel J, Kebede AS, Neumann B and Vafeidis AT (2013) Sea-level rise impacts and responses: A global perspective. In Finkl CW (ed.), *Coastal Hazards*, Coastal Research Library. Dordrecht: Springer SV, pp. 117–149.
- Cattaneo C, Beine M, Fröhlich CJ, Kniveton D, Martinez-Zarzoso I, Mastrorillo M, Millock K, Piguet E and Schraven B (2019) Human migration in the era of climate change. *Review of Environmental Economics and Policy* 13, 189–206.
- Chen J and Mueller V (2018) Coastal climate change, soil salinity and human migration in Bangladesh. *Nature Climate Change* 8, 981–985.
- **CIESIN** (2000) Gridded Population of the World (GPW), Version 2.0 Online: http://www.ciesin.columbia.edu/metadata/sample_record_pprint.html#DIS TRIBUTION.
- **CIESIN** (2011) Global Rural-Urban Mapping Project, Version 1. GRUMPv1: Urban Extents Grid.
- **CIESIN, FAO and CIAT** (2005) Gridded Population of the World, Version 3. GPWv3: Population Count Grid.
- CIESIN, IFPRI, The World Bank and CIAT (2011) Global Rural-Urban Mapping Project, Version 1 (GRUMPv1): Population Count Grid.
- Clement V, Rigaud KK, De Sherbinin A, Jones B, Adamo S, Schewe J, Sadiq N and Shabahat E (2021) Groundswell part 2: Acting on internal climate migration. *World Bank*, Washington, DC, 1–362. Online: https://openknowl edge.worldbank.org/handle/10986/36248.
- Crespo Cuaresma J (2017) Income projections for climate change research: A framework based on human capital dynamics. *Global Environmental Change* 42, 226–236.
- Cutter SL, Boruff BJ and Shirley WL (2003) Social vulnerability to environmental hazards. Social Science Quarterly 84, 242-261.
- de Moel H, Jongman B, Kreibich H, Merz B, Penning-Rowsell E and Ward PJ (2015) Flood risk assessments at different spatial scales. *Mitigation and Adaptation Strategies for Global Change* **20**, 865–890.
- de Schipper MA, Ludka BC, Raubenheimer B, Luijendijk AP and Schlacher Thomas A (2021) Beach nourishment has complex implications for the future of sandy shores. *Nature Reviews Earth & Environment* 2, 70–84.
- Dellink R, Chateau J, Lanzi E and Magné B (2017) Long-term economic growth projections in the shared socioeconomic pathways. *Global Environmental Change* **42**, 200–214.
- Di Baldassarre G, Viglione A, Carr G, Kuil L, Yan K, Brandimarte L and Blöschl G (2015) Debates-perspectives on socio-hydrology: Capturing feedbacks between physical and social processes. *Water Resources Research* 51, 4770–4781.
- Dodman D, Hayward B, Pelling M, Castan Broto V, Chow W, Chu E, Dawson R, Khirfan L, McPhearson T, Prakash A, Zheng Y and Ziervogel G (2022) Cities, settlements and key infrastructure. In Pörtner H-O, Roberts DC, Tignor M, Poloczanska ES, Mintenbeck K, Alegría A, Craig M, Langsdorf S, Löschke S, Möller V, Okem A and Rama B (eds.), *Climate Change 2022:*

Impacts, Adaptation, and Vulnerability Contribution of Working Group II to the Sixth Assessment Report of the Intergovernmental Panel on Climate Change. Cambridge: Cambridge University Press, in press.

- Duijndam SJ, Botzen WJW, Hagedoorn LC and Aerts JCJH (2022) Anticipating sea-level rise and human migration: A review of empirical evidence and avenues for future research. *WIREs Climate Change* **13**, e747.
- Duijndam SJ, Botzen WJW, Hagedoorn LC, Bubeck P, Haer T, Pham M and Aerts JCJH (2023) Drivers of migration intentions in coastal Vietnam under increased flood risk from sea level rise. *Climatic Change* 176 (2).
- ESRI (2011) World Cities spatial dataset. Online. https://www.arcgis.com/ home/item.html?id=6996f03a1b364dbab4008d99380370ed.
- Farr TG, Rosen PA, Caro E, Crippen R, Duren R, Hensley S, Kobrick M, Paller M, Rodriguez E, Roth L, Seal D, Shaffer S, Shimada J, Umland J, Werner M, Oskin M, Burbank D and Alsdorf D (2007) The shuttle radar topography Mission. *Reviews of Geophysics* 45, 1-33.
- Field CB (2012) Managing the Risks of Extreme Events and Disasters to Advance Climate Change Adaption. Cambridge: Cambridge University Press.
- Florczyk AJ, Corbane C, Ehrlich D, Freire S, Kemper T, Maffenini L, Melchiorri M, Pesaresi M, Politis P, Schiavina M, Sabo F and Zanchetta L (2019) GHSL Data Package 2019, vol. 29788. Luxembourg: Publications Office of the European Union. Online: http://www.worldcat.org/oclc/ 1112369877.
- Foresight (2011) Migration and Global Environmental Change. Final Project Report.
- Haasnoot M, Lawrence J and Magnan AK (2021) Pathways to coastal retreat. Science (1979) 372, 1287–1290.
- Hardy RD and Hauer ME (2018) Social vulnerability projections improve sealevel rise risk assessments. *Applied Geography* **91**, 10–20.
- Hauer ME, Fussell E, Mueller V, Burkett M, Call M, Abel K, McLeman R and Wrathall D (2020) Sea-level rise and human migration. Nature Reviews Earth & Environment 1, 28–39.
- Hinkel J, Aerts JCJH, Brown S, Jiménez JA, Lincke D, Nicholls RJ, Scussolini P, Sanchez-Arcilla A, Vafeidis A and Addo KA (2018) The ability of societies to adapt to twenty-first-century sea-level rise. *Nature Climate Change* 8, 570–578.
- Hinkel J, Feyen L, Hemer M, Le Cozannet G, Lincke D, Marcos M, Mentaschi L, Merkens JL, de Moel H, Muis S, Nicholls RJ, Vafeidis AT, van de Wal RSW, Vousdoukas MI, Wahl T, Ward PJ and Wolff C (2021) Uncertainty and bias in global to regional scale assessments of current and future coastal flood risk. *Earths Future* 9, 1–28.
- Hinkel J, Lincke D, Vafeidis AT, Perrette M, Nicholls RJ, Tol RSJ, Marzeion B, Fettweis X, Ionescu C and Levermann A (2014) Coastal flood damage and adaptation costs under 21st century sea-level rise. *Proceedings of the National Academy of Sciences of the United States of America* 111, 3292–3297.
- Hoornweg D and Pope K (2017) Population predictions for the world's largest cities in the 21st century. *Environment and Urbanization* 29, 195–216.
- Horton RM, de Sherbinin A, Wrathall D and Oppenheimer M (2021) Assessing human habitability and migration. *Science (1979)* **372**, 1279–1283.
- **Hugo G** (2011) Future demographic change and its interactions with migration and climate change. *Global Environmental Change* **21**, S21–S33.
- IPCC (2021) Summary for policymakers. In Masson-Delmotte V, Zhai P, Pirani A, Connors SL, Péan C, Berger S, Caud N, Chen Y, Goldfarb L, Gomis MI, Huang M, Leitzell K, Lonnoy E, Matthews JBR, Maycock TK, Waterfield T, Yelekci O, Yu R and Zhou B (eds.), Climate Change 2021: The Physical Science Basis. Contribution of Working Group I to the Sixth Assessment Report of the Intergovernmental Panel on Climate Change. Cambridge, United Kingdom and New York, NY: Cambridge University Press, pp. 3–32.
- IPCC (2022) Summary for policymakers. In Pörtner H-O, Roberts DC, Tignor M, Poloczanska E, Mintenbeck K, Alegría A, Craig M, Langsdorf S, Löschke S, Möller A, Okem A and Rama B (eds.), Climate Change 2022: Impacts, Adaptation, and Vulnerability. Contribution of Working Group II to the Sixth Assessment Report of the Intergovernmental Panel on Climate Change. Cambridge: Cambridge University Press.
- Jiang L and O'Neill BC (2017) Global urbanization projections for the shared socioeconomic pathways. *Global Environmental Change* 42, 193–199.

- Jones B and O'Neill BC (2016) Spatially explicit global population scenarios consistent with the shared socioeconomic pathways. *Environmental Research Letters*, 11, 084003.
- KC S and Lutz W (2017) The human core of the shared socioeconomic pathways: Population scenarios by age, sex and level of education for all countries to 2100. *Global Environmental Change* 42, 181–192.
- Klein Goldewijk K, Beusen A and Janssen P (2010) Long-term dynamic modeling of global population and built-up area in a spatially explicit way: HYDE 3.1. *Holocene* 20, 565–573.
- Koks EE, Rozenberg J, Zorn C, Tariverdi M, Vousdoukas M, Fraser SA, Hall JW and Hallegatte S (2019) A global multi-hazard risk analysis of road and railway infrastructure assets. *Nature Communications* **10**, 2677.
- Kulp SA and Strauss BH (2019) New elevation data triple estimates of global vulnerability to sea-level rise and coastal flooding. *Nature Communications* 10, 4844.
- Kummu M, de Moel H, Salvucci G, Viviroli D, Ward PJ and Varis O (2016) Over the hills and further away from coast: Global geospatial patterns of human and environment over the 20th–21st centuries. *Environmental Research Letters* 11, 034010.
- Leyk S, Gaughan AE, Adamo SB, de Sherbinin A, Balk D, Freire S, Rose A, Stevens FR, Blankespoor B, Frye C, Comenetz J, Sorichetta A, MacManus K, Pistolesi L, Levy M, Tatem AJ and Pesaresi M (2019) The spatial allocation of population: A review of large-scale gridded population data products and their fitness for use. *Earth System Science Data* 11, 1385–1409.
- Lichter M, Vafeidis AT and Nicholls RJ (2010) Exploring data-related uncertainties in analyses of land area and population in the "low-elevation coastal zone" (LECZ). *Journal of Coastal Research* 27, 757.
- Lincke D and Hinkel J (2018) Economically robust protection against 21st century sea-level rise. *Global Environmental Change* 51, 67–73.
- Lincke D and Hinkel J (2021) Coastal migration due to 21st Century Sea-level rise. *Earths Future* 9, 1–14.
- Lückenkötter J, Hurth F and Schonlau M (2017) European Population Projections for 2015–2060: 10-Km Gridded Data Based on the Shared Socioeconomic Pathways (SSPs). TU Dortmund: IRPUD.
- Mach KJ and Siders AR (2021) Reframing strategic, managed retreat for transformative climate adaptation. *Science (1979)* 372, 1294–1299.
- MacManus K, Balk D, Engin H, McGranahan G and Inman R (2021) Estimating population and urban areas at risk of coastal hazards, 1990–2015: How data choices matter. *Earth System Science Data* 13, 5747–5801.
- Madajewicz M (2020) Who is vulnerable and who is resilient to coastal flooding? Lessons from Hurricane Sandy in New York City. *Climatic Change* **163**, 2029–2053.
- Magnan AK, Garschagen M, Gattuso J-P, Hay JE, Hilmi N, Holland E, Isla F, Kofinas G, Losada IJ, Petzold J, Ratter B, Schuur T, Tabe T and van de Wal R (2022) Integrative cross-chapter box on low-Lying Islands and coasts. In Pörtner H-O, Roberts D-C, Masson-Delmotte V, Zhai P, Tignor M, Poloczanska E, Mintenbeck K, Alegría A, Nicolai M, Okem A, Petzold J, Rama B and Weyer NM (eds.), *The Ocean and Cryosphere in a Changing Climate.* Cambridge: Cambridge University Press, pp. 657–674.
- Marzeion B and Levermann A (2014) Loss of cultural world heritage and currently inhabited places to sea-level rise. *Environmental Research Letters* 9, 34001.
- McGranahan G, Balk D and Anderson B (2007) The rising tide. *Environment and Urbanization* **19**, 17–37.
- McLeman RA (2011) Settlement abandonment in the context of global environmental change. *Global Environmental Change* 21, S108–S120.
- McLeman R (2018) Thresholds in climate migration. *Population and Environment* **39**, 319–338.
- McLeman R and Gemenne F (2018) Routledge Handbook of Environmental Displacement and Migration. London: Routledge.
- McMichael C, Dasgupta S, Ayeb-Karlsson S and Kelman I (2020) A review of estimating population exposure to sea-level rise and the relevance for migration. *Environmental Research Letters* **15**, 123005.
- Merkens J-L (2019) Improving the representation of the spatial distribution of population for coastal impact and vulnerability assessments. PhD thesis. Online: https://macau.uni-kiel.de/receive/macau_mods_00000389.

- Merkens J-L, Lincke D, Hinkel J, Brown S and Vafeidis AT (2018) Regionalisation of population growth projections in coastal exposure analysis. *Climatic Change* 151, 413–426.
- Merkens J-L, Reimann L, Hinkel J and Vafeidis AT (2016) Gridded population projections for the coastal zone under the shared socioeconomic pathways. *Global and Planetary Change* 145, 57–66.
- Muis S, Verlaan M, Nicholls RJ, Brown S, Hinkel J, Lincke D, Vafeidis AT, Scussolini P, Winsemius HC and Ward PJ (2017) A comparison of two global datasets of extreme sea levels and resulting flood exposure. *Earth's Future* 5, 379–392.
- **Murakami D and Yamagata Y** (2019) Estimation of gridded population and GDP scenarios with spatially explicit statistical downscaling. *Sustainability* **11**, 2106.
- Neumann B, Vafeidis AT, Zimmermann J and Nicholls RJ (2015) Future coastal population growth and exposure to sea-level rise and coastal flooding: A global assessment. *PLoS One* **10**, e0118571.
- Nicholls RJ (2004) Coastal flooding and wetland loss in the 21st century. *Global Environmental Change* 14, 69–86.
- Nicholls RJ, Brown S, Goodwin P, Wahl T, Lowe J, Solan M, Godbold JA, Haigh ID, Lincke D, Hinkel J, Wolff C and Merkens J-L (2018) Stabilization of global temperature at 1.5°C and 2.0°C. Philosophical Transactions of the Royal Society A: Mathematical, Physical and Engineering Sciences 376, 20160448.
- Nicholls RJ, Lincke D, Hinkel J, Brown S, Vafeidis AT, Meyssignac B, Hanson SE, Merkens J-L and Fang J (2021) A global analysis of subsidence, relative sea-level change and coastal flood exposure. *Nature Climate Change* 11, 634–634.
- Nicholls RJ, Marinova N, Lowe JA, Brown S, Vellinga P, Gusmao D, Hinkel J and Tol RSJ (2011) Sea-level rise and its possible impacts given a "beyond 4 degrees C world" in the twenty-first century. *Philosophical Transactions of the Royal Society A: Mathematical, Physical and Engineering Sciences* **369**, 161–181.
- Nicholls RJ, Wong PP, Burkett V, Woodroffe CD and Hay J (2008) Climate change and coastal vulnerability assessment: Scenarios for integrated assessment. *Sustainability Science* **3**, 89–102.
- O'Neill BC, Carter TR, Ebi K, Harrison PA, Kemp-Benedict E, Kok K, Kriegler E, Preston BL, Riahi K, Sillmann J, van Ruijven BJ, van Vuuren D, Carlisle D, Conde C, Fuglestvedt J, Green C, Hasegawa T, Leininger J, Monteith S and Pichs-Madruga R (2020) Achievements and needs for the climate change scenario framework. *Nature Climate Change* **10**, 1074–1084.
- O'Neill BC, Kriegler E, Ebi KL, Kemp-Benedict E, Riahi K, Rothman DS, van Ruijven BJ, van Vuuren DP, Birkmann J, Kok K, Levy M and Solecki W (2017) The roads ahead: Narratives for shared socioeconomic pathways describing world futures in the 21st century. *Global Environmental Change* 42, 169–180.
- O'Neill BC, Kriegler E, Riahi K, Ebi KL, Hallegatte S, Carter TR, Mathur R and van Vuuren DP (2014) A new scenario framework for climate change research: The concept of shared socioeconomic pathways. *Climatic Change* 122, 387–400.
- Oppenheimer M, Glavovic BC, Hinkel J, van de Wal R, Magnan AK, Abd-Elgawad A, Cai R, Cifuentes-Jara M, DeConto RM, Ghosh T, Hay J, Isla F, Marzeion B, Meyssignac B and Sebesvari Z (2022) Sea level rise and implications for low-lying Islands, coasts and communities. In Pörtner H-O, Roberts D-C, Masson-Delmotte V, Zhai P, Tignor M, Poloczanska E, Mintenbeck K, Alegría A, Nicolai M, Okem A, Petzold J, Rama B and Weyer NM (eds.), *The Ocean and Cryosphere in a Changing Climate*. Cambridge: Cambridge University Press, pp. 321–446.
- Otto IM, Donges JF, Cremades R, Bhowmik A, Hewitt RJ, Lucht W, Rockström J, Allerberger F, McCaffrey M, Doe SSP, Lenferna A, Morán N, van Vuuren DP and Schellnhuber HJ (2020) Social tipping dynamics for stabilizing Earth's climate by 2050. *Proceedings of the National Academy of Sciences* 117, 2354–2365.
- **POPGRID** (2020) Leaving no one off the Map. A guide for gridded population data for sustainable development.
- Rasmussen DJ, Kulp S, Kopp RE, Oppenheimer M and Strauss BH (2022) Popular extreme sea level metrics can better communicate impacts. *Climatic Change* **170**, 30.

- Reimann L (2021) Towards a comprehensive assessment of exposure to sealevel rise at continental scale. PhD thesis. Online: https://macau.uni-kiel.de/ receive/macau_mods_00001360.
- Reimann L, Jones B, Bieker N, Wolff C, Aerts JCJH and Vafeidis AT (2023) Beyond migrant numbers—Exploring feedbacks between adaptation decisions and spatial patterns of migration due to sea-level rise Nature Communications, under review.
- Reimann L, Jones B, Nikoletopoulos T and Vafeidis AT (2021a) Accounting for internal migration in spatial population projections—A gravity-based modeling approach using the shared socioeconomic pathways. *Environmental Research Letters* 16, 074025.
- Reimann L, Merkens J-L and Vafeidis AT (2018a) Regionalized shared socioeconomic pathways: Narratives and spatial population projections for the Mediterranean coastal zone. *Regional Environmental Change* 18, 235–245.
- Reimann L, Vafeidis AT, Brown S, Hinkel J and Tol RSJ (2018b) Mediterranean UNESCO world heritage at risk from coastal flooding and erosion due to sea-level rise. *Nature Communications* 9, 4161.
- Reimann L, Vollstedt B, Koerth J, Tsakiris M, Beer M and Vafeidis AT (2021b) Extending the shared socioeconomic pathways (SSPs) to support local adaptation planning—A climate service for Flensburg, Germany. *Futures* **127**, 102691.
- Rigaud KK, de Sherbinin A, Jones B, Abu-Ata NE and Adamo S (2021) Groundswell Africa. Washington, DC: World Bank.
- Rigaud KK, de Sherbinin A, Jones B, Bergmann J, Clement V, Ober K, Schewe J, Adamo S, McCusker B, Heuser S and Midgley A (2018) *Groundswell: Preparing for Internal Climate Migration.* Washington, DC: World Bank.
- Rohat G (2018) Projecting drivers of human vulnerability under the shared socioeconomic pathways. *International Journal of Environmental Research and Public Health* **15**, 554.
- Rohat G, Flacke J, Dosio A, Pedde S, Dao H and van Maarseveen M (2019) Influence of changes in socioeconomic and climatic conditions on future heat-related health challenges in Europe. *Global and Planetary Change* 172, 45–59.
- Rohat G, Wilhelmi O, Flacke J, Monaghan A, Gao J, van Maarseveen M and Dao H (2021) Assessing urban heat-related adaptation strategies under multiple futures for a major U.S. city. *Climatic Change* 164, 61.
- Schiavina M, Freire S and MacManus K (2019) GHS population grid multitemporal (1975, 1990, 2000, 2015) R2019A. Online: http://data.europa.eu/ 89h/0c6b9751-a71f-4062-830b-43c9f432370f.
- Schneider A, Friedl MA and Potere D (2009) A new map of global urban extent from MODIS satellite data. *Environmental Research Letters* 4, 44003.
- Schuerch M, Spencer T, Temmerman S, Kirwan ML, Wolff C, Lincke D, McOwen CJ, Pickering MD, Reef R, Vafeidis AT, Hinkel J, Nicholls RJ and Brown S (2018) Future response of global coastal wetlands to sea-level rise. *Nature* 561, 231–234.
- Seto KC (2011) Exploring the dynamics of migration to mega-delta cities in Asia and Africa: Contemporary drivers and future scenarios. *Global Environmental Change* **21**, S94–S107.
- Seto KC, Fragkias M, Güneralp B and Reilly MK (2011) A meta-analysis of global urban land expansion. *PLoS One* 6, e23777.
- Shirzaei M, Freymueller J, Törnqvist TE, Galloway DL, Dura T and Minderhoud PSJ (2021) Measuring, modelling and projecting coastal land subsidence. Nature Reviews Earth & Environment 2, 40–58.
- Small C and Nicholls RJ (2003) A global analysis of human settlement in coastal zones. *Journal of Coastal Research* **19**, 584–599.
- Terama E, Clarke E, Rounsevell MDA, Fronzek S and Carter TR (2019) Modelling population structure in the context of urban land use change in Europe. *Regional Environmental Change* **19**, 667–677.
- Tiggeloven T, Moel H, Winsemius HC, Eilander D, Erkens G, Gebremedhin E, Diaz Loaiza A, Kuzma S, Luo T, Iceland C, Bouwman A, van Huijstee J, Ligtvoet W and Ward PJ (2020) Global-scale benefit–cost analysis of coastal flood adaptation to different flood risk drivers using structural measures. *Natural Hazards and Earth System Sciences* **20**, 1025–1044.
- USGS (1996) Global Digital Elevation Model. GTOPO30. Online: http://earth explorer.usgs.gov/.
- Vafeidis AT, Schuerch M, Wolff C, Spencer T, Merkens JL, Hinkel J, Lincke D, Brown S and Nicholls RJ (2019) Water-level attenuation in global-scale

assessments of exposure to coastal flooding. *Natural Hazards and Earth System Sciences* **19**, 973–984.

- van Ginkel KCH, Haasnoot M and Wouter Botzen WJ (2022) A stepwise approach for identifying climate change induced socio-economic tipping points. *Climate Risk Management* **37**, 100445.
- van Huijstee J, van Bemmel B, Bouwman A and van Rijn F (2018) *Towards an Urban Preview: Modelling Future Urban Growth with 2UP.* The Hague: PBL Netherlands Environmental Assessment Agency.
- van Vuuren DP, Kriegler E, O'Neill BC, Ebi KL, Riahi K, Carter TR, Edmonds J, Hallegatte S, Kram T, Mathur R and Winkler H (2014) A new scenario framework for climate change research: Scenario matrix architecture. *Climatic Change* 122, 373–386.
- Vousdoukas MI, Mentaschi L, Hinkel J, Ward PJ, Mongelli I, Ciscar J-C and Feyen L (2020) Economic motivation for raising coastal flood defenses in Europe. *Nature Communications* 11, 2119.
- Wrathall DJ, Mueller V, Clark PU, Bell A, Oppenheimer M, Hauer M, Kulp S, Gilmore E, Adams H, Kopp R, Abel K, Call M, Chen J, DeSherbinin A, Fussell E, Hay C, Jones B, Magliocca N, Marino E, Slangen A and Warner K

(2019) Meeting the looming policy challenge of sea-level change and human migration. *Nature Climate Change* **9**, 898–901.

- Yamazaki D, Ikeshima D, Tawatari R, Yamaguchi T, O'Loughlin F, Neal JC, Sampson CC, Kanae S and Bates PD (2017) A high-accuracy map of global terrain elevations. *Geophysical Research Letters* 44, 5844–5853.
- Yesudian AN and Dawson RJ (2021) Global analysis of sea level rise risk to airports. *Climate Risk Management* **31**, 100266.
- Zoraghein H and O'Neill B (2020a) A spatial population downscaling model for integrated human-environment analysis in the United States. *Demographic Research* 43, 1483–1526.
- Zoraghein H and O'Neill BC (2020b) U.S. state-level projections of the spatial distribution of population consistent with shared socioeconomic pathways. *Sustainability* **12**, 3374.
- Zscheischler J, Martius O, Westra S, Bevacqua E, Raymond C, Horton RM, van den Hurk B, AghaKouchak A, Jézéquel A, Mahecha MD, Maraun D, Ramos AM, Ridder NN, Thiery W and Vignotto E (2020) A typology of compound weather and climate events. *Nature Reviews Earth & Environment* 1, 333–347.