# The JOURNAL of NAVIGATION

OL.	26, 1	NO.	3	July		1973
	Training Methods for Navigation at Sea and in the Air					251
	I—Training for Safe and Efficient Ship Operations					251
	L. A. HOLDER II—Simulation of Anti-collision Problems					258
	L.	L. REYNOLDS				
	III—Training Methods for Navigation in the Air W. P. Robinson					261
				C. Navigation Procedures Trainer		262
	J.	C. Bu	RT			
	V—The R.A.F. Air Navigation Simulator K. ROBERTSHAW AND J. A. TIFFEN					266
				Analysis of Avoiding Action		274
	K. HASEGAWA, K. KASAHARA, Y. YAMAZAKI AND Y. KAI					-/+
	The Accuracy of Predictions from Primary Radar and Secondary					
	Rad					282
		ARSH				
	Situat			У		290
		Class		ollisions		***
		V. FRI				299
				rge Ships in Shallow Water-I	I	311
	J. P	. Hoo	FT			
	and the same of	_		ing: Some Theoretical Conside	rations	320
		AKISI				
	Error	I. Lor				329
				Inertial Navigation Systems		341
	R. P	. G. C	OLL	NSON		341
				mputer for Correcting Ocean	Soundings	352
	Rut	H SHE	RWO			
				FORUM		
		I. W		on the Regulations for Preventing Collis	nons at Sea, 1972	365
				s the South Pole		373
		LEWI				• • • • • • • • • • • • • • • • • • • •
		sit to Ja				377
				Knot as a Unit of Speed		380
				TE AND O. STEWART		
		H. C		ese Contribution to Air Navigation		382
				ce Systems		385
	J.	WATT				
		Point I		ng		387
		G. Li		ets of Ships' Bridge Design		390
	PA	PERS		ENTED AT A SEMINAR		37-
	Reviev	WS				393

## THE ROYAL INSTITUTE OF NAVIGATION AT THE ROYAL GEOGRAPHICAL SOCIETY 1 KENSINGTON GORE LONDON SW 7

JOHN MURRAY (PUBLISHERS) LTD., 50 ALBEMARLE STREET, LONDON WI

#### THE ROYAL INSTITUTE OF NAVIGATION

Patron
H.R.H. THE PRINCE PHILIP DUKE OF EDINBURGH, K.G., K.T., O.M.

OFFICERS AND COUNCIL 1972-73

President G. E. Beck

Vice-Presidents
Captain V. A. M. Hunt, C.B.E.
Captain A. J. R. Tyrrell

Honorary Treasurer F. A. Haworth

Chairman of the Technical Committee H. E. Smith, O.B.E.

Chairman of the Membership and Fellowship Committee
Captain C. H. Cotter

Other Members of Council

Air Commodore B. Hamilton, O.B.E., D.F.C., A.F.C. S. S. D. Jones Captain I. S. S. Mackay, R.N. Captain R. Maybourn

Colin Mudie

Captain F. Ormonroyd, D.F.M. P. G. Reich

R. B. Richardson Captain P. A. Thompson Captain R. J. Turner

Executive Secretary M. W. Richey, M.B.E.

#### The Journal of Navigation

THE Journal is published quarterly by the Institute and is edited by M. W. RICHEY. It contains original papers contributing to the science of navigation, including those presented at meetings of the Institute together with the ensuing discussion. In addition the Journal includes a record of current navigational work, reviews of important books, and other matters of concern to those interested in navigation. The views expressed in the Journal are not necessarily those of the Institute, or of any organization or department to which the authors may belong. Crown Copyright may be reserved.


The Journal is issued free to all members of the Institute. It is sold to the public at two pounds per copy or, by subscription, at eight pounds thirty-five per annum (post free) and may be obtained through all booksellers and John Murray (Publishers) Ltd., 50 Albemarle Street, London W1. Back numbers dated two years prior to the current volume may be obtained from William Dawson & Sons, Ltd., (Back Issues Department), Cannon House, Folkestone,

Enquiries for advertising space should be addressed to the Institute offices.

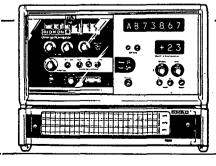
The postal address of the Institute is The Royal Institute of Navigation, at The Royal Geographical Society, 1 Kensington Gore, London SW7. (Telephone: 01-589 5021).

Volumes of the Journal can be bound for two pounds. The parts should be sent to William Clowes & Sons Ltd., 15 Cavendish Square, London, W1M oHT.

# Our message is clear-



- \* Redifon Telecommunications Ltd, formed less than two years ago, is rapidly finding its place in the front ranks of the world's telecommunications industry.
- \* You will find our radio communication equipments and navigational aids in use on land and sea all over the world. We export over 60% of our output and we are constantly endeavouring to improve the performance which makes this possible.
- \* We thank all our staff for their efforts. The honour of the Queen's Award to Industry is their achievement.



The Redifon Omega Navigator, one of the company's new products. It enables vessels to fix their position accurately, regardless of weather, at all times and anywhere on the world's surface.

Redifon Telecommunications Ltd, Broomhill Road, London, SW18 4JQ Telephone: 01-874 7281 Telex: 264029

\* A member of the Rediffusion organisation

## **Redifon Telecommunications Limited**

### ROYAL GEOGRAPHICAL SOCIETY

# MAP OF THE MOUNT EVEREST REGION

Scale I: 100,000

The Society's map of the Mount Everest region has been reprinted in slightly modified form and stocks are now available. The map, compiled and drawn in the Society's Drawing Office, represents the Society's association with successive Mount Everest expeditions over the last fifty years.

Price £2.00 including postage and packing.

## 'NAVIGATION, U.S.A.'

Navigation, the quarterly Journal of the American Institute of Navigation, is available to members of this Institute at a reduced subscription of £2 a year. Volume 20, No. 1 (Spring 1973), contains the following papers.

THE DEVELOPMENT OF THE ARTIFICIAL HORIZON FOR CELESTIAL NAVIGATION S. Moskowitz

LORAN-C ON THE LOWER GREAT LAKES
C. B. Jeffery

A SCHEME FOR ESTIMATING AIRCRAFT VELOCITY DIRECTLY FROM AIRBORNE RANGE MEASUREMENTS

SCALED ILLUSTRATION OF UNIT SPHERE GEOMETRY WITH NAVIGATION APPLICATIONS
S. C. Marcus

DIGITAL ATTITUDE REFERENCE SYSTEM (DARS)
B. H. Campbell and T. C. Coffey

NAVIGATION AID REQUIREMENTS FOR THE U.S. COASTAL/CONFLUENCE REGION  $E.\ B.\ Blood$ 

RIHANS (RIVER AND HARBOR AID TO NAVIGATION SYSTEM)  $R.\ L.\ Cook$ 

ACCURACY LIMITATIONS OF THE OMEGA NAVIGATION SYSTEM EMPLOYED IN THE DIFFERENTIAL MODE 5. M. Beukers

THE INSTITUTE'S PROFESSIONAL FILE

REVIEWS OF RECENT BOOKS

# Situation Display leaves nothing to the imagination

Kelvin Hughes Situation Display takes over where conventional radar displays leave off. On a big, bright unvisored screen it gives the navigator an instant 'Real World' picture of the scene around him. Ship's head up, compass stabilised, with all targets within the selected range clearly shown in relation to his own ship. And with tracks from all moving targets automatically building up on the screen so that he can assess at a glance, ranges, positions,


aspects, courses and approximate speeds of all ships within the selected radar range. With none of it left to the imagination. In poor visibility, in fact, the navigator gets as much – or more – information for collision avoidance as he would have from a view from the bridge on a clear day. Situation Display adds a whole new 'Real World' to Kelvin Hughes radar systems – and makes a big contribution to safety at sea.

#### KELVIN HUGHES

masters of marine electronics



internationally



For full details of Situation Display – or a practical demonstration, please write or telephone:

KELVIN HUGHES
A DIVISION OF SMITHS INDUSTRIES LIMITED

New North Road, Hainault, Ilford, Essex, England. Tel: 01-500 1020.

## **Authoritative Sailing-Ship Books**

#### **COOLIE SHIPS AND OIL SAILERS**

This book is a record of two special phases of sea life in Sailing Ships

190 Pages 9½" × 7½" 56 Illustrations £2.10 (per post £2.35)

#### THE COLONIAL CLIPPERS

The Great Wooden Ships of the Blackwall and other lines
400 Pages 9\(\frac{2}{3}\) \times 7\(\frac{1}{3}\) 81 Illustrations, 4 Plans £2.70 (per post £2.95)

#### THE CHINA CLIPPERS

A History of the celebrated Clipper Ships in the Chinese Opium and Tea Trades 310 Pages 9½" × 7½" 34 Illustrations £2.50 (per post £2.75)

#### THE LOG OF THE "CUTTY SARK"

The most authentic work, compiled from her log books and captain's abstracts

344 Pages 92" × 72" 52 Illustrations, 9 Plans £3.50 (per post £3.75)

#### THE LAST OF THE WINDJAMMERS

Vol. I. The Sailing Ships of the Seventies-Eighties
535 Pages 9\(\frac{2}{3}'' \times 7\(\frac{1}{3}''\) 126 Illustrations, 17 Plans
£3.60 (per post £3.89)

. Vol. II. The Deep-Water Sailing Ships, 1888–1928
470 Pages 9½" × 7½" 174 Illustrations, 17 Plans £3.60 (per post £3.89)

#### By BASIL LUBBOCK

All Lubbock's work is the product of original and comprehensive research. These books are recommended without reserve to the student of the sailing-ship

#### **MASTING AND RIGGING**

The Clipper Ship and Ocean Carrier

£4.20 (per post £4.45)

#### SAILING SHIP RIGS AND RIGGING

With authentic plans of famous vessels

£2.00 (per post £2.13 $\frac{1}{2}$ )

#### PLANK-ON-FRAME MODELS and Scale Masting and Rigging

Vol. I. £3.00 (per post £3.13 $\frac{1}{2}$ ) Vol. II. £2.50 (per post £2.63 $\frac{1}{2}$ )

By HAROLD A. UNDERHILL

A leading authority on Sail and Ship Modelling

Catalogue "N" giving further titles and details, free on request

## BROWN, SON & FERGUSON, LTD.,

52 DARNLEY STREET, GLASGOW, G41 2SG

#### WEBSTER NAVIGATIONAL AIDS

BENEKNOWLE, DIPTFORD, TOTNES, DEVON

**TEL: SOUTH BRENT 3202** 

## DESIGNERS OF NAUTICAL INSTRUMENTS FOR SHIPPING & YACHTS

INVENTOR & PATENTEE-LT. COMDR. M. W. G. WEBSTER, R.N., F.R.A.S., M.R.I.N.



## WEBSTER ASTRO-COMPUTOGRAPH Tested at Sea by Royal Navy

For rapid solution of Star & Planet sights. Fix from 4 star sight in 7 mins. Cuts calculation to minimum. Setting Slide Rule with Time, H.A., and Long. scales automatically places Protractor & T-Square in exact position to lay off intercept. Covers all LATS., N. & S. Beautifully engraved in colour. Mahogany box. Sight forms. Step by step instructions.

PRICE £145 Carriage £1.50

## WEBSTER REFLECTOGRAPH FOR COASTAL FIXING

Do you have difficulty with compass bearings in rough weather? The REFLECTOGRAPH combines sextant and Station Pointer but no angles need be read. Just sight 3 known objects in mirrors, position on chart and prick through centre. Machined perspex with rustless fittings. Approx. accuracy 50 yds. at 3 miles. The keen navigator can calculate log error, check leeway and tide effect or very accurately fix to calibrate compass with the PELORUS. Strong permanent wood stowage box.

If made of unbreakable MAKROLON.

PRICE £21.40 + V.A.T. , Postage 50p





#### WEBSTER YACHT PELORUS

#### IS YOUR STEERING COMPASS ACCURATE?

Your Compass is the most vital instrument of all. When was it last tested? Why not calibrate the deviation *yourself* whenever you like? You can swing and adjust it too. Instructions enclosed. Really strongly made with folding mahogany and tufnol stand, solid brass sights and *engraved* (not printed) every degree. Deviation read direct off scale. Also an excellent relative bearing indicator for the racing yachtsman. Stows away into small space.

PRICE £18-50 Postage 40p

#### THE YACHT VERSION OF THE ASTRO-COMPUTOGRAPH

Solves set of Star Sights and computes position in few minutes. Setting Disc and Slide-Rule calculates "visually" and cuts out mental effort and paper work. Clear, illustrated instructions and blank sight forms make it simpler for amateurs with little knowledge of astronomy. Suitable for any Latitudes. Size only 14×8 in. Rustless fittings and beautifully engraved in colour.



#### WEBSTER STAR-PLOT

Price £54 Postage +V.A.T. 50p

OUR PRODUCTS ARE INDIVIDUALLY MADE BY CRAFTSMEN AND CAREFULLY TESTED—SEND FOR ILLUSTRATED LEAFLETS

OR CASH WITH ORDER

#### NOW PUBLISHED

## MARINE TRAFFIC ENGINEERING

Proceedings of a Conference organized jointly by the ROYAL INSTITUTION OF NAVAL ARCHITECTS and the ROYAL INSTITUTE OF NAVIGATION at the NATIONAL PHYSICAL LABORATORY **MAY 1972** 

PRICE £6

## 'NAVIGATION-No. 83

#### July 1973

NAVIGATION (Paris), the quarterly Journal of the French Institute of Navigation, is available to Members of the Institute at the preferential subscription rate of £4.00 per annum. The July 1973 issue contains the following papers.

#### LES NOUVEAUTES TECHNIQUES

Localisation et poursuite d'Icebergs par A. CHERUBIN

Les oscillateurs atomiques et moléculaires ultrastables et leurs applications à la navigation par C. AUDOUIN

Le système d'atterrissage DOPPLER par P. FOMBONNE

Utilisation de radars et calculateurs associés pour la prévention des abordages de navires par D. GEOFFROIS

#### CHRONIQUE DU NAVIGANT

Dispositif d'aide à la navigation maritime en Gironde par M. LESPINE

Une Histoire instructive par P. R. J. REYNOLDS Le centenaire de Matthew F. MAURY par J. BOURGOIN

Le contrôle du trafic aérien et la prévention des collisions par M. CASTELBOU (Compagnie Nationale AIR FRANCE)

#### L'HISTOIRE ET LA NAVIGATION

Une histoire des systèmes de navigation V.L.F. par CL. POWELL

#### INFORMATIONS

Assemblée Générale Ordinaire de l'Institut Français de Navigation


Sauts de recalage du TUC

Sur la manoeuvre des très gros pétroliers par le Captain RODGER

Une année record de sinistres maritimes Promotion du Commandant L. CASSE


Sursis pour la chaine DECCA française

CHRONIQUE DES LIVRES & REVUES



IOTRON CORPORATION • 5 ALFRED CIRCLE • BEDFORD, MASSACHUSETTS U.S.A. • CABLE: IOTRON BOSTON

# INFALLIBILITY



# PREDICTOR-the most advanced marine radar in the world

Radar plotting is as easy as pressing a button. 'Predictor' radar tracks and plots every target on the screen continuously, automatically and with infallible accuracy. True or relative tracks are presented as 4 plots equally spaced in time, up-dated every 10 seconds.

And before you alter course or speed, 'Predictor' will work out the new triangle of velocities for every target and plot the *impending* situation—before you alter.

## Marconi Marine radar


The Marconi International Marine Co. Ltd.

Chelmsford Essex England
Tel (0245) 61701 Telex 99228 • A GEC-Marconi Electronics Company





# DEPENDABILITY



# RADIOLOCATOR-radar designed throughout for simplicity and reliability

Conventional . . . yes, but the best of its kind. 'Radiolocator' gives you really dependable, workaday radar at the right price. Solid-state circuitry. Only two thermionic devices—a long-life magnetron and choice of 12-inch or 16-inch CRT. All normal marine radar facilities, plus true bearing indication, are standard; and options include True Motion, compass stabilisation, reflection plotter, dual displays, and full or partial interswitching of dual installations.

## Marconi Marine radar

The Marconi International Marine Co. Ltd.

Chelmsford Essex England

Tel (0245) 61701 Telex 99228 • A GEC-Marconi Electronics Company



#### INTERNATIONAL HYDROGRAPHIC BUREAU

Avenue Président J. F. Kennedy, Monte-Carlo, Monaco

publishes

twice a year, in January and July, an English and a French edition of

## THE INTERNATIONAL HYDROGRAPHIC REVIEW

This publication contains papers and articles of topical interest on hydrography, oceanography and related ocean technology and sciences.

Approx. 160 pages, 18×27 cm; numerous illustrations. Annual subscription: 67.00 French Francs, plus postage.

Original articles for publication are welcome. Authors will

Original articles for publication are welcome. Authors will be paid an honorarium at the rate of 15 Gold Francs (about 5 U.S. Dollars) per printed page of 600 words.

The Bureau also publishes monthly

## THE INTERNATIONAL HYDROGRAPHIC BULLETIN

which contains topical news and reports the work of the world hydrographic community as well as lists all charts and publications issued by Member States' Hydrographic Offices.

(Bi-lingual publication—English and French)

Approx. 40 pages, 18×27 cm

Yearly subscription: 45 French Francs Individual issues: 4.50 French Francs

A reduction of 25% is allowed to booksellers. A 30% reduction is granted to research institutions, government offices, naval or merchant marine officers and to practising hydrographic surveyors of the IHO's Member States who send their orders direct to the Bureau.

The list of International Hydrographic Bureau publications, and the conditions of sale, will be supplied free on request.

### Marconi

## complete naval communications

#### ICS<sub>3</sub>


Marconi, the major United Kingdom designer and supplier of complete naval communication systems, has been entrusted by the Ministry of Defence (Navy) with the overall responsibility for the design and production of the Royal Navy's new communication system—ICS 3.

Based on an entirely new concept, ICS 3 will give the Royal Navy the most sophisticated, comprehensive and versatile communication system in the world, providing for transmission,

reception, control, supervision and message handling, in a range of basic packages scaled to meet the needs of different classes of ships.

#### **Other Systems**

Marconi also has a complete range of conventional s.s.b./i.s.b. naval communication systems capable of meeting the needs of large and small vessels, and is able to assist naval departments and shipbuilders with the planning, fitting and testing of complete ship communication systems.



#### Marconi Communication Systems

Complete civil and military static and mobile communication systems


Marconi Communication Systems Limited, Chelmstord, Essex, England A GEC-Marconi Electronics Company

LTD/HIOS



THE DECCA NAVIGATOR COMPANY LIMITED. DECCA RADAR LIMITED. LONDON





That's the kind of positioning accuracy you get from the latest marine radar simulator from Solartron-Schlumberger, You've a right to expect the best aids from the training specialists in this field. That's exactly what the Type 2080 Series offers you—the best fully digital system providing facilities to meet all your training requirements, supplied in either manual or programmable form.


- Pinpoint positioning accuracy of ±0.005n.m. in an area 1000n.m. square.
- Two or more independent exercises can be carried out in separate parts of the total playing area without mutual interference.
- The lightly loaded general purpose computer allows simulation of hyperbolic navigation systems and other aids.
- A capability of virtually unlimited expansion between one Own Ship and up to 256 targets and four Own Ships and up to 60 targets, without computer loading problems or loss of radar data.

Our marine radar simulators are vital aids to training in colleges and establishments around all the world's oceans. When you need total training capability, look to the training specialists.

SOLARTRON

Schlumberger

FARNBOROUGH HAMPSHIRE ENGLAND Telephone: 44433 (STD 0252) Telex: 85245



ENCOUNTER IN FOG. An article on three classic collisions appears at p. 299