RADIOCARBON DATES FROM THE ICE-FREE CORRIDOR

Thomas G Arnold

Department of Archaeology, Simon Fraser University, Burnaby, BC, Canada V5A-1S6. Email: tarnold@sympatico.ca.

ABSTRACT. The Ice-Free Corridor has been hypothesized as the main migration route into the Americas since the 1930s. Radiocarbon dates have been used by archaeology, geology, and palynology to date the corridor. A total of 564 ¹⁴C dates ranging between 20,000 and 8000 BP from the corridor area were gleaned from the published literature. After assessing these dates for suitability, 255 were plotted over four time periods. The results indicate that the corridor was not feasible as an early human migration route until after 11,000 BP, or after the appearance of Clovis south of the continental glaciers.

INTRODUCTION

The hypothesized Ice-Free Corridor has provided archaeology with a convenient explanation to account for the initial colonization of the Americas south of the Late Wisconsin ice sheets. Defined as an unglaciated area along the eastern slopes of the Rocky Mountains between the westward advancing Laurentide ice sheet and the eastward flowing Cordilleran and mountain glaciers (Figure 1), it was first proposed by Johnson (1933:22) to account for the then recently discovered Folsom points.

Debate over whether it was a deglaciation or a glacial maximum corridor has continued over the decades with an entire issue of Quaternary International (Volume 32; Mandryk and Rutter 1996) dedicated to this discussion (the following list of publications provides an introduction to the literature on the Ice-Free Corridor and should not be considered exhaustive: Antevs 1934; Bryan 1969; Reeves 1973; Fladmark 1979; Rutter 1980; Holloway et al. 1981; Hickman et al. 1983; Jackson 1983; White and Mathewes 1986; Schweger and Hickman 1989; Bobrowsky and Rutter 1992; Mandyrk 1992; Meltzer 1993; Beaudoin et al. 1996; Burns 1996; Catto et al. 1996; Levson and Rutter 1996; Mandryk 1996; Wilson 1996; Driver 1998; Schwegar 1989b). Mandryk (1992:20-53) provides a chronology of the debate. To summarize briefly, prior to the advent of radiocarbon dating, the last glacial maximum was estimated to have occurred about 25,000 years ago (Johnson 1933:24; Antevs 1935:304,306,307) with the formation of the corridor occurring sometime between 20,000 and 15,000 years ago. Despite the lack of archaeological evidence at this time for Clovis or Folsom age sites in Alaska or northeast Asia, the corridor was seen as the route of entry for Palaeoindian cultures south of the glacial ice. ¹⁴C dating revised these interpretations by showing that Clovis, Folsom, and the Late Wisconsin glaciation were more recent than previously assumed. According to Mandryk (1992:31–2), because archaeology was unwilling to accept a Mid-Wisconsin human entry into the New World, archaeologists redefined Johnson's deglaciation corridor as a glacial maximum corridor. Mandryk (1992:38) characterizes post-1960s corridor research as continuing to focus on the physical existence and timing of the corridor, with less debate on its environment.

This paper re-evaluates the ¹⁴C dates from the corridor, what they suggest about the timing of its appearance and the potential role of the corridor in the settlement of the Americas.

METHOD

The study area is shown in Figure 2 with its western limits defined by the Rocky Mountain Trench extending north from the Canada/United States border along the Columbia, Fraser, and Kenchika river valleys in British Columbia. This western limit is extended in the Yukon Territory along the Liard, Frances, and Pelley river valleys and follows the Yukon River to the Alaska/Yukon border where it proceeds north along the border to the Beaufort Sea. The northern limit is the northern coast

Canada (and immediate offshore islands) east from the Alaska/Yukon border to its intersection with the eastern limit in Queen Maude Gulf. The eastern limit begins with the political boundary between the Canadian provinces of Manitoba and Saskatchewan and extends north from the 60th parallel to Queen Maude Gulf. The southern limit of the study area runs along the Canada/United States border. This study area covers the eastern slopes of the Rocky Mountains, the potential northern staging area in the present-day Yukon and the southern outlet area in southern Alberta, Canada. ¹⁴C dates from within this study area and bracketed between 20,000 and 8000 BP were collected from a variety of published sources including journals, books, dissertations, theses, and databases. A total of 574 ¹⁴C dates from 343 separate sites were gleamed from the published literature.

Assessing these ¹⁴C dates follows Nelson (1998). These dates were assessed based on the ¹⁴C event of the sample dated, the samples relationship to its stratigraphic provenance, and whether it conformed to a standard ¹⁴C date as defined by Stuiver and Polach (1977:356). This process reduced the original 574 dates to 255 dates from 164 locations. Figures 3A and 3B display the distributions of

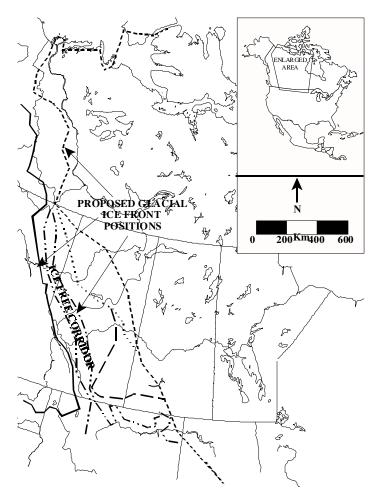


Figure 1 Traditional view of the Ice-Free Corridor (after Reeves 1973)

dated locations before and after assessment. The reasons for rejected dated samples being eliminated from the study were:

- 1. The ¹⁴C event could not be identified or was known to provide unreliable dates (e.g., freshwater shell, plants or lake sediment samples are known to be affected by hard water in the study area).
- 2. The dated sample is not closely related to its stratigraphic provenance. The sample was from the surface, was redeposited, or the sample came from wide stratigraphic context.
- Dated sample were not pretreated properly or did not correspond to other dates from the same stratigraphic context.

Figure 4 notes physiographic features mentioned in the text and Figures 5–9 illustrate the distribution of these dated locations through time. Table 1 (see Appendix) lists the name, date, 1 standard deviation, and reference for each site location.



Figure 2 Location of study area

Prelude to Late Wisconsin Maximum

Prior to the last glacial maximum the study area was devoid of ice as evident by dated plant and animal remains (Vincent 1989:112–3; Hughes et al. 1981:338; Burns1996:108; Burns and Young 1994: 394; Young et al. 1992:1576, 1994:685). As the Mid-Wisconsin drew to a close the Laurentide continental glacier advanced. In the north the glacier advanced west of the Mackenzie River and was

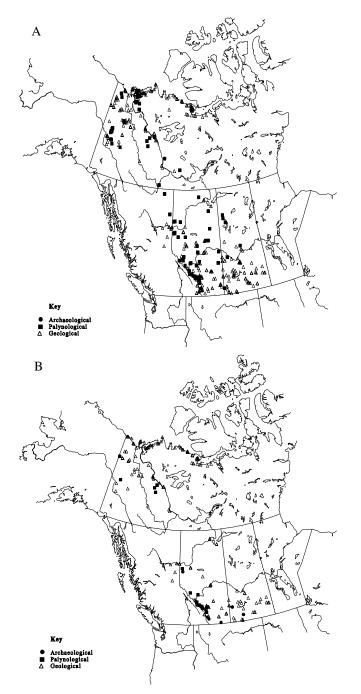


Figure 3 Radiocarbon dated site locations before (A) and after (B) assessment

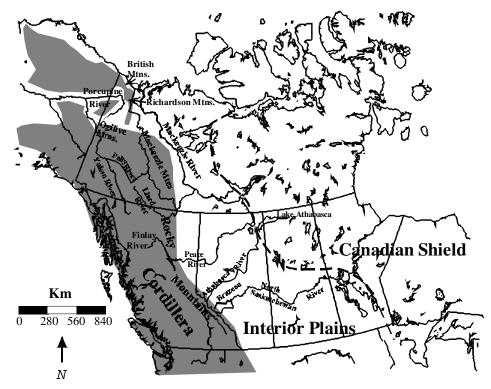


Figure 4 Geographical features of the study areas (after Driver 1998)

blocked by the Richardson and Mackenzie Mountains (see Figure 4 for place names) (Vincent 1989: 129–30; Hughes et al. 1981:329–65). In some instances ice lobes reached 40 km up some river valleys in the Mackenzie Mountains but it was only during the retreat of the Laurentide ice that some mountain glaciers appear to have coalesced with continental ice (Vincent 1989:130). In the Laird River valley, in southeast Yukon, a date of $23,900 \pm 1140$ BP (GSC-2811) from the upper zone of a silt unit was overlain by till indicating that Cordilleran and mountain glaciers advanced through the Laird Plain after this time (Klassen 1987:8; Klassen 1978:1884). No evidence for coalescence between the Laurentide and Montane or Cordilleran glaciers exists on the eastern slopes of the mountains.

Further south in the northern Rocky Mountains of northeastern British Columbia, the sedimentary successions indicate that Late Wisconsin Laurentide ice reached no higher then 950 m asl in the mountains or foothills in the Peace River district and that it occurred after 22,000 BP (Catto et al. 1996:24–6; Liverman et al. 1989:266–74). Montane glaciers did not reach the eastern slopes of the Rocky Mountains until after the Laurentide began to recede. This was evident by the presence of ¹⁴C dates west of the Finlay River of 18,750 ± 120 (TO-709) and 15,180 ± 100 (TO-708) (Catto et al. 1996:23–29; Bobrowsky and Rutter 1992:16–19).

Recent geological research south of the Athabasca River indicated that coalesced glaciers, at the height of the Late Wisconsin, blocked southwestern and central Alberta. Subtill and paleontological studies by Young et al. (1994:683–6, 1999:1567–81) indicated that only Late Wisconsin ice advanced from the north and east and flowed south and west across Alberta up to 1400 m asl. Levson and Rutter (1996:33–51), citing lithologic, stratigraphic, and morphologic evidence, concluded that

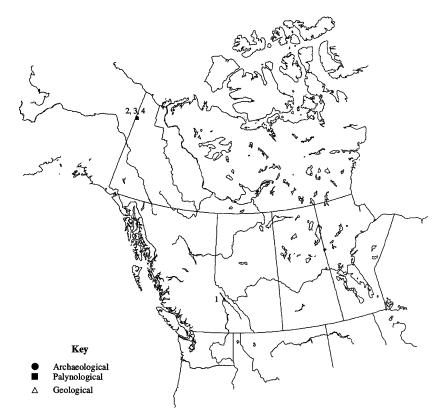


Figure 5 Period 1 site locations, 20,000-17,001 BP

the advancing Laurentide ice coalesced with combined valley and Cordilleran glaciers flowing east out of the Athabasca, Brazeau, and North Saskatchewan river valleys and flowed to the southeast. Since the natural flow out of these valleys was to the northeast, downhill, only the advancing Laurentide ice sheet could have provided the diversion necessary to deflect the east flowing glaciers upslope (Levson and Rutter 1996:44–46, 48) to the south.

Period I: 20,000-17,001 BP

This time period is represented by only four dates from three sites ranging from 19,650 BP to 17,880 BP (Figure 5). The sites are at opposite ends of the study area and confirm that the height of the glaciation occurred during this time period. The environment was either too severe or the land-scape was covered by glaciers to permit plants or animals to survive. The three dates from the two Bluefish Cave sites confirm that eastern Beringia remained unglaciated at the height of glaciation. The lone date from the Rocky Mountain Trench in the south suggests that Cordilleran glaciers reached their maximum extent sometime after 18,500 BP since the sample came from a sand and silt unit that underlay two separate tills (Berry and Dimmie 1982:70).

Period II: 17,000-14,001 BP

There is an increase in the number of sites during this post-glacial maximum period (Figure 6). Their distribution suggests that deglaciation was occurring simultaneously at either end of the corridor. In the south one dated sample, on badly weathered bone (AECV-681C), appears to be from

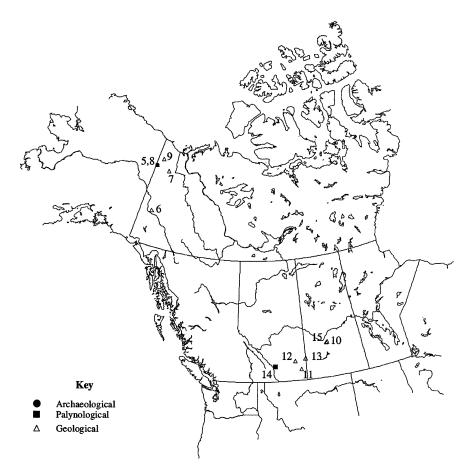


Figure 6 Period 2 site locations, 17,000-14,001 BP

lacustrine sediments overlying bedrock and may represent the earliest glacial lake sediments in the region (Evens 2000:940). Other bone sample dates that have been identified as mammoth (GCS-1199) and the genus *Equus* (S-1305) came from possible lacustrine or riverine sands or gravels (Lowdon et al 1975:16; Rutherford et al. 1979:54). The wood sample from the base of the Cartwright Lake core indicates that trees or shrubs were again present in the foothills of the Rocky Mountains. In the north, dated samples indicated the environment supported mammoth (GSC-1893 and GSC-3053) and muskox (RIDDL-557). The latter sample was from a lower loess layer from Bluefish Cave 3 (Cinq-Mars in Morlan 2001) and indicated a dry wind blown environment. Dated wood samples from Old Crow River (GSC-730-2) and the Upper Porcupine River (GSC-2431) indicate trees or shrubs were also present at this time.

Period III: 14,000-11,001 BP

Fifty-three dated site locations occurred in this time period (Figure 7). As with Period II, the dated site locations occurred in two groups at opposite ends of the study area but the extent of the site distribution has increased. In the north three sub-groups or clusters were indicated along the coast, the Mackenzie River and eastern Beringia (Yukon). The dated samples from the Coastal and Northeastern cluster were all conducted on plant material (wood, grass, moss) except for two marine shell dates from along the eastern coast. With the exception of the marine shells, which came from fine-

grained marine sediments, the remaining Coastal Cluster dates derive from a variety of geological context including outwash plain, glaciofluvial gravels, and peat deposits. The Northeastern Cluster sample material came mainly from deltaic deposits along the Mackenzie River associated with Glacial Lake Mackenzie (Smith 1992; 1994; Lemmen et al. 1995). The lone exception, Andy Lake (TO-2295) (Szeicz et al. 1995), came from a small lake in the Mackenzie Mountains to the west indicating this had become ice-free by this time. The Northwest Cluster sample material included a wider range of material including faunal remains. The latter included horse, mammoth, caribou, moose, mountain sheep, saiga antelope, owl, and bison, which suggested a rich diverse environment in this area. Identified floral samples included willow and possible birch.

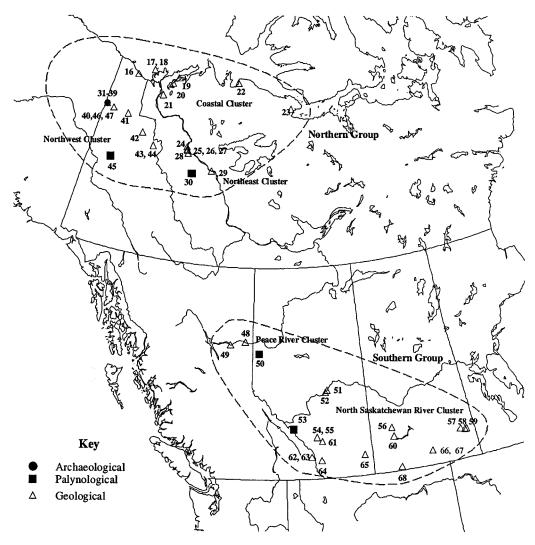


Figure 7 Period 3 site locations, 14,000-11,001 BP

In the south, the large cluster south of the North Saskatchewan River has grown and sites were present throughout Alberta and Saskatchewan. Dated faunal remains included mammoth, bison, and horse while willow was the only identified floral remain dated. To the northwest of this cluster was the small (3 dated site locations) Peace River Cluster. These two southern clusters appear separated by an area containing no dated site locations. This suggests a second area able to support plants and animals was developing independently of the older and more southern North Saskatchewan Cluster.

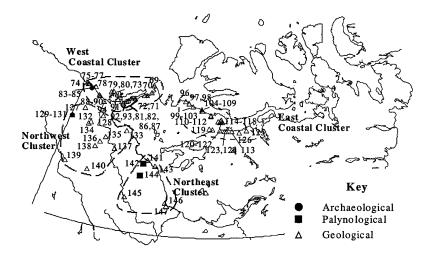


Figure 8 Period 4 northern group site locations, 11,000-8000 BP

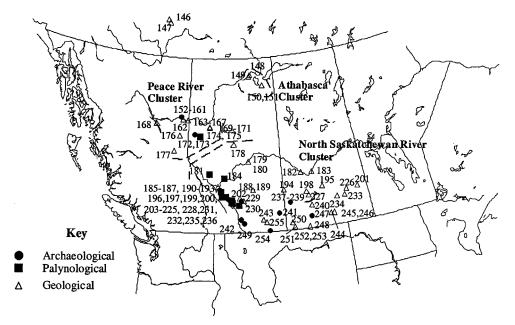


Figure 9 Period 4 southern group site locations, 11,000-8000 BP

Period 4: 11,000-8000 BP

One hundred and eighty-seven dated samples from 165 separate site locations were included in this period (Figures 8 and 9). These included 51 archaeological dates (from 16 sites), 115 geological dates (from 102 sites), and 18 palynological dates (from 11 sites). It was during this period that the distribution of dated sites came closest to encompassing the entire length of the ice-free corridor, from the northern coast and Beringian Refugia to the Canada/United States border. Several gaps appeared in this distribution that may reflect a sporadic or patchy colonization process of recently deglaciated landscape. These gaps exist between the Peace Cluster and the Athabasca Cluster and between the Athabasca Cluster and the Northeastern Cluster. The area in between these clusters may not necessarily have been devoid of all plants and animals but were substantially more barren to the point that the preservation of datable material was more unlikely.

DISCUSSION

I have interpreted these distributions as representing evidence of areas able to support plant and animal life while those areas devoid of dated samples could not. Such an interpretation has been proposed by other researchers (e.g. Burns 1996:107–12; Wilson 1996:97–105). An alternative interpretation could involve a lack of research in areas devoid of dated samples, a lack of exposure of appropriate sediment layers, or a lack of preservation.

Figure 3A should dispel the notion that a lack of research has greatly influenced the distributions. It shows that dated samples have been recovered from throughout the study area. In addition, date lists (e.g. Clague 1980; Jackson and Pawson 1984; Bobrowsky and Rutter 1992:16–17; Lemmen et al. 1995; Liverman et al. 1989; Burns and Young 1994; Burns 1996; Young et al. 1999; Young et al. 1994) that include dates both younger and older than the dates included in this study provide additional evidence that a lack of research is not an acceptable explanation. Similarly, the presence of dated samples from geological contexts older than 20,000 BP indicates that a lack of exposure of appropriate geological sections cannot explain the distribution. Finally, I would argue that the lack of preservation supports the interpretation presented above because the areas lacking dated samples were barren only in the sense that they could not support sufficient plant or animal populations to leave evidence in the geological record, not that they were necessarily devoid of all life (Wilson 1996: 97–105).

Palynology provides support for such an interpretation. In palynology, pollen grains are counted within a specified volume of sediment. For these counts to be statistically meaningful, a minimum number of grains must be counted per volume analyzed (Berglund and Ralska-Jasiewiczowa 1986: 462). This means that layers of sediment that do not reach these minimum counts can be considered barren. I would argue, by rough analogy, that the same is true for geological layers in areas that have not as yet provided dated samples.

I would further argue that if the environment were not productive enough to leave evidence in the geological record than it could not support human populations. Although future research may add new dated sample locations, the most parsimonious explanation of the present evidence indicates that the corridor could not have been used as an early human migration route until after 11,000 BP. This is too late to account for Clovis, which first appears about 11,500 BP (Taylor et al. 1996). Thus, alternative migration routes or time periods must be considered to explain the appearance of Clovis and Folsom at the end of the Pleistocene.

ACKNOWLEDGMENTS

This research was conducted as partial fulfillment of my doctoral studies in the Department of Archaeology, Simon Fraser University. Financial support was provided by both the Department of Archaeology and Simon Fraser University. The following professors provided much needed guidance for which I am grateful: Dr K Fladmark, Dr J Driver, and Dr E Nelson.

REFERENCES

- Antevs E. 1934. Climate and early man in North America. *American Journal Science* 28:304–11.
- Apland B, Harington CR. 1994. Pleistocene bison skeleton (Bison bison cf. Occidentalis) from Clayhurst crossing, British Columbia. *Geographie physique et Quaternarie* 48(2):213–23.
- Beaudoin AB. 1991. Alberta radiocarbon dates 1988– 1989, Archaeology in Alberta 1988 and 1989, Archaeological Survey, Provincial Museum of Alberta, *Occasional Paper*, No. 33
- Beaudoin AB, Wright M, Ronaghan B. 1996. Late Quaternary landscape history and archaeology in the 'Ice-Free Corridor': some recent results from Alberta. *Quaternary International* 32:113–26.
- Beierle B, Smith DG. 1998. Severe drought in the early Holocene (10,000–6800 BP) interpreted from lake sediment cores, southwestern Alberta, Canada. *Palaeogeography, Palaeoclimatologty, Palaeoecology* 140:75–83.
- Berglund B, Ralska-Jasiewiczowa M. 1986. Pollen analysis and pollen diagrams. In: Berglund BE, editor. *Handbook of Holocene palaeoecology and palaeohydrology*. London: Wiley & Sons Ltd. p 455–84.
- Berry JC, Drimmie RJ. 1982. University of Waterloo radiocarbon dates I. *Radiocarbon* 24(1):68–82.
- Blake Jr W. 1983. Geological Survey of Canada radiocarbon dates XXIII. Geological Survey of Canada. Paper 83–7.
- Blake Jr W. 1984. Geological Survey of Canada radiocarbon dates XXIV. Geological Survey of Canada. Paper 84–7.
- Blake Jr W. 1986. Geological Survey of Canada radiocarbon dates XXV. Geological Survey of Canada. Paper 85–7
- Blake W Jr. 1987. Geological Survey of Canada Radiocarbon Dates XXVI. Geological Survey of Canada, Paper 86–7.
- Blake W Jr. 1988. Geological Survey of Canada Radiocarbon Dates XXVII. Geological Survey of Canada, Paper 87–7.
- Bryan AL. 1969. Early man in America and the Late Pleistocene chronology of western Canada and Alaska. *Current Anthropology* 10(4):339–65.
- Bobrowsky P, Rutter NW. 1992. The Quaternary geologic history of the Canadian Rocky Mountains. *Geographie physique et Quaternaire* 46(1):5–50.
- Burns JA. 1986. A 9000-year-old Wapiti (Cervus elaphus) skeleton from northern Alberta, and its implica-

tions for the Early Holocene Environment. *Géographie physique et Quaternaire* Vol. XL(1):105–8.

- Burns JA. 1996. Vertebrate paleontology and the alleged Ice-Free Corridor: the meat of the matter. *Quaternary International* 32:107–12.
- Burns JA, Young RR. 1994. Pleistocene mammals of the Edmonton area, Alberta. Part I. The carnivores. *Canadian Journal of Earth Sciences* 31:393–400.
- Catto N, Liverman DGE, Bobrowsky P, Rutter N. 1996. Laurentide, cordilleran, and montane glaciation in the western Peace River – Grande Prairie Region, Alberta and British Columbia, Canada. *Quaternary International* 32:21–32.
- Christiansen EA. 1979. The Wisconsinan deglaciation of southern Saskatchewan and adjacent areas. *Canadian Journal of Earth Sciences* 16:913–38.
- Christiansen EA. 1983. The Denholm landslide, Saskatchewan, Part I: Geology. Canadian Geotechnical Journal 20:197–207.
- Christiansen ES, Sauer EK. 1988. Age of the Frenchman Valley and associated drift south of the Cypress Hills, Saskatchewan, Canada. *Canadian Journal of Earth Sciences* 25:1703–8.
- Cinq-Mars J. 1979. Bluefish Cave I: a Late Pleistocene eastern Beringian cave deposit in the northern Yukon. *Canadian Journal of Archaeology* 3:1–32.
- Cinq-Mars J, Harington CR, Nelson DE, MacNeish RS. 1991. Engigstciak revisted: a note on early Holocene AMS dates from the Buffalo Pit. In: NOGAP Archaeological Project: an integrated archaeological research and management approach. Canadian Archaeological Association, Occasional Paper No. 1.
- Clague JJ. 1980. Late Quaternary geology and geochronology of British Columbia: Part 1: radiocarbon dates. Geological Survey of Canada, Paper 80–13
- Driver JC. 1998. Human adaptation at the Pleistocene/ Holocene boundary in western Canada, 11,000 to 9000 BP. *Quaternary International* 49/50:141–50.
- Driver JC, Handly M, Fladmark KR, Nelson DE, Sullivan GM, Preston R. 1996. Stratigraphy, radiocarbon dating and culture history of Charlie Lake Cave, British Columbia. Arctic 49(3):265–77.
- Dyck W, Fyles JG. 1962. Geological Survey of Canada radiocarbon dates I. *Radiocarbon* 4:13–26.
- Dyck W, Fyles JG. 1963. Geological Survey of Canada radiocarbon dates II. *Radiocarbon* 5:39–55.
- Dyck W, Fyles JG. 1964. Geological Survey of Canada radiocarbon dates III. *Radiocarbon* 6:167–81.

- Dyck W, Lowdon JA, Fyles JG, Blake W Jr. 1966. Geological Survey of Canada radiocarbon dates V. *Radiocarbon* 8:96–127.
- Evans DJA. 2000. Quaternary geology and geomorphology of the Dinosaur Provincial Park area and surrounding plains, Alberta, Canada: the identification of former glacial lobes, drainage diversions and meltwater flood tracks. *Quaternary Science Reviews* 19:931– 58.
- Evans DJA, Campbell IA. 1992. Glacial and Postglacial stratigraphy of Dinosaur Provincial Park and surrounding plains, southern Alberta, Canada. *Quaternary Science Reviews* 11:535–55.
- Fladmark KR. 1979. Routes: alternative migration corridors for early man in North America. American Antiquity 44(1):55–69.
- Fladmark KR, Driver JC, Alexander D. 1988. The Paleoindian component at Charlie Lake Cave (HbRf-39). *British Columbia American Antiquity* 53(2):371–84.
- Harington CR, Cinq Mars J. 1995. Radiocarbon dates on Saiga Antelope (Saiga tatarica) fossils from Yukon and the Northwest Territories. *Arctic* 48(1):1–7.
- Harrison JE. 1976. Dated organic material below Mazama (?) tephra: Elk Valley, British Columbia. Geological Survey of Canada, *Paper* 76-1C
- Head T. 1999. Report of radiocarbon dating analysis from BETA Analytic. Copy provided by T Head, Bison Historical Services, Calgary, Alberta.
- Hickman M, Schweger CE. 1996. The Late Quaternary palaeoenvironmental history of a presently deep freshwater lake in east-central Alberta, Canada and palaeoclimate implications. *Palaeogeography, Palaeoclimatology, Palaeoecology* 123:161–78.
- Hickman M, Schweger CE, Habgood T. 1984. Lake Wabamun, Alta.: a paleoenvironmental study. *Canadian Journal of Botany* 62:1438–65.
- Holloway RG Bryant VM Jr, Valastro S. 1981. A 16,000 year pollen record from Lake Wabamun, Alberta, Canada. *Palynology* 5:195–208.
- Hughes OL, Harington CR, Janssens, JA, Matthews, JV, Morlan, RE, Rutter NW, Schweger CE. 1981. Upper Pleistoncene stratigraphy, paleoecology, and archaeology of the northern Yukon interior, eastern Beringia 1. Bonnet Plume Basin. *Arctic* 34(4):329–65.
- Jackson LE, Pawson M. 1984. Alberta radiocarbon dates: listings of radiocarbon dates with regional significance to the Late Quaternary geochronology and geomorphology of Alberta. Geological Survey of Canada, Paper 83-25.
- Jackson LE Jr. 1983. Comments on chronology of Late Wisconsinan glaciation in middle North America. *Quaternary Science Review* 1:vii–xiv.
- Johnson WA. 1933. Quaternary geology of North America in relation to the migration of man. In Jenness D, editor. *The American Aborigines*. Toronto: University of Toronto Press. p 11–45.
- Klassen RW. 1978. A unique stratigraphic record of the

late Tertiary-Quaternary events in southeastern Yukon. *Canadian Journal of Earth Sciences* 15:1884– 6.

- Klassen RW. 1987. The Tertiary Pleistocene stratigraphy of the Laird Plain, Southeastern Yukon Territory. Geological Survey of Canada, *Paper* 86-17.
- Lemmen DS, Duk-Rodkin A, Bednarski JM. 1995. Late glacial drainage systems along the northwestern margin of the Laurentide Ice Sheet. *Quaternary Science Reviews* 13:805–28.
- Levson VM, Rutter NW. 1996. Evidence of cordilleran Late Wisconsinan glaciers in the 'Ice-Free Corridor'. *Quaternary International* 32:33–51.
- Liverman DGE, Catto NR, Rutter NW. 1989. Laurentide Glaciation in west-central Alberta: a single (Late Wisconsinan) event. *Canadian Journal of Earth Sciences* 26:266–74.
- Lowdon JA, Blake W Jr. 1968. Geological Survey of Canada radiocarbon dates VII. *Radiocarbon* 10:207– 45.
- Lowdon JA, Blake W Jr. 1970. Geological Survey of Canada radiocarbon dates IX. *Radiocarbon* 12:46–86.
- Lowdon JA, Blake W Jr. 1973. Geological Survey of Canada radiocarbon dates XIII. Geological Survey of Canada, Paper 73–7.
- Lowdon JA, Blake W Jr. 1975. Geological Survey of Canada radiocarbon dates XV. Geological Survey of Canada, Paper 75–7.
- Lowdon JA, Blake W Jr. 1976. Geological Survey of Canada radiocarbon dates XVI. Geological Survey of Canada, Paper 76–7.
- Lowdon JA, Blake W Jr. 1977. Geological Survey of Canada radiocarbon dates XVII. Geological Survey of Canada, Paper 77–7.
- Lowdon JA, Blake W Jr. 1978. Geological Survey of Canada radiocarbon dates XVIII. Geological Survey of Canada, Paper 78–7.
- Lowdon JA, Blake W Jr. 1979. Geological Survey of Canada radiocarbon dates XIX. Geological Survey of Canada, Paper 79–7.
- Lowdon JA, Blake W Jr. 1980. Geological Survey of Canada radiocarbon dates XX. Geological Survey of Canada, Paper 80–7.
- Lowdon JA, Fyles JG, Blake W Jr. 1967. Geological Survey of Canada radiocarbon dates VI. *Radiocarbon* 9: 167–8.
- Lowdon JA, Robertson IM, Blake W Jr. 1971. Geological Survey of Canada radiocarbon dates XI. *Radiocarbon* 13:255–324.
- MacDonald GM, Beukens RP, Kieser WE. 1991. Radiocarbon dating of limnic sediments: a comparative analysis and discussion. *Ecology* 72(3):1150–5.
- Mandryk CS. 1992. Paleoecology as contextual archaeology: human viability of the Late Quaternary ice-free corridor, Alberta, Canada. Unpublished PhD dissertation. University of Alberta, Edmonton.
- Mandryk CS. 1996. Late Wisconsinan deglaciation of

Alberta: processes and paleogeography. *Quaternary International* 32:79–85.

- Mandryk CS, Rutter N. 1996. The Ice-Free Corridor revisted. In: Mandryk CS, Rutter N, guest editors. *Qua*ternary International 32.
- Mathews WH. 1980. Retreat of the last ice-sheets in northeastern British Columbia and adjacent Alberta. Geological Survey of Canada. *Bulletin* 331
- McCallum KJ, Dyck W. 1960. University of Saskatchewan radiocarbon dates II. American Journal of Science, Radiocarbon Supplement 2:73–81.
- McCallum KJ, Wittenberg J. 1962. University of Saskatchewan radiocarbon dates III. *Radiocarbon* 4: 71–80.
- McCallum KJ, Wittenberg J. 1965. University of Saskatchewan radiocarbon dates IV. *Radiocarbon* 7: 229–35.
- McCallum KJ, Wittenberg J. 1968. University of Saskatchewan radiocarbon dates V. *Radiocarbon* 10: 374–5.
- McNeely R. 1989. Geological Survey of Canada radiocarbon dates XXVIII. Geological Survey of Canada, Paper 88–7.
- McNeely, R. and McCuaig, S. 1991. Geological Survey of Canada radiocarbon dates XXIX. Geological Survey of Canada, Paper 89–7.
- McNeely, R. and Jorgensen, PK. 1992. Geological Survey of Canada radiocarbon dates XXX. Geological Survey of Canada, Paper 90–7.
- Meltzer DJ. 1993. Pleistocene peopling of the Americas. Evolutionary Anthropology 1(5):157–69.
- Meyer D, Liboiron H. 1990. A Paleoindian drill from the Niska site in southern Saskatchewan. *Plains Anthropologists* 35(129):299–302.
- Morlan RE. 1980. Taphonomy and archaeology in the Upper Pleistocene of the northern Yukon Territory: a glimpse of the peopling of the New World. National Museum of Man, Archaeological Survey of Canada. *Mercury Series Paper* No. 94.
- Morlan RE. 2001. Canadian Archaeological Radiocarbon Database. Complied by Richard E Morlan. Database programming and design by Pictographics Ltd.
- Nelson DE. 1998. *Radiocarbon dating definitions and their consequences*. Isotope Lab Internal Report.
- Rains B, Welch J. 1988. Out-of-phase Holocene terraces in part of the North Saskatchewan river basin, Alberta. *Canadian Journal of Earth Sciences* 25:454–64.
- Reasoner MA, Hickman M. 1989. Late Quaternary Environmental change in the Lake O'Hara Region, Yoho National Park, British Columbia. *Palaeogeography*, *Palaeoclimatology*, *Palaeoecology* 72:291–316.
- Reasoner MA, Osborn G, Rutter NW. 1994. Age of the Crowfoot advance in the Canadian Rocky Mountains: a glacial event coeval with the Younger Dryas oscillation. *Geology* 22:439–42.
- Reeves BOK. 1973. The nature and age of the contact between the laurentide and cordilleran ice-sheets in the

western interior of North America. *Arctic and Alpine Research* 5(1):1–16.

- Reeves BOK, Dormaar JF. 1972. A partial holocene pedological and archaeological record from the southern Alberta Rocky Mountains. Arctic and Alpine Research 4(4):325–36.
- Ronaghan B. 1993. The James Pass project: early Holocene occupation in the front ranges of the Rocky Mountains. *Canadian Journal of Archaeology* 17:85– 91.
- Rutherford AA, Wittenberg J, Wilmeth R. 1979. University of Saskatchewn radiocarbon dates VIII. *Radiocarbon* 21(1):48–94.
- Rutter NW. 1980. Late Pleistocene history of the western Canadain Ice-Free Corridor. *Canadian Journal of An*thropology 1:1–7.
- Schweger CE, Hickman M. 1989. Holocene paleohydrology of central Alberta: testing the general-circulationmodel climate simulations. *Canadian Journal of Earth Sciences* 26:1826–33.
- Schweger CE. 1989. Paleoecology of the western Canadian Ice-Free Corridor. In: Fulton RJ,e ditor. *Quaternary geology of Canada and Greenland*. Ottawa: Geological Survey of Canada.
- Shackleton DM, Hills LV. 1977. Post-glacial ungulates (Cervus and Bison) from Three Hills, Alberta. Canadian Journal of Earth Sciences 14:963–86.
- Smith DG. 1992. Glacial Lake Mackenzie, Mackenzie Valley, Northwest Territories, Canada. Canadian Journal of Earth Sciences 29:1756–66.
- Smith DG. 1994. Glacial Lake McConnell: paleogeography, age, duration, and associated river deltas, McKenzie River Basin, Western Canada. *Quaternary Science Review* 13:829–43.
- Stuiver M, Polach H. 1977. Reporting on ¹⁴C data. Radiocarbon 19(3):355–63.
- Szeicz JM, MacDonald GM, Duk-Rodkin A. 1995. Late Quaternary vegetation history of the central Mackenzie Mountains, Northwest Territories, Canada. *Palaeogeography, Palaeoclimatology, Palaeoecology* 113:351–71.
- Taylor RE, Haynes CV Jr, Stuiver M. 1996. Clovis and Folsom age estimates: stratigraphic context and radiocarbon calibrations. *Antiquity* 70(269):515–25.
- Van Dyke S. 1994. Oldman River Dam Prehistoric Archaeology Mitigation Program technical series no. 1: campsites study. Archaeological Survey of Alberta, Manuscript Series, Alberta Culture, Provincial Museum of Alberta.
- Vincent JS. 1989. Quaternary geology of the northern Canadian Interior Plains. In: Fulton RJ, editor. *Quaternary geology of Canada and Greenland*. Geological Survey of Canada, No. 1. p 100–37.
- Walton A, Trautman MA, Friend JP. 1961. Isotopes, Inc. radiocarbon measurements I. *Radiocarbon* 3:47–59.
- White JM, Osborn G. 1992. Evidence for a Mazama-like tephra deposited ca. 10,000 BP at Copper Lake, Banff

National Park, Alberta. *Canadian Journal of Earth Sciences* 29:52–62.

- White JM, Mathewes RW. 1986. Postglacial vegetation and climatic change in the upper Peace River District, Alberta. *Canadian Journal of Botany* 64:2305–18.
- Wilson MC. 1996. Late Quaternary vertebrates and the opening of the Ice-Free Corridor, with special reference to the genus bison. *Quaternary International* 32: 97–105.
- Wilson M, Churcher CS. 1978. Late Pleistocene cameloops from the Gallelli Pit, Calgary, Alberta: Morphology and geologic setting. *Canadian Journal of Earth Sciences* 15(5):729–40.
- Woolf K. 1993. Radiocarbon chronology for glacial Lake Peace. Unpublished MS thesis. Department of Geography, Simon Fraser University.
- Young RR, Burns JA, Rains RB, Chowalter DB. 1999. Late Pleistoncene glacial geomorphology and environment of the Hand Hills region and southern Alberta, related to Middle Wisconsin fossil prairie dog sites. *Canadian Journal of Earth Sciences* 36:1567– 81.
- Young RR, Burns JA, Smith DG, Arnold LD, Rains RB. 1994. A single Late Wisconsin Laurentide glaciation, Edmonton area and southwestern Alberta. *Geology* 22:683–6.

Table 1: Site Identification (Site Name, Date±error (1 SD), Lab No., Reference)	
1. Rocky Mnt. House, 18430±340, WAT-130, Berry and Dimmie 1982	31. Bluefish Cave 1, 12900±50, GSC-2881, Cinq-Mars 19
2. Blufish Cave 2, 19640±170, RIDDL-330, Morlan ±2001	32. Bluefish Cave 1, 12845±250, CRNL-1220, Morlan 20
3. Bluefish Cave 3, 18970±14 90, TO-1266, Morlan 2001	33. Bluefish Cave 1, 12830±60, CAMS-23468, Morlan 20
4. Bluefish Cave 2, 17880±330, CRNL-1221, Morlan 2001	34. Bluefish Cave 1, 11570±60, CAMS-23472, Morlan 20
5. Bluefish Cave 3, 14370±130, RIDDL-557, Morlan 2001	35. Bluefish Cave 1, 12210±210, RIDDL-277, Morlan 20
6. Scroggie Creek, 16200±70, GSC-1893, Blake 1988	36. Bluefish Cave 1, 13580±80, CAMS-23473, Morlan 20
7. Upper Porcupine River, 15920±110,GSC-2431, Lowdon and Blake 1980	37. Bluefish Cave 3, 13390±180, RIDDL-279, Harington
8. Bluefish Cave 2, 15540±70, GSC-3053, McNeely 1989	38. Bluefish Cave 3, 12370±440, CRNL-1236, Morlan 20
9. Old Crow River, 14390±80, GSC-730-2, Blake 1988	39. Bluefish Cave 3, 13350±100, BETA-129151, Morlan
10. Sutherland, 14040±470, S-685, Rutherford et al. 1979; Christiansen 1979	40. Old Crow, MkVl-9, 11990±90, I-7765, Morlan 1980
11. Medicine Hat, 15200±130, GSC-1399, Lowdon and Blake 1975	41. Upper Porcupine, 13500±160, GSC-2553, Lowdon an
12. Provincial Park, 16790±270, AECV-681C, Evans and Campbell 1992	42. Caribou River, 12400±60, GSC-3691, McNeely and N
13. Empress CPR Pit, 14200±560, GSC-119, Lowdon and Blake 1975	43. Snake River, 11800±70, GSC-2745, McNeely 1989
14. Cartwright Lake, 15670±960, TO-5190, Beierle and Smith 1998	44. Snake River, 11700±50, GSC-2693, McNeely 1989
15. Riddell series, 15340±500, S-1305, Rutherford et al. 1979	45. North Fork Pass, 11250±80, GSC-470, Lowdon and B
16. King Point, 11300±50, GSC-3982, Blake 1987	46. Old Crow, MkVI-9, 12220±750, QU-783, Morlan 198
17. Garry Island, 11300±190, S-278, Lowdon et al. 1971	47. Old Crow, MkVI-9, 12460±220, I-3574, Morlan 1980
18. Garry Island, 11700±250, S-277, Lowdon et al. 1971	48. Rocky Mtn Portage, 11600±1000, I-2244A, Mathews
19. Eskimo Lakes, 13000±70, GSC-1995, Blake 1987	49. Fort St. John, 13970±170, TO-2742, Catto et al. 1996
20. Eskimo Lakes, 12900±80, GSC-1784-2, Blake 1987	50. Boone Lake, 11700±260, SFU-223, White and Mather
21. Twin Lakes, 11470±70, GSC-1514, Lowdon and Blake 1973	51. Clover Bar S & G, 11620±170, AECV-1203C, Burns
22. Pearce Point, 11790±170, AECV-643Cc, McNeely and Johnson 1992	52. North Sask River, 11430±420, S-2385, Rains and Wel
23. Coppermine, 11170±80, TO-1231, McNeely and Johnson 1992	53. Crowfoot Lake, 11330±220, CAMS-3065, Reasoner e
24. Mountain River, 11440±90, TO-1191, Smith 1992; Lemmen et al. 1995	54. Clark Gravel Pit, 11370±90, GSC-613, Lowdon et al 1
25. Mountain River, 11530±170, I-3734, Smith 1992; Lemmen et al. 1995	55. Clark Gravel Pit, 11100±80, GSC-989, Lowdon and B
26. San Sault Rapid, 11200±110, GSC-1573, Lowdon and Blake 1979	56. Gunworth, 12160±250, S-198, McCallum and Wittent
27. Mountain River, 11140±160, TO-1190; Smith 1994; Smith 1992	57. Marieval, 12030±210, S-553, Christiansen 1979
28. Mountain River, 11760±90, I-3913, Smith 1994; Smith 1992	58. Camp Mackay, 11120±150, S-793, Rutherford et al. 1
29. Little Bear River. 11550±180. I-15020. Smith 1994: Lemmen et al. 1995	59. Esterhazy, 11260+150. S-794. Rutherford et al 1979

s 1991 a 2001 n 2001 n 2001 1 2001 1 2001 a 2001 ton and Cinq-Mars 1979 ton and Cinq-Mars 1979 an 2001 an 2001 inewes 1986 ns and Young 1994 Velch 1988 sr et al. 1994 al 1967 d Blake 1970 enberg 1965 and Blake 1980 d McCuaig 1991 1 Blake 1968 (980 80 ws 1980 60. Kyle, 12080±200, S-246, MaCallum and Wittenberg 1968 . 1979 و 59. Esterhazy, 11260±150, S-794, Rutherford et al. 1979 29. Little Bear River, 11550±180, I-15020, Smith 1994; Lemmen et al. 1995 30. Andy Lake, 12060±80, TO-2295, Szeicz et al. 1995

APPENDIX

 94. Coal Mine Lake, 10300±60, GSC-3729, McNeely and Jorgensen 1992 95. Holmes Creek, 9340±130, GSC-1495, Lowdon and Blake 1978 96. Kats Point, 10840±180, AECV-644Cc, McNeely and Jorgensen 1992 97. Clinton Point, 10340±140, AECV-645CC, McNeely and Jorgensen 1992 98. Clinton Point, 10410±140, AECV-645CC, McNeely and Jorgensen 1992 99. Buchanan River, 9810±60, GSC-4347, McNeely and McCuaig 1991 	 Buchanan River, 10700±50, GSC-4318, McNeely and McCuaig 1991 Tinney Point, 10600±170, AECV -462CC, McNeely and Jorgensen 1992 Tinney Point, 10620±160, GSC -4339, McNeely and Jorgensen 1992 Buchanan River, 10600±60, GSC -4339, McNeely and Jorgensen 1992 Buchanan River, 10700±50, GSC -4329, McNeely and McCuaig 1991 Clifton Point, 10700±50, GSC -4425, McNeely and McCuaig 1991 Clifton Point, 10300±50, GSC -4425, McNeely and McCuaig 1991 Clifton Point, 10300±50, GSC -4425, McNeely and McCuaig 1991 Clifton Point, 10300±50, GSC -4425, McNeely and McCuaig 1991 Clifton Point, 10300±50, GSC -4425, McNeely and McCuaig 1991 Clifton Point, 10300±50, GSC -4425, McNeely and Jorgensen 1992 Clifton Point, 9500±140, AECV -713CC, McNeely and Jorgensen 1992 Clifton Point, 9600±140, AECV -713CC, McNeely and Jorgensen 1992 Harding River, 9100±180, I(GSC)-16, Walton et al. 1961 Liu. Dolphin Strait, 10400±240, AECV -713Cc, McNeely and Jorgensen 1992 Liu. Dolphin Strait, 10400±240, AECV -713Cc, McNeely and Jorgensen 1992 Liu. Dolphin Strait, 10400±240, AECV -713Cc, McNeely and Jorgensen 1992 Liu. Dolphin Strait, 10400±240, AECV -713Cc, McNeely and Jorgensen 1992 Liu. Dolphin Strait, 10400±240, AECV -474Cc, McNeely and Jorgensen 1992 Liu. Dolphin Strait, 10400±240, AECV -474Cc, McNeely and Jorgensen 1992 Liu. Basil Bay, 9480±60, GSC -4916, McNeely and Jorgensen 1992 Liu. Basil Bay, 9120±60, GSC -4916, McNeely and Jorgensen 1992 Liu. Coppermine, 9190±80, GSC -4916, McNeely and Jorgensen 1992 Risel Bay, 9120±60, GSC -4916, McNeely and Jorgensen 1992 Risel Bay, 9120±60, GSC -4845, McNeely and Jorgensen 1992 Risel Bay, 9120±60, GSC -4845, McNeely and Jorgensen 1992 Risel Bay, 9120±60, GSC -4845,	 LOLALEAK, 74-00-00, 03C-0741, purser 1960. COppermine River, 98204-50, GSC-3327, Blake 1983. Coronation Gulf, 98014-50, AECV-404Cc, McNeely and Jorgensen 1992. L24. Coronation Gulf, 9560±130, AECV-472Cc, McNeely and Jorgensen1992. L25. Coronation Gulf, 95204-70, GSC-3584, Blake 1983. L26. Free River, 102154-220, I(GSC)-17, Walton et al. 1961.
Table 1: Site Identification (Site Name, Date±error (1 SD), Lab No., Reference) 61. Gallelli Gravel Pit, 11300±290, RL-757, Wilson and Churcher 1978 62. Elk Valley, 11920±120, GSC-2142, Harrison 1976 63. Elk Valley, 11920±80, GSC-22142, Harrison 1976 64. Idman Darainage, 11220±60, BETA-79915, Mortan 2001 65. Lindo Bluff, 11200±100, GSC-805, Lowdon and Blake 1968 66. Scrimbit, 11720±310, SS-33, Rutherford et al. 1979	 67. Scrimbit, 11520±310, S-80, Rutherford et al. 1979 68. Frenchman Valley, 11480±260, S-2932, Christiansen and Sauer 1983 69. Baillie Island, 9580±70, GSC-2030, Lowdon and Blake 1978 70. Cape Monte Casino, 9020±40, GSC-1989, Lowdon and Blake 1978 71. Nicholson Point, 9020±40, GSC-1989, Lowdon and Blake 1978 73. Pelly Island, 9180±60, GSC-2197, Lowdon and Blake 1979 74. Backhouse River, 10900±40, GSC-1853, Lowdon and Blake 1976 75. Komakuk, 9900±100, GSC-3197, Lowdon and Blake 1976 76. Komakuk, 10200±60, GSC-1838, Lowdon and Blake 1976 76. Komakuk, 10200±60, GSC-1833, Lowdon and Blake 1976 77. Komakuk, 10580±370, TO-651, McNeely and Jorgensen 1992 77. Komakuk, 10580±370, TO-651, McNeely and Jorgensen 1992 77. Komakuk, 10580±370, TO-651, McNeely and Jorgensen 1992 78. Pauline Cove, 9380±90, GSC-1483, Lowdon and Blake 1976 79. Garry Island, 9700±100, GSC-375, Lowden et al. 1971 81. Eskimo Lakes, 10300±60, GSC-1936, Blake 1987 82. Eskimo Lakes, 10300±60, GSC-1936, Blake 1987 83. Engigsticiak, 9770±180, RIDDL-362, Cinq-Mars 1991 84. Engigsticiak, 9770±180, RIDDL-361, Cinq-Mars 1991 85. Engigsticiak, 9770±180, RIDDL-361, Cinq-Mars 1991 86. Eskimo Lakes, 10300±60, GSC-1036, Blake 1987 87. Eskimo Lakes, 10700±130, GSC-1653, Blake 1987 86. Eskimo Lakes, 10700±130, GSC-1653, Blake 1987 87. Eskimo Lakes, 10700±130, GSC-1653, Blake 1987 87. Eskimo Lakes, 10700±130, GSC-1653, Blake 1987 87. Eskimo Lakes, 10700±130, GSC-1653, Blake 1987 88. Engigsticiak, 9800+00, GSC-1657, Blake 1987 88. Engigsticiak, 9800+00, GSC-1936, GSC-1705, Blake 1987 88. Engigsticiak, 9800+00, GSC-1657, Blake 1987 88. Eskimo Lakes, 10700±130, GSC-1653, Blake 1987	 action of the second of the sec

127. Old Crow Basin. 10400±90. GSC-2773. Blake 1984	160. Charlie Lake Cave 9490+140. CAMS-2318. Driver et al. 1906.
128. Rat River, 9970±90, GSC-147, Dyck and Fyles 1964	161. Charlie Lake Cave, 10500±80, CAMS-2129, Fliadmark et al. 1988
129. Blue Fish Cave 1, 10230±140, RIDDL-559, Morlan 2001	162. Ostero Gravel Pit, 10240±160, AECV-1206C, Lowdon and Blake 1979
130. Blue Fish Cave 2, 10230±140, RIDDL-561, Morlan 2001	163. Clayhurst Pit, 10580±210, CAMS-398, Apland and Harington 1994
131. Blue Fish Cave 3, 10820±60, CAMS-23467, Morlan 2001	164. Clayhurst Pit, 10600±160, AA-1219, Apland and Harington 1994
132. Whitefish Lake, 9530±90, GSC-1829, Lowdon et al. 1977	165. Clayhurst Pit, 10340±150, CAMS-150, Apland and Harington 1994
133. Grandview Hills, 9560±60, GSC-2298, Lowdon and Blake 1979	166. Clayhurst Pit, 10230±140, AECV-1558C
134. Upper Porcupine, 9190±50, GSC-3573, Lowdon and Blake 1980 135. Contem Dirace 0780±60, CSC 3573, MeModul. 1080	167. Clayhurst Pit, 10750±180, RIDDL-220
13. Calloon Mrvd, 7700200, OSC-2393, Lowdon and Blake 1979	106. Funay-r at supp. 92602100, GSC-1497 169. Watino, 10200±50, GSC-2895, Lowdon and Blake 1979
137. Many Beaver Lake,8910±70, GSC-1865, McNeely 1989	170. Watino, 10200±50, GSC-2902, Lowdon and Blake 1979
138. Hungry Creek, 8980±50, GSC-2341, Hughes et al. 1981; McNeely 1989	171. Wakaluk Quarry, 9080±310, S-2614, Burns 1986
139. Hunker Creek, 9520±70, GSC-73, Dyck and Fyles 1963	172. Saskatoon Mtn., 9380±360, AECV-1474C, Beaudoin et al. 1996
140. Corkery Creek, 9000±50, GSC-4020, McNeely and McCuaig 1991	173. Saskatoon Mtn, 9360±60, CAMS-12365, Beaudoin et al. 1996
141. Norman Wells, 9320±50, GSC-2206, Lowdon and Blake 1979	174. Wood Bog, 9630±650, AECV-470C, Beaudoin et al 1996
142. Bell's Lake, 10230±150, TO-2375, Szeicz et al. 1995	175. Wood Bog, 9730±110, AECV-1620C, Beaudoin et al 1996
143. Great Bear River, 10600±130, GSC-2328, Lowdon and Blake 1979	176. Tumbler Ridge, 10380±100, BETA-44201, Woolf 1993
144. Keele Lake, 9560±70, TO-3989, Szeicz et al. 1995	177. Summit Creek, 10000±50, GSC-2964, Lowdon and Blake 1980
145. Howard=s Pass, 9610±50, GSC-3532, Blake 1983	178. Freeman River, 10900±80, GSC-859, Lowdon et al. 1971
146. Root River, 10290±180, AECV-917C, Smith 1992; Smith 1994	179. Whitemud Creek, 8195±1090, S-1798, Rains and Welsh 1988
147. Fort Simpson, 9110±240, AECV-916C, Smith 1994	180. North Sask. River, 10740±470, S-1923, Lowdon and Blake 1979
148. Peace Delta, 9830±80, WAT-2662, Smith 1994	181. Lorraine Lake, 9180±320, AECV-591C, Beaudoin 1991
149. Peace Delta, 9850±80, WAT-2661, Smith 1994	182. Denholm Testhole, 10880±660, S-1374, Christiansen 1983
150. Athabasca Delta, 9710±130, AECV-1183C, Smith 1994	183. Eagle Testhole, 10760±780, S-2097, Christiansen 1983
151. Athabasca Delta, 9910±50, GSC-4302, Smith 1994	184. Nordegg Pond, 8930±150, BETA-252261, Mandryk 1992
152. Charlie Lake Cave, 10770±120, SFU-454, Fladmark et al. 1988	185. North Sask. Crossing, 9330±90, GSC-332, Dyck et al. 1966
153. Charlie Lake Cave, 10380±160, SFU-378, Fladmark et al. 1988	186. James Pass, 9750±80, TO-2999, Ronaghan 1993
154. Charlie Lake Cave, 10290±100, CAMS-2137, Fladmark et al. 1988	187. James Pass, 10140±80, TO-3000, Ronaghen 1993
155. Charlie Lake Cave, 10100±210, RIDDL-392, Fladmark et al. 1988	188. Three Hills, 9670±60, I-8579, Shackleton and Hills 1977
156. Charlie Lake Cave, 10450±150, SFU-300, Fladmark et al. 1988	189. Three Hills, 9720±150, GSC-1894, Shackleton and Hills 1977
157. Charlie Lake Cave, 10560±80, CAMS-2134, Fladmark et al. 1988	190. Crowfoot Lake, 9060±370, CAMS-3064., Reasoner et al. 1994
158. Charlie Lake Cave, 9670±150, CAMS-2136, Fladmark et al. 1988	191. Crowfoot Lake, 10070±420, CAMS-3177, Reasoner et al. 1994
159. Charlie Lake Cave. 9760±160. SFU-355. Fladmark et al. 1988	103 Construction 1 (10030) 70 CANCO 2002 B 1100 1101

Table 1: Site Identification (Site Name, Date±error (1 SD), Lab No., Reference)	
193. Crowfoot Lake, 9470±70, CAMS-6843, Reasoner et al 1994	225. Second Lake, 9455±450, S-2759, Fedje 1986
194. Green, 10800±160, S-227, McCallum and Wittenberg 1965	226. Kelliher, 9600±120, S-182, McCallum and Wittenberg 1965
195. Kenaston, 10150±200, S-97, McCallum and Wittenberg 1962	227. Dinsmore, 10300±140, S-110, McCallum and Wittenberg 1962
196. Lake O=hara, 10100±200, RIDDL-433, Reasoner and Hickman 1989	228. Johnson Lake, 9440±230, TO-5186, Beierle and Smith 1998
197. Lake O=hara, 10060±160, RIDDL-511, Reasoner and Hickman 1989	229. Aquitaine Pit, 10200±140, GSC-3065, Blake 1986
198. Wiseton, 10600±140, S-232, Rutherford et al. 1973	230. EgPn-480, 9540±70, BETA-127235, Head 1999
199. Copper Lake, 10490±160, RIDDL-664, White and Osborn 1992	231. Lower Burstall Lake, 9180±60, CAMS-20358, Beierle and Smith 1998
200. Copper Lake, 9650±150, RIDDL-88, White and Osborn 1992	232. Kananakis Valley, 10400±60, GSC-2965, Lowdon and Blake 1980
201. Yorkton, 10300±80, GSC-1356, Lowdon and Blake 1976	233. Sioux Crossing, 10110±190, S-1304, Rutherford et al. 1979
202. Griffen Gravel Pit, 10760±80, GSC-612, Lowden et al. 1967	234. Earl Grey, 10280±230, S-165, McCallum and Wittenberg 1965
203. Vermilion Lakes, 10180±130, RIDDL-73, Fedje et al. 1995	235. Toboggan Lake, 10400±70, TO-149, MacDonald et al. 1991
204. Vermilion Lakes, 9700±130, RIDDL-83, Fedje et al. 1995	236. Toboggan Lake, 9100±360, TO-211, MacDonald et al. 1991
205. Vermilion Lakes, 10040±160, RIDDL-72, Fedje et al. 1995	237. Heron Eden, 9290±110, S-3308, Morian 2001
206. Vermilion Lakes, 10040±200, RIDDL-71, Fedje et al. 1995	238. Heron Eden, 9010±120, S-3114, Morlan 2001
207. Vermilion Lakes, 10100±210, RIDDL-81, Fedje et al. 1995	239. Heron Eden, 10290±100, S-3118, Morian 2001
208. Vermilion Lakes, 10570±150, RIDDL-85, Fedje et al. 1995	240. Herbert, 10000±300, S-41, McCallum and Dyck 1960
209. Vermilion Lakes, 9570±150, RIDDL-75, Fedje et al. 1995	241. EaPo-100, Lindo Site, 9790±190, GAK-5097, Rutherford et al. 1984
210. Vermilion Lakes,9870±230, RIDDL-317, Fedje et al. 1995	242. The Gap, 9520±240, GX-0956, Reeves and Dormaar 1972
211. Vermilion Lakes, 10310±190, RIDDL-528, Fedje et al. 1995	243. Taber Provincial Park, 10500±100, GSC-3, Dyck and Fyles 1962
212. Vermilion Lakes, 10060±220, RIDDL-84, Fedje et al. 1995	244. Crane Valley, 10800±300, S-128, McCallum and Wittenberg 1962
213. Vermilion Lakes, 10010±180, RIDDL-82, Fedje et al. 1995	245. Scrimbit, 10400±250, S-85, Rutherford et al. 1979
214. Vermilion Lakes, 10210±130, RIDDL-282, Fedje et al. 1995	246. Scrimbit, 10000±250, S-81, Rutherford et al. 1979
215. Vermilion Lakes, 10390±140, RIDDL-70, Fedje et al. 1995	247. Niska, 8475±650, S-2510, Meyer and Liboiron 1990
216. Vermilion Lakes, 9840±60, GSC-3804, McNeely and McCuaig 1991	248. Niska, 10880±70, TO-956, Meyer and Liboiron 1990
217. Vermilion Lakes, 10660±650, RIDDL-216, Fedje et al. 1995	249. DjPm-16, Oldman River, 9600±210, AECV-746C, Van Dyke 1994
218. Vermilion Lakes, 9880±140, AECV-121C, Fedje et al. 1995	250. Frenchman Valley, 9225±330, S-2931, Klassen 1993
219. Vermilion Lakes, 9840±200, RIDDL-77, Fedje et al. 1995	251. Robsart, 9500±40, GSC-4098, McNeely and McCuaig 1991
220. Vermilion Lakes, 10310±230, RIDDL-318, Fedje et al. 1995	252. Val Marie, 9880±110, TO-2212, Klassen 1993
221. Vermilion Lakes, 10270±100, RIDDL-79, Fedje et al. 1995	253. Val Marie, 9910±80, TO-1711, Klassen 1993
222. Vermilion Lakes, 10090±130, AECV-124C, Fedje et al. 1995	254. Fletcher Site, 9380±110, TO-1097, Wilson et al. 1991
223. Vermilion Lakes, 10780±180, RIDDL-215, Fedje et al. 1995	255. Oldman River, 11000±250, S-68, McCallum and Dyck 1960
224. Vermilion Lakes, 11000±1600, RIDDL-217, Fedje et al. 1995	

ſ