The JOURNAL of THE INSTITUTE OF NAVIGATION

OL	. 21, NO. 4 OCTOBER	19
	Vertical Navigation Requirements for S.S.T. W. P. Davies, C. B. Jeffery, W. L. Polhemus and L. V. Ursel	375
	Air Traffic Control Procedures in a Parallel Track System J. VILLIERS AND J. DE BARBEYRAC	406
1	The Operation of Hovercraft L. R. Colquinoun	430
1	Synoptic Ice Maps of the Meteorological Office G. A. Tunnell	439
	Collisions in the River Scheldt Netherlands Pilots' Association	448
,	Some Profiles for the Future in Coastal and Port Approaches R. B. RICHARDSON	465
	A History Recording Radar Display with Prediction C. A. Embling and J. P. Stewart	471
1	Submarine Navigation T. R. Lee	480
1	Operational Research into Marine Traffic and Collisions J. H. BEATTIE	490
	FORUM	
1	What an Inertial Navigator Consists of F. C. Bell	504
1	The Schuler Pendulum and Inertial Navigation A. STRATTON	507
1	The Metrication of Navigation R. Turner, D. H. Sadler, A. D. Horscroft, L. W. J. Fifield	511
1	The Improvement of Navigation Lights and Signals D. J. Lindsay	514
1	Review	516

THE INSTITUTE OF NAVIGATION

AT THE ROYAL GEOGRAPHICAL SOCIETY

1 KENSINGTON GORE LONDON SW 7

JOHN MURRAY (PUBLISHERS) LTD., 50 ALBEMARLE STREET, LONDON WI

THE INSTITUTE OF NAVIGATION

Patron

H.R.H. THE PRINCE PHILIP, DUKE OF EDINBURGH, K.G., K.T., O.M.

OFFICERS AND COUNCIL 1967-8

President
Professor A. Stratton

Vice-Presidents

Captain A. F. Dickson

Air Vice Marshal D. C. McKinley, C.B.E., C.B., D.F.C., A.F.C.

Honorary Treasurer
Captain M. E. Butler Bowdon, O.B.E., R.N.

Chairman of the Technical Committee G. E. Beck

Chairman of the Membership and Fellowship Committee
D. H. Sadler, O.B.E.

Other Members of Council

J. H. Beattie Air Commodore D. Bower, O.B.E., A.F.C. W. O. Broughton Captain W. R. Colbeck, R.N.R. (Ret.). Captain R. Hart, C.B.E., D.S.O., D.S.C., R.N. (Ret.). F. A. Haworth
Captain G. A. B. King
Commander G. V. Parmiter, R.N. (Ret.).
Rear Admiral G. S. Ritchie, C.B., D.S.C.
H. E. Smith

Executive Secretary: M. W. Richey
Deputy Secretary: Sqn. Ldr. K. H. Houghton, D.F.C.

The Journal of the Institute of Navigation

THE Journal is published quarterly by the Institute and is edited by M. W. RICHEY. It contains original papers contributing to the science of navigation, including those presented at meetings of the Institute together with the ensuing discussion. In addition the Journal includes a record of current navigational work, reviews of important books, and other matters of concern to those interested in navigation. The views expressed in the Journal are not necessarily those of the Institute, or of any organization or department to which the authors may belong. In the case of some papers Crown Copyright may be reserved.

The Journal is issued free to all members of the Institute. It is sold to the public at thirty shillings per copy or, by subscription, at one hundred and twenty-five shillings per annum (post free) and may be obtained through all booksellers and John Murray (Publishers) Ltd., 50 Albemarle Street, London W1.

Contributions, which are welcomed from both members and non-members, should be addressed to the Editor.

Enquiries for advertising space should be addressed to the Institute offices. The postal address of the Institute is:

The Institute of Navigation, at The Royal Geographical Society, 1 Kensington Gore, London SW1.

Telephone: 01-589 5021

TEPERRY RAND

R.M.S. QUEEN ELIZABETH II

For Britain's finest ship the finest Navigational Equipment




Marconi complete naval communications

A complete range of communications equipment using s.s.b, i.s.b and all other modes of h.f and m.f transmissions, designed specifically for naval communications systems.

- Simple, precise and highly accurate continuous decade selection of frequencies in 100 Hz steps.
- Rigid stability controlled by a single high accuracy frequency standard.

- Extreme simplicity of operation combined with versatility of service and high quality performance.
- Synthesizers and wideband amplifiers employed in these systems, which make maximum use of semiconductors.
- NATO codified.
- Complete system planning and installation.

This new range of Marconi equipment has already been used in the modernization of the communications of 10 Navies.



Marconi naval radio and radar systems

AN 'ENGLISH ELECTRIC' COMPANY


The Marconi Company Limited, Radio Communications Division, Chelmsford, Essex

LTD/H661

You get a good deal from

Marconi MARINE...

...let's deal with RADAR



THE NEW 'RAYMARC' Series offers the finest radar value in the world. Choice of 12-inch or 16-inch displays, with or without true motion, or 12-inch high definition version for canal, river and harbour navigation.

Standard equipment includes variable range marker and electronic bearing indicator with digital readouts, performance monitor, visual tuning indicator and manual override of automatic pulse switching. Yet these new 'Raymarcs' cost less to buy, less to install, less to hire and maintain than any comparable radar. Make the cost comparison.

ALL AVAILABLE FOR OUTRIGHT SALE. ECONOMICAL RENTAL/MAINTENANCE TERMS IN THE U.K. AND MOST OTHER COUNTRIES

Marconi MARINE

shipping's name for a good deal in electronics

THE MARCONI INTERNATIONAL MARINE COMPANY LIMITED ELETTRA HOUSE · WESTWAY · CHELMSFORD · ESSEX · TELEPHONE CHELMSFORD 57201 TELEX 99228, and at London and all principal ports

The Institute of Navigation

PUBLICATIONS AVAILABLE TO MEMBERS

The following publications are available to members at a reduced subscription payable through the Institute

Navigation (U.S.A.)

The quarterly Journal of the American Institute of Navigation (£1 a year)

Navigation (France)

The quarterly Journal of the Institut Français de Navigation (£2 a year)

Navigation (Australia)

Annual publication of the Australian Institute of Navigation (8s.)

Ortung und Navigation

The publication of the Deutsche Gesellschaft für Ortung und Navigation

Atti

The quarterly publication of the Istituto Italiano di Navigazione

I.E.E.E. Transactions on Aerospace and Navigational Electronics

Members of the Institute may affiliate with the Professional Technical Group on Aerospace and Navigational Electronics at \$7.50 a year (instead of \$17.50). Transactions may be obtained at \$4.50 a copy or at \$2.25 to affiliates.

from The Institute of Navigation
1 Kensington Gore, London, S.W.7

Manoverboard Ight and smoke Signa - for reliable day or night use! Approved by the Board of Trade, and complying with the SOLAS convention, the new Manoverboard signal is compactly designed, incorporating a central smoke candle of impact extruded aluminium supported by a durable High Density polythene float (with foam filling) on which the lights are mounted. The Manoverboard, connected to Iffebuor, is mounted in the



The Manoverboard, connected to lifebuoy, is mounted in the inverted position for protection against sun, weather, etc. Aluminium and polythene construction is corrosion-free.

Release of lifebuoy pulls Manoverboard from spring clip, causing it to fall through 90°. As seal breaks internal nylon cords operate two uncocked strikers which ignite smoke candle. Lanyard removes seal from water-activated batteries which have remained watertight during stowage.



Lights come on 7 to 10 seconds after Manoverboard enters water. Both smoke and lights are safe for oil or petrol covered waters – providing almost foolproof day and night signal in all conditions.




For your supplies contact:-

MARINE DIVISION · HIGH POST · SALISBURY · WILTS
Telephone: Middle Woodford 282/3/4/5 Cables: Painwessex, Salisbury

Used by the World's Fleets

KELVIN HUGHES NEW TRANSISTORISED PHOTOPLOT



24" Direct Plotting P.P.I. First ever digital computer for providing True Motion.

Fully transistorised and with major improvements on the photographic side. Can be interswitched with KH 18, 19 or 21 Series convention radar. The combination of this new Photoplot and 21/16P (16" direct viewing) presents the most advanced commercial radar system ever.

KELVIN HUGHES

A DIVISION OF SMITHS INDUSTRIES LIMITED St. Clare House, Minories, London, EC3. Tel: 01-4818741. Cables: Marinst, London



USEFUL BOOKS ON NAVIGATION

AND SHIPPING LAW

HARBORD'S GLOSSARY OF NAVIGATION

Revised By C. W. T. LAYTON 21/-

Per post 22/3

NICHOLLS'S CONCISE GUIDE VOL. I

Revised By H. H. BROWN, D.S.C.,* R.D., Extra Master 50/-

Per post 54/6

NICHOLLS'S CONCISE GUIDE VOL. II

44/-

Per post 48/6

BUSINESS AND LAW FOR THE SHIPMASTER

By CAPTAIN F. N. HOPKINS, M.I.N., Extra Master 90/-

Per post 94/6

MERCHANT SHIPPING ACTS

By CAPTAIN W. V. J. CLARKE, D.S.C.

40/-

Per post 43/-

SHIPBROKERS AND THE LAW

By E. J. EDWARD, LL.B. (Lond.)

30/-

Per post 30/10

LAW AND PRACTICE OF SEA TRANSPORT

By CAPTAIN L. F. H. STANTON, A.M.Inst.T.

63/-

Per post 66/-

Catalogue "N", giving further titles and details, free on request.

BROWN, SON & FERGUSON, LTD.,

52 DARNLEY STREET, GLASGOW, S.1.



Scrapped flight schedules are waste paper you can't afford!

Lost revenue through CAT II cancellations can be avoided. Smiths SEP6 Autopilot has full cat 2 capability. With SEP6 you can maintain flight schedule regularity and ensure maximum aircraft utilisation in low weather minimal conditions. This low-cost, lightweight Autopilot—only 55 lbs.—offers the fullest range of automatic capabilities and is based on experience accumulated since the fledgling days of flight. The versatility is such that the pilot's workload is reduced to a minimum while modular construction and inbuilt self-test

facilities make for ease and economy of maintenance. Service support is world-wide. Conforming to ARINC recommendations, the SEP6 Autopilot is part of Smiths Series 6 Flight Control System, which also includes the SFS6 Flight System. The Autopilot can be integrated with this, or any other Flight Director system. SEP6 Autopilot for CAT 2 gives you autopilot monitor, automatic throttle control, go-around guidance, and PVD head-free flight director. It will cost you nothing, and could profit you greatly, to let us tell you more.



Enquiries to Technical Sales Manager,

Cheltenham Road, Bishops Cleeve, Cheltenham, Gloucestershire. Telephone: Bishops Cleeve 3333

Flight Control Systems Engine Equipment Fuel Gauging Equipment General Instruments and Components

'NAVIGATION,

Navigation, the quarterly Journal of the American Institute of Navigation, is available to members of this Institute at a reduced subscription of £1 a year. Volume 15, No. 2 (Summer 1968) contains the following papers.

THE OMEGA NAVIGATION SYSTEM

THE OMEGA NAVIGATION SYSTEM

yohn W. Brogden

RESEARCH AND DEVELOPMENT OF NAVIGATIONAL IMPORT AT THE U.S. NAVAL

OCEANOGRAPHIC OFFICE

Halford Woodson and Dr. Charles C. Bates

UNDERWATER LOGS

Lyman W. Griswold

MK NC-2 NAVIGATIONAL PLOTTING SYSTEM

C. W. Poppe and C. H. Macdonald

NAVIGATION REQUIREMENTS IN THE NAVY

Cabtain Henry Bress, U.S.N.

Captain Henry Bress, U.S.N.
PROGRESS IN PRECISION TIMEKEEPING AND TIME DISTRIBUTION
R. Glenn Hall
KEYNOTE ADDRESS SUPERSONIC NAVIGATION—NOW AND TOMORROW

Dr. Gene R. Marner
OPERATIONAL METEOROLOGY FOR S.S.T. OPERATIONS

James K. Thompson
NAVIGATION FOR THE FIRST-GENERATION SUPERSONIC ERA

Siegbert B. Poritzky S.S.T. NAVIGATION

Dave Manis
FUTURE ASPECTS OF SUPERSONIC TRANSPORT NAVIGATION

Robert fon Pawlak
LONG RANGE NAVIGATION TECHNIQUES FOR THE SUPERSONIC TRANSPORT

LONG RANGE NAVIGATION TECHNIQUES FOR THE SUPERSONIC TRANSPORT R. H. Waldman
SEPARATION CRITERIA FOR SUPERSONIC TRANSPORTS AND OTHER ASPECTS OF TRAFFIC CONTROL
V. W. Aitwooll
AN INTERNATIONAL AIRLINE VIEWS S.S.T. NAVIGATION REQUIREMENTS
B. F. McLeod
DIGITAL COMPUTERS FOR OPERATIONAL SYSTEMS

N. Pepper GYRO WANDER CORRECTION BY PERIODIC REVERSALS OF GYRO SPIN PART 2 Norman E. French

THE INSTITUTE'S PROFESSIONAL FILE

Reviews of Recent Books

A TRAVELLER'S GUIDE TO HEALTH

LT.-COLONEL J. M. ADAM, R.A.M.C.

Explorers, and all who travel by land or air or water, will find this book indispensable. It not only contains a useful compendium of First Aid hints for all emergencies but gives valuable chapters on preparation for travel, the prevention of local diseases as well as their treatment, and a wealth of other essential information. It is being published for the Royal Geographical Society as a direct result of the highly-successful Symposium: "Exploration Medicine".

128 pages, $6\frac{7}{8}$ ins. \times $4\frac{3}{8}$ ins.

11 pages line illustrations.

12s. 6d. (postage extra)

Obtainable from the Office of the Royal Geographical Society, 1 Kensington Gore, London, S.W.7, or from booksellers.



THE INTERNATIONAL HYDROGRAPHIC BUREAU

Avenue Président J. F. Kennedy, MONACO

publishes

twice a year, in January and July, an English and a French edition of

THE INTERNATIONAL HYDROGRAPHIC REVIEW

This publication contains articles of topical interest on hydrography, hydrographic surveying and related techniques.

Each volume contains an average of 160 pages, 18×27 cm., and numerous illustrations.

Price per number \$6 (U.S.), post free.

Orders should be sent direct to the Bureau's Headquarters in Monaco, but payments can be made to the Bureau's account at Barclays Bank Ltd., Chief Foreign Branch, 152–156 Upper Thames Street, London, E.C.3.

A reduction of 30% on the price quoted is allowed to booksellers. The same reduction is granted to government offices and to naval or merchant marine officers of the Bureau's Member States, provided the order is sent direct to the Bureau.

Decca frees ships' speed and manoeuvring trials from the limitations of the measured mile, and also provides owners and officers with detailed data hitherto unavailable without considerable difficulty and expense. With Decca, trials can be conducted to an accuracy in the order of 0.1%, independent of visibility and free of depth and course restrictions. A complete record of the trial, including turning circles, acceleration and crash stop information, is provided. For ultra-accurate results and for trials outside permanent Decca coverage the Decca Hi-Fix system is used. This is only one field in which Decca brings greater economy, efficiency and accuracy to former methods. For general navigation, fishing, survey and oil exploration, naval operations, air/sea rescue and for the laying and maintenance of cables and buoys Decca's continuous and accurate position fixing information is relied on by 13,000 vessels of all types and sizes. The Decca Navigator Company Limited, London

