The JOURNAL of THE INSTITUTE OF NAVIGATION

olume VII Number 4	October 1954
The Barcoo Observations	317
J. B. Parker & D. H. Sadler	
Dead Reckoning Procedures in Air Navigat R. H. FRY & P. J. Wells	ion 324
The National Maritime Museum W. E. May	336
Surface Currents of the Ocean	
I—C. E. N. Frankcom	343
II—E. W. BARLOW	347
Some Practical Experience of Sea Clutter	362
E. M. Robb	
Anti-Collision Manœuvres when using Rad	ar 365
H. Topley	
Methods of Training in Navigation	371
A Discussion	
The Bathyscaphe's Record Descent	384
G. S. Houot & P. Willm	
Vice-Admiral Radler de Aquino	388
D. H. SADLER	
Forum: PPI Pictures on Charts	391
Accuracy Contour Maps of a Ship's Posi	tion 392
Radar and Collision at Sea	397
Visual Judgments in Motion	398
A Fix by Total Solar Eclipse	402
Reviews: The Accuracy of Contour Charts in Fo	precasting
Upper Winds	405
Sopranino	405

THE INSTITUTE OF NAVIGATION AT THE ROYAL GEOGRAPHICAL SOCIETY 1 KENSINGTON GORE LONDON SW7

JOHN MURRAY (PUBLISHERS) LTD., 50 ALBEMARLE STREET LONDON WI

PRICE SEVEN SHILLINGS AND SIXPENCE

THE INSTITUTE OF NAVIGATION

Patron

H.R.H. THE DUKE OF EDINBURGH, K.G.

OFFICERS AND COUNCIL

President

D. H. Sadler, O.B.E.

Vice-Presidents

Air Chief Marshal the Hon. Sir Ralph Cochrane, G.B.E., K.C.B., A.F.C.
Captain F. J. Wylie, R.N. (ret.)

Hon. Treasurer: Francis Chichester

Chairman of the Technical Committee
Wing Commander E. W. Anderson, O.B.E., D.F.C., A.F.C.

Chairman of the Executive Committee: Captain G. C. Saul

Other Members of the Council

Dr. R. d'E. Atkinson

Captain J. D. F. Elvish, O.B.E.

Squadron Leader D. Bower, M.B.E.

Group Captain E. Fennessy, O.B.E.

Commander A. M. Coleman, O.B.E., D.S.C., R.N. (ret.)

A. H. Jessell

Vice-Admiral Sir Archibald Day, K.B.E., C.B., D.S.O. Captain A.M. A. Majendie Dr. G. E. R. Deacon, C.B.E., F.R.S. Captain G. W. Wakeford, M.B.E.

The directors of navigation at the Admiralty, the Air Ministry and the Ministry of Transport and Civil Aviation are invited to attend meetings of the Council as ex-officio members.

Executive Secretary: M. W. Richey. Assistant Secretary: Miss L. M. A. Tower

The Journal of the Institute of Navigation

The Journal is published quarterly by the Institute and is edited by the Executive Secretary. It contains original papers contributing to the science of navigation, including those presented at meetings of the Institute together with the ensuing discussion. In addition the Journal includes a record of current navigational work, reviews of important books, and other matters of concern to those interested in navigation.

The Journal is free to all members of the Institute. It is sold to the public at seven shillings and sixpence per copy or, by subscription, at thirty-one shillings per annum (post free) and may be obtained through all booksellers and John Murray (Publishers) Ltd., 50 Albemarle Street, London W1. American subscriptions through Transatlantic Arts Inc., Hollywood-by-the-Sea, Florida, at \$1.50 per copy or \$6 per annum (post free).


Contributions, which are welcomed from both members and non-members, should be addressed to the Editor.

Enquiries for advertising space should be addressed to the Advertising Manager.

The postal address of the Institute is:

The Institute of Navigation,
at The Royal Geographical Society,
1 Kensington Gore, London SW7.

Telephone: Kensington 5021.



to ensure better target response at long ranges and target clarity through short range clutter . . .



The Marconi Marine Radiolocator IV has been given the greatest effective radiated

power of all British marine radar equipment to make sure that it picks out all that it should in clear, defined detail. It is type-tested and approved by the Ministry of Transport. Rental maintenance contracts are available and equipment is in full scale production. THERE IS NO NEED TO WAIT TO GET THE BEST.

Features ...

- Automatic switching of transmitter pulse lengths and receiver band widths.
- Automatic alignment of scanner and PPI.
- Range Rings, Range Marker, Expanded Centre on Range 1, Clutter Control, Heading Marker, Bearing Indicator and other controls devised for rapid, accurate operation.
 Facilities for two additional display
- Facilities for two additional display units. Display units may each be separately aligned to give North or Ship's Head upwards.

MARCONI MARINE


maintain service facilities in all principal ports

THE MARCONI INTERNATIONAL MARINE COMMUNICATION COMPANY LIMITED

Marconi House, Strand, London, W.C.2

Telephone: COVent Garden 1234

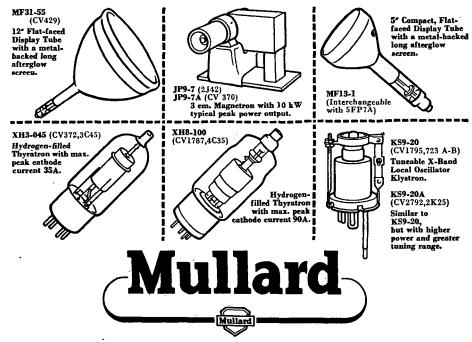
wΠô



FOR NAVIGATIONAL RADAR


Valves and display tubes specially designed by Mullard for navigational radar are produced with the advantage of vast experience in the manufacture of valves and tubes for television and the many branches of electronics.

All types whose alternative numbers are American are directly interchangeable with their American counterparts and are tested to the same standards. Full technical information, including characteristic curves on the whole series will be gladly forwarded on receipt of your request.



MULLARD LTD · COMMUNICATIONS AND INDUSTRIAL VALVE DEPARTMENT
CENTURY HOUSE _____SHAFTESBURY AVENUE ____LONDON W.C.2
MYT 151 REV.

Navigation by SPERRY



by Sea - - - or Air

Sperry equipment facilitates accurate navigation along the ocean and air routes of the world, making a notable contribution to efficient operation.

SPERRY Marine and Aeronautical Compasses and Navigational Equipment


THE SPERRY GYROSCOPE CO LTD. GREAT WEST RD., BRENTFORD, MIDDX.

Is your ship like this...

Liner or tug, coaster, collier, tanker or trawler: Decca make radar for them all. As you pass up and down estuaries or in and out of port — or even as you glance through shipping papers — you cannot fail to notice how often you see the distinctive scanner of a Decca radar. If you care to count over a period long enough to provide a fair sample you will find that on British ships you see it more than twice as often as all other radars put together. Widen your count still further and you will find that almost a third of the world shipping that has radar has DECCA Radar. or like this?

DECCA RADAR LIMITED · LONDON · ENGLAND

D.R. 358



THE BRITISH THOMSON-HOUSTON COMPANY LIMITED • RUGBY • ENGLAND

Member of the AEL group of companies

A4787



Marconi's fitted the first ship with wireless and by 1907 200 ships and more than 100 shore stations had been equipped. Today practically every vessel that ventures on the high seas carries wireless. All radio approach and marker beacons around the British Isles have been designed and manufactured by Marconi. The mariner is warned of hazards and guided into safe channels by Marconi equipment in nearly every principal shipping lane in the world.

MARINE BEACONS AND NAVIGATIONAL AIDS

MARCONI

MARCONI'S WIRELESS TELEGRAPH CO. LTD., CHELMSFORD, ESSEX

immense value, and acceptable to everyone whose calling demands a comprehensive study of this subject."

"The task of compiling a complete survey on the science of navigation is indeed formidable. To do this and condense it into one volume is a notable feat, which the author has accomplished... bound to be of immense value, and acceptable to everyone whose calling demands a comprehensive study of this subject. To the experienced navigator it can render great service as a book of reference. For the novice it has the advantage of presenting in one book a complete and well-planned course ranging from the basic requirements in mathematics to the use of current scientific equipment."

THE ELEMENTS OF NAVIGATION

By Charles H. Cotter, M.I.N., F.R.A.S., M.B.A.A., M.S.N.R.

This authoritative, well-produced book provides a course of study for students of navigation who possess a knowledge of elementary mathematics and some experience in handling nautical tables. A thorough treatment of the principles of navigation, it is divided into six parts and covers Mathematics, the Sailings, Coastal Navigation, General Astronomy, Nautical Astronomy, and the Instruments of Navigation. A generous measure of examples and worked solutions is given throughout the text and these will prove of particular value to the student who has a professional examination ahead of him. Profusely illustrated with diagrammatic drawings.

Demy 8vo 535 pages

40/- net

PITMAN

Parker St. - Kingsway - London, W.C.2

OF PROVEN
RELIABILITY

PROWING
— SUBSIG

COMPASS
EQUIPMENT

Brown Gyro Compass Equipment, known throughout the world and installed by many of the foremost shipping companies, offers the most reliable method of safe navigation—and the most economical.

Subsig Echo Sounding Equipment is available in both recorder and indicator models. For complete confidence in the navigation of inshore waters more and more owners are fitting SUBSIG.

S. G. BROWN LTD.

SHAKESPEARE STREET, WATFORD, HERTS

Telephone: WATFORD 7241 Telegrams:
SIDBROWNIX, WATFORD

THE SUBMARINE SIGNAL CO. (LONDON) LTD.

SHAKESPEARE STREET, WATFORD, HERTS
Telephone: Telegrams:

SUBMARINOS, WATFORD

WATFORD 7241



FULL SPEED AHEAD!

WITH



NAVIGATIONAL INSTRUMENTS

The "HEZZANITH" Patent MARK VII

PROJECTOR BINNACLE AND COMPASS

By means of a series of optical elements an enlarged erect image of a portion of the card covering an arc of 40° in length is produced on a ground glass screen which is viewed in an adjustable plane mirror.

All stray light is effectively screened, and there is a completely unobstructed view of the card from above, permitting the normal use of an azimuth instrument by day or night.

Send for our special Projector Binnacle Leaflet (NJ.53).

HEATH & COMPANY

(Incorporated with W. F. Stanley & Co. Ltd.)

NEW ELTHAM - LONDON, S.E.9

Phone: ELTHAM 3836

Cables: "Polaris, Souphone, London"

DIFFERENT SHIPS— DIFFERENT LONG SPLICES

- but only one 'Navigators Insurance'

The obvious and appropriate Company for the insurance of ' the property and liabilities of all professional and amateur NAVIGATORS.

Founded in 1921 under the chairmanship of the late Admiral. Sir John Franklin Parry, K.C.B., The Navigators and General specialise in the Insurance requirements of all who are or were connected with the sea. We have added interest in their insurance problems in that the majority of our executive staff served, at one time, in the Royal Navy or Royal Merchant Navy. We offer impeccable security and are renowned for prompt and generous settlement of claims.

Classes of business transacted include:

Fire, Accident, Marine Yachts and Motor Boats Personal Effects (Ashore, Afloat and Airborne) Pilot's Public Liability Navigator's Indemnity (Sea and Air) Aircraft (Hull and Cargo)

Consult your Broker or write for particulars:

THE GENERAL NAVIGATORS AND

INSURANCE COMPANY LIMITED 15/16 CULLUM STREET, LIME STREET, LONDON, E.C.3

Telephone: MANsion 2121 Telegrams: Avigatinsu Fen London



A Revolutionary Advance in Yacht Compass Design

Clear perspex bowl. Compass card can be read in the vertical position as well as from above. "Circum" single ring magnet gives extreme steadiness in heavy weather. Design allows compass to be mounted on eye level and magnified card image is clearly visible up to ten feet. Two patterns of bracket fitting are available, the pillar pattern "A" for fitting to the coach roof or the bulkhead pattern "B." Price £27.0.0 (Specify type when ordering).

"Sestrel" Bearing Sight for use with Sestrel-Moore Compass. £3 15s.

HENRY BROWNE & SON, LTD.

Sales Dept. & Service Depot:

71 LEADENHALL STREET, LONDON, E.C.3 Telephones: Sales-AVEnue 6060. Service-AVEnue 2156

BARKING, ESSEX

The Use of Radar at Sea

"Undoubtedly as a textbook the work stands alone."---Merchant Navy Journal

"It should find a place in the chart-room bookcase of every radar-fitted vessel and in the private reference library of every navigator."-Journal of the Honourable Company of Master Mariners

"The wording is so clear and simple that it gives the reader confidence." - International Hydrographic Bulletin

"There should be a place for it on the bookshelves of all those who use radar at sea."

"Whatever happens the book will remain a milestone on the road of radar in its relation to shipping."-Hansa (Hamburg)

"An excellent handbook for the navigator." -Navigation (Paris)

"One of the very finest books on the subject yet to appear."—Navigation (Los Angeles)

Royal 8vo. 270 pp. 30s.

Published for

THE INSTITUTE OF NAVIGATION

HOLLIS & CARTER 25 Ashley Place, London, S.W.I



Sailing tomorrow! Must get those charts up-to-date

(Kelvin Hughes Chart Correcting Service can correct full outfits speedily)



'Better get the Compass adjusted too'

(Kelvin Hughes craftsmen carry out this responsible work with meticulous care)



'Must get this Sextant repaired before we sail'
(Kelvin Hughes skilled instrument makers repair all marine instruments)

'Get hold of Kelvin Hughes. Their service is first-class'




KELVIN HUGHES

THE TWO GREATEST NAMES IN NAVIGATION

KELVIN & HUGHES (MARINE) LIMITED • 99 FENCHURCH STREET •

LONDON E.C.3



The Queen's House, Greenwich. An article on the National Maritime Museum appears on page 336.