Geological Magazine

www.cambridge.org/geo

Original Article

Cite this article: Landing E, Schmitz MD, Westrop SR, and Geyer G (2023) U-Pb zircon dates from North American and British Avalonia bracket the Lower-Middle Cambrian boundary interval, with evaluation of the Miaolingian Series as a global unit. *Geological Magazine* **160**: 1790–1816. https://doi.org/10.1017/ S0016756823000729

Received: 21 August 2023 Revised: 30 October 2023 Accepted: 31 October 2023 First published online: 4 December 2023

Keywords:

Lower Cambrian; Middle Cambrian; U-Pb dates; Newfoundland; Miaolingian

Corresponding author:

Ed Landing; Email: elanding@mail.nysed.gov

© The Author(s), 2023. Published by Cambridge University Press. This is an Open Access article, distributed under the terms of the Creative Commons Attribution licence (http://creativeco mmons.org/licenses/by/4.0/), which permits unrestricted re-use, distribution and reproduction, provided the original article is properly cited.



U-Pb zircon dates from North American and British Avalonia bracket the Lower–Middle Cambrian boundary interval, with evaluation of the Miaolingian Series as a global unit

Ed Landing¹⁽¹⁾, Mark D. Schmitz², Stephen R. Westrop³ and Gerd Geyer⁴⁽¹⁾

¹New York State Museum, Albany, NY, USA; ²Department of Geosciences, Boise State University, Boise, Idaho, USA; ³Oklahoma Museum of Natural History, and School of Geosciences, University of Oklahoma, Norman, OK, USA and ⁴Lehrstuhl für Geodynamik und Geomaterialforschung, Institut für Geographie und Geologie, Bayerische Julius-Maximilians-Universität Würzburg, Würzburg, Germany

Abstract

High-precision U-Pb zircon ages on SE Newfoundland tuffs now bracket the Avalonian Lower-Middle Cambrian boundary. Upper Lower Cambrian Brigus Formation tuffs yield depositional ages of 507.91 \pm 0.07 Ma (*Callavia broeggeri* Zone) and 507.67 \pm 0.08 Ma and 507.21 \pm 0.13 Ma (Morocconus-Condylopyge eli Assemblage interval). Lower Middle Cambrian Chamberlain's Brook Formation tuffs have depositional ages of 506.34 ± 0.21 Ma (*Kiskinella cristata* Zone) and 506.25 ± 0.07 Ma (*Eccaparadoxides bennetti* Zone). The composite unconformity separating the Brigus and Chamberlain's Brook formations is constrained between these ages. An Avalonian Lower–Middle Cambrian boundary between 507.2 \pm 0.1 and 506.3 \pm 0.2 Ma is consistent with maximum depositional age constraints from southwest Laurentia, which indicate an age for the base of the Miaolingian Series, as locally interpreted, of \leq 506.6 \pm 0.3 Ma. The Miaolingian Series' base is interpreted as correlative within $\leq 0.3 \pm 0.3$ Ma between Cambrian palaeocontinents, although its exact synchrony is questionable due to taxonomic problems with a possible Oryctocephalus indicus-plexus, invariable dysoxic lithofacies control of O. indicus and diachronous occurrence of O. indicus in temporally distinct δ^{13} C chemozones in South China and SW Laurentia. The lowest occurrence of O. indicus assemblages is linked to onlap (epeirogenic or eustatic) of dysoxic facies. A united Avalonia is shown by late Early Cambrian volcanics in SW New Brunswick; Cape Breton Island; SE Newfoundland; and the Wrekin area, England. The new U-Pb ages revise Avalonian geological evolution as they show rapid epeirogenic changes through depositional sequences 4a-6.

1. Introduction

The Cambrian Period is Earth's first interval with ecosystems dominated by eumetazoans, including diplo- and triploblastic animals, and metabionts (Valentine, 1994; Budd & Jensen, 2000). The replacement of the earlier Ediacaran biota by clades exhibiting most of life's current disparity is commonly referred to as the 'Cambrian Explosion' (Cloud, 1948; Marshall, 2006). The recognition of this radiation in animals, including changes in their interaction with sedimentary substrates and the appearance of mid-water predation, biomineralization and modular coloniality (Landing *et al.* 2013, 2018), had its roots in the 19th century (Darwin, 1859) and matured in the mid to late 20th century (see reviews by Droser *et al.* 2002; Bengtson, 2004; Peterson *et al.* 2005; Seilacher *et al.* 2005; Marshall, 2006). However, it is only in the last three decades that refinement of Ediacaran–Cambrian chronology has led to dramatic changes in our understanding of the rates of taxonomic succession in stratigraphic sections, ecological turnover, geochemical excursions and eustatic and epeirogenic changes through this key period in the co-evolution of Earth and life (Bowring *et al.* 1993; Bowring & Schmitz, 2005; Erwin, 2006).

An accurate chronostratigraphy for the Cambrian Period has only gradually emerged since the mid-1990s, mainly through the application of U-Pb zircon geochronology of tuffs (Bowring *et al.* 1993; Davidek *et al.* 1998; Landing *et al.* 1998, 2000) coupled to biostratigraphic and carbon isotope chemostratigraphic correlation schemes (Maloof *et al.* 2005, 2010). A progressive 'younging' of the period has taken place as first noted by Landing *et al.* (1998), with an early estimated base at c. 570 Ma and top at c. 510 Ma (Harland *et al.* 1989), gradually refined through radioisotopic dating to c. 538 Ma (Bowring *et al.* 1993; Grotzinger *et al.* 1995; Amthor *et al.* 2003; Bowring *et al.* 2007; Linnemann *et al.* 2019; Landing *et al.* 2021). Early Cambrian (Terreneuvian and Series 2) chronostratigraphy has been constrained through a radioisotopically calibrated global carbon isotope chemostratigraphic age model (Landing *et al.* 1998, 2021; Maloof *et al.* 2005, 2010). However, there remains a paucity of radioisotopic anchors for the Middle

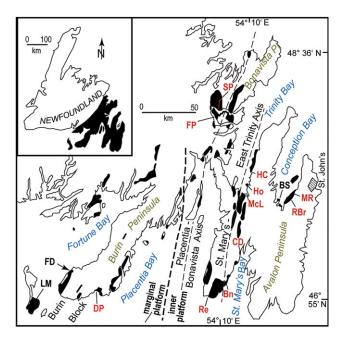


Figure 1. (Colour online) Lower–Middle Cambrian localities (in red) sampled in this project in SE Newfoundland for U-Pb zircon dating of tuffs. Small-scale map shows Ediacaran–Lower Ordovician cover sequence inliers (in black) unconformable on upper Neoproterozoic; inset map shows Avalonian Newfoundland. Horizons at SP, Re and RBr provided datable zircons (this report Figs. 3–5); remaining localities in Supplementary Appendix 1. Abbreviations: Bn, Branch; BS, Brigus Point South; CD, Cape Dog; DP, Duck Point; FP, Fosters Point; HC, Highland Cove; Ho, Hopeall Head; MR, Manuels River; RBr, Red Bridge Road; SP, Smith Point. In black, LM, Langlade, France; FD is global standard for the base of Cambrian at Fortune Head. Map drafted in Adobe Illustrator using a Google Maps base as a template and modified with permission from Landing (1996, Fig. 1) based on subsequent field work.

(Miaolingian) and Late (Furongian) Cambrian epochs (Peng *et al.* 2020). Note that in this report, Lower/Early, Middle/Middle, Upper/Late Cambrian are precisely defined subsystems/subperiods proposed to replace the undefined, subsystem-level terms 'lower'/'early,' 'middle'/'middle,' and 'upper'/'late' of many reports (Landing *et al.* 2021).

Recently, novel constraints on the timing of the base of the Miaolingian and Furongian epochs have come from detrital zircon studies in western Laurentia (Karlstrom *et al.* 2020; Cothren *et al.* 2022). In this area, precise and accurate chemical abrasion isotope dilution thermal ionization mass spectrometry (CA-IDTIMS) provides U-Pb zircon maximum depositional ages in mixed siliciclastic-carbonate strata of the Tonto Group (Grand Canyon) and Nounan and St. Charles formations (northern Utah) with a west Laurentian trilobite succession (Palmer, 1965; Sundberg *et al.* 2016; Lin *et al.* 2019). These studies suggest a shortening of the Miaolingian and Furongian Epochs by ~3 million years, which is at odds with the only other constraint on the Early–Middle Cambrian boundary from British Avalonia (Harvey *et al.* 2011).

This report follows from terminal Ediacaran–Ordovician lithoand biostratigraphic work on the Avalonia microcontinent beginning in the 1980s (by EL), with documentation and sampling of many tuffs (Supplementary Appendix 1). Biostratigraphic and systematic studies of the trilobite faunas comprise a long-term project (e.g. Westrop & Landing, 2011, Kim *et al.* 2002; Landing & Westrop, 1998; Landing *et al.* 2008; Westrop *et al.* 2018) with relevant new work in Supplementary Appendix 2. The results of field sampling and laboratory analyses of tuffs are reviewed for SE Newfoundland (Fig. 1). Five new U-Pb zircon depositional ages across the Lower–Middle Cambrian boundary interval are the focus of this contribution. They are significant for being consistent with the younger estimate for the base of the Miaolingian Epoch proposed by Karlstrom *et al.* (2020) on the basis of detrital zircon CA-IDTIMS maximum depositional ages from SW Laurentia and for assessing the diachrony of local occurrences of diagnostic Miaolingian trilobites linked to onlaps of dysoxic (likely OMZ) water masses onto several Cambrian palaeocontinent shelves. The new dates also have implications for the biostratigraphic utility of some trilobite assemblages and constraining very rapid rates of epeirogenic uplift and subsidence driven by action along the Avalonian transform fault.

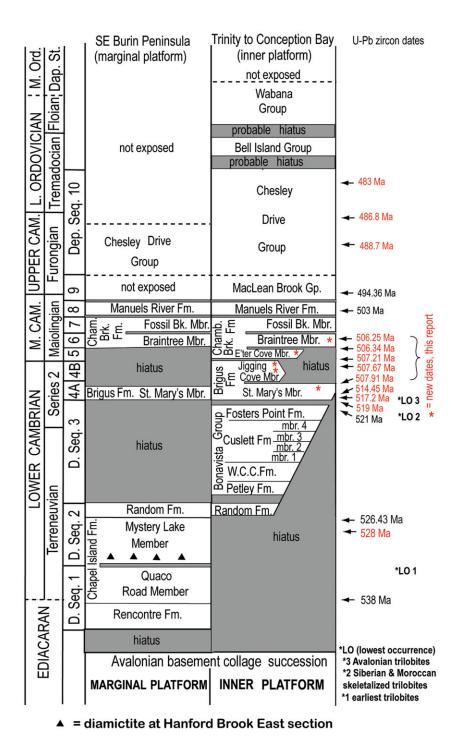
2. Geological setting

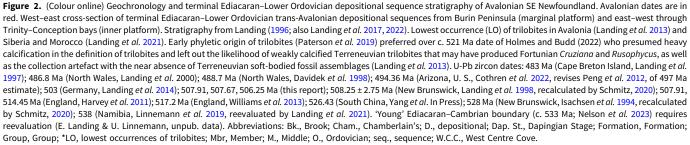
2.a. Avalonia as terminal Ediacaran-Ordovician microcontinent and terrane

Avalonia is a major tectonostratigraphic unit (i.e. terrane) extending from Rhode Island through Maritime Canada and (fragmented by subsequent opening of the Atlantic Ocean) southern Britain through Belgium. It forms the core of the Appalachian-Caledonian orogen, where its tectonically isolated fragments form inliers with characteristic uppermost Ediacaran-Ordovician sedimentary rock-dominated successions that are unconformable on Neoproterozoic and older basement (Fig. 2). The Avalon zone is bounded by fault-juxtaposed, coeval marine successions to the SE (Meguma zone, now brought to Avalonia) and what is regarded as a problematical 'Gander Zone' to the NW that corresponds to the traditional Appalachian 'central mobile belt' (e.g. review and references in Landing et al. 2022; Landing et al. 2023; Landing & Geyer, 2023; Landing et al. 2023). Two differing syntheses of early Avalonian evolution exist. The 'Perigondwana paradigm' emphasizes the Avalonian basement in the definition of Avalonia and regards Avalonia as a fragment detached from Gondwana possibly in the Early Ordovician (e.g. Murphy et al. 2018, and references therein). The 'Peribaltic synthesis' uses the terminal Ediacaran-Cambrian cover sequence that unconformably overlies a collage of Proterozoic blocks to define the Avalonia terrane and microcontinent (Landing et al. 2022; Landing et al. 2023). The Avalonian basement may have formed close to Baltica by accumulation of crustal and oceanic fragments along the Avalonian transform fault (Atf). By this model, a modern analog of Avalonia is the North Scotia Ridge (Landing *et al.* 2022).

2.b. Avalonia of SE Newfoundland

SE Newfoundland is a standard of reference for Avalonian geological evolution, with 'Avalonia' named for the large Avalon Peninsula (Williams, 1964, 1969; Fig. 1). The cover sequence in SE Newfoundland and elsewhere in Avalonia is dominated by siliciclastic-dominated, limestone-poor, temperate latitude, shallow marine sedimentary rocks of the 'Avalon Platform' of Rast, O'Brien and Wardle (1976; see Landing *et al.* 2022; Landing *et al.* 2023). Cover sequence deposition was controlled by terminal Edicaran–Ordovician syndepositional faulting along the Avalon transform fault (Atf) (Landing, 1996; Landing *et al.* 2022; Landing *et al.* 2023). Activity on the Atf produced NNE-striking faults (modern coordinates) and elongated NNE-striking basins and uplifts in a transtensional regime that was not a 'rift environment' (*contra* Álvaro, 2021; Álvaro *et al.* 2022). The SE migration of Avalonian depocenters through the Early Cambrian (Fig. 2)





characterized this strike-slip regime (e.g. Noda, 2013). In addition, the production of coeval, minor, extensional and compressive igneous rocks including subaerial flows and tuffs in Avalonian sedimentary rocks (Figs. 3-6; Supplementary Appendix 1) has analogues in other transform fault settings as along the North Anatolian fault (Landing et al. 2022, In press). Volcanogenic sandstones, tuffs, local volcanic edifices and intrusives common in the lower and upper parts of an Ads (Landing et al. 2022). Landing et al. (2022, see section 16.5) discussed the seemingly peculiar association of coeval Na-alkalic tholeitic volcanics and intrusives with an extensional signature accompanying a silicic to mafic calcalkaline suite with a collisional signature along the NW margin of Avalonia. This does not record different terranes (i.e. 'Ganderia' vs Avalonia) as concluded by some reports (e.g. Barr & White, 1996; Barr et al. 2003; Barr et al. 2014a, 2014b; vanh Rooyen et al. 2019). Rather, as noted above, it is interpreted to show coeval development of local collisional and extensional regimes along a transform fault.

Eustatic changes accompanied development of terminal Ediacaran–Ordovician Ads alternations, but the dominant control was likely epeirogenic (e.g. Landing *et al.* 2022, and references therein). This is seen by SE depocentre migration and narrow fault-defined NNE-trending depocentres, fracturing of the Avalonian basement with cover sequence onlap, and prominent volcanism at the top and base of some Ads alternations (i.e. base of Ads 8 and 9).

2.b. Ads succession and Lower-Middle Cambrian stratigraphy in SE Newfoundland

Transtensional faulting defined a marginal platform along NW Avalonia from Rhode Island to southern Britain, preserving the oldest (Ediacaran to early Terreneuvian/Lower Cambrian) sedimentary cover rocks (Fig. 2). By comparison, the Avalonian inner platform, the area that yielded the tuffs of this report, has a massive middle Terreneuvian white quartzite or younger units as the oldest Cambrian onlap deposit, with upper Lower Cambrian units such as the Brigus Formation locally overlying the Ediacaran basement (Landing, 1996; Landing *et al.* 2022; Figs. 2, 3). Movement on the Atf led to coordinated faulting shown by regionally extensive Avalonian depositional sequences (Ads). Ten pre-Floian Ads alternations are recognized in North American (Landing, 1996; Landing *et al.* 2022; Landing *et al.* 2023) and British Avalonia (Landing, 1996; Rees *et al.* 2014; Landing *et al.* 2022; Landing *et al.* 2023).

Ads alternations are shoaling-up sequences (Fig. 2) that comprise member- or formation-level stratigraphic units. The base of an Ads is a diachronous unconformity that may show tens of metres or more of subaerial erosional cut-out and may be mantled by remané sediments that include fragments derived from any older cover sequence unit or the Proterozoic basement (Landing, 1996; Landing & Westrop, 1998a). Locally, the lowest part of an Ads unit is a carbonate clast conglomerate formed from thin-bedded nodular and bedded limestones cannibalized from initial deposits of the Ads itself. The base of the unconformably overlying Ads in SE Newfoundland is often a relatively thin onlap limestone, locally stromatolitic, that may overlie cyanobacterial build-ups of the underlying Ads as those of the Fosters Point Formation (Landing *et al.* 2022; Landing *et al.* 2023; Fig. 2).

2.c. Lower-Middle Cambrian stratigraphy in SE Newfoundland

The trilobite-bearing, traditional Avalonian upper Lower-lower Middle Cambrian on the SE Newfoundland inner platform comprises the siliciclastic mudstone-dominated Brigus and Chamberlain's Brook formations (Figs. 2, 3). The member-level subdivisions of these formations used herein (Landing, 1996; Landing & Westrop, 1998a) follow recommendations on nomenclatural in the international and North American stratigraphic codes (Salvador, 1994; North American Commission on Stratigraphic Nomenclature, 2005). The members are senior synonyms of those proposed by Fletcher (2006), who did not reference existing nomenclature and stratigraphic syntheses (e.g. Landing, 1996; Landing & Westrop, 1998a). Fletcher (2006) commonly relied on non-lithologic, supposed 'separation planes' to define the members (Westrop & Landing, 2011) and did not recognize trans-Avalonian depositional sequence unconformities that are geochronologically and epeirogenically significant (e.g. Landing, 1996; Rees *et al.* 2014).

2.c.1. Brigus Formation and St. Mary's Member

The lower Brigus Formation is the St. Mary's Member (Ads 4a), which has the lowest Avalonian trilobites. The trilobites commonly occur in a thin (up to 2 m) pinkish packstone ('Clifton' and later 'Broad Cove' members of Fletcher, 2003, 2006) that unconformably overlies the sub-trilobitic Foster's Point Formation (e.g. Landing et al. 2022; Figs. 2, 3). The St. Mary's Member, with rare tuffs (Figs. 3, 4), corresponds to the Callavia Zone (e.g. Hutchinson, 1962) or C. broeggeri Zone (e.g. Landing & Westrop, 1998a; Fletcher, 2006) and includes Fletcher's (2006) 'bed 1' of his lower 'Redland Cove Member' (Figs. 3, 4). Callavia broeggeri is poorly known, not least because it is a large trilobite and, in our experience, specimens are often fragmentary and difficult to identify to the species level with confidence. Hutchinson (1962) and Fletcher (2006) reported *Callavia* from the top of the traditional Smith Point Formation, which is now assigned to the base of the St. Mary's Member (Landing & Benus, 1988; Landing & Westrop, 1998b; Westrop & Landing, 2011), but no specimens were illustrated from this level. Only a few Callavia sclerites have been figured photographically to date from the Brigus Formation in SE Newfoundland (Hutchinson, 1962, pl. 24, Figs. 7-11, 14; Fletcher, 2006, pl. 27, Fig. 3; Fletcher & Theokritoff, 2008, Fig. 5.3, 5.5, 5.6), and most of these are incompletely preserved. Revision of C. broeggeri will be presented elsewhere, but restudy of Hutchinson's (1962, pl. 24, Fig. 7-14) specimens and new material suggest there may be two species in the St. Mary's Member (Westrop & Landing, unpublished data). The range of the genus in the St. Mary's Member is reasonably well constrained, but species' ranges should be used with caution. In this paper, the Callavia Zone refers to a unit essentially tied to the range of the genus, as in Avalonian Britain, whereas the C. broeggeri Zone is based on the first appearance of the eponymous species and may well represent only part of the Callavia Zone.

Fletcher (2006) did not provide a complete taxonomic composition of his Brigus Formation trilobite zones. However, he equated the *C. broeggeri* Zone with what he called 'Unit 1' of his Redland Cove Member. Our field work (by EL) shows that the top of his Unit 1 in the type section of his Redland Cove Member (Fletcher, 2006, Fig. 13) is a nodular limestone with a cap of calcareous sandstone. This is comparable to the cap of the *C. broeggeri* Zone in the Smith Point section and is thus interpreted to correlate with the basal Jigging Cove Member at the Smith Point section (Fig. 5, see section 4.2.3). In Fletcher's (2006) sections, the base of the Jigging Cove Member (Ads 4b) corresponds to the first appearance of taxa of his '*Strenuella' sabulosa* Zone (see Fig. 5;

stem	S	Stage	(lower, not lowest, part)			q	g • • •					h Fm. [C.] at base)		Agnostus pisiformis Z.		dgb • P •	RBMcL-41.0 / RBMcL-33.5 / RBMcL-33.1 RBMcL-32.5	Key 1 2
Middle Cambrian Subsystem	Miaolingian Series	lower (not lowermost) Wuliuan	Chamberlain's Brook Fm. (lower, not	Braintree Member	Ads 6	zonation not established	g • M •	RBCB-17			Guzhangian Stage	MacLean Brook Gp. (with Cavendish		zonation not established	Ads 9	dgb ★★ dgb ⊥ ⊥ dgb _⊥	- Θ	7 8 9 • • • • • • • • • • • • • • • • • • •
			Brigus Fm.	Mary's Member	Ads 4A	geri Zone }	M	DATED ASH: 506.25 t 0.07 Ma - RBCB-1.2	igian Series	lge	°C.	member 3	s Zone	~~~		-G RBMcL-13.7 Glacial ice-	17 /// 18 X X 19 + +	
~~	~	~~					g	DATED ASH: 507.91 ±0.07 Ma	Middle Cambrian	Miaolingian	Drumian Stage	Manuels River Fm.	me	ksii Z. P. davidis	Ads 8	dgb	(Pleistocene)	22 g 23 p
Cambrian Subsystem	Series 2/ proposed Lenaldanian Series	3/ proposed Zhurinskyan Stage						RBBR-26.5 RBBR-21 				Manuels	member 1	Maddachites hicksii			-	9 8
Cambrian												~	§F. Bk.{	§E. e. Z.{	{Ads 7		RBMR-0.2 RBCB-49.0	0
Lower C	Series 2/ propos	Stage 3/ propose		St. Mary	Ac	Callavia broeggeri	br br br br br br br				Chamberlain's Brook Fm.	Braintree Member		Ads 6	g g	- ~~ RBCB-38.0	D	
early {	early Ediacaran			Holyrood intrusive suite			× x × x x x	- 0 **** ⊡								g	4 metres 0	

Figure 3. (Colour online) Red Bridge Road section through quarries on south side of Red Bridge Road. Manuels River Formation and MacLean Brook Group truncated by Pleistocene ice-shove thrusts. Upper-Lower Cambrian *Callavia broeggeri* Zone and lower–Middle Cambrian *Eccaparadoxides bennetti* Zone ashes separated stratigraphically by 6.05 m and bracket Ads 4a–6 unconformity at 47° 28' 58" N, 53° 00' 34" W. Key: 1, cover; 2, siliceous mudstone, locally calcareous (with symbol); 3, quartz sand laminae; 4, interbedded mudstone and quartz sandstone; 5, quartz sandstone; 6, calcareous nodules; 7, methanogenic (sideritic) nodule; 8, bedded limestone; 9, manganese nodules (black), phosphatic clasts (red); 10, ooids and pisolites; 11, manganiferous (M), glauconite sand and clasts (G), pyritic (P); 12, lingulate brachiopods (left) and trilobites (centre and right); 13, burrows; 14, *Coleoloides typicalis* tubes, as bioclasts (left) and *in situ* and vertical (centre), hyoliths (right); 15, low SH-V stromatolites (right) and trans-Avalonian mud mound with *in situ C. typicalis* tubes is cap of Ads 3 (Landing *et al.* 2022; Landing *et al.* 2022); 16, unconformity; 17, tabular cross-sets; 18, hydrated Holyrood intrusive suite (Sparkes *et al.* 2021); 19, tuffs; 20, red to purplish red (r); 21, pink to brownish red (br); 22, green; 23; purple with/without greenish streaks. Abbreviations: Ads, Avalonian depositional sequence; B'tree, Braintree; C., Cavendish Formation (feather edge); Cham. Bk., Chamberlain's Brook; *E. e., Eccaparadoxides eterminicus*; F., Fauna; F. Bk., Fossil Brook; Formation, Formation; Group, Group; *M. hicksii, Mavddachites hicksii;* Mbr, Member; M. C., Middle Cambrian; St., Stage; Subsys., Subsystem; Z., Zone. Laolingian Stage; Lenaldanian Series and Zhurinskyan Stage proposed by Landing *et al.* (2013).



Figure 4. (Colour online) K-bentonite in upper St. Mary's Member, Brigus Formation, east end of the second quarry on Red Bridge Road, 47° 28' 58" N, 53° 00' 34" W. Hammer for scale (30 cm). Picture courtesy of P. Parkhaev, Borissiak Paleontological Institute, Russian Academy of Sciences, Moscow.

Myopsostrenua cf. *M. sabulosa* Fauna; Supplementary Appendix 2 has a brief discussion of the species).

2.c.2. Upper Brigus Formation and Jigging Cove Member

The Jigging Cove Member is equivalent to the 'Jigging Cove' and 'Branch Cove' members of Fletcher, 2006; see Landing & Westrop, 1998b; Westrop & Landing, 2011, Fig. 2). This member is largely or completely absent in eastern Conception Bay (Fig. 1), unconformably overlies the St. Mary's Member and comprises the upper Lower Cambrian of SE Newfoundland (Ads 4b). A distinctive conglomeratic limestone at the top of the St. Mary's Member and 'bed 1' of Fletcher (2006) marks the appearance of the Myopsostrenua cf. M. sabulosa Assemblage at the unconformable base of the Jigging Cove Member (Ads 4b; Landing, 1996; Landing & Westrop, 1998b; Westrop & Landing, 2011, Figs. 2; 5; Supplementary Appendix 2). The upper bounding unconformity with the lower Chamberlain's Brook Formation (Ads 5) shows subaerial exposure (i.e. bleaching and caliche) and erosional truncation of the Brigus Formation (Figs. 5, 6). With a Morocconus-Condylopyge eli Assemblage at its top (Fig. 6 and figure caption), the Jigging Cove has the highest known Avalonian Lower Cambrian faunas.

2.c.3. Chamberlain's Brook Formation and Easter Cove Member The lowest Chamberlain's Brook Formation and base of the Avalonian Middle Cambrian is the Easter Cove Member (Fletcher, 2006; i.e. 'unnamed member' of Landing, 1996, and Landing & Westrop, 1998a, 1998b). The Easter Cove Member comprises Ads 5 (Figs. 2, 5, 6) and is thickest on the St. Mary's-west Trinity axis (Figs. 1, 5, 6). It lenses out and is locally absent in under a sequence boundary unconformity in eastern Conception Bay (Landing & Westrop, 1998a; Fig. 3). A manganese-nodule-rich bed unconformably overlying the Easter Cove Member is the base of the trans-North American Avalonian Braintree Member (Ads 6; Landing, 1996; Figs. 2, 5, 6). Kiskinella cristata Zone faunas with higher appearing specimens of Acadoparadoxides harlani persist through the Easter Cove into the lower Braintree Member, with the loss of K. cristata defining the base of the A. harlani Zone base (Fletcher, 2006; Fig. 6, Supplementary Appendix 1).

2.c.3. Chamberlain's Brook Formation – Braintree Member

The Braintree Member is an unconformity-bounded, siliciclastic mudstone-dominated interval (Ads 6) that comprises the majority of the Chamberlain's Brook Formation (Figs. 2, 3). Whether in its type area in eastern Massachusetts (Geyer & Landing, 2001) or in SE Newfoundland, no local or regional basis exists for a consistent lithologic subdivision of the Braintree Member. Thus, the Braintree includes a succession of Fletcher's (2006) members: 'Wester Cove,' 'Waterfall Cove,' 'Big Gully,' 'Head Cove' and most of the 'Cape Shore' (previously 'Deep Cove' Member of Fletcher, 2003). This interval brackets the *Acadoparadoxides harlani–Eccaparadoxides bennetti* s.l. zones (Landing & Westrop, 1998a, 1998b; Landing *et al.* 2022, 2023).

2.c.3. Chamberlain's Brook Formation – Fossil Brook Member

Whether in SW New Brunswick; SE Newfoundland; or the Nuneaton area, England, the top of the Braintree Member and correlatives (i.e. upper Purley Shales) is capped by a thin (to 8 m) greenish mudstone-dominated interval (Ads 7) with basal trilobite packstone beds that unconformably overlie Ads 6. This is the top of the Chamberlains' Brook Formation (Landing, 1996; Landing *et al.* 2023).

Ads 7 across North American Avalonia is the Fossil Brook Member with an *Eccaparadoxides eteminicus* Zone fauna (e.g. Kim *et al.* 2002). The basal limestone of Ads 7 was locally termed the 'St. Mary's Limestone' within the 'Deep Cove Member' by Fletcher (2006). However, Fletcher's (2006) 'St. Mary's (abandoned) is a junior homonym of the St. Mary's Member of the Brigus Formation of Landing & Westrop, 1998a, 1998b). The greenish mudstones of the Fossil Brook Member are unconformably and diachronously overlain by the black Manuels River Formation (Ads 8; Landing, 1996; Landing *et al.* 2023; Figs. 2, 3).

3. Lower-Middle Cambrian locales with zircon-bearing tuffs

3.a. Red Bridge Road

3.a.1. Location and stratigraphy

This unmetamorphosed, gently east-dipping Lower-Middle Cambrian succession is along the south side of Red Bridge Road

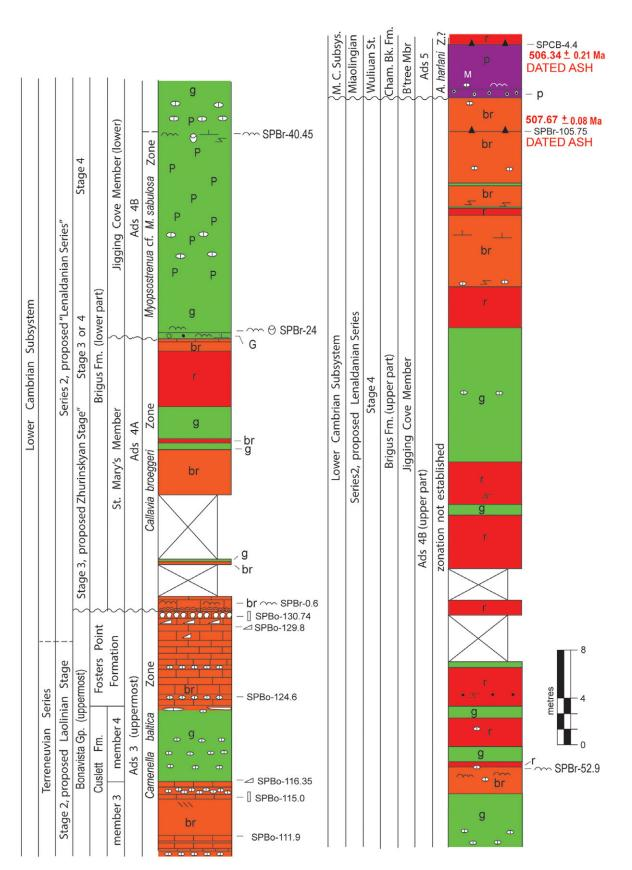


Figure 5. Smith Point section: upper Lower–Middle Cambrian (upper Terreneuvian–lower Miaolingian) succession from Smith Point and west to cover; Lower–Middle Cambrian bracketed by dated ashes at 48° 11' 59" N, 53° 52' 15" W. Key and abbreviations in Fig. 3.

Ed Landing et al.

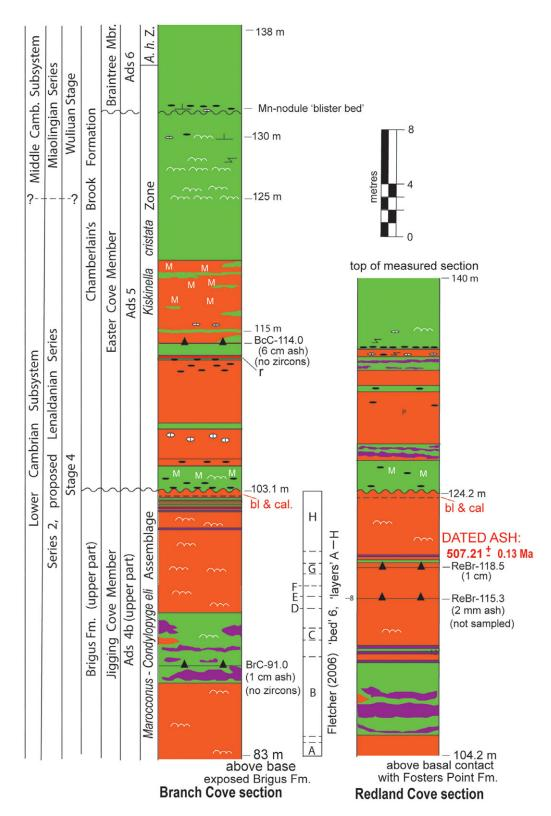


Figure 6. (Colour online) Lower–Middle Cambrian boundary interval at Branch and Redland coves, St. Mary's Peninsula, SE Newfoundland (Fig. 1); dated uppermost Lower Cambrian ash at Redland Cove at 46° 48' 45" N, 54° 07' 23" W. No basis exists for precise correlation of Miaolingian Series' base into Avalonia; the series' base is questionably correlated into the Branch Cove section above Fletcher's (2006) highest collected, 'typically' Lower Cambrian eodiscoid (*Eoagnostus roddyi*) in the *Kiskinella cristata* Zone (see Geyer, 2019). The *K. cristata* Zone is defined by the eponymous species' range, which significantly overlaps the lower *A. harlani* range (Fletcher, 2006). Fletcher (2006) referred the upper Jigging Cove Member of Landing and Westrop (1998a, 1998b), without discussion, to a junior synonym he termed the 'Branch Cove Member'. The uppermost Jigging Cove Member at Branch Cove was assigned to Fletcher's (2006) 'bed 6' (i.e. an 'interval 6') with fossiliferous 'layers' (i.e. 'units') A–H. The report of *Morocconus* (i.e. *Cephalopyge notabilis* of Fletcher, 2006) and *Condylopyge eli* from units B–H allows interval 6's reference to a *Morocconus-Condylopyge eli* Assemblage (also Fig. 11). This asbendige name is applied as only one specimen of *C. notabilis* has been figured without discussion (Fletcher, 2006, pl. 27, figs. 33, 34), and a cautious taxonomic approach is taken. Detailed correlates with the top of Fletcher (2006) unit H. Subaerial exposure at the Ads 4b–5 (i.e. Brigus–Chamberlain's Brook formation) contact. Thus, the dated tuff (ReBr-118.5) correlates with the top of Fletcher (2006) unit H. Subaerial exposure at the Ads 4a–5 contact is shown by bleaching (bl) and caliche (cal.) with a fine-grained crystic plasmic fabric (e.g. Allen, 1986) at the top of the Brigus. Symbols explained in Fig. 3 caption. Abbreviation: *A. h. Z., Acadoparadoxides harlani* Zone.

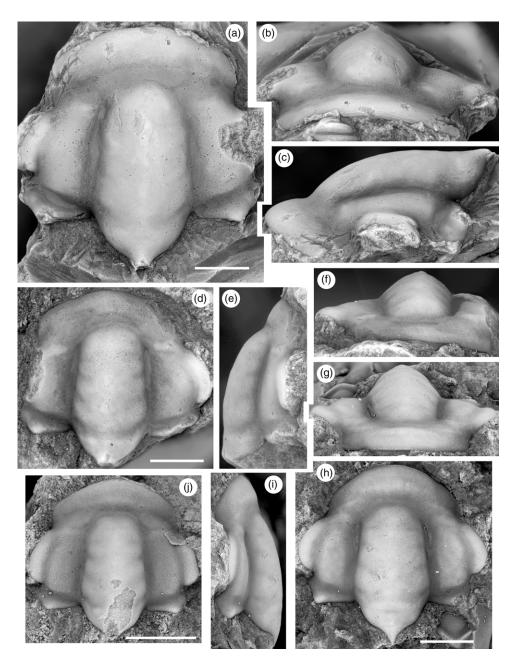


Figure 7. Strenuella strenua (Billings, 1872), St. Mary's Member, Brigus Formation, Brigus, Conception Bay, Newfoundland (Fig. 2, locality Br). Scale bars = 2 mm. (a–c) cranidium, GSC 269a (lectotype), dorsal, anterior, and lateral views, x7.5. (d–f) cranidium, GSC 269 (paralectotype), dorsal, lateral, and anterior views, x9. (g–i) cranidium, NBMG 23034, anterior, dorsal, and lateral views, collection BSBR 35.1, x9. (j) cranidium, NBMG 23035, dorsal view, collection BSBR-35.1, x12. (See Supplementary Appendix 2 for Systematic Palaeontology)

(Fig. 1, loc. RBR) and south of Kelligrews village. It is exposed in a series of four small quarries used for road metal and fill (Landing & Benus, 1988; Landing & Westrop, 1998a; Landing *et al.* 2017; Sparkes *et al.* 2021; Fig. 3). Red Bridge Road is a dirt track that intersects Rte. 60. The quarries are c. 7 km west of Rte. 60. The section extends for c. 300 m along Red Bridge Road. The Red Bridge Road succession is referable to the Avalonian inner platform because a relatively high Lower Cambrian unit, the Brigus Formation, nonconformably overlies Proterozoic basement (Figs. 2, 3, early Ediacaran Holyrood granite). The upper Red Bridge Road section includes the Middle Cambrian Chamberlain's Brook Formation, Manuels River Formation and MacLean Brook Group.

3.a.2. Brigus Formation at Red Bridge Road

The lowest Brigus Formation at Red Bridge Road is 25 cm of neomorphic, pink lime mudstone with planar cyanobacterial mats, oncoids and wave-oriented *Coleoloides typicalis* tubes in the easternmost quarry. As elsewhere in Avalonia, such shallow-water facies commonly lack trilobites (e.g. Landing & Westrop, 2004). The lower 10.75 m of the Brigus in the easternmost quarry consists dominantly of red brown with purple and green siliciclastic mudstone with trace fossils but no body fossils. The lack of trilobites in these lower mudstones may reflect continued shallowwater, oxic mudstone deposition known through the Avalonian terminal Ediacaran–Cambrian succession with low abundance of trilobites in the shallowest facies (e.g. Myrow & Landing, 1992;

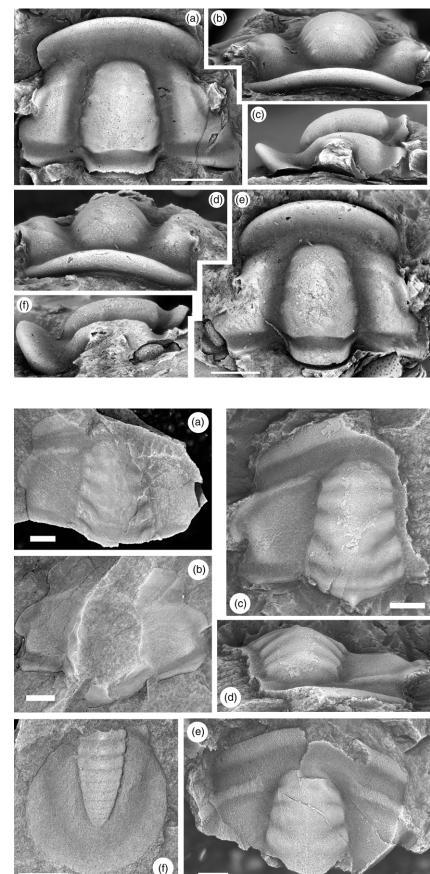


Figure 8. '*Parasolenopleura*' cf. '*P.*' ouangondiana (Hartt in Dawson, 1868), Braintree Member, Chamberlain's Brook Formation, Red Bridge Road quarry, Kelligrews, Newfoundland, collection RBCB-38. Scale bars = 2 mm. (a-c) cranidium, NBMG 23036, dorsal, anterior and lateral views, x10. (d-f) cranidium, NBMG 23037, anterior, dorsal, and lateral views, x9.5. (See Supplementary Appendix 2 for Systematic Palaeontology)

Figure 9. *Myopsostrenua* cf. *M. sabulosa* Rushton (1966), Jigging Cove Member, Brigus Formation, Smith Point, western Trinity Bay, Newfoundland, collection SPBr-24 (a, b) and St Mary's Bay, Newfoundland, collection ReBr-61.7 (c-e). Scale bars = 2 mm. (a) cranidium, NBMG 23031, dorsal view, x3.75. (b) cranidium, NBMG 23032, dorsal view, x3.5. (c, d) cranidium, NBMG 23038, dorsal view, x6. (e) cranidium, NBMG 23039, dorsal view, x5. *'Mallagnostus'* cf. *'M.' llarenai* (Richter & Richter, 1941) Jigging Cove Member, Brigus Formation, Smith Point, western Trinity Bay, Newfoundland, collection SPBr-40.95. (f) pygidium, NBMG 23033, dorsal view, x9. (See Supplementary Appendix 2 for Systematic Palaeontology)

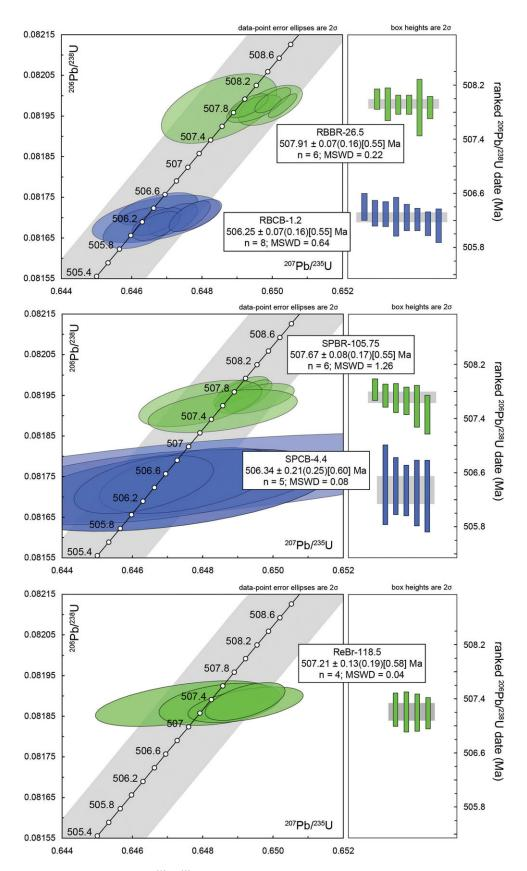


Figure 10. (Colour online) Concordia diagrams and ranked ²⁰⁶Pb-²³⁸U age plots for zircons from tuffs of the Brigus Formation and lower Chamberlain's Brook Formation. Zircon ages were measured by CA-ID-TIMS.

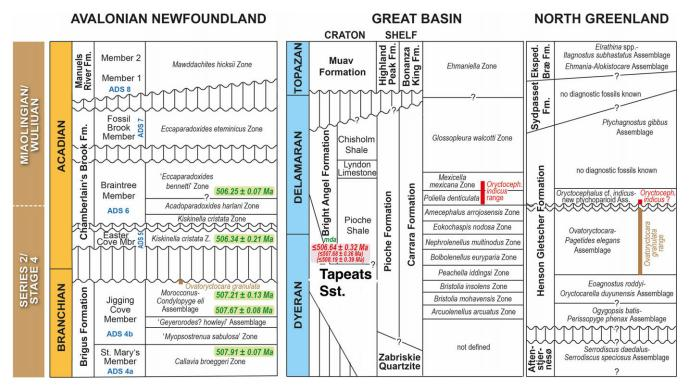


Figure 11. (Colour online) Intercontinental correlation of Lower–Middle Cambrian boundary interval (e.g. Geyer, 2019) from Avalonian Newfoundland (e.g. Landing *et al.* 2022; Landing *et al.* 2023; this report) to the Great Basin, SW Laurentia (e.g. Sundberg & McCollum, 2003; Webster, 2011; Karlstrom *et al.* 2018, 2020; Sundberg *et al.* 2020); and North Greenland, NE Laurentia (e.g. Geyer & Peel, 2011).

Landing & Westrop, 2004) and with dissolution of trilobite sclerites in non-calcareous mud. Trilobite fragments appear at 10.75 m. The 14.7–21 m interval in the second quarry features *Callavia broeggeri* Zone assemblages with a 4 cm thick K-bentonite (RBBR-26.5) at 26.5 m (Fig. 4). These assemblages include the eponymous species, *Serrodiscus 'bellimarginatus'* (Shaler & Foerste), *Strenuella strenua* (Billings; see Fig. 7 and Supplementary Appendix 2), *Triangulaspis vigilans* (Matthew) and *Hebediscus planus* (Hutchinson). These taxa enter the succession with appearance of red shales with bedded limestones and calcareous nodules and may reflect a somewhat deeper mudstone facies and non-dissolution of trilobite (including eodiscoid) sclerites in more calcareous muds.

The Brigus Formation above a massive limestone (18.45–19.5 m, trilobite sample at 19.0 m) is dominated by sparsely fossiliferous, light green to olive siliciclastic mudstone. Trilobite-bearing calcareous nodules with *C. broeggeri* cranidia occur in the lower 2.5 m of these green mudstones, with structureless (burrow-churned) mudstones characterizing the upper Brigus Formation and ranging up to an unconformity at 31.35 m with the Chamberlain's Brook Formation. These lithologies and presence of a *Callavia broeggeri* Zone assemblage indicate that the uppermost Brigus Formation at Red Bridge Road comprises only the St. Mary's Member (Ads 4a) on the Avalonian inner platform (Fig. 2).

At the nearby section at the Manuels River bridge (Landing & Westrop, 1998a, stop 2; Fig. 2, loc. MR), uppermost Brigus Formation mudstones feature a massive, phosphatized, intraclast pebble wackestone (15.5–16.0 m) bed (Dale, 1915, p. 380). This bed forms a pavement in the Manuels River at its first easterly bed. It is only 1.2 m below the unconformable base of the Chamberlain's Brook Formation (Ads 6), which is a manganiferous, stromatolitic, dolomitic green siltstone (Howell, 1925, bed 1). This conglomeratic

bed is the base of an erosionally thinned Jigging Cove Member (Ads 4b) and marks the Ads 4a–4b sequence boundary (Landing & Westrop, 1998a, p. 24).

These observations and correlations are thus taken as evidence that the Brigus Formation is truncated at Red Bridge Road under the Chamberlain's Brook Formation because the Jigging Cove Member (Ads 4b) is absent. As a result, the 4 cm tuff (sample RBBR-26.5; Fig. 4) intercalated 3 m above the highest *Callavia. broeggeri* Zone fossils is assigned tentatively to that zone due to the absence of the Jigging Cove Member, and as the St. Mary's Member does not extend above the *C. broeggeri* Zone in SE Newfoundland (discussed below). The U-Pb depositional age for RBBR-26.5 is thus high in the upper Lower Cambrian (within Ads 4a), but is not uppermost Lower Cambrian (Fig. 2).

3.a.3. Chamberlain's Brook Formation at Red Bridge Road

The base of the Chamberlain's Brook Formation at 31.35 m in the Red Bridge Road section is at the east end of the second quarry and lies within green siliciclastic mudstone. An unconformable base of the Chamberlain's Brook on the Brigus Formation is marked by the appearance of manganiferous carbonate nodules and manganese-impregnated LLH (laterally linked hemispheroid) mats 65 cm higher in the section. As noted by Howell (1925) at Manuels River, the lower Chamberlain's Brook is poorly fossiliferous, and body fossils are limited to inarticulate brachiopods and paradoxidid fragments that he and Fletcher (2006, p. 74) brought to *Eccaparadoxides bennetti*. Diverse trilobites occur higher in the Fossil Brook Member (Ads 7) that forms the uppermost Chamberlain's Brook at the eastern end of the third quarry and comprise the *Eccaparadoxides eteminicus* Zone assemblage (Landing & Westrop, 1998a, p. 20; Kim *et al.* 2002).

Two important beds occur in the burrow-homogenized, green siliciclastic mudstone with scattered manganiferous and calcareous nodules that forms most of the Chamberlain's Brook Formation on Red Bridge Road. The first is a 5 cm thick tuff 1.2 m above the base of the formation (sample RBCB-1.2). The second is a 25 cm thick trilobite packstone bed 38 m above the base of the Chamberlain's Brook. This packstone forms the base of the third quarry west of the Precambrian-Brigus contact and yielded a small trilobite assemblage with 'Parasolenopleura' cf. 'P.' ouangondiana (Hartt in Dawson; Fig. 8, Supplementary Appendix 2). The species supplies limited biostratigraphic control other than it resembles topotype P. ouangondiana from the younger Fossil Brook Member (Ads 7) in New Brunswick (e.g. Fletcher, 2005) and is similar to 'P.' gregaria (Billings) in the Braintree Member (Ads 6). As noted above, this interval is a senior synonym of Fletcher's (2006) 'Big Gully Member' of the Chamberlain's Brook in SE Newfoundland (Landing & Westrop, 1998b). The lowest beds of the Chamberlain's Brook at Red Bridge Road are therefore assigned to the Braintree Member (Ads 6) and probably lie well below the fossiliferous Fossil Brook Member (Ads 7) at the top of the Chamberlain's Brook (Landing & Westrop, 1998a, p. 20; Fig. 2).

3.a.4. Sub-Chamberlain's Brook unconformity at Red Bridge Road Additional data refine the bio- and lithostratigraphic correlation of the K-bentonite in the lowest Chamberlain's Brook Formation at Red Bridge Road, specifically the absence of highly manganiferous, purple to bright red and green striped mudstones of the lowest Middle Cambrian Easter Cove Member (Ads 5; Figs. 2, 5, 6), which occurs further west and SW along the Placentia-Bonavista and St. Mary's-East Trinity axes (Landing, 1996; Fletcher, 2006; Landing et al. 2022; Landing et al. 2023). Furthermore, the oldest trilobites from the lowest Chamberlain's Brook Formation at the nearby Manuels River section (Fig. 1, locality MB) were referred to the traditional Eccaparadoxides bennetti Zone by Howell (1925). This conclusion was reaffirmed by Fletcher (2006, p. 74) who reported E. bennetti and Agraulos affinis in the lowest Chamberlain's Brook at Manuels River and in sections along southern Trinity and Conception bays (e.g. also Hutchinson, 1962, section 3, bed 39; section 10, bed 71). Fletcher (2006) followed Landing (1996) and Landing and Westrop (1998a, 1998b) in concluding that the lower Chamberlain's Brook, or 'unnamed member' of Landing (1996; Landing & Westrop, 1998a, 1998b), and Easter Cove Member of Fletcher (2006) are present in St. Mary's and western Trinity bays but absent in Conception Bay.

The available data suggest that a U-Pb zircon date on the RBCB-1.2 tuff of the lowest Chamberlain's Brook Formation at Red Bridge Road is not earliest Middle Cambrian. The age is an upper bracket on the composite Ads 4a–6 hiatus. The best interpretation of this age is based in part on absence of the lithologically distinctive Easter Cove Member that ranges into the *Acadoparadoxides harlani* Zone of the basal Chamberlain's Brook (see Fletcher *et al.* 2005; Fletcher, 2006; Figs. 2, 3, 6). In addition, the presence of an unillustrated lower *Eccaparadoxides bennetti* Zone assemblage in the lowest Chamberlain's Brook at the nearby Manuels River section (Howell 1925; Fletcher 2006) suggests that the best correlation of the RBCB-1.2 tuff is into the *E. bennetti* Zone.

3.b. Branch and Redland coves

3.b.1 Location and stratigraphy

Branch and Redland coves lie on the west side of St. Mary's Bay at the southern point of the SE Avalon Peninsula (Fig. 1, loc. Bn and Re). Landing and Westrop (1998b) described and figured a section exposed in sea cliffs on the north side of Branch Cove, two kilometres east of Branch Village (Figs. 1, 6; Supplementary Appendix 1, loc. Bn) The section extends for about a kilometre along the coast and includes the upper Jigging Cove Member (top Ads 4b) of the Brigus Formation, unconformably overlain by the East Cove Member of the Chamberlain's Brook Formation (base Ads 5).

The strata of the upper Jigging Cove Member are assigned to the uppermost Lower Cambrian upper *Morocconus-Condylopyge eli* Assemblage, following the report of Fletcher (2006) on his 'bed' 6 and our own collections in the same interval. Important for global correlation, Fletcher (2006) reports rare *Oryctocara granulata* specimens (two pygidia, one cranidium) in his 'layer H' of 'bed 6' within 1 m of the unconformity with the overlying lower Easter Cove Member (Ads 5) of the Chamberlain's Brook Formation, with an Avalonian lowest Middle Cambrian *Kiskinella cristata* Zone fauna (Fig. 6). These litho- and biostratigraphic controls suggest that the hiatus between uppermost Lower Cambrian (Brigus Formation) and lowermost Middle Cambrian (Chamberlain's Brook Formation) strata is at a minimum in this section.

Although zircons were not recovered from tuffs sampled at Branch Cove, these strata can be matched in detail with those of nearby Redland Cove (Fig. 6; see Westrop & Landing, 2011, Appendix 4 for a detailed log). The Redland Cove section lies on the east side of Redland Point, between Point Lance village and the ecological reserve at Cape St. Mary's. The Brigus Formation is exposed from the tip of Redland Point to the shore, with manganese-nodule-bearing green mudstones of the lowermost Chamberlain's Brook Formation exposed to the east at the end of the highest shore cliffs. At Redland Cove, a tuff (ReBr-118.5) occurs in the uppermost Jigging Cove Member, six metres below the unconformity (Fig. 6), at a horizon correlative to upper layer 'H' of Fletcher (2006) at Branch Cove. The depositional age of this tuff (c. 507.21 Ma) thus constrains the highest Lower Cambrian strata (i.e. Ads 4b) in SE Newfoundland.

3.c. Smith point

3.c.1. Location and stratigraphy

The Smith Point succession on the north shore of Smith Sound is one of the earliest documented and most famous Cambrian outcrops in SE Newfoundland (e.g. Matthew, 1899; Walcott, 1900; Fig. 1, loc. SP). This weakly metamorphosed inner platform sequence overlies Random Formation quartzites further east along Smith Sound at Clifton village (Fig. 2). The gently west-dipping section (Fig. 5) is measured from just east of the wharf at Smith Point hamlet (Landing & Benus, 1988; Landing & Westrop, 1998a; Landing *et al.* 2017). The Ads 3–4a unconformity and base of the Brigus shows 15 m of relief on the top of the sub-trilobitic Bonavista Group (top of Fosters Point Formation). The lowest trilobite-bearing, 1.3 m thick limestone bed of the Brigus Formation crops out under the wharf (Fig. 5).

Poorly preserved trilobites (*Callavia*, *Strenuella strenua*; collection SPBr-0.6) at the base of the St. Mary's Member of the Brigus Formation (i.e. Ads 4a) are assigned to the *Callavia broeggeri* Zone, but the rest of the member is barren. A 60 cm thick green, glauconitic calcareous sandstone with limestone and phosphatic pebbles is the base of the Jigging Cove Member of the Brigus Formation and forms the Ads 4a–4b boundary (Landing & Westrop, 1998a). Poorly preserved cranidia of *Myopsostrenua* cf. *M. sabulosa* (Rushton) appear immediately above the sandstone

(Landing & Westrop, 1998a), and '*Mallagnostus*' cf. '*M.' llarenai* (Richter & Richter) occurs at 40.45 m (Figs. 5, 9; Supplementary Appendix 2). Related species occur in Fletcher's (2006) *Strenuella sabulosa* Zone, which characterizes the base of the Jigging Cove Member in his southern Brigus sections (see section 3.1.3).

The Smith Point succession is comparable to the Branch Cove and Redland Cove sections (discussed below; Fig. 6) in recording the Brigus–Chamberlain's Brook unconformity. A tuff almost at the top of the Jigging Cove Member of the upper Brigus Formation (SPBr-105.75; c. 507.67 Ma; Supplementary Appendix 1) and a tuff in the lower Easter Cove Member (SPCB-4.4, c. 506.34 Ma) provide precise U-Pb zircon dates. These dates are particularly significant as they bracket the traditional Avalonian Lower–Middle Cambrian boundary and the epeirogenic activity that led to definition of the Ads 4b–5 unconformity specifically in west Trinity Bay (see section 5.c.2).

The SPBr-105.75 tuff admittedly has limited biostratigraphic control but is regarded as upper Lower Cambrian. It occurs in unfossiliferous strata of the Jigging Cove Member well above the upper Lower Cambrian *Myopsostrenua* cf. *M. sabulosa* fauna at the base of the Jigging Cove Member in the Smith Point succession (Fig. 3). Its age may range as high as *the Morocconus-Condylopyge eli* Assemblage, which is possible as the Smith Point and Branch and Redland cove sections have a comparable epeirogenic and depositional history as they lie close to the axis of the St. Mary's–west Trinity depocentre (Fig. 2).

The overlying manganiferous, purple and bright red mudstones at the top of the section unconformably overlying the Jigging Cove Member (Ads 4b) are assigned to the lowest Middle Cambrian Easter Cove Member of the Chamberlain's Brook Formation (Ads 5, see section 4.a.3). Tuff sample SPCB-4.4 is only 4.4 m above the base of the unfossiliferous Easter Cove Member. Its location in the Easter Cove Member means the tuff and its depositional age can be assigned to the Kiskinella cristata Zone of the lowest Chamberlain's Brook and Easter Cove Member as at Branch and Redland coves further south on the St. Mary's-west Trinity depocentre (Figs. 1, 2, 6). This correlation is consistent with Fletcher's (2006, p. 64) comment that the lowest Chamberlain's Brook strata in western Trinity Bay (e.g. McCartney, 1967) have large specimens of Acadoparadoxides harlani, which appears within the K. cristata Zone. This depositional age provides a geochronological bracket on the lowest Chamberlain's Brook at Smith Point and elsewhere where the Easter Cove Member and its correlatives occur from North American to British Avalonia (i.e. Ads 5, see Landing et al. 2023).

4. U-Pb zircon geochronology of SE Newfoundland tuffs

4.a. Analytical methods

Abundant populations of relatively small (c. $100-200 \ \mu m$ in long dimension), equant to elongate prismatic zircon crystals (Supplementary Fig. 1) were separated from bulk bentonite samples with an ultrasonic clay separator (Hoke *et al.* 2014), followed by conventional density and magnetic methods. The entire zircon separate was placed in a muffle furnace at 900° C for 60 hours in quartz beakers to anneal minor radiation damage. Annealing enhances cathodoluminescence (CL) emission (Nasdala *et al.* 2002) and prepares the crystals for subsequent chemical abrasion (Mattinson, 2005). Following annealing, individual sharply faceted, high aspect ratio grains with axial melt inclusions indicative of rapid subvolcanic growth were hand-picked for isotopic analysis.

U-Pb geochronology methods for chemical abrasion isotope dilution thermal ionization mass spectrometry (CA-IDTIMS) follow those published by Macdonald et al. (2018). Zircon crystals are subjected to a modified version of the chemical abrasion method of Mattinson (2005), whereby single crystals are individually abraded in a single step with concentrated HF at 190° C for 12 hours. The remaining residual crystals were thoroughly rinsed before spiking with the ET2535 tracer, with complete dissolution at 220° C for 48 hours, followed by ion chromatographic purification of U and Pb and isotope ratio analysis by thermal ionization mass spectrometry. U-Pb dates and uncertainties for each analysis were calculated using the algorithms of Schmitz & Schoene (2007) and the U decay constants of Jaffey et al. (1971; Supplementary Table 1). Uncertainties are based upon non-systematic analytical errors, including counting statistics, instrumental fractionation, tracer subtraction and blank subtraction. These error estimates should be considered when comparing our ²⁰⁶Pb/²³⁸U dates with those from other laboratories that used tracer solutions calibrated against the EARTHTIME gravimetric standards. When comparing our dates with those derived from other decay schemes (e.g. ⁴⁰Ar/³⁹Ar, ¹⁸⁷Re-¹⁸⁷Os), the uncertainties in tracer calibration (0.03%; Condon et al. 2015; McLean et al. 2015) and U decay constants (0.108%; Jaffey et al. 1971) should be added to the internal error in quadrature. Quoted errors for calculated weighted means are thus of the form $\pm X(Y)[Z]$, where X is solely analytical uncertainty; Y is the combined analytical and tracer uncertainty; and Z is the combined analytical, tracer and ²³⁸U decay constant uncertainty.

4.b. Results

4.b.1 sample RBBR-26.5

The heavy mineral separate for sample RBBR-26.5 from the St. Mary's Member of the Brigus Formation at Red Bridge Road contains a dominant subpopulation of sharply facetted, equant to elongate prismatic crystals and subordinate subrounded crystals indicative of post-depositional reworking and holoclastic contamination (Supplementary Fig. 1). A total of eleven grains were selected for CA-IDTIMS analysis on the basis of sharply faceted morphology and high aspect. Five of these grains yielded a range in dates from 552 to 528 Ma and are interpreted as reworked detrital material. Six crystals that were distinguished by the presence of melt inclusions all produced concordant and equivalent isotope ratios, with a weighted mean $^{206}\mbox{Pb}/^{238}\mbox{U}$ date of 507.91 \pm 0.07 (0.16) [0.55] Ma (2s; MSWD = 0.22). Given the reproducibility of these zircon crystals with morphologies and melt inclusions typical of rapid growth in the subvolcanic magma system, this date may be interpreted as closely approximating the volcanic eruption and depositional age in the late Early Cambrian (Fig. 10; Supplementary Table 1).

4.b.2. Sample RBCB-1.2

Sample *RBCB-1.2* from the Chamberlain's Brook Formation at Red Bridge Road produced a mineral separate dominated by sharply faceted morphologies, high aspect and the presence of melt inclusions (Supplementary Fig. 1). Eight single grains analysed by CA-IDTIMS produced concordant and equivalent isotope ratios, with a weighted mean $^{206}Pb/^{238}U$ date of $506.25 \pm 0.07 (0.16) [0.55]$ Ma (2s; MSWD = 0.64). Given the reproducibility of these zircon crystals with morphologies typical of rapid growth in the subvolcanic magma system, this date (Fig. 10; Supplementary Table 1) may also be interpreted as closely approximating the

volcanic eruption and depositional age in the early Middle Cambrian.

4.b.3. Sample SPBr-105.75

A total of nine zircon grains from sample SPBr-105.75 from the Jigging Cove Member of the Brigus Formation in the Smith Point succession were selected for CA-IDTIMS analysis from a mineral separate dominated by prismatic apatite with subordinate sharply faceted zircon crystals (Supplementary Fig. 1). Three of these grains yielded a range in dates from 530.3 to 528.9 Ma and are interpreted as reworked detrital material. Six crystals that were distinguished by a more equant habit and the presence of abundant melt and mineral inclusions all produced concordant and equivalent isotope ratios, with a weighted mean ²⁰⁶Pb/²³⁸U date of 507.67 \pm 0.08 (0.17) [0.55] Ma (2s; MSWD = 1.26) (Supplementary Table 1). Given the reproducibility of these zircon crystals with morphologies and melt inclusions typical of rapid growth in the subvolcanic magma system, this date may be interpreted as closely approximating the volcanic eruption and depositional age in the latest Early Cambrian (Figs. 5, 10).

4.b.4. Sample SPCB-4.4

The mineral separate from sample SPCB-4.4 from the Easter Cove Member of the lowermost Chamberlain's Brook Formation in the Smith Point succession (Fig. 5) yielded a minor amount of small, colourless, prismatic, equant zircon crystals. Of eight crystals prepared for chemical abrasion, two did not yield enough radiogenic Pb and U to produce reliable results, and a third grain yielded a Terreneuvian date attributed to inheritance. The remaining five crystals produced concordant and equivalent isotope ratios, with a weighted mean 206Pb/238U date of 506.34 ± 0.21 (0.25) [0.60] Ma (2s; MSWD = 0.08). Although the small size and low U content of these zircons produced less precise analyses (Supplementary Fig. 1; Supplementary Table 1), the resulting interpreted eruption and depositional age is slightly older than that of sample RBCB-1.2, consistent with its lower stratigraphic position within the lowest Easter Cove Member of the Chamberlain's Brook Formation (Figs. 5, 10).

4.b.5. Sample ReBr-118.5

Only a few dozen small, prismatic, slightly elongate zircon grains were obtained from a very barite-rich mineral separate from sample ReBr-118.5 of the uppermost Jigging Cove Member of the upper Brigus Formation in Redland Cove (Fig. 6, Supplementary Fig. 1). Of seven crystals selected for chemical abrasion, one was completely dissolved and two other grains yielded latest Ediacaran or Terreneuvian dates. The remaining four crystals produced concordant and equivalent isotope ratios, with a weighted mean $^{206}Pb/^{238}U$ date of 507.21 ± 0.13 (0.19) [0.58] Ma (2s; MSWD = 0.04). This is the litho- and biostratigraphically highest dated horizon of the Brigus Formation and produced the youngest interpreted Early Cambrian eruption and depositional age (Figs. 6, 10; Supplementary Table 1).

5. Discussion

5.a. Radioisotopic insights into Avalonian Lower Cambrian trilobite zonal durations

The oldest identifiable British Avalonian trilobites are known in the Comley area in the English Midlands (see review in Rushton, 1974). Here, the Green *Callavia* Sandstone (traditionally termed Ac₁; e.g. Raw, 1936, p. 238) is the top of the Lower Comley Sandstones. This very thin sandstone has Callavia callavei (Lapworth) and Hebediscus 'attleborensis' (Shaler & Foerste) (which was restricted to the types from Massachusetts by Westrop & Landing, 2011). A tuff in the upper Green Callavia Sandstone is dated at 514.45 ± 0.36 Ma (Williams et al. 2013). Detailed correlation with SE Newfoundland is hindered because C. callavei is even more poorly known than *C. broeggeri*. More recent studies have referred the former to a different genus, Callavonia Lieberman (Lieberman, 2001) or have treated the latter as the senior synonym of C. callavei (Fletcher & Theokritoff, 2008). The most comprehensive treatment of C. callavei is Raw's (1936), but until his specimens are restudied, synonymy with C. broeggeri is, in our view, premature. As the Green Callavia Sandstone and St. Mary's Member have the oldest unequivocal records of Callavia sensu lato (see Lieberman, 2001, for an alternative classification), it is likely that these units are at least partly correlative.

Overlying strata at Comley are the Lower Comley Limestones which include a thin 'Red Callavia Sandstone' (0.75 m, Ac₂) overlain by a metre of limestone (c. 1.0 m). The latter interval includes four beds (Ac3-5 and Ad) with distinctive fossil assemblages that form an exceptionally condensed interval with unconformities between each bed (Landing, 1996). The Red Callavia Sandstone with C. callavei (e.g. Raw, 1936) may also be partly correlative with the St. Mary's Member in SE Newfoundland. Rushton (2011, Fig. 12; Harvey et al. 2011) assigned the overlying limestone units (Ac3 and Ac4) to Fletcher's (2006) Strenuella sabulosa Zone (see Myopsostrenua cf. sabulosa Zone, Fig. 5 and Supplementary Appendix 2 for a review of Myopsostrenua) and Geyerorodes (formerly Orodes) Zone, presumably because they lie above the Callavia-bearing interval. Bed Ac₅ the Lapworthella Limestone at the top of the Comley Limestones, lacks biostratigraphically diagnostic fossils. Ac₅ may be uppermost Lower Cambrian or lower Middle Cambrian (Rushton, 1974), with Harvey et al. (2011, Fig. 2) arbitrarily showing it straddling the Lower-Middle Cambrian boundary.

Although Callavia has been reported from Ac₃ as C. (Cobboldus) cobboldi Raw, the holotype (Raw, 1936, pl. 20, Fig. 1a-c) is so poorly preserved that Raw (1936, p. 264) noted that it is 'too imperfect for satisfactory comparisons with other forms'. It does not offer a basis for biostratigraphic correlation, with the species treated as a synonym of Nevadella cartlandi Raw (in Walcott, 1910) by Lieberman (2001). Fletcher and Theokritoff (2008) referred some specimens from the Strenuella Limestone (Ac₄) to Strenuella strenua (Billings), but this species can be identified with confidence only in the Brigus Formation of SE Newfoundland (see Supplementary Appendix 2). Serrodiscus bellimarginatus (Shaler & Foerste) is reported from Ac₃ but, as revised by Westrop and Landing (2011), this species is also problematic, with variation in spinose axial nodes on the pygidium that might be intra-specific but could record a plexus of pseudocryptic species similar to Eodiscus (see Westrop et al. 2018). In short, unresolved taxonomic issues limit the accuracy of correlation. If successions with unequivocal Callavia species are equated, then the St. Mary's Member is broadly correlative with the Green and Red Callavia sandstones, with much of the Comley Limestone recording a post-Callavia interval. The correlation of Ac₃ is equivocal and depends on the interpretation of S. 'bellimarginatus'. It could correlate with the C. broeggeri Zone, but it could be younger because the species occurs with Myopsostrenua sabulosa in the Purley Shale in the Nuneaton district (Rushton, 1966, p. 5).

Trilobite-based correlations and the new U-Pb dates mean the c. 507.9 Ma age on what is probably the upper Callavia broeggeri Zone at Red Bridge Road is likely no younger than the Comley Ac_2 limestone. In addition, the c. 507.7 Ma age on the Jigging Cove would be younger than the Myopsostrena sabulosa Zone. The c. 514.5 Ma date on the Green Callavia Sandstone means the traditional Callavia Zone has an extraordinary duration of at least c. 6.78 Ma as the Red Bridge Road tuff is from the top of this interval. However, the potential range of Callavia in Avalonian Britain could extend below the Green Callavia Sandstone. Further east in the English Midlands at Nuneaton, Williams et al. (2013) determined a 517.2 \pm 0.2 Ma zircon age on the lower Purley Shales Formation in association with Callavia sp. fragments. The sequence stratigraphy of the Nuneaton succession provides a better basis for correlation than trilobite fragments (Williams et al. 2013, Fig. 4) that cannot be identified with confidence. A sequence stratigraphic analysis shows the underlying sub-trilobitic Home Farm Limestone with vertically arranged, in situ Coleoloides is not only correlative biostratigraphically and by carbon isotope stratigraphy but is even lithologically comparable with the Fosters Point Formation (Ads 3) in SE Newfoundland (e.g. Landing et al. 2022; Figs. 2, 5). Both the Home Farm and Fosters Point are correlative with the ca. 519-520 Ma interval in Siberia with the onset of the IV ¹³C excursion and within the range of the oldest Siberian trilobites (Brasier et al. 1992; Landing, 1996; Landing & Kouchinsky, 2016; Landing et al. 2020, 2022). This means the non-sequence with the Home Farm Member and overlying thin Woodlands Member sandstones (e.g. Williams et al. 2013, Fig. 1) is the Ads 3-4a boundary and that the lower Purley is correlative with the lower Brigus Formation.

With the c. 507.9 Ma date on Red Bridge Road sample RBBR-26.5 and the c. 517.2 Ma date at Nuneaton, the *Callavia/Callavia broeggeri* Zone is thus extraordinarily long by comparison with other metazoan-based biozones. It has a longer duration than even the entire Upper Cambrian (i.e. Cothren *et al.* 2022). Alternatively, this long duration could hint at potential problems in the correlation and dating of the base of the zone in Avalonian Britain. In either case, further study and differentiation of this late Series 2 chronostratigraphy is warranted.

5.b. Lower–Middle Cambrian boundary interval and evaluation of Miaolingian series

5.b.1. Radioisotopic calibration of Lower–Middle Cambrian boundary interval

A precise and correctly evaluated geochronology across the Lower– Middle Cambrian boundary interval brackets significant biotic and geological events. This interval is the twilight of the Cambrian Evolutionary Radiation as it includes the origination and diversification of the last high level and ecologically important metazoan groups – i.e. echinoderms and appearance of variety of colonial clades (e.g. Sprinkle, 1992; Landing *et al.* 2018). Profound changes in palaeoceanographic circulation and sea level are commonly said to be associated with the boundary interval (e.g. Nielsen & Schovsbo, 2015), although reinterpretation of Early–Middle Cambrian boundary sea-level changes does not indicate a eustatic regression (i.e. Hawke Bay event) as noted in many reports (Landing *et al.* 2023).

The International Commission on Stratigraphy (ICS) and International Union of Geological Scientists (IUGS) agreed to define the coterminous bases of the Miaolingian Series and Wuliuan Stage at the FAD (first appearance datum) of the trilobite Oryctocephalus indicus (Reed) in the Wuliu-Zengjiayan (W-Z) quarry in South China (Zhao et al. 2019). The global Miaolingian was a way to resolve the problems of locally defined and temporally distinct Lower-Middle Cambrian series boundaries defined in highly provincial faunal successions on each Cambrian palaeocontinent. The Miaolingian base has also been used as the base of a proposed Middle Cambrian subsystem (Landing et al. 2021; this report). The caveats to this ICS-accepted definition are that the series is defined at the FAD of O. Indicus, and secondly, this FAD is associated with, and possibly driven by, strong environmental change (section 5.b.4). This basal horizon is better designated as the 'lowest occurrence' (LO). A FAD is a phyletic origination event unlikely to be encountered in field work. In addition, reliance on the LO of a taxon for global correlation, as that of O. indicus, is compounded by collecting and taphonomic biases and local environmental features (as dysoxia) that preclude finding the earliest representatives of a taxon in any succession or using the LO for reliable chronostratigraphic correlations and definitions (e.g. Landing et al. 2013; Aubrey, 2015). The strong environmental changes associated with the LO of O. indicus should have prohibited its use as a global standard (see Cowie et al. 1986, for recommended procedures for ICS and IUGS in establishing chronostratigraphic standards).

By one interpretation, this boundary is a dramatic interval in trilobite successions with major changes synchronous between faunal provinces/realms, which would allow for easy correlation through the boundary interval (e.g. Babcock *et al.* 2017; Zhao *et al.* 2019). However, these syntheses have been challenged by studies that conclude the last occurrences of the redlichioid and olenelloid trilobites, and the earliest occurrences of paradoxidids are diachronous and overlap between several palaeocontinents in the Lower–Middle Cambrian boundary interval, which confounds interregional correlation (e.g. Geyer, 2019; Fletcher, 2003; Sundberg & McCollum, 2003; 2005; Sundberg *et al.* 2016, 2020).

Specifically, Sundberg et al. (2020) summarize work that shows the LO of Oryctocephalus indicus and base of their O. indicus Zone and the Miaolingian Series is two Laurentian trilobite zones above the highest olenellids in SW Laurentia and combined this biostratigraphy with a zircon maximum depositional age (MDA) of \leq 506.6 \pm 0.3 Ma on the highest olenellids in the Grand Canyon region (Karlstrom et al. 2020). Sundberg et al. (2020) thus conclude that the Miaolingian Series base is \leq 506.6 \pm 0.3 Ma and that the highest occurrence of East Gondwanan (i.e. South China) redlichioids is close to but higher than that of the highest Laurentian olenellids and assign a c. 506 Ma age to the highest redlichioids. These temporal markers are significantly younger than the aforementioned tuff date of 509.1 \pm 0.2 Ma just below the earliest local occurrences of paradoxidids and the interpreted Lower-Middle Cambrian boundary in British Avalonia (Harvey et al. 2011), although paradoxidids actually occur lower in the upper Lower Cambrian Marocconus-Cephalopyge eli Assemblage at Branch Cove, SE Newfoundland (Fletcher, 2006). The presumption in this analysis (Sundberg & McCollum, 2003) is that the LO of O. indicus is a precise, synchronous geochronologic marker between the SW US and South China.

5.b.2. Biostratigraphic correlations through Avalonian Lower–Middle Cambrian boundary interval

That the *Oryctocephalus indicus* LO is a precise marker for global correlation is testable by a presumed correlation of the Miaolongian Series' base into the Avalonian lower *Acadoparadoxides harlani* Zone (Geyer, 2005, 2019; Sundberg *et al.* 2016, 2020; Zhao *et al.*

2019). This intercontinental correlation, which is modified below, was based upon correlating the lowest Miaolingian into an interval above three key taxa known in SE Newfoundland. At Branch Cove, Fletcher (2006) reported Ovatoryctocara granulata, which appears below Oryctocephalus indicus at the GSSP, at the top of the Morocconus-Condylopyge eli Assemblage in the upper Jigging Cove Member (the senior synonym of the 'Branch Cove Member' of Fletcher, 2006; Figs. 6, 11). The unconformably overlying Kiskinella cristata Zone of the Easter Cove Member (lowest Chamberlain's Brook Formation, Ads 5; Figs. 6, 11) has Eoagnostus roddyi and Condylopyge eli, known from the traditional uppermost Lower Cambrian in Laurentia and Siberia, respectively. The K. cristata Zone corresponds to the range of K. cristata, with A. harlani appearing in the middle of the zone and overlapping the upper ranges of E. roddyi and C. eli in the upper Easter Cove Member (Fletcher, 2006) and persisting through the supra-Easter Cove unconformity into the Braintree Member. Consequently, a proposed correlation of the lower Miaolingian should include the A. harlani and upper K. cristata zones.

These correlations must be qualified. They are based on a simplistic presence-absence approach to biostratigraphy. Thus, *Ovatoryctocara granulata* at Branch Cove has limited significance for interregional correlation. Its three known sclerites (Fletcher, 2003) presumably came from a calcareous nodule horizon at the top of the Jigging Cove Member (Fletcher, 2006, Fig. 15). Thus, its reported 'range' (one horizon) is a taphonomic artefact with subsequent work not recording the nodules or additional *O. granulata* specimens over three field seasons (by EL, EL with GG, El with SRW) and during a 1997 visit by the Cambrian Subcommission (Landing & Westrop, 1998b, pp. 42–44).

The known range of fossil taxa underestimates their true stratigraphic longevities (e.g. Marshall, 2006). For purposes of discussion, the 'typical' upper Lower Cambrian Eoagnostus roddyi has a 22 m range (including its appearance below the Jigging Cove-Easter Cove member unconformity) at Branch Cove where it has three reported fossil horizons. (Fletcher, 2006, pp. 57, 65). At 50% and 95% levels of confidence (e.g. Marshall, 1990), respectively, the confidence interval (CI) of its upper stratigraphic range is 9 m higher in the upper *Kiskinella cristata* Zone of the lower Braintree Member and 74 m higher in the lower Eccaparadoxides bennetti Zone. The 74 m upper CI brings the traditional Avalonian Middle Cambrian E. bennetti Zone, surprisingly, into correlation with the upper Lower Cambrian of Laurentia and Siberia and below the Miaolingian following Sundberg et al.'s (2016, 2020) correlation procedures. A modest upper CI for Condylopyge eli (eight horizons, 49 m known range; Fletcher, 2006) at a 95% level of confidence is c. 26 m, which is in the middle Acadoparadoxides harlani Zone of the Braintree Member ('Wester Cove Member' of Fletcher, 2006).

The Ovatoryctocara granulata spot sample (Fletcher, 2006; in 'layer H' at Branch Cove, Fig. 6) contributes nothing to an evaluation of CIs. But, the CIs of *E. roddyi* and *C. eli* bracket the Miaolingian base in the upper *K. cristata*–lower *E. bennetti* zonal interval. There is no method to rule out the higher correlation as severe provincial differences in biotas only allow tentative correlations of the upper *E. bennetti* Zone (upper Ads 6), with a more robust correlation of the higher *E. eteminicus* Zone (Ads 7) into Iberian and Baltic middle Middle Cambrian successions (Kim *et al.* 2002; Fletcher, 2006; Landing *et al.* 2023).

In the context of this qualified biostratigraphy, the U-Pb zircon geochronology in this report clearly bears upon the current conundrum: does the chronostratigraphy of this Lower–Middle Cambrian boundary interval in SE Newfoundland support the inference from SW Laurentia for a base of the Miaolingian Series $\leq 506.6\pm0.03$ Ma, or the c. 509.1 \pm 0.2 Ma constraint from British Avalonia

5.b.3. Miaolingian basal date of c. 506.3 Ma

It is now apparent that in SE Newfoundland, younger U-Pb zircon depositional ages bracket the Lower-Middle Cambrian boundary interval (Fig. 10). Our 507.91 \pm 0.08 Ma tuff is significantly below the boundary and just above the highest occurrence of Callavia broeggeri in the lower Brigus Formation (Fig. 3). In addition, two tuffs dated at 507.67 \pm 0.08 Ma and 507.21 \pm 0.13 Ma in overlying upper Brigus Formation strata bracket a reported occurrence of the latest Early Cambrian Ovatoryctocara granulata (Figs. 5, 6), although Fletcher's (2006) report of this species has not been later confirmed (discussed above). Above the regional, composite unconformities that bracket the Easter Cove and Braintree members of the Chamberlain's Brook Formation (Figs. 2-6), two tuffs with depositional ages of 506.34 \pm 0.21 and 506.25 ± 0.07 Ma in the Kiskinella cristata and Eccaparadoxides bennetti Zones bracket the Acadoparadoxides harlani Zone. The U-Pb dates of this report thus do show that an Oryctocephalus indicus LO/Zone age at the W-Z quarry, if correlated into the lowest A. harlani Zone (Sundberg et al. 2016, 2020; Geyer, 2019; Zhao *et al.* 2019), must be younger than 507.2 ± 0.1 Ma and may be even more closely bracketed to 506.3 ± 0.1 Ma (based upon Monte Carlo sampling of the two bracketing ages). This bracket is remarkably consistent with the recently published maximum depositional age constraint of \leq 506.6 ± 0.3 Ma for the base of the Miaolingian as locally proposed in southwestern Laurentia (Grand Canyon area) (see sections 5.b.3. and 5.b.4.).

Given the suggested geochronologic agreement between the results from SE Newfoundland and SW Laurentia, the basal Miaolingian Series age estimate of 509.1 ± 0.2 Ma (Zhao *et al.* 2019; Cohen *et al.* 2013) based upon the U-Pb zircon geochronology of the 'Comley ub' tuff bed in Nuneaton, England (Harvey *et al.* 2011) requires some reconsideration. Harvey *et al.*'s (2011) 'Comley ub' tuff bed lies right above the erosional Ads 4b–6 sequence boundary on the Avalonian uppermost Lower Cambrian or lowest Middle Cambrian *Lapworthella* Limestone (unit 'ad'), and immediately under the lower Middle Cambrian Quarry Ridge Grits (Landing, 1996; Rees *et al.* 2014; Landing *et al.* 2022; Landing *et al.* 2023; see Rushton, 1972, Fig. 12, on basal unconformity of Quarry Ridge Grits).

It is well known that the boundary interval is highly condensed at Comley, with significant disconformities and unconformities separating the constituent beds of the underlying Lower Comley Limestones. One possibility is that of an unrecognized hiatus at the base or top of the 'Comley ub' bentonite, separating it temporally from the Quarry Ridge Grits and their very poorly preserved Middle Cambrian fossil assemblages. A second possibility is that the protoliths to the altered bentonite, which is described as discontinuous and of variable thickness, are older reworked rip-up clasts that cap the basal transgressive conglomerates of the Quarry Ridge Grits. A third possibility is that the zircons in the 'Comley ub' bed are epiclastic volcanic zircons from an older tuff that were redeposited in younger sediments. Thin tuffs are common in the Avalonian uppermost Lower and Middle Cambrian (e.g. Supplementary Appendix 1), and it follows that reworking and redeposition of relatively juvenile epiclastic zircons in this epeirogenically active microcontinent may be common (e.g. Landing et al. 2022; Landing, Westrop & Geyer, 2023). In all three cases, the 'Comley ub' date of 509.10 ± 0.22 Ma would

1807

be interpreted as a maximum depositional age, removing any conflict with but not corroborating the younger base of the Miaolingian as interpreted in SW Laurentia and correlated with uncertainty into SE Newfoundland.

A number of reports (Harvey et al. 2011; Sundberg et al. 2016; Geyer, 2019; Zhao et al. 2019) presume the Comley ub' age comes from the Acadoparadoxides harlani Zone. However, the age is likely even higher in the lower Middle Cambrian - perhaps above the A. harlani Zone, with Landing (1996) correlating the unit into Ads 6. The lowest paradoxidid in Harvey et al.'s (2011) section was described as Paradoxides groomi (Lapworth) from poorly preserved, large fragments in a conglomerate (Fletcher, 2006, p. 65) with 'characters [....] very imperfect' (Lake, 1935, p. 209). Harvey et al. (2011) accepted Fletcher's (2006, p. 65) synonymy of P. groomi with A. harlani, though this synonymy is a remark without discussion by Fletcher (2006), The specimens identified as 'P. groomi' by Lake (1935) are inadequate to characterize a species. Indeed, P. groomi was not part of later discussions of A. harlani (i.e. Fletcher et al. 2005; Fletcher & Theokritoff, 2008), and some of Lake's (1935) figured specimens certainly cannot be assigned to A. harlani. We regard P. groomi as a nomen dubium and base a more defensible correlation of Harvey et al.'s (2011) ash by recognizing the Ads 4b-6 boundary under the Quarry Ridge Grits (Landing, 1996; Landing et al. 2022; Landing et al. 2023). This means a tuff with unreworked zircons in the Quarry Ridge Grits should be more similar in age to the c. 506.25 ash from the Eccaparadoxides benneti zonal interval at Red Bridge Road (Figs. 3, 11).

5.b.4. Evaluating diachrony of basal Miaolingian correlation: lithofacies and palaeoenvironmental changes

Unanswered conceptual and practical problems are associated with the Miaolingian that question its utility as a global chronostratigraphic and correlation standard. In particular, the base of the Miaolingian Series at the Global Stratotype Section and Point (GSSP) in South China is defined at the 'first appearance datum' (FAD) of Oryctocephalus indicus (Zhao et al. 2019, pp. 168, 173; discussed in 5.b.1 as a Lowest Occurrence). However, the GSSP level is further described (Zhao et al. 2019, pp. 168, 173, 177) as linked to significant environmental changes including 'peak negative values' in δ^{13} C (and thus dysoxia) and a 'major eustatic transgression' in South China. These environmental changes are accompanied by abrupt biotic changes shown by trilobites and agnostids (17 species disappear, 9 persist, 7 LOs) and acritarchs (5 species disappear, 9 persist, 18 LOs) at the O. indicus LO. The significance of these environmental and ecological changes versus evolutionary emergence and turnover for controlling the taxonomic composition across the GSSP may be debated but are certainly associated with the GSSP section.

The base of the *Oryctocephalus indicus* Zone and *O. indicus*' LO has been considered to be lithofacies-linked and associated with low oxygen facies (Landing, 2012, section 4.3.1). This association is clear in SW Laurentia (SE California and SW Nevada) with the highest olenellids in carbonate platform facies (Mule Springs Formation) disappearing and being replaced by new taxa in overlying siliceous mudstone and carbonate (lower Monola Formation), and with 85% of lower Monola taxa disappearing with the LO of *O. indicus* Zone taxa in dark grey shale (e.g. Sundberg & McCollum, 2003; Sundberg, 2018, Figs. 2, 4; Fig. 11). The Lower–Middle Cambrian boundary grey shales with *O. indicus* faunas also likely mark onlap in the inner-detrital belt further east in Nevada (e.g. Webster *et al.* 2008; Landing, 2012). Another example of the *O. indicus* biofacies tracking lithofacies is

in Spiti, India, where the biofacies appears with transgression of dysoxic facies over an unconformity, extends through 6 m of dark mudstone and disappears in overlying more oxic facies (Singh *et al.* 2020).

A lithofacies-biofacies association is apparently even shown at the GSSP of the Miaolingian Series and Wuliuan Stage. A uniform lithofacies through the GSSP is claimed (e.g. Gaines et al. 2011; Zhao et al. 2019), but variability is shown by bundles of dark and light mudstone laminae and vertical and lateral soft-sediment deformation and syndepositional thrusting (Sundberg et al. 2011; Sundberg, 2018, Fig. 3a). Even more significant lithofacies variability through the GSSP interval is shown by Zhao et al.'s (2019, Fig. 4c) picture of unweathered mudstone in the Wuliu-Zengjiayan (W-Z) quarry that can be matched with Sundberg et al.'s (2011, Fig. 4) graphic section. This comparison suggests the GSSP is in mudstones referable to 'Logan cycles' - asymmetrical, mesoscale (1-5 m) redox-calcareous alternations described on the NE Laurentian Ordovician slope and interpreted as Milankovitch alternations (e.g. Landing et al. 2023, with references). A complete Logan cycle is an upward succession of anoxic black mudstone (A-unit), grading into laminated greenish mudstone with sparse burrows (B-unit), and an upper C-unit of brownish, dolomitic mudstone with abundant burrows (Landing et al. 1992; Landing 2007, 2012; Landing & Webster, 2018). The GSSP interval (Zhao et al. 2019, Fig. 4c; Sundberg et al. 2011, Fig. 3a) has green-grey mudstone (0-1.55 m) comparable to a B-unit, overlying brownish mudstone (1.55-1.9 m, C-unit), and then interbedded black and green-grey mudstone (1.9-3.1 m) comparable to a transitional A-lower B-unit. The Oryctocephalus indicus LO and Miaolingian GSSP are low in the interbedded black and green-grey and mudstone.

Thus, the local range of faunas characterized by an *Oryctocephalus indicus*-aspect species (see next section) comprises a traditional biostratigraphic zone, but may also represent a biofacies (see Ludvigsen *et al.* 1986) that locally appears with onlap of a probable dysoxic slope water mass (Landing, 2012). The seven 'new' trilobite species at the GSSP horizon, including *O. indicus*, have to be considered to be pre-existing (i.e. pre-GSSP) species that locally appeared with shelf onlap of a deeper-water *O. indicus* assemblage – thus, the local presence and lowest occurrence of an *O. indicus* biofacies may not have any decisive geochronologic significance if driven by local onlap (i.e. epeirogenic subsidence).

5.b.5. Evaluating diachrony of the basal Miaolingian correlation: taxonomy and species distribution

The use of the *Oryctocephalus indicus*' LO to define a Cambrian series' base and relying on it for global correlation require geochronologic and chemostratigraphic confirmation. Obviously, the correct identification of the species is required. Arguably, the diagnosis of *O. indicus* is problematical. It was first defined from Himalayan India from distorted specimens, while most of its cranidia (and other sclerites) from the GSSP section are visibly taphonomically distorted (e.g. Sundberg *et al.* 2011, Fig. 12; Esteve *et al.* 2017; Esteve *et al.* 2018, Fig. 1; Zhao *et al.* Fig. 6). This distortion likely took place with dissolution in a mudstone that underwent slumping and folding on a palaeoslope and may also be tectonic (e.g. Sundberg *et al.* 2011).

Multiple species of an *Oryctocephalus indicus*-plexus may occur in the GSSP succession based on varying numbers of transglabellar furrows (1–3) in adult (holaspid) specimens (e.g., Zhao *et al.* 2019). The nearly 100% presence of three furrows in Laurentian collections (Sundberg *et al.* 2011; Zhao *et al.* 2019) and other reported occurrences of *O. indicus* suggests a different species. The Siberian *O. reticulatus* was synonymized with *O. indicus* (Zhao *et al.* 2006; Esteve *et al.* 2017). This synonymy has been questioned by Geyer and Peel (2011) who note it has had the result of making *O. indicus* a seemingly very widespread taxon useful in a GSSP definition.

In addition to distortion and varying transglabellar furrow number is a claim that lower GSSP collections show a 'primitive' morphotype with two pairs of pygidial spines that is succeeded in higher collections by an 'advanced' morphotype with three spines (Zhao *et al.* 2019, p. 171). This 'advanced' morphotype is coeval with SW Laurentian (California and Nevada) collections according to Zhao *et al.* (2019). However, this argument and resultant correlation is based on a process-based approach to species recognition that relies on a constructed evolutionary narrative. Such approaches have no place in modern biosystematics (e.g. Westrop & Adrain, 2016, p. 397, with a critique of process-based approaches). A sceptical viewpoint is that the SW Laurentian 'O. *indicus*' is not conspecific with and may differ significantly in age from the form termed 'O. *indicus*' at the W-Z GSSP horizon.

Even the purported great palaeogeographic extent of reported Oryctocephalus indicus is problematical if compared with modern marine invertebrates. The great circle distance of O indicus' reports along the Cambrian tropics (South China-North Greenland) is c. 120° (see Landing et al. 2013, Fig. 3), a distribution known in only 0.035% of marine invertebrates (Foote & Miller, 2013). Thus, the distribution of a single Oryctocephalus species across a third of the tropical marine realm was unlikely, even if correctly identified. This argument can be countered by proposing that O. indicus could have had a wide distribution if it had a nektic or pelagic habit which is unlikely. The overall form of Oryctocephalus with very dorsoventrally compressed body and a wide, plate-like anterior margin had very high drag coefficients. These features differ from the more laterally compressed body shape with a small, sometimes cylindrical frontal area ('head') present in actively swimming invertebrate and vertebrate taxa that may be geographically widespread and nektopelagic (e.g. Vogel, 1981, chapters 5, 7).

5.b.6. Evaluating diachrony of basal Miaolingian correlation: chemostratigraphy

Given apparent problems with taxonomy and lithofacies control of *Oryctocephalus indicus* Zone associations, non-biostratigraphic (i.e. radioisotope or chemostratigraphic) correlation could provide a more robust basis for highly resolved interprovincial correlation of successions where *O. indicus* is reported. This approach is taken by Lin *et al.* (2019) who provide a chemostratigraphic (carbon isotope) basis for the correlation of the LO of *O. indicus* in Nevada and South China sections, including the Miaolingian GSSP. Lin *et al.*'s (2019) synthesis is puzzling because the South China GSSP has a 'stepwise decline [in δ ¹³C_{carb} values] marked by *peak negative values*' at the LO of *O. indicus* (Zhao *et al.* 2019, p. 177, and references therein, italics added). However, in contrast, Lin *et al.* (2019) show *peak positive values* at the LO of the purported *O. indicus* Zone in Nevada.

Lin *et al.* (2019) divided the Miaolingian boundary interval into successive chemostratigraphic intervals (N1–N5) defined by δ ¹³C_{carb} trends (i.e. N1 and lower N4, rising values; N2 and N3, falling and then rising values; N5, stable). The five intervals are correlated by their chemostratigraphic signatures between Nevada and South China (Lin *et al.* 2019, Figs. 7, 8). Significantly, the top of the N2 excursion interval in South China and Nevada seems to be synchronous in both regions as it marks comparable developments

in trilobite biotas with disappearance of the 'characteristic' upper Lower Cambrian taxa *Bathynotus* in both regions and *Olenellus* in Nevada and *Redlichia* in South China.

However, Lin *et al.* (2019) rely on the *O. indicus*' LO as *the decisive tie-line* for precise Nevada–South China correlation rather than the chemostratigraphic correlation. The consequence of biostratigraphic correlation is that they (p. 11, 15) show that the *O. indicus*' LO 'occurs much higher' [i.e. base of N4 in Nevada] but lower just above 'the major N2 excursion' in South China. They explain this supposed diachroneity by proposing that it reflects the absence of N3 and N4 in South China and that it 'impl[ies] stratigraphic condensation, a hiatus and/or environmental changes in the South China sections.' However, they do not note physical evidence of any of these implied factors in sections lying c. 30 km along the South China palaeoslope.

The simplest explanation based on comparable chemostratigrapic signatures and the disappearance of 'characteristic' upper Lower Cambrian trilobite genera in N2 (noted above) is that the LO of 'O. indicus' simply occurs higher in N4 in Nevada and that the N3 and N4 signatures are present, albeit subdued, in South China (e.g. Lin et al. 2019, Fig. 8). As an aside, a 'hiatus' should rule out continued use of the Miaolingian GSSP as a global standard by the ICS and IUGS (Cowie et al. 1986). We emphasize that reliance on presumed synchroneity of a taxon's LO in intercontinental correlation is an obvious assumption (discussed above), particularly when the correlation can be tested by non-biostratigraphic methods. The interpretation, that the 'high' and 'low' O. indicus' LO in Nevada and South China, respectively, shows diachrony, was not considered by Lin et al. (2019) although it seems to be demonstrated by chemostratigraphy. Diachrony as the best interpretation of Nevada-South China chemostratigraphic correlation further accords with Zhao et al.'s (2019, p. 177) conclusion that an 'advanced' O. indicus morphotype is the lowest form of the 'species' in Nevada. Thus, an alternative palaeobiological interpretation is that a different cryptospecies of the O. indicus-plexus appears with onlap of a dysoxic water mass in Nevada that is younger than the appearance of similarly dysoxic bottom water at the Miaolingian GSSP in South China.

Diachrony of the South China GSSP and the Nevada LO of purported *O. indicus* is further corroborated by work in the Stansbury Basin, South Australia. Here, Birksmith *et al.* (2023) use the strongly negative ROECE δ ¹³C excursion as one basis for correlation of the LO of *I. indicus* at the GSSP (see Zhao *et al.* 2019) into South Australia. This report further emphasizes that the strongly positive δ ¹³C at the base of the purported '*O. indicus*' assemblage in Nevada (Lin *et al.* 2019) shows the SW Laurentian assemblage is younger than the GSSP horizon.

Diachrony of the LO of the Oryctocephala indicus Zone/ biofacies in Nevada compared with South China and South Australia seems consistent with epeirogenic, not eustatic, control of the onlaps of dysoxic water. Such epeirogenic control in Nevada may reflect brachyseismic activity with rift-related faulting and volcanism through much of the Early Cambrian of SW Laurentia (e.g. Smith *et al.* 2023). Eustratic control in the Early–Middle Cambrian boundary interval on the onlap of dysoxic OMZ water cannot be invoked as this time interval seems to show modest eustatic rise (e.g. Haq & Schutter, 2008). More recent work suggests the eustatic fall–rise couplet termed the 'Hawke Bay event' through the Lower–Middle Cambrian boundary must be reevaluated as showing continued, albeit slow, rise that began as early as the Avalonian *Callavia broeggeri* Chron (Landing & Webster, 2018; Landing *et al.* 2023).

5.b.6. Interregional correlation of Miaolingian

In short, precise radioisotopic age or robust chemozone correlation offers hope for quantifying the possible diachrony of Oryctocephalus indicus Zone/biofacies assemblages. The aforementioned caveats to interregional correlation introduce uncertainty into this exercise. Nonetheless, our new robust radioisotopic calibration of Avalonian strata of SE Newfoundland provides a numerical age for a level correlated to the LO of reported O. indicus in Nevada of 506.3 \pm 0.1 Ma. This age is fully consistent with a detrital zircon maximum depositional age constraint of \leq 506.6 ± 0.3 Ma in the basal sheet sandstones of the Sauk II transgression below the LO of O. indicus in the overlying Pioche Shale. This first tie point between independently dated successions on two palaeocontinents appears to constrain the potential diachrony of O. indicus Zone/biofacies assemblages to 0.3 + 0.6 / -0.3 Ma, within the current limitations of biostratigraphic correlation. However, much more taxonomic, chemostratigraphic and radioisotopic work is needed to confirm and refine this conclusion.

5.c. Geochronologic brackets on Avalonian epeirogeny, deposition, and volcanism

An increasing number of U-Pb dates from Avalonia begin to allow for precise determinations of the timing of epeirogenic activity and volcanism and the rates of deposition on the Avalonian platform. Several results from this study may be discussed.

5.c.1. Age of onlap of Ads 4a

Ads 4a, which includes the *Callavia broeggeri* Zone, had a strongly diachronous transgression across Avalonia, and the depth of sub-Ads 4a erosion varies greatly across the Avalonian platform. As detailed elsewhere (Landing, 1996; Landing *et al.* 2015, 2022, and references therein), the oldest part of the Avalonian trilobitebearing Cambrian is significantly younger than an unconformably underlying lower Lower Cambrian (Fortunian) massive quartzite on the marginal platform (i.e. St. Non's Formation, South Wales; Random Formation, Burin Peninsula, SE Newfoundland). The age of the overlying trilobite-bearing Ads 4a on the massive quartzite may be as great as c. 519 Ma (Caerfai Bay) in North Wales (Landing *et al.* 2013) or as young as c. 507.91 with onlap of the upper St. Mary's Member across the Random Formation in the Burin Peninsula (e.g. Landing & Westrop, 1998a).

On the inner platform, a relatively thick (locally 12 m) subtrilobitic limestone unit is locally the cap of Ads 3 (Fosters Point Formation in Avalonian North America; Home Farm Limestone, Nuneaton, English Midlands). This unit has a maximum age of c. 520 Ma given its biostratigraphic (small shelly fossil) and carbon isotope correlation into the lower but not lowermost trilobitebearing strata in Siberia (lower Atdabanian Stage, carbon isotope excursion IV) (e.g. Landing & Kouchinsky, 2016; Landing et al. 2021). The age of transgression of Ads 4a across Ads 3 is as great as c. 517 Ma at Nuneaton (Woodlands Member and Purley Shales Formation) while Ads 3-4a contacts on western parts of the inner platform in SE Newfoundland, the northern Antigonish Highlands, and Cape Breton Island would be c. 507.7 Ma (e.g. Landing et al. 2022, and references therein). By this interpretation, the oldest date (c. 517 Ma) would correspond to onlap on the marginal platform shortly after deposition and erosion of Ads 3.

5.c.2. Epeirogenic rates of Ads 4b-6

By comparison with a seemingly languid rate of epeirogenic activity in Ads 4a (the c. 9.5 Ma duration of the *Callavia broeggeri/Callavia* Zone), terminal Early–early Middle Cambrian epeirogenic activity, and consequently activity on the Avalonian transform fault, was rapid. A much shorter time interval of c. 700 ka spanned offlap, onlap and deposition of Ads 4b (Jigging Cove Member) (depositional ages of 507.9 Ma in the upper St. Mary's Member and 507.2 Ma in the upper Jigging Cove Member).

The Jigging Cove–Easter Cove Member and Avalonian Lower– Middle Cambrian boundary unconformity in the stratigraphically 'most complete' sections at Branch and Redland coves shows a modest amount of differential erosion (5 m; Fig. 6) on the southern St. Mary's-east Trinity axis. However, the depositional ages of 507.2 on the upper Jigging Cove Member (Ads 4b) and 506.3 Ma in the lower Easter Cove Member (Ads 5) show an unexpectedly long, c. 900 ka, hiatus. As might be expected, a far longer duration of the composite Lower–Middle Cambrian boundary is present in eastern Conception Bay at Red Bridge Road with the St. Mary's Member–Braintree Member hiatus bracketing c. 1.65 Ma (depositional ages of c. 507.9 on RBBR-26.5 and c. 506.25 on RBCB-1.2).

A rapid rate of epeirogeny and biotic overturn is shown in the Ads 5–lower 6 interval. This included Ads 4b–5 offlap and Ads 5 deposition (end of *Moroconus-Condylopyge eli* Assemblage interval) to *Kisknella* and lower *Acadoparadoxides harlani* zones, i.e. Appendix 1, loc. Bn) followed by Ads 5–6 onlap and the onset of Ads 6 deposition (*A. harlani* and lower *Eccaparadoxides bennetti* zones). This dynamic history occurred within the c. 900 ka resolution of tuff ages through this interval (Fig. 11). In the future, we anticipate that the determination of dates on tuffs from the Manuels River Formation in SW New Brunswick is a way to estimate rates of epeirogenic activity into Ads 8 (Fig. 2).

5.c.3. Late Early Cambrian volcanic pulse and unity of Avalonia microcontinent

Successions bracketing the Lower-Middle Cambrian boundary interval (i.e. Ads 4b-6, Figs. 2-4) are present on the marginal and inner platform from Rhode Island-SW New Brunswick-SE Newfoundland, North and South Wales, and English Midlands and extend into central Belgium (e.g. Landing, 1996; Landing et al. 2023, Fig. 2). Unfortunately, the boundary interval is accessible in relatively few sections. This reflects limited exposures in densely vegetated areas away from coastal outcrops, erosional nonsequences that truncate the uppermost Lower Cambrian (Ads 4b), and the restriction of the uppermost Lower Cambrian to elongate, fault-bounded syndepositional basins as in SE Newfoundland (Figs. 1, 2, see Placentia-Bonavista and St. Mary's-East Trinity axes). Despite limitation to several coastal sections, the uppermost Jigging Cove Member in SE Newfoundland shows one or several successive tuffs, whereas they have not been noted in the lower Jigging Cove. These upper Jigging Cove Member and lower Chamberlain's Brook Formation tuffs are present at Smith Point and Branch and Redland coves (Supplementary Appendix 1).

Well to the SW, the Bourinot Belt in Cape Breton Island is brought to Avalonia, not a 'Gander terrane' (e.g. *contra* van Rooyen *et al.* 2019), based on a typical Avalonian Middle Cambrian–Tremadocian cover sequence (e.g. Landing, 1996; Landing et al, 2022; Landing *et al.* 2023). The extensional Eskasoni volcanics in Cape Breton underlie a typical Avalonian cover sequence and have been regarded as a volcanic edifice on the NW edge (in modern coordinates) of the Avalonian marginal platform (e.g. Landing *et al.* 2008; Landing *et al.* 2022, section 8.7, with references). The 505 \pm 3 Ma late Early–middle Middle Cambrian age on the Eskasoni volcanics (compare Landing *et al.* 2019) makes them possibly coeval with the latest Early Cambrian tuffs documented in this report in SE Newfoundland (Ads 4b). This correlation is strengthened by upper Lower Cambrian acritarchs in the Eskasoni Formation that show the unit lies in the oldest part of this age bracket (Palacios *et al.* 2012). Thus, the age of Eskasoni volcanism may be compatible with the epeirogenic activity that led to the c. 507.91 Ma volcanism of the upper Jigging Cove Member in SE Newfoundland (Landing *et al.* 2023, see 'Marginal Platform, Cape Breton Island,' and references).

Another link in late Early Cambrian volcanism on the Avalonian marginal platform is at Beaver Harbour, SW New Brunswick, where the Waites Lane volcanic edifice shows extensional late Early Cambrian volcanism (Landing *et al.* 2008, and references therein). The Waites Lane volcanics unconformably underlie the fossiliferous middle Middle Cambrian Fossil Brook Member (Ads 7) and are laterally equivalent to upper Lower Cambrian tuffs in the upper Hanford Brook Formation (Ads 4b) dated at 508 Ma \pm 1.0 Ma 60 km to the NE in Saint John, New Brunswick (Isachsen *et al.* 1994; Schmitz, 2012, age recalculation; Landing *et al.* 2022; Landing *et al.* 2023).

This review of known late Early Cambrian volcanics and associated extensional activity further emphasizes coeval volcanics as part of a regionally extensive cover sequence along the Avalonian marginal platform. This shared epeirogenic and consequent volcanic activity accords with a pulse of extensional activity on the Avalonian transform fault and along a unified Avalonia microcontinent (e.g. Landing et al. 2022; Landing et al. 2023, and references therein). While we favour this tectonic scenario for regional patterns of Avalonian marine off- and onlap, we cannot rule out accompanying changes in eustasy across the Early-Middle Cambrian boundary, given the apparently coeval and rapid transgression of terminal Lower Cambrian sheet sands across southwest Laurentia (Karlstrom et al. 2020). However, this same time interval in NE Laurentia (eastern New York-western Newfoundland) is interpreted as showing a very slow rate of epeirogenic rise (Landing & Webster, 2018; Landing et al. 2023).

5.c.4. Avalonian Lower–Middle Cambrian boundary interval and incompleteness of stratigraphic and fossil record

The succession of regionally extensive Avalonian depositional sequences (Ads) is separated by unconformities, each representing a hiatus of undetermined length (Landing, 1996; Landing *et al.* 2022; Figs. 2, 3, 5, 6). This report provides the first evidence on the duration of individual and composite unconformities and the relative completeness of the Avalonian stratigraphic record (Figs. 10, 11).

As might be expected, the composite Ads 4a–6 unconformity at Red Bridge Road and other localities on the eastern part of the inner platform (Figs. 1, 2) shows the longest hiatus. U-Pb volcanic zircon dates a few metres above and below the Ads 4a–6 unconformity (Figs. 3, 11; ash beds RBBr-26.5 and RBCB-1.2) indicate a c. 1.66 Ma hiatus.

An associated (and surprising) result is that the cryptic Ads 4b–5 unconformity (i.e. siliciclastic mudstone on siliciclastic mudstone, Fig. 5) that more closely brackets the Avalonian Lower–Middle Cambrian boundary corresponds to an unexpectedly long (c. 1.33 Ma) hiatus at the Smith Point section (Figs. 5, 10, 11; SPBr-105.75 and SPCB-4.4 ashes). However, the top of the preserved Avalonian uppermost Lower Cambrian (Ads 4b) is quite diachronous, apparently reflecting post-depositional erosion, with the upper Brigus Formation on the southern St. Mary's western Trinity axis (Fig. 1) c. 0.46 Ma younger in age (Figs. 10, 11; ash

horizons SPBr-105.75 and ReBr-118.5). In short, the most completely preserved and most fossiliferous Avalonian Lower-Middle Cambrian boundary sections are in SE Newfoundland (e.g. Fletcher, 2006), but these sections (i.e. samples ReBr-118.5 and SPCB-4.4) show a boundary hiatus of at least 0.87 Ma. Between relatively unfossiliferous facies and a hiatus just short of a million years in length, Avalonia does not preserve insights into the global Lower-Middle Cambrian turnover in trilobite faunas. Indeed, the common statements in literature reports of a 'continuous' sedimentary record though various stratigraphic intervals with key biotic changes should be regarded as indicating an incomplete understanding of local sedimentary successions. Indeed, evidence suggests that more time may actually be represented by hiatuses at sequence boundaries and other unconformities and diastems than is actually recorded by the rock succession (e.g. Landing, 2012, p. 269 and references therein).

6. Conclusions

Regional sampling of the Lower–Middle Cambrian boundary succession in SE Newfoundland led to the recovery of five dated zircon-bearing tuffs. When combined with biostratigraphy, sequence stratigraphy and other U-Pb dates from Avalonian North America and Britain, the following determinations can be made:

- the fundamental accuracy of the U-Pb zircon geochronology in this report is supported by the fact that progressively younger dates are recorded on successively higher tuffs as bracketed by biostratigraphic and sequence stratigraphic criteria;
- 2) the *Callavia* Zone s.l. had a very long duration of c. 9.5 Ma, e.g. from c. 517.2 to 507.7 Ma, which limits its biostratigraphic utility; by contrast the post-*Callavia* Zone Lower Cambrian (Ads 4b) lasted \leq 1.4 Ma, e.g. from \leq c. 507.7 to \geq c. 506.3 Ma;
- 3) the Miaolingian base, within the limitations of its biostratigraphic correlation into Avalonia (SE Newfoundland), is constrained to ≤ 507.2 to ≥ 506.3 Ma, which is remarkably consistent with the maximum depositional age (mda) of $\leq 506.6 \pm 0.3$ Ma for the base of the Miaolingian as interpreted in southwestern Laurentia (Grand Canyon area).
- 4) the 509.1 \pm 0.2 Ma date from the English Midlands formerly used for the age of the base of the Miaolingian is problematical with respect to the results from SE Newfoundland and SW Laurentia, and a recalculated c. 508 Ma date on the upper Lower Cambrian of New Brunswick, and may be biased by sedimentary and/or epiclastic reworking;
- 5) the geochronologic significance of the LO of faunas assigned to the *Oryctocephalus indicus* Zone/biofacies and definition of the base of the Miaolingian Series should be reevaluated given concerns that shelf occurrences of the eponymous taxon may represent a species-plexus linked to diachronous local onlaps of dysoxic water. This study is among the first to apply radioisotope correlation to constrain the potential diachrony of *O. indicus* Zone/biofacies assemblages to 0.3 +0.6/-0.3 Ma, within the current limitations of biostratigraphic correlation.
- 6) An alternative view (see Acknowledgments) is that the confidence interval of the few 'typical,' Laurentian upper Lower Cambrian trilobites known in SE Newfoundland

extends as high as the traditional Avalonian lower Middle Cambrian *Eccaparadoxides bennetti* Zone, which yielded a 506.25 \pm 0.2 Ma mda date indistinguishable from the \leq 506.6 \pm 0.3 Ma age proposed for the base of the Miaolingian proposed in SW Laurentia.

7) rates of epeirogenic activity along the Avalonian transform fault, constrained by marine offlap and onlap, were slow during much of the Early Cambrian, whereas subsequent terminal Early Cambrian–early Middle Cambrian activity was exceptionally rapid, suggesting fundamental tectonic reorganization of Avalonia that obscures evidence of coeval eustatic changes.

Supplementary material. The supplementary material for this article can be found at https://doi.org/10.1017/S0016756823000729

Acknowledgements. The development of scientific explanations commonly involves divergent models (Kuhn, 1962). In providing the first precise U-Pb zircon geochronology through the Avalonian Lower-Middle Cambrian boundary interval, we note that the controversy over Oryctocephalus indicus' systematics extends to the authors of this paper. MDS favours an interpretation in which a single species defines an essentially isochronous base of the Miaolingian Series in SW Laurentia and South China. EL, GG and SRW consider 'O. indicus' represents at least two species, and only the younger of these is represented in SW Laurentia, as shown, in particular, by chemostratigraphic correlation. Funding for the analytical infrastructure of the Boise State Isotope Geology Laboratory was provided by NSF grants EAR-0521221 EAR-1337887 and EAR-0824974 to MS. Support for Cambrian chronostratigraphy was provided by the New York State Museum and by NSF grant EAR-1954583 to M.S. Much of E.L.'s field and laboratory work was done under National Science Foundation grant support while at the New York State Museum, in collaboration with S. A. Bowring (1953-2019) of the Massachusetts Institute of Technology. G.G.'s field work was supported by research grant GE 549/13-1 of the Deutsche Forschungsgemeinschaft; the preparation of the manuscript was made possible by research grant GE 549/22-1. S. Jensen and an anonymous reviewer are thanked for their comments. This report is dedicated to Dr. David B. Nash (1949-2023, University of Cincinnati, ret.)

References

- Álvaro JJ (2021) Cambrian syn-rift tectonic pulses at unconformity-bounded carbonates in the Avalon Zone of Newfoundland, Canada. *Basin Research* 33, 1520–45. doi: 10.1111/bre.12525
- Álvaro JJ, Johnson SC, Barr SM, Jensen S, Palacios T, van Rooyen D and White CE (2022) Unconformity-bounded rift sequences in Terreneuvian-Miaolingian strata of the Caledonian Highlands, Atlantic Canada. GSA Bulletin 134. doi: 10.1130/B36402.1
- Álvaro JJ and Vizcaïno D (2001) Evolutionary trends in the ornamentation of Cambrian solenopleuropsine trilobites. *Palaeontology* 44, 131–41. doi: 10.1111/1475-4983.00173
- Amthor JE, Grotzinger JP, Schröder S, Bowring SA, Ramezani J, Martin MW and Matter A (2003) Extinction of Cloudina and Namacalathus at the Precambrian–Cambrian boundary in Oman. *Geology* 31, 431–4. doi: 10.1130/0091-7613(2003)031<0431:eocana>2.0.co;2
- Angelin NP (1851) Palaeontologica Svecica, Pars I. Iconographia Crustaceorum Formationis Transitionis, Fasciculus I. Lundae [Lund], 1–24.
- Angelin NP (1854) Palæontologica Scandinavica, Pars II. Crustacea Formationis Transitionis, Fasc. 2. T. O. Weigel, Lipsiae [Leipzig] I–IX, 21–92. doi: 10.5962/bhl.title.14890
- Artez M and Corradini C (2021) Global review of the Devonian-Carboniferous boundary: an introduction. *Palaeobiodiversity and Palaeoenvironments* 101, 285–93. doi: 10.1007/s12549-021-00499-8
- Aubrey MP (2015) Biostratigraphy. In *Encyclopedia of Scientific Dating Methods* (eds WJ Rink, JT Thompson, AJT Jull, JB Paces & LM Heaman), pp. 83–107. Heidelberg, Berlin: Springer Science.

- Babcock LE, Peng SC and Ahlberg P (2017) Cambrian trilobite biostratigraphy and its role in developing an integrated history of the Earth system. *Lethaia* **50**, 381–99. doi: 10.1111/let.12200
- Barr SM, Bartsch CJ, Miller BV and White CE (2014b. U-Pb (zircon) age for the Beaver Harbour Porphyry, New River Belt, southern New Brunswick. *Atlantic Geology* 50, 155–66. doi: 10.4138/atlgeol.2014.010
- Barr SM, White CE, Davis DW, McClelland WC and Van Staal CR (2014a) Infrastructure and provenance of Ganderia: evidence from detrital zircon ages in the Brookville terrane, southern New Brunswick, Canada. *Precambrian Research* 246, 358–70. doi: 10.1016/j.precamres.2014.03.022
- Barr SM, White CE and Miller BV (2003) Age and geochemistry of late Neoproterozoic and Early Cambrian igneous rocks in southern New Brunswick; similarities and contrasts. *Atlantic Geology* 39, 55–73. doi: 10.4138/1050
- Barr SM and White CE (1996) Contrasts in late Precambrian–early Paleozoic tectonothermal history between Avalon composite terrane sensu strictu and other possible peri-Gondwana terranes in southern New Brunswick and Cape Breton Island. In Avalonian and Related Peri-Gondwanan Terranes of the Circum-North Atlantic (eds RD Nance & M Thompson), pp. 95–120: Geological Society of America, Special Paper 304. doi: 10.1130/0-8137-2304-3.95
- Bengtson S (2004) Early skeletal fossils. In Neoproterozoic–Cambrian Biological Revolutions (eds JH Lipps & BM Waggoner), pp. 67–77: The Paleontological Society Papers 10. doi: 10.1017/s1089332600002291
- Billings E (1872) On some new species of fossils, from the primordial rocks of Newfoundland. *The Canadian Naturalist* 6, 465–79. doi: 10.5962/bhl.title. 38279
- Birksmith C, Brock GA, Betts MJ, Holmes JD and Zhang Z (2023) Chronostratigraphy of the Cambrian Series 2–Miaolingian boundary, western Stansbury Basin, South Australia. Palaeo Down Under 3, Abstract Book and Conference Guide, Australasian Palaeontologists, p. 33.
- Blaker MR and Peel JS (1997) Lower Cambrian trilobites from North Greenland. Meddelelser om Grønland Geoscience 35, 1–73. doi: 10.1017/ s0016756898258432
- Bowring SA, Grotzinger J, Condon D, Ramezani J, Newall M and Allen P (2007) Geochronologic constraints of the chronostratigraphic framework of the Neoproterozoic Huqf Supergroup, Sultanate of Oman. *American Journal* of Science 307, 1097–145. doi: 10.2475/10.2007.01
- Bowring SA, Grotzinger JP, Isachsen CE, Knoll AH, Pelechaty SM and Kolosov P (1993) Calibrating rates of Early Cambrian evolution. *Science* 261, 1293–6. doi: 10.1017/s1089332600002291
- Bowring SA and Schmitz MD (2005) High-precision U-Pb zircon geochronology and the stratigraphic record. *Reviews in Mineralogy and Geochemistry* 53, 305–26. doi: 10.2113/0530305
- Brasier MD, Anderson MM and Corfield RM (1992) Oxygen and carbon isotope stratigraphy of Early Cambrian carbonates in southeastern Newfoundland and England. *Geological Magazine* **129**, 265–79. doi: 10.1017/ s001675680001921x
- Budd GE and Jensen S (2000) A critical reappraisal of the fossil record of the bilaterian phyla. *Biological Reviews* 75, 253–95. doi: 10.1111/j.1469-185x. 1999.tb00046.x
- Chirivella Martorell JB, Liñán E, Dies Álvarez ME and Gozalo R (2020) Systematic and biostratigraphy of the genera Parasolenopleura, Badulesia, and Pardailhania in the Iberian Chains: a useful zonation for the Miaolingian Series (former middle Cambrian) in the Mediterranean region. Spanish Journal of Palaeontology 35, 1–28. doi: 10.7203/sjp.35.1. 17115
- Cloud PE (1948) Some problems and patterns of evolution exemplified by fossil invertebrates. *Evolution* 2, 322–50. doi: 10.1111/j.1558-5646.1948.tb02750.x
- Cohen KM, Finney SC, Gibbard PL and Fan J-X (2013) ICS International chronostratigraphic chart. *Episodes* 36, 199–204 (updated 2018/version 08). doi: 10.18814/epiiugs/2013/v36i3/002
- **Collantes L, Mayoral E, Liñán E, Gozalo R and Pereira S** (2022) The trilobite Serrodiscus Richter & Richter from Iberia, with systematic review of the genus and its international correlation through the Cambrian Series 2. *Bulletin of Geosciences* **97**, 289–317. doi: 10.3140/bull.geosci.1852
- Condon DJ, Schoene B, McLean NM, Bowring SA and Parrish RR (2015) Metrology and traceability of U-Pb isotope dilution geochronology

(EARTHTIME Tracer Calibration Part I). *Geochimica et Cosmochimica Acta* **164**, 464–80. doi: 10.1016/j.gca.2015.05.026

- Cothren HR, Farrell TP, Sundberg FA, Dehler CM and Schmitz MD (2022) Novel age constraints for the onset of the Steptoean Positive Isotopic Carbon Excursion (SPICE) and the Late Cambrian time scale using high precision U-Pb detrital zircon ages. *Geology* **50**, 1415–20. doi: 10.1130/g50434.1
- Cotton TJ and Fortey RA (2005) Comparative morphology and relationships of the Agnostida. *Crustacean Issues* 16, 96–136. doi: 10.1201/978142 0037548.ch5
- Cowie JW, Ziegler W, Boucot AJ, Bassett MG and Remane J (1986) Guidelines and statutes of the International Commission on Stratigraphy (ICS). *Courier Forschungs-Institut Senckenberg* **83**, 1–14.
- Dale NC (1915) The Cambrian manganese deposits of Conception and Trinity Bays, Newfoundland. Princeton University Contributions to the Geology of Newfoundland, No. 2. Proceedings of the American Philosophical Society 54, 371–456.
- Darwin C (1859) On the Origin of Species by Means of Natural Selection, or the Preservation of Favoured Races in the Struggle for Life. London: John Murray, 479 p. doi: 10.5962/bhl.title.82303
- Davidek K, Landing E, Bowring SA, Westrop SR, Rushton AWA and Adrain JM (1998) New uppermost Cambrian U-Pb date from Avalonian Wales and age of the Cambrian–Ordovician boundary. *Geological Magazine* **135**, 305–9. doi: 10.1017/s0016756898008711
- Davydov VI, Crowley JL, Schmitz MD and Poletaev VI (2010) High-precision U-Pb zircon age calibration of the global Carboniferous time scale and Milankovitch-band cyclicity in the Donets Basin, eastern Ukraine. *Geochemistry, Geophysics, Geosystems* 10. doi: 10.1029/2009gc002736
- Dawson JW (1868) Acadian Geology. The Geological Structure, Organic Remains and Mineral Resources of Nova Scotia, New Brunswick, and Prince Edward Island. London: MacMillan, 694 p. doi: 10.5962/bhl.title. 38560
- Deer WA, Howie RA and Zussman J (1997) Rock-Forming Minerals. v. 1A. Orthosilicates, (2nd edn). London: The Geological Society, pp. 418–42. doi: 10.1002/gj.3350180308
- Droser ML, Jensen S and Gehling JG (2002) Trace fossils and substrates of the terminal Proterozoic–Cambrian transition: implications for the record of early bilaterians and sediment mixing. *Proceedings of the National Academy* of Sciences 99, 12572–6. doi: 10.1073/pnas.202322499
- Erwin DH (2006) Dates and rates: temporal resolution in the deep time stratigraphic record. Annual Review of Earth and Planetary Sciences 34, 569– 90. doi: 10.1146/annurev.earth.34.031405.125141
- Esteve J (2015) Systematic revision of the genus Solenopleura Angelin, 1854, Ptychopariida, Trilobita, Cambrian Series 3. *Annales de Paléontologie* 101, 185–92. doi: 10.1016/j.annpal.2015.05.001
- Esteve J, Zhao JL and Yang XL (2019) Systematic revision of the oryctocephalid trilobite Protoryctocephalus arcticus Geyer & Peel, 2011 from the lower Cambrian (Stage 4) of Balang, South China. *Estudios Geológicos* 75, e098. doi: 10.3989/egeol.43586.553
- Esteve J, Zhao Y and Peng J (2017) Morphological assessment of the Cambrian trilobites Oryctocephalus indicus (Reed 1910) from China and Oryctocephalus 'reticulatus' (Lermontova 1940) from Siberia. *Lethaia* **50**, 175–93. doi: 10.1111/let.12185
- Esteve J, Zhao Y-L, Maté-González MÁ, Gómez-Heras M and Peng J (2018) A new high-resolution 3-D quantitative method for analysing small morphological features: an example using a Cambrian trilobite. *Scientific Reports* 8. doi: 10.1038/s41598-018-21088-4
- Faggetter LE, Wignall PB, Pruss SB, Newton RJ, Sun Y and Crowley SF (2017) Trilobite extinctions, facies changes and the ROECE carbon isotope excursion at the Cambrian Series 2–3 Boundary, Great Basin, Western USA. *Geosciences: Faculty Publications*. https://scholarworks.smith.edu/geo_facpu bs/121.
- Fletcher TP (2003) Ovatoryctocara granulata, the key to a global Cambrian stage boundary and the correlation of the olenellid, redlichiid, and paradoxidid realms. *Special Papers in Palaeontology* **70**, 73–102.
- Fletcher TP (2005) Holaspid variation in the solenopleurid trilobite Parasolenopleura gregaria (Billings, 1865) from the Cambrian of Newfoundland. *Palaeontology* 48, 1075–89. doi: 10.1111/j.1475-4983.2005. 00494.x

- Fletcher TP (2006) Bedrock geology of the Cape St Mary's Peninsula, southwest Avalon Peninsula, Newfoundland. Newfoundland and Labrador Geological Survey Report 06–02, 1–117. doi: 10.4095/123332
- Fletcher TP and Theokritoff G (2008) The early Cambrian of eastern Massachusetts. Northeastern Geology 30, 304–29.
- Fletcher TP, Theokritoff G, Lord SG and Zeoli G (2005) The early paradoxidid harlani trilobite fauna of Massachusetts and its correlatives in Newfoundland, Morocco, and Spain. *Journal of Paleontology* **79**, 312–36. doi: 10.1666/0022-3360(2005)079<0312:tephtf>2.0.co;2
- Foote M and Miller AI (2013) Determinents of early survival in marine animal genera. *Paleobiology* **39**, 171–92. doi: 10.1666/12028
- Fritz WH (1973) Medial Lower Cambrian trilobites from the Mackenzie Mountains northwestern Canada. *Geological Survey of Canada Paper 73–24*, 1–43. doi: 10.4095/103470
- Gaines RR, Mering JA, Zhao YL and Peng J (2011) Stratigraphic and microfacies analysis of the Kaili Formation, a candidate GSSP for the Cambrian Series 2–Series 3 boundary. *Palaeogeography, Palaeoclimatology, Palaeoecology* **311**, 171–83. doi: 10.1016/j.palaeo.2011.08.018
- Geyer G (1990a) Revised lower to lower Middle Cambrian biostratigraphy of Morocco. *Newsletters on Stratigraphy* 22, 87–109. doi: 10.1127/nos/22/ 1990/53
- Geyer G (1996) The Moroccan fallotaspidid trilobites revisited. *Beringeria* 18, 89–199.
- Geyer G (1998) Intercontinental, trilobite-based correlation of the Moroccan early Middle Cambrian. *Canadian Journal of Earth Sciences* **35**, 374–401. doi: 10.1139/e97-127
- **Geyer G** (2005) The base of a revised Middle Cambrian: are suitable concepts for a series boundary in reach? *Geosciences Journal* **9**, 81–99. doi: 10.1007/bf02910571
- Geyer G (2019) A comprehensive Cambrian correlation chart. *Episodes* 42, 321–32.
- Geyer G and Landing E (2001) Middle Cambrian of Avalonian Massachusetts: Stratigraphy and correlation of the Braintree trilobites. *Journal of Paleontology* 75, 116–35. doi: 10.1666/0022-3360(2001)075<0116:mcoa ms>2.0.co;2
- Geyer G and Peel JS (2011) The Henson Gletscher Formation, North Greenland, and its bearing on the global Cambrian Series 2–Series 3 boundary. *Bulletin of Geosciences* 86, 465–534. doi: 10.3140/bull.geosci.1252
- Geyer G (1990b) Correlation along the Lower/Middle Cambrian boundary—a puzzling story with an elusory end? In *Tretiy mezhdunarodnyy simpozium po kembriyskoy sisteme. 1–9 Avgusta 1990, Novosibirsk* (eds LN Repina & AY Zhuravlev), pp. 100–2. Novosibirsk: Tezisy dokladov.
- Grotzinger JP, Bowring SA, Saylor BZ and Kaufman AJ (1995) Biostratigraphic and geochronologic constraints on early animal evolution. *Science* **270**, 598–604. doi: 10.1126/science.270.5236.598
- Hamilton MA, Álvaro JJ, Barr SM, Jensen S, Johnson SC, Palacios T, Van Rooyen D and White CE (2023) U–Pb zircon ages from tuffaceous beds in the Terreneuvian to Cambrian Series 2 sections of Avalonian southern New Brunswick, Canada: new constraints on chronostratigraphic correlations and the Cambrian time scale. In Supercontinents, Orogenesis and Magmatism, Essays in Honour of Brendan Murphy (ed D Nance): Geological Society of London, Special Publications, 542. doi: 10.1144/SP542-2022-11
- Haq BU and Schutter SR (2008) A chronology of Paleozoic sea-level changes. Science 322, 64–8. doi: 10/1126/science1161648
- Harland WB, Armstrong RL, Cox AV, Craig LE, Smith AG and Smith DG (1989) A Geologic Time Scale 1989. Cambridge: Cambridge University Press, 263 p. doi: 10.1017/s0016756800022172
- Harvey THP, Williams M, Condon DJ, Wilby PR, Siveter DJ, Rushton AWA, Leng MJ and Gabbott SE (2011) A refined chronology for the Cambrian succession of southern Britain. *Journal of the Geological Society, London* 168, 705–16. doi: 10.1144/0016-76492010-031
- Hildenbrand A, Austermann G, Ifrim C and Bengtson P (2021) Biostratigraphy and taxonomy of Drumian (Middle Cambrian) agnostid trilobites of the Manuels River Formation, Avalonian Newfoundland, Canada. *Papers in Palaeontology* 7, 1657–98. doi: 10.1002/spp2.1358
- Hoke GD, Schmitz MD and Bowring SA (2014) An ultrasonic method for isolating nonclay components from clay-rich material. *Geochemistry Geophysics Geosystems* 15, 492–8. doi: 10.1002/2013gc005125

- Holmes JD and Budd GE (2023) Reassessing a cryptic history of early trilobite evolution. *Communication Biology* 5. doi: 10.1038/s42003-022-04146-6
- Howell BF (1925) The faunas of the Cambrian Paradoxides beds at Manuels, Newfoundland. *Bulletins of American Paleontology* 11, 140 pp.
- Howell BF (1935) Cambrian and Ordovician Trilobites from Hérault, southern France. *Journal of Paleontology* **9**, 222–38.
- Hupé P (1953) Contribution à l'étude du Cambrien inférieur et du Précambrien III de l'Anti-Atlas marocain. Notes et Mémoirs de la Service géologique du Maroc 103, 402 pp. doi: 10.3406/sgeol.1985.1706
- Hutchinson RD (1952) The stratigraphy and correlation of the Cambrian sedimentary rocks of Cape Breton Island, Nova Scotia, Canada. *Geological Survey of Canada Memoir* 263, 1–124. doi: 10.4095/101599
- Hutchinson RD (1962) Cambrian stratigraphy and trilobite faunas of southeastern Newfoundland. *Geological Survey of Canada Bulletin* 88, 1–156. doi: 10.4095/123902
- Isachsen CE, Bowring SA, Landing E and Samson SD (1994) New constraint on the division of Cambrian time. *Geology* 22, 496–8. doi: 10.1130/0091-7613(1994)022<0496:ncotdo>2.3.co;2
- Jaffey AH, Flynn KF, Glendenin LE, Bentley WC and Essling AM (1971) Precision measurements of half-lives and specific activities of 235U and 238U. *Physical Review C* **4**, 1889–906.
- Jell PA and Adrain JM (2002) Available generic names for trilobites. *Memoirs* of the Queensland Museum 48, 331–553.
- Jell PA (1997) Suborder Eodiscida. In Treatise on Invertebrate Paleontology, Part O, Arthropoda 1. Trilobita Revised (eds HB Whittington, BDE Chatterton, SE Speyer, RA Fortey, et al.), pp. 383–404. Boulder: Geological Society of America, and University of Kansas Press, Lawrence. doi: 10.17161/dt.v0i0.5617
- Karlstrom KE, Hagadorn JW, Gehrel G, Matthews W, Schmitz MD, Madronich L, Mulder J, Pecha M, Giesler D and Crossey LJ (2018) Cambrian Sauk transgression in the Grand Canyon region redefined by detrital zircons. *Nature Geoscience* 11, 438–43. doi: 10.101038/s41561-018-031-7
- Karlstrom KE, Mohr MT, Schmitz MD, Sundberg FA, Rowland SM, Blakey P, Foster JR, Crossey LJ, Dehler CM and Hagadorn JW (2020) Redefining the Tonto Group of Grand Canyon and recalibrating the Cambrian time scale. *Geology* 48, 425–30. doi: 10.1130/g46755.1
- Kim DK, Westrop SR and Landing E (2002) Middle Cambrian (Acadian Series) conocoryphid and paradoxidid trilobites from the upper Chamberlain's Brook Formation, Newfoundland and New Brunswick. *Journal of Paleontology* 76, 822–42. doi: 10.1017/s0022336000037501

Kuhn TS (1962) *The Structure of Scientific Revolutions*. Chicago: University of Chicago Press, 210 p. (1970 edition.)

- Lake P (1932) A monograph of the British Cambrian trilobites. Part VII. Palaeontographical Society Monographs 84, 149–72. doi: 10.1080/02693445. 1932.12035620
- Lake P (1935) A monograph of the British Cambrian trilobites. Part IX. Palaeontographical Society Monographs 86, 197–224. doi: 10.1080/02693445. 1934.12035626
- Landing E (1991) Upper Precambrian through Lower Cambrian of Cape Breton Island: faunas, paleoenvironments, and stratigraphic revision. *Journal* of Paleontology 65, 570–95. doi: 10.1017/s0022336000030675
- Landing E (2007) Ediacaran–Ordovician of east Laurentia—geologic setting and controls on deposition along the New York Promontory. In: Ediacaran– Ordovician of east Laurentia—S. W. Ford memorial volume (ed E. Landing). New York State Museum Bulletin 510, 5–24. doi: 10. 1666/pleo05-166.1
- Landing E (2012) Time-specific black mudstones and global hyperwarming on the Cambrian–Ordovician slope and shelf of the Laurentia palaeocontinent. *Palaeogeography, Palaeoclimatology, Palaeoecology* 367–368, 256–72. doi: 10.1016/j.palaeo.2011.09.005
- Landing E, Antcliffe J, Geyer G, Kouchinsky A, Andreas AA and Bowser SS (2018) Early evolution of colonial animals (Ediacaran Evolutionary Revolution-Cambrian Evolutionary Radiation-Great Ordovician Diversification Interval). *Earth-Science Reviews* 178, 105–35. doi: 10.1016/j.earscirev.2018.01.013
- Landing E and Benus AP (1988) Stratigraphy of the Bonavista Group, southeastern Newfoundland: Growth faults and the distribution of the sub-

trilobitic Lower Cambrian, In Trace fossils, small shelly fossils and the Precambrian–Cambrian boundary (eds E. Landing, G. M. Narbonne & P. Myrow). *New York State Museum Bulletin* **463**, 59–71. doi: 10.1111/j.1502-3931.1985.tb00701.x

- Landing E, Benus AP and Whitney PR (1992) Early and early Middle Ordovician continental slope deposition: shale cycles and sandstones in the New York Promontory and Quebec Reentrant region. New York State Museum Bulletin 474, 40 p.
- Landing E, Bowring SA, Fortey RA and Davidek K (1997) U-Pb zircon date from Avalonian Cape Breton Island and geochronologic calibration of the Early Ordovician. *Canadian Journal of Earth Sciences* 34, 724–30. doi: 10.1139/e17-059
- Landing E, Davidek K, Westrop SR, Geyer G and Heldmaier W (1998) Duration of the Early Cambrian: U-Pb ages of volcanic ashes from Avalon and Gondwana. *Canadian Journal of Earth Sciences* **35**, 329–38. doi: 10.1139/ e97-107
- Landing E and Geyer G (2023) Discussion: The Terreneuvian MacCodrum Brook section, Mira terrane, Cape Breton Island, Nova Scotia, Canada: age constraints from ash layers, organic-walled microfossils, and trace fossils. *Canadian Journal of Earth Sciences* 60. doi: 10.1139/cjes-2023-0065
- Landing E, Geyer G, Brasier MD and Bowring SA (2013) Cambrian evolutionary radiation: context, correlations, and chronostratigraphy overcoming deficiencies of the first appearance datum (FAD) concept. *Earth-Science Reviews* 123, 133–77. doi: 10.1016/j.earscirev.2013.03.008
- Landing E, Geyer G, Buchwald R and Bowring SA (2014) Geochronology of the Cambrian: a precise Middle Cambrian U–Pb zircon date from the German margin of West Gondwana. *Geological Magazine* 152, 28–40. doi: 10.1017/s0016756814000119
- Landing E, Geyer G, Schmitz MD, Wotte T and Kouchinsky A (2021) (Re) proposal of three Cambrian subsystems and their geochronology. *Episodes* 44, 273–83. doi: 10.18814/epiiugs/2020/020088
- Landing E, Geyer G, Westrop SR and Wotte T (2023) Unconformity-bounded rift sequences in Terreneuvian-Miaolingian strata of the Caledonian Highlands, Atlantic Canada: comment. *GSA Bulletin*. doi: 10.1130/gsab.s. 20353068.v1
- Landing E, Johnson SC and Geyer G (2008) Faunas and Cambrian volcanism on the Avalonian marginal platform, southern New Brunswick. *Journal of Paleontology* 82, 884–905. doi: 10.1666/07-007.1
- Landing E, Keppie JD, Keppie FD, Geyer G and Westrop SR (2022) Greater Avalonia—latest Ediacaran–Ordovician "peribaltic" terrane bounded by continental margin prisms ("Ganderia," Harlech Dome, Meguma): review, tectonic implications, and paleogeography. *Earth-Science Reviews* 255, 49 pp. doi: 10.1016/j.earscirev.2021.103863
- Landing E and Kouchinsky A (2016) Correlation of the Cambrian evolutionary radiation: geochronology, evolutionary stasis of earliest Cambrian (Terreneuvian) small shelly fossil (SSF) taxa, and chronostratigraphic significance. *Geological Magazine* 153, 750–7. doi: 10.1017/s0016756 815001089
- Landing E, Myrow PM, Narbonne GM, Geyer G, Buatois LA, Mángano MG, Kaufman AJ, Westrop SR, Kröger B, Liang B and Gougain R (2017) Ediacaran–Cambrian of Avalonian Eastern Newfoundland (Avalon, Burin, and Bonavista Peninsulas). In *International Symposium on the Ediacaran–Cambrian Transition. Field Trip 4* (ed E Landing), p. 165. The International Subcommission on Ediacaran Stratigraphy (ICES) and The International Subcommission on Cambrian Stratigraphy, St. John's, Newfoundland, June 15-29, 2017. Newfoundland Labrador Geological Survey Open File NFLD/3323. doi: 10.1017/s0016756819000141
- Landing E (1996) Avalon—Insular continent by the latest Precambrian. In Avalonian and Related Peri-Gondwanan Terranes of the Circum-North Atlantic (eds RD Nance & M Thompson), pp. 27–64: Geological Society of America, Special Paper 304. doi: 10.1130/0-8137-2304-3.29
- Landing E, Schmitz MB, Geyer G, Trayler RB and Bowring SA (2020) Precise early Cambrian U–Pb zircon dates bracket the oldest trilobites and archaeocyaths in Moroccan West Gondwana. *Geological Magazine* 158, 219–38. doi: 10.1017/s0016756820000369
- Landing E, Webster M and Bowser SA (2023) Terminal Ediacaran–Late Ordovician evolution of the NE Laurentia palaeocontinent: rift-drift-onset of Taconic orogeny, sea-level change, and 'Hawke Bay' onlap (not offlap).

In Supercontinents, Orogenesis and Magmatism, Essays in Honour of Brendan Murphy (ed. D Nance): Geological Society Special Publication 542. doi: 10.1144.SP542-2023-355

- Landing E and Webster M (2018) Iapetan rift-passive margin transition in NE Laurentia and eustatic control on continental slope oxygenation, Taconic slate colors, and Early Paleozoic climate. In *Guidebook for Field Trips in New York and Vermont* (eds TW Grover & H Mango). 110th New England Intercollegiate Geological Conference and 90th New York Geological Association, October 12-14, Lake George, NY, A5-1-A5-41. doi: 10.26780/ 2017.001.0001
- Landing E and Westrop SR (1998a) Cambrian faunal sequence and depositional history of Avalonian Newfoundland and New Brunswick. In Avalon 1997. The Cambrian standard (eds E. Landing & S. R. Westrop). New York State Museum Bulletin 492, 5–75. doi: 10.1139/e96-030
- Landing E and Westrop SR (1998b) Revisions in stratigraphic nomenclature of the Cambrian of Avalonian North America and comparisons with Avalonian Britain. In Avalon 1997. The Cambrian standard (eds E. Landing & S. R. Westrop). New York State Museum Bulletin 492, 76–87. doi: 10.3140/bull.geo sci.1256
- Landing E and Westrop SR (2004) Environmental patterns in the origin and evolution loci of Early Cambrian skeletalized Metazoa: evidence from the Avalon microcontinent. In *Neoproterozoic–Cambrian Biological Revolutions* (eds JH Lipps & B Waggoner), pp. 93–105: Paleontological Society, Special Papers 10. doi: 10.1017/s1089332600002369
- Landing E, Westrop SR and Bowring SA (2013) Reconstructing the Avalonia palaeocontinent in the Cambrian: a 519 Ma caliche in South Wales and transcontinental middle Terreneuvian Epoch sandstones. *Geological Magazine* 150, 1022–46. doi: 10.1017/s0016756813000228
- Landing, E, Westrop SR and Geyer G (2023) Trans-Avalonian green-black boundary (early Middle Cambrian): transform fault-driven epeirogeny and onset of 26 m.y. of shallow marine anoxia in Avalonia (Rhode Island-Belgium) and Baltica. *Canadian Journal of Earth Sciences* 60, doi: 10.1139/cje s-2023-0065
- Lieberman BS (2001) Phylogenetic analysis of the Olenellina Walcott, 1890 (Trilobita, Cambrian). *Journal of Paleontology* 75, 96–115. doi: 10.1666/ 0022-3360(2001)075<0096:paotow>2.0.co;2
- Lieberman BS (2002) Phylogenetic analysis of some basal Early Cambrian trilobites, the biogeographic origins of the Eutrilobita, and the timing of the Cambrian radiation. *Journal of Paleontology* **76**, 692–708. doi: 10.1017/ s0022336000041950
- Lin J-P, Sundberg FA, Jiang G, Montañez IP and Wotte T (2019) Chemostratigraphic correlations across the first major trilobite extinction and faunal turnover between Laurentia and South China. *Scientific Reports* **9**, 17392. doi: 10.1038/s41598-019-53685-2
- Linnemann U, Ovtcharova M, Schaltegger U, Gärtner A, Hautmann M, Geyer G, Vickers-Rich P, Rich T, Plessen B, Hofmann M, Ziegler J, Krause R, Kriesfeld L and Smith J (2019) New high resolution age data from the Ediacaran–Cambrian boundary indicate rapid, ecologically driven onset of the Cambrian explosion. *Terra Nova* 31, 49–58. doi: 10.1111/ter. 12368
- Lu Y-H, Zhang W-T, Qian Y-Q, Zhu Z-L, Lin H, Zhou Z-Y, Qian Y, Zhang S-G and Wu H-J (1974) Cambrian trilobites. In Handbook of Stratigraphy and Palaeontology, Southwest China (ed Nanjing Institute of Geology and Palaeontology). Academica Sinica, 82–107. Beijing: Science Press (in Chinese).
- Ludvigsen R, Westrop SR, Pratt BR, Tuffnell PA and Young GA (1986) PALEOSCENE #3. Dual Biostratigraphy: Zones and biofacies. *Geoscience Canada* 13, 139–54.
- MacDonald FA, Schmitz MD, Strauss JV, Halverson GP, Gibson TM, Eyster A, Cox G, Mamrol P and Crowley JL (2018) Cryogenian of Yukon. *Precambrian Research* **319**, 114–43. doi: 10.1016/j.precamres.2017. 08.015
- Maloof AC, Porter SH, More JL, Dudás FÖ, Bowring SA, Higgins JA, Fike DA and Eddy MP (2010) The earliest Cambrian record of animals and ocean geochemical change. *Geological Society of America Bulletin* **122**, 1731–74. doi: 10.1130/b303461
- Maloof AC, Schrag DP, Crowley JL and Bowring SA (2005) An expanded record of Early Cambrian carbon recycling from the Anti-Atlas

margin. Canadian Journal of Earth Sciences 42, 2195–216. doi: 10.1139/e05-062

- Marshall CR (1990) Confidence intervals on stratigraphic ranges. Paleobiology 16, 1–10. doi: 10.1017/s0094837300009672
- Marshall CR (2006) Explaining the Cambrian "explosion" of animals. *Annual Review of Earth and Planetary Sciences* **34**, 355–84. doi: 10.1146/annurev.ea rth.33.031504.103001
- Marshall CR (2006) 5.4.3. Confidence intervals in stratigraphy. In *Palaeobiology II* (eds DEG Briggs & PR Crowther), pp. 542–8. London: Blackwell Science.
- Matthew GF (1887) Illustrations of the fauna of the St. John Group, No. 4, Pt. 1. Transactions of the Royal Society of Canada, Section IV 4, 151–4.
- Matthew GF (1888) Illustrations of the fauna of the St. John Group. No. IV. The smaller eyed trilobites with eyes (Ptychoparidae and Ellipsocephalidae). *Transactions of the Royal Society of Canada, Section IV* 5, 115–66.
- Matthew GF (1899) A Palaeozoic terrane beneath the Cambrian. Annals of the New York Academy of Science 12, 41–56. doi: 10.1111/j.1749-6632.1899. tb54983.x
- Mattinson JM (2005) Zircon U-Pb chemical abrasion ("CA-TIMS") method: combined annealing and multi-step partial dissolution analysis for improved precision and accuracy of zircon ages. *Chemical Geology* 220, 47–66. doi: 10.1016/j.chemgeo.2005.03.011
- McCartney WD (1967) Whitbourne Map-Area, Newfoundland. Geological Survey of Canada Memoir 341, 135 pp.
- McLean NM, Condon DJ, Schoene B and Bowring SA (2015) Evaluating uncertainties in the calibration of isotopic reference materials and multielement isotopic tracers (EARTHTIME Tracer Calibration Part II). *Geochimica et Cosmochimica Acta* 164, 481–501. doi: 10.1016/j.gca.2015. 02.040
- Murphy JB, Nance RD, Keppie JD and Dostal J (2018) Role of Avalonia in the development of tectonic paradigms. In *Fifty Years of the Wilson Cycle Concept in Plate Tectonics* (eds RW Wilson, GA Houseman, KJ McCaffrey, AG Doré & SJH Buiter), p. 26. London: Geological Society, Special Publications 470. doi: 10.1144/sp470-2019-58
- Myrow PM and Landing E (1992) Mixed siliciclastic-carbonate deposition in a Lower Cambrian oxygen-stratified basin, Chapel Island Formation, southeastern Newfoundland. *Journal of Sedimentary Petrology* 62, 455–73. doi: 10.1306/d4267924-2b26-11d7-8648000102c1865d
- Nasdala L, Lengauer CL, Hanchar JM, Kronz A, Wirth R, Blanc P, Kennedy AK and Seydoux-Guillaume AM (2002) Annealing radiation damage and the recovery of cathodoluminescence. *Chemical Geology* 191, 121–40. doi: 10.1016/s0009-2541(02)00152-3
- Nelson LL, Crowley JL, Smith EF, Schwartz DM, Hodgind EB and Schmitz MD (2023) Cambrian explosion condensed: high-precision geochronology of the lower Wood Canyon Formation, Nevada. *PNAS* **120**, e2301478120. doi: 10.1073/pnas.2301478120
- Nielsen AT and Schovsbo NH (2015) The regressive Early-Mid Cambrian 'Hawke Bay Event' in Baltoscandia: epeirogenic uplift in concert with eustasy. *Earth-Science Reviews* 151, 288–350. doi: 10.1016/j.earscirev. 2015.09.012
- Noda A (2013) Strike-slip basin-its configuration and sedimentary facies. In Mechanism of Sedimentary Basin Formation. Multidisciplinary Approach on Active Plate Margins (ed Y Itoh) pp. 27–57: IntechOPen. doi: 10.5772/ 56593
- North American Commission on Stratigraphic Nomenclature (2005) North American stratigraphic code. *AAPG Bulletin* **89**, 1547–91. doi: 10.1306/ 07050504129
- Öpik AA (1975) Cymbric Vale fauna of New South Wales and Early Cambrian biostratigraphy. *Australian Bureau of Mineral Resources, Geology and Geophysics* **159**, 1–74.
- Palacios T, Jensen S, White CE and Barr SM (2012) Cambrian acritarchs from the Bourinot belt, Cape Breton Island. Nova Scotia: age and stratigraphic implications. *Canadian Journal of Earth Sciences* 49, 289–307. doi: 10.1139/ e11-010
- Palmer AR (1965) Trilobites of the Late Cambrian Pterocephaliid Biomere in the Great Basin, United States. U. S. *Geological Survey Professional Paper* 493, 105 p. doi: 10.3133/pp493

- Paterson JR, Edgecombe GD and Lee MSY (2019) Trilobite evolutionary rates constrain the duration of the Cambrian explosion. PNAS 116, 4394–9. doi: 10.1073/pnas.1819366116
- Peng S and Babcock LE (2011) Continuing progress on chronostratigraphic subdivision of the Cambrian System. *Bulletin of Geosciences* 86, 391–6. doi: 10.3140/bull.geosci.1273
- Peng S, Babcock LE and Cooper RA (2012) The Cambrian period. In *The Geologic Time Scale. Volume 2* (eds FM Gradstein, JG Ogg, MD Schmitz & GM Ogg), pp. 437–88. Amsterdam: Elsevier. doi: 10.1016/b978-0-444-59425-9.00019-6
- Peng SC, Babcock LE and Ahlberg P (2020) The Cambrian period. In *The Geologic Time Scale. Volume 2* (eds FM Gradstein, JG Ogg, MD Schmitz & GM Ogg), pp. 565–629. Amsterdam: Elsevier. doi: 10.1016/b978-0-12-824360-2.00019-x
- Peterson KJ, McPeek MA and Evans DAD (2005) Tempo and mode of early animal evolution: inferences from rocks, Hox, and molecular clocks. *Paleobiology* **31**, 36–55. doi: 10.1666/0094-8373(2005)031[0036:tamoea]2.0. co;2
- Pokrovskaya NV (1959) Trilobitovaya fauna i stratigrafiya kembriyjskikh otlozheniy Tuvy. Akademiya Nauk SSSR, Trudy geologicheskiy institut 27, Nauka, Moscow, 199 p.
- Rasetti F (1967) Lower and Middle Cambrian trilobite faunas from the Taconic sequence of New York. *Smithsonian Miscellaneous Collections* 152, 1–111. doi: 10.1130/spe113-p1
- Rasetti F and Theokritoff G (1967) Lower Cambrian agnostid trilobites of North America. *Journal of Paleontology* **41**, 189–96.
- Rast N, O'Brien BH and Wardle RJ (1976) Relationships between Precambrian and Lower Palaeozoic rocks of the 'Avalon Platform' in New Brunswick, the northeast Appalachians, and the British Isles. *Tectonophysics* 100, 315–38. doi: 10.1016/0040-1951(76)90192-x
- Raw F (1936) Mesonacidae of Comley in Shropshire, with a discussion of classification within the family. *Quarterly Journal of the Geological Society of London* 92, 236–85. doi: 10.1144/gsl.jgs.1936.092.01-04.13
- Rees AJ, Thomas AT, Lewis HE, Hughes W and Turner P (2014) The Cambrian of SW Wales: towards a unified Avalonian stratigraphy. *Geological Society, London, Memoir* 42, 147 p. doi: 10.1144/m42.0
- Richter R and Richter E (1941) Die Fauna des Unter-Kambriums von Cala in Andalusien. Abhandlungen der Senckenbergischen Naturforschenden Gesellschaft 455, 1–90. doi: 10.5962/bhl.title.12881
- **Rudolph F** (1994) *Die Trilobiten der mittelkambrischen Geschiebe.* Wankendorf: Verlag Frank Rudolph, 309 p.
- Rushton AWA (1966) The Cambrian Trilobites from the Purley Shales of Warwickshire. Palaeontographical Society Monographs 120, 1–55. doi: 10.1080/25761900.2022.12131699
- Rushton AWA (2011) Midland Microcraton. Geological Society Special Report 25, 28–34.
- Rushton AWA and Berg-Madsen V (2002) The age of the Middle Cambrian 'Paradoxides forchhammeri Grit' of the Wrekin district, Shropshire, England. *Transactions of the Royal Society of Edinburgh: Earth Sciences* 92, 335–46. doi: 10.1017/s0263593300000274
- Rushton AWA (1974) Cambrian of Wales and England. In *Cambrian of the British Isles, Norden and Spitsbergen* (ed CH Holland), pp. 43–121. London: John Wiley & Sons.
- Rushton AWA and Molyneux SG (2011) Biostratigraphic divisions. Geological Society Special Report 25, 28–34, 6–12.
- Salvador A (1994) International Stratigraphic Guide. A Guide of Stratigraphic Classification, Terminology and Procedure, (2nd Ed.): The International Union of Geological Sciences and Geological Society of America, 214 pp. doi: 10.1130/9780813774022-p149
- Schmitz MD (2012) Radiometric ages used in GTS2012. In *The Geologic Time Scale* (eds FM Gradstein, JG Ogg, MD Schmitz & GM Ogg), pp. 1045–82. Amsterdam: Elsevier. doi: 10.1016/b978-0-444-59425-9.15002-4
- Schmitz MD (2020) Radioisotope ages used in GTS2020. In Geological Time Scate 2020. Vol. 2 (eds FM Gradstein, JG Ogg, MD Schmitz & GM Ogg), pp. 1285–349. Amsterdam: Elsevier. doi: 10.1016/b978-0-12-824360-2.00046-2
- Schmitz MD and Schoene B (2007) Derivation of isotope ratios, errors and error correlations for U-Pb geochronology using 205Pb-235U-(233U)spiked isotope dilution thermal ionization mass spectrometric data.

Geochemistry, Geophysics, Geosystems 8, Q08006, 20 p. doi: 10.1029/2006 GC001492

- Sdzuy K (1961) Das Kambrium Spaniens. Teil II: Trilobiten. Akademie der Wissenschaften und der Literatur, Abhandlungen der mathematischnaturwissenschaftlichen Klasse 1961, 499–690, 217–408. doi: 10.1515/9783 112560907-002
- Seilacher A, Buatois LA and Mángano MG (2005) Trace fossils in the Ediacaran–Cambrian transition: behavioral diversification, ecological turnover and environmental shift. *Palaeogeography Palaeoclimatology Palaeoecology* 227, 323–56.
- Shaler NS and Foerste AF (1888) Preliminary description of North Attleboro fossils. Bulletin of the Museum of Comparative Zoology, Harvard University 16, 27–41.
- Shaw AB (1950) A revision of several Early Cambrian trilobites from eastern Massachusetts. *Journal of Paleontology* 24, 577–90.
- Singh IB, Singla G, Bhargava ON, Kaur R and Stopden S (2020) Miaolingian transgression and the Oryctocephalus indicus Biozone in the Sumna Valley (Spiti), Himalaya, India. Académie des Sciences, Comptes Rendus, Géoscience 352, 157–68. doi: 10.5802/crgeos.14
- Siveter DJ and Williams M (1995) An early Cambrian assignment for the Caerfai Group of South Wales. *Journal of the Geological Society, London* 152, 221–4.
- Siveter DJ and Williams M (1997) Cambrian bradoriid and phosphatocopid arthropods of North America. *Special Papers in Palaeontology* 57, 69 pp. doi: 10.1144/gsjgs.152.2.0221
- Skehan JW, Murray DP, Palmer AR, Smith AT and Belt ES (1978) Significance of fossiliferous Middle Cambrian rocks of Rhode Island to the history of the Avalonian microcontinent. *Geology* 6, 694–8. doi: 10.5252/geo diversitas2022v44a33
- Smith EF, Nelson LL, O'Connell NO, Eyster A and Lonsdale MC (2023) The Ediacaran–Cambrian transition in the southern Great Basin, United States. GSA Bulletin 135, 1393–414. doi: 10.1130/B35401.1
- Sparkes G, Beranek L and Mills A (2021) From the roof to the basement: a tour of structures, sedimentary rocks and epithermal systems of the northeastern Avalon. Fall Field Trip Guide. Geological Association of Canada Newfoundland and Labrador Section. Geological Survey of Newfoundland and Labrador, Technical Report October 2021, 28 p. doi: 10.1130/abs/ 2016se-273628
- Sprinkle J (1992) Radiation of echinodermata. In Origin and Early Evolution of the Metazoa (eds JH Lipps & PW Signor), pp. 375–98. New York: Plenum Press. doi: 10.1007/978-1-4899-2427-8_11
- Sundberg FA (2018) Trilobite biostratigraphy of the Cambrian 5 and Drumian stages, Series 3 (Laurentian Delamaran, Topazan, and Marjuman stages, Lincolnian Series) of the lower Emigrant Formation at Clayton Ridge, Esmeralda County, Nevada. *Journal of Paleontology* 92, Memoir 76, 1–44. doi: 10.1017/jpa.2017.130
- Sundberg FA, Geyer G, Kruse PD, McCollum LB, Pegel' TV, Żylińska A and Zhuravlev AY (2016) International correlation of the Cambrian Series 2–3, Stages 4–5 boundary interval. Australasian Palaeontological Memoirs 49, 83–124.
- Sundberg FA, Karlstrom KE, Geyer G, Foster JR, Hagadorn JW, Mohr MT, Schmitz MD, Dehler CM and Crossey LJ (2020) Asynchronous trilobite extinctions at the Early to Middle Cambrian transition. *Geology* 48, 441–6. doi: 10.1130/g46913.1
- Sundberg FA and McCollum LB (2003) Early and mid Cambrian trilobites from the outer shelf deposits of Nevada and California, USA. *Palaeontology* 47, 945–86. doi: 10.1111/1475-4983.00328
- Sundberg FA, Zhao Y, Yuan J and Lin J (2011) Detailed trilobite biostratigraphy across the proposed GSSP for Stage 5 ("Middle Cambrian" boundary) at the Wuliu-Zengjiayan section, Guizhou, China. Bulletin of Geosciences 83, 423–66. doi: 10.3140/bull.geosci.1211
- Unger T, Hildenbrand A, Stinnesbeck W and Austermann G (2022) Biostratigraphy and taxonomy of polymerid trilobites of the Manuels River Formation (Drumian, middle Cambrian), Newfoundland, Canada. *Geodiversitas* 44, 1051–87. doi: 10.5252/geodiversitas2022v44a33
- Valentine JW (1994) Late Precambrian bilaterians: grades and clades. Proceedings of the National Academy of Sciences 91, 6751–7. doi: 10.1073/ pnas.91.15.6751

- van Rooyen D, Barr SM, White CE and Hamilton MA (2019) New U-Pb age constraints on the geological history of the Ganderia Bras d'Or terrane, Cape Breton Island, Nova Scotia. *Canadian Journal of Earth Science* 56, 829–47. doi: 10.1139/cjes-2018-0248
- Vogel S (1981) Life in Moving Fluids. Princeton, NJ: Princeton University Press, 352 p.
- Walcott CD (1884) On the Cambrian Faunas of North America. Preliminary studies. United States Geological Survey Bulletin 10, 1–335. doi: 10.5962/bhl.ti tle.38396
- Walcott CD (1890a) Description of new forms of Upper Cambrian fossils. Proceedings of the U.S. National Museum 13, 267–79. doi: 10.5479/si. 00963801.13-820.267
- Walcott CD (1890b) The fauna of the Lower Cambrian or Olenellus Zone. Tenth Annual Report of the Director, 1888–1889. United States Geological Survey, 509–774. doi: 10.1017/s0016756800188594
- Walcott CD (1900) Lower Cambrian terrane in the Atlantic Province. Proceedings of the Washington Academy of Science 1, 301–99.
- Walcott CD (1910) Cambrian geology and paleontology. No. 6. Olenellus and other genera of the Mesonacidæ. Smithsonian Miscellaneous Collections 53, 231–441 (published 1934). doi: 10.1017/s0016756800113706
- Webster M (2009) Systematic revision of the Cambrian trilobite Bathynotus Hall, 1860, with documentation of new occurrences in western Laurentia and implications for intercontinental biostratigraphic correlation. *Memoirs of the Association of Australasian Palaeontologists* 37, 369–406.
- Webster M (2011) Trilobite biostratigraphy and sequence stratigraphy of the Upper Dyeran (traditional Laurentian "Lower Cambrian") in the southern Great Basin, USA. *Museum of Northern Arizona Bulletin* **67**, 121–54.
- Webster M, Gaines RR and Hughes NC (2008) Microstratigraphy, trilobite biostratinomy, and depositional environment of the "Lower Cambrian" Ruin Wash Lagerstätte, Pioche Formation, Nevada. *Palaeogeography, Palaeoclimatology, Palaeoecology* 264, 100–22. doi: 10.1016/j.palaeo.2008.04.002
- Westergård AH (1953) Non-agnostidean trilobites of the Middle Cambrian of Sweden. Sveriges Geologiska Undersökning Series C 46, 3–58.
- Westrop SR and Adrain JM (2016) Revision of Irvingella tropica Öpik 1963 from Australia and related species from North America: implications for correlation of the base of the Jiangshanian Stage (Cambrian, Furongian). *Australasian Palaeontological Memoirs* 49, 395–432.
- Westrop SR and Landing E (2011) Lower Cambrian (Branchian) eodiscoid trilobites from the lower Brigus Formation, Avalon Peninsula, Newfoundland, Canada. *Memoirs of the Association of Australasian Palaeontologists* 42, 209–62.
- Westrop SR, Landing E and Dengler AA (2018) Pseudocryptic species of the Middle Cambrian trilobite Eodiscus Hartt in Walcott, 1884, from Avalonian and Laurentian Newfoundland. *Canadian Journal of Earth Sciences* 55, 997–1019. doi: 10.1139/cjes-2018-0027
- Wiley EO (1979) An annotated Linnaean hierarchy, with comments on natural taxa and competing systems. Systematic Zoology 28, 308–37. doi: 10.2307/ 2412585
- Williams H (1964) The Appalachians in northeastern Newfoundland a two-sided symmetrical system. *American Journal of Science* 262, 1137–58. doi: 10.2475/ajs.262.10.1137
- Williams H (1969) Pre-Carboniferous development of Newfoundland Appalachians. In North Atlantic—Geology and Continental Drift (ed M Kay), pp. 32–89: American Association of Petroleum Geologists, Memoir 12. doi: 10.1306/m12367c3

- Williams M, Rushton AWA, Cook AF, Zalasiewicz J, Martin AP, Condon DJ and Winrow P (2013) Dating the Purley Shale Formation, Midland microcraton, England. *Geological Magazine* 150, 937–44. doi: 10.1017/ s0016756813000010
- Xiang L-W and Zhang T-R (1985) Description of the trilobites. In Stratigraphy and Trilobite Faunas of the Cambrian in the Western Part of Northern Tianshan, Xinjiang (eds J-B Wang, S-D Cheng, L-W Xiang & T-R Zhang), pp. 64–136: Ministry of Geology and Mineral Resources, Geological Memoirs (Series 2) 4. (in Chinese with English summary)
- Yang C, Bowyer FT, Condon DJ, Li X-H and Zhu M-Y (2023) New U-Pb age from the Shuijingtuo Formation (Yangtze gorges area) 2 and its implications for the Cambrian timescale. *Palaeogeography, Palaeoclimatology, Palaeoecology* 616, 111477. doi: 10.1016/j.palaeo.2023.111477
- Yuan JL, Zhao YL, Peng J, Zhu XJ and Lin JP (2009) On Cambrian genus Ovatoryctocara Tchernysheva, 1962 (Trilobita; Arthropoda) and its biostratigraphic significance. *Progress in Natural Science* 19, 213–21. doi: 10.1016/j.pnsc.2008.08.002
- Yuan JL, Zhu XJ, Lin JP and Zhu MY (2011) Tentative correlation of Cambrian Series 2 between South China and other continents. *Bulletin of Geosciences* 86, 397–404. doi: 10.3140/bull.geosci.1274
- Zhao Y, Jinliang J, Babcock LE, Guo Q, Peng J, Yin L, Yang X, Peng S, Wang C, Gaines RR, Esteve J, Tai T, Yang R, Wang Y, Sun H and Yang Y (2019) Global standard stratotype section and point (GSSP) for the conterminous base of the Miaolingian Series and Wuliuan Stage (Cambrian) at Balang, Jianhe, Guizhou, China. *Episodes* 42, 165–84. doi: 10.18814/epiiu gs/2019/019013
- Zhao Y, Yuan J, Peng S, Yang X, Peng J, Lin J and Guo Q (2006) A restudy of Oryctocephalus indicus (Reed, 1910). *Progress in Natural Science* 16, 1177–82. doi: 10.1080/10020070612330126
- Zhao Y-L, Yuan J-L, Esteve J and Peng J (2017) The oryctocephalid trilobite zonation across the Cambrian Series 2-Series 3 boundary at Balang, South China: a reappraisal. *Lethaia* 50, 400–6. doi: 10.1111/let.12227
- Zhao YL, Yuan JL, Guo QJ, Peng J, Yang XL and Esteve J (2015) Restudy of Ovatoryctocara Tchernysheva, 1962 from the Kaili Formation, Jianhe County, Guizhou, South China. Annales de Paléontologie 101, 193–8. doi: 10.1016/j.annpal.2015.06.001
- Zhao YL, Yuan JL, Guo QJ, Peng J, Yin LM, Yang YL, Wang CJ and Sun HJ (2014) Comments on some important issues concerning the establishment of GSSP for Cambrian Stage 5. *GFF* **136**, 333–6. doi: 10.1080/11035897.2014. 884629
- Zhao YL, Yuan JL, Peng SC, Babcock LE, Peng J, Guo QJ, Lin JP, Tai TS, Yang RD and Wang YX (2008) A new section of Kaili Formation (Cambrian) and a biostratigraphic study of the boundary interval across the undefined Cambrian Series 2 and Series 3 at Jianshan, Jianhe County, China with a discussion of global correlation based on the first appearance datum of Oryctocephalus indicus (Reed, 1910). Progress in *Natural Science* 18, 1549–56. doi: 10.1016/j.pnsc.2008.05.020
- Zhao YL, Yuan JL, Peng SC, Babcock LE, Peng J, Lin JP, Guo QJ and Wang YX (2007) New data on the Wuliu-Zengjiayan section (Balang, South China), GSSP candidate for the base of Cambrian Series 3. *Memoirs of Association of Australasian Palaeontologists* 33, 57–65. doi: 10.1080/ 03115510701586863