The JOURNAL of THE INSTITUTE OF NAVIGATION

OL. IX, NO. I	JANUARY	1956
The Place of Astrono	omy in Navigation	I
A Device to Determine Calculation LEO RANDIĆ	ine Position Rapidly Without	11
Acceleration Errors J. B. Parker	in Astro-navigation	17
The Submarine Mor Channel System A. H. W. ROBINSO		20
Hydrographic Surve	ys under the later Stuarts	47
An Analysis of the N F. LATHAM AND J.	7. F. B.	56
The Harries Course	and Bearing Indicator	65
Hariot's Meridional FRANK GEORGE	Parts	66
The Development of D. W. WATERS	the English and the Dutchman's Log	70
Record		89
Reviews		104

THE INSTITUTE OF NAVIGATION AT THE ROYAL GEOGRAPHICAL SOCIETY

1 KENSINGTON GORE LONDON SW7

JOHN MURRAY (PUBLISHERS) LTD., 50 ALBEMARLE STREET, LONDON wi

PRICE SEVEN SHILLINGS AND SIXPENCE

THE INSTITUTE OF NAVIGATION

Patron

H.R.H. THE DUKE OF EDINBURGH, K.G., K.T.

OFFICERS AND COUNCIL

President

Captain A. M. A. Majendie

Vice-Presidents

Captain M. E. Butler Bowdon, O.B.E., R.N.

Dr. G. E. R. Deacon, C.B.E., F.R.S.

Hon. Treasurer: Captain J. D. F. Elvish, O.B.E.

Chairman of the Technical Committee

Wing Commander E. W. Anderson, O.B.E., D.F.C., A.F.C.

Chairman of the Membership and Fellowship Committee Captain R. W. Ravenhill, C.B.E., D.S.C., R.N. (ret.).

Other Members of the Council

Squadron Leader D. Bower, M.B.E.,

A.F.C. Group Captain E. Fennessy, O.B.E.

Mr. D. O. Fraser

Mr. W. L. S. Harrison

Air Vice-Marshal J. W. F. Merer, C.B.

Mr. J. B. Parker

Commander P. G. Satow, D.S.C., R.N.

Mr. J. Vivian, D.S.O., D.F.C.

aptain C. J. Wynne-Edwards, D.s.c.

The directors of navigation at the Admiralty, the Air Ministry and the Ministry of Transport and Civil Aviation are invited to attend meetings of the Council as ex-officio members.

Executive Secretary: M. W. Richey. Assistant Secretary: Miss L. M. A. Tower

The Journal of the Institute of Navigation

THE Journal is published quarterly by the Institute and is edited by the Executive Secretary. It contains original papers contributing to the science of navigation, including those presented at meetings of the Institute together with the ensuing discussion. In addition the Journal includes a record of current navigational work, reviews of important books, and other matters of concern to those interested in navigation.

The Journal is free to all members of the Institute. It is sold to the public at seven shillings and sixpence per copy or, by subscription, at thirty-one shillings per annum (post free) and may be obtained through all booksellers and John Murray (Publishers) Ltd., 50 Albemarle Street, London W1. American subscriptions at \$1.50 per copy or \$6 per annum (post free).

Contributions, which are welcomed from both members and non-members, abould be addressed to the Editor.

Enquiries for advertising space should be addressed to the Institute offices.


The postal address of the Institute is:

The Institute of Navigation,


at The Royal Geographical Society,

1 Kensington Gore, London SW7.


Telephone: Kensington 5021.



Marconi himself was the first to apply his discovery to the safety of seafarers. His successors in the company he founded have vastly developed his initial research over the past half century. Marconi equipment in ships and shore stations today contributes to the accuracy of navigation, the efficient operation of both warships and merchantmen, and the comfort and convenience of those who trade and travel by sea and the forces which protect them. The mariner is warned of hazards, guided into safe channels and guarded from "the dangers of the sea and the violence of the enemy" by Marconi's.



MARCONI



from the largest to the smallest

Ships of every size rely on the Decca Navigator to provide them with continuous position information. This navigational service is a safeguard of the greatest value and an important factor in time and fuel economy.

THE DECCA NAVIGATOR

THE DECCA NAVIGATOR COMPANY LIMITED, 1-3 BRIXTON ROAD, LONDON S.W.9

THE Sestrel

SERVICE COMPASS



HENRY BROWNE & SON, LTD.
71 LEADENHALL STREET, LONDON, E.C.3

Telephones: Sales AVE 6060 Service AVE 2156
Head Office: BARKING, ESSEX

DIFFERENT SHIPS— DIFFERENT LONG SPLICES

-but only one 'Navigators Insurance'

The obvious and appropriate Company for the insurance of the property and liabilities of all professional and amateur NAVIGATORS.

Founded in 1921 under the chairmanship of the late Admiral Sir John Franklin Parry, K.C.B., we specialise in the Insurance requirements of all who are or were connected with the sea. We have added interest in their insurance problems in that the majority of our executive staff served, at one time, in the Royal Navy or Royal Merchant Navy. We offer impeccable security and are renowned for prompt and generous settlement of claims.

Classes of business transacted include: Fire, Accident, Marine Personal Effects (Ashore, Afloat and Airborne) Navigator's Indemnity (Sea and Air)

Consult your Broker or write for particulars:

THE NAVIGATORS AND GENERAL INSURANCE CO. LTD.


15/16 CULLUM ST., LONDON, E.C.3

Phone: MANsion 2121 Grams: Avigatinsu Fen London

A sure guide to a good ship



(Incorporating The Submarine Signal Co., London, Ltd.) WATFORD, HERTS.
Tel. 9241. Grams. "Sidbrownix, Watford"



NAVIGATIONAL INSTRUMENTS

The "HEZZANITH" Patent MARK VII

PROJECTOR BINNACLE AND COMPASS

By means of a series of optical elements an enlarged erect image of a portion of the card covering an arc of 40° in length is produced on a ground glass screen which is viewed in an adjustable plane mirror.

All stray light is effectively screened, and there is a completely unobstructed view of the card from above, permitting the normal use of an azimuth instrument by day or night.

Send for our special Projector Binnacle Leaflet (N1.55).

HEATH & COMPANY

(Incorporated with W. F. Stanley & Co. Ltd.)

NEW ELTHAM

LONDON, S.E.9

Phone: ELTHAM 3836

Cables: "Polaris, Souphone, London"

A 4910

ARINE RADAR has been installed n over 3 million tons of shipping

Member of the AEI group of companies

Old book—NEW LOOK

THE ART OF ASTRONOMICAL NAVIGATION

by S. M. BURTON

being the modernized version of the old favourite

A MANUAL OF MODERN NAVIGATION

BROWN, SON & FERGUSON, Ltd. 52-58, DARNLEY STREET, GLASGOW, S.I

Price 18/6

The Use of Radar at Sea

"Whatever happens the book will remain a milestone on the road of radar in its relation to shipping."—Hansa (Hamburg).

"An excellent book which fulfils admirably the function for which it was conceived. It should find a place in the chart-room bookcase of every radar-fitted vessel and in the private reference library of every navigator."

—Journal of the Honourable Company of Master Mariners.

"Well-balanced in all its parts; the authors have succeeded in never losing sight of the main purpose of the book, which is to be a guide for the use of radar at sea.... The wording is so clear and simple that it gives the reader confidence."—International Hydrographic Bulletin.

"Any officer whose ship is fitted with radar would do well to study this thorough treatise upon the subject."—The Marine Observer.

"There can be no doubt that a copy placed on board any radar-fitted ship would pay dividends."—Shipping World.

"There should be a place for it on the bookshelves of all those who use radar at sea."—The Seafarer.

"Will never have a chance to become dusty on the bookshelf of either the radar operator or the knowledgeable enthusiast."—Lloyd's List.

"An excellent handbook for the navigator."—Navigation (Paris).

"Undoubtedly as a textbook the work stands alone."

-Merchant Navy Journal.

Royal 8vo.

270 pp.

30s.

Published for THE INSTITUTE OF NAVIGATION by

HOLLIS & CARTER 25 Ashley Place, London, S.W.I



Deflection : Electrostatic,	TYPICAL		ОРЕ	OPERATING CONDITIONS		
symmetric or asymmetric V _h : 6.3 volts. I _h : 0.3 amp. Base: B14A.	V _{a3}	V _{a2}	Val	V _g -25 to -70V	Deflection Sensitivity	
	_		1,800V		S _x	Sy
					0.19mm/V	0.21 mm/V

The DG 16-21 has a green luminescent medium persistence screen. Versions with other screens are contemplated and your comments are invited.




Mullard



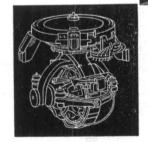
MULLARD LTD., COMMUNICATIONS & INDUSTRIAL VALVE DEPT., CENTURY HOUSE, SHAFTESBURY AVENUE, LONDON, W.C.2

MVT 173



The measure

of reliability...



Sperry precision is no accident. There are cases on record where the same sensitive element has been in use for more than a quarter of a century. Sperry precision is the outcome of pure and applied research, practical development and long manufacturing experience—and it is a measure of the reliability of the Mark XIV Compass, for example, that 21.3 per cent of the cost of its manufacture is directly attributable to inspection and test.

SPERRY MARINE NAVIGATIONAL EQUIPMENT

SPERRY GYROSCOPE COMPANY LIMITED · GREAT WEST ROAD · BRENTFORD · MIDDLESEX

"DURING NINE-WEEK VOYAGE NO ADJUSTMENTS OR REPAIRS WERE MADE"

says Radio Officer J. S. Dalton - S.T. "NORTHERN SCEPTRE"




"At times on this salt fishing trip, ship echoes were observed at 30 miles showing strongly, these being of about 1,500 tons. Land was also seen at this range, also strongly. This coastline was very broken, being composed of small islands 200-300 feet high, though many were lower than this. These being known bad 'radar targets'. Generally this coast showed well at 20 miles. The radar was used for picking up Esbjerg approaches.

The harbour approaches being made by radar first on the 15 miles range, the coast being sandy. The channel being marked by small buoys which were picked up very well at 5 to 6 miles and showing in a straight line.

During the voyage of nine weeks no adjustments or repairs were made of any sort, the equipment proving highly reliable and capable of running long periods.

My opinion of the 212 is that it is a highly satisfactory radar."



Although Decca Radar is serving the mariner in many thousands of ships of all nations, there are occasions when its value under exceptionally bad conditions is of such significance that our users are pleased to write and tell us. In the belief that this is really worthwhile testimony, we present this series of factual incidents in the use of Decca Radar at sea.

FULL PERFORMANCE RADAR




OVER 4,500 INSTALLATIONS

DECCA RADAR LIMITED • LONDON • ENGLAND

® DR 12d .

Every ship in this picture relies on KELVIN HUGHES

Taken from the foredeck of the British India Company's "Chilka", this picture shows a typical scene in the Royal Albert Dock, London. Like the "Chilka" herself, every ship shown has Kelvin Hughes equipment on board. Radar, Echo Sounders, Pneumercator Gauges, Stress and Stability Indicators . . . these are some of the Kelvin Hughes Instruments to be found among this representative gathering of deepsea vessels. More than half these ships use the Kelvin Hughes Chart Correction Service, and they all rely on Kelvin Hughes Compasses, Sextants, Chart Instruments, etc., to assist in maintaining high standards of navigational efficiency.



The ships, left to right, are:-

* S.S. Suffolk (Federal Line)

* S.S. Miahar (Brocklebank Line)

* S.S. City of Hull (Ellerman Line)

* S.S. Kenya (British India Steamship Co.)

* S.S. Pinjarra (P. & O. Steamship Co.)

* S.S. Martand (Brocklebank Line)

* S.S. Indian Importer (India Steamship Co.) * S.S. Jamaica Producer (Jamaican Line)



KELVIN & HUGHES (MARINE) LTD., 99 FENCHURCH ST., LONDON EC3



A. M. A. Maiendie elected President of the Institute on 19 October 1955.