The JOURNAL of THE INSTITUTE OF NAVIGATION

olume VII	Number 2	April 1954
Continuous Plotting of Position Lines		111
D. H. SADLE	R	
Navigation on the New Zealand Air Race		120
Members of	THE R.A.F. TEAM	
Jean Rotz and the Marine Chart		136
E. G. R. TA		
Methods of Air and Surface Navigation		144
A COMPARIS	on of Methods	
Exploration of the Deep Sea		165
G. E. R. DE	ACON	
The Reduction of Sea and Rain Clutter		175
J. CRONEY		
A Racon for Reception by Civil Marine Radars		181
C. RANDALL		
A Beacon for Ship Identification		187
A. L. P. Mii		
Forum: The Accuracy of Astronomical Observations at Sea		e a 195
	ion and Oceanography	198
	nd Compass Bearing	200
	nd Collision at Sea	202
	Margetts	204
	yoll' and the Bearing-dial	205
Record		209
Reviews: Maps		214
	Sea Sailing	215
Atlantic Adventurers		215
The Spirit of St. Louis		216
Correspondence		217

THE INSTITUTE OF NAVIGATION

AT THE ROYAL GEOGRAPHICAL SOCIETY

1 KENSINGTON GORE LONDON SW7

JOHN MURRAY (PUBLISHERS) LTD., 50 ALBEMARLE STREET LONDON WI

PRICE SEVEN SHILLINGS AND SIXPENCE

THE INSTITUTE OF NAVIGATION

Patron

H.R.H. THE DUKE OF EDINBURGH, K.G.

OFFICERS AND COUNCIL

President

D. H. Sadler, O.B.E.

Vice-Presidents

Air Chief Marshal the Hon. Sir Ralph Cochrane, G.B.E., K.C.B., A.F.C. Captain F. J. Wylie, R.N. (ret.)

Hon. Treasurer: Francis Chichester

Chairman of the Technical Committee

Wing Commander E. W. Anderson, O.B.E., D.F.C., A.F.C.

Chairman of the Executive Committee: Captain G. C. Saul

Other Members of the Council

Dr. R. d'E. Atkinson

Captain J. D. F. Elvish, O.B.E.

Squadron Leader D. Bower, M.B.E.

Group Captain E. Fennessy, O.B.E.

Commander A. M. Coleman, O.B.E., D.S.C., R.N. (ret.)

A. H. Jessell

Vice-Admiral Sir Archibald Day, K.B.E., C.B., D.S.O.

Captain A. M. A. Majendie

Dr. G. E. R. Deacon, F.R.s. Captain G. W. Wakeford, M.B.E.

The directors of navigation at the Admiralty, the Air Ministry and the Ministry of Transport and Civil Aviation are invited to attend meetings of the Council as ex-officio members.

Executive Secretary: M. W. Richey. Assistant Secretary: Miss L. M. A. Tower

The Journal of the Institute of Navigation

The Journal is published quarterly by the Institute and is edited by the Executive Secretary. It contains original papers contributing to the science of navigation, including those presented at meetings of the Institute together with the ensuing discussion. In addition the Journal includes a record of current navigational work, reviews of important books, and other matters of concern to those interested in navigation.

The Journal is free to all members of the Institute. It is sold to the public at seven shillings and sixpence per copy or, by subscription, at thirty-one shillings per annum (post free) and may be obtained through all booksellers and John Murray (Publishers) Ltd., 50 Albemarle Street, London W1. American subscriptions through Transatlantic Arts Inc., Hollywood-by-the-Sea, Florida, at \$1.50 per copy or \$6 per annum (post free).

Contributions, which are welcomed from both members and non-members, should be addressed to the Editor.

Enquiries for advertising space should be addressed to the Advertising Manager.

The postal address of the Institute is:

The Institute of Navigation,

at The Royal Geographical Society,

1 Kensington Gore, London SW7.

Telephone: Kensington 5021.

The MARCONI RADIOLOCATOR IV





Power is vital if radar is to pick out all it should in clear, defined detail. That is why the Radiolocator IV has been given the greatest effective radiated POWER of all British Marine Radar Equipment.

This ensures two navigational essentials:

Better target response at long ranges Target clarity through short range clutter

Radiolocator IV is now in full production and immediately available, so there is no need to have anything less than the BEST.

- The first British Marine Radar to have automatic switching of transmitter pulse lengths and receiver bandwidths.
 - The first British Automatic self-alignment of scanner and P.P.I.
- automatic switching Type-tested and approved by Minof transmitter pulse istry of Transport.
 - Rental-maintenance contracts available if desired.

MARCONI Radiolocator IV

with world-wide service in over 200 ports

THE MARCONI INTERNATIONAL MARINE COMMUNICATION CO. LTD.

Marconi House, Strand, London, W.C.2. Tel: TEMple Bar 1577. Grams: Thulium, Estrand, London



NAVIGATIONAL INSTRUMENTS

The "HEZZANITH" Patent MARK VII

PROJECTOR BINNACLE AND COMPASS

By means of a series of optical elements an enlarged erect image of a portion of the card covering an arc of 40° in length is produced on a ground glass screen which is viewed in an adjustable plane mirror.

All stray light is effectively screened, and there is a completely unobstructed view of the card from above, permitting the normal use of an azimuth instrument by day or night.

Send for our special Projector Binnacle Leaflet (NJ.53).

HEATH & COMPANY

(Incorporated with W. F. Stanley & Co. Ltd.)

NEW ELTHAM - LONDON, S.E.9

Phone: ELTHAM 3836


Cables: "Polaris, Souphone, London"



THE BRITISH THOMSON-HOUSTON CO. LTD · RUGBY · ENGLAND

Member of the AEI group of companies A 4684

Navigation by SPERRY



by Sea - - - or Air

Sperry equipment facilitates accurate navigation along the ocean and air routes of the world, making a notable contribution to efficient operation.

SPERRY Marine and Aeronautical Compasses and Navigational Equipment

THE SPERRY GYROSCOPE CO LTD. GREAT WEST RD., BRENTFORD, MIDDX.

THE "Sestrel"

SERVICE COMPASS



HENRY BROWNE & SON, LTD.
71 LEADENHALL STREET, LONDON, E.C.3

Telephones: Sales AVE 6060 Service AVE 2156
Head Office: BARKING, ESSEX

Hutchinson's

Published Recently

MAPS AND THEIR MAKERS

AN INTRODUCTION TO THE HISTORY OF CARTOGRAPHY

G. R. Crone

"No more reliable or more readable short history of maps has yet been published in any language."

7 maps

NEW STATESMAN AND NATION

PORTS AND HARBOURS

F. W. Morgan

"The book is an excellent general introduction to the subject."

12 maps

THE ECONOMIST

Each volume 8s. 6d. net.

University Library

DIFFERENT SHIPS— DIFFERENT LONG SPLICES

- but only one 'Navigators Insurance'

The obvious and appropriate Company for the insurance of the property and liabilities of all professional and amateur NAVIGATORS.

Founded in 1921 under the chairmanship of the late Admiral Sir John Franklin Parry, K.C.B., The Navigators and General specialise in the Insurance requirements of all who are or were connected with the sea. We have added interest in their insurance problems in that the majority of our executive staff served, at one time, in the Royal Navy or Royal Merchant Navy. We offer impeccable security and are renowned for prompt and generous settlement of claims.

Classes of business transacted include:

Fire, Accident, Marine

Personal Effects (Ashore, Afloat and Airborne)

Vachts and Motor Boats

Pilot's Public Liability

Navigator's Indemnity (Sea and Air)

Aircraft (Hull and Cargo)

Consult your Broker or write for particulars:


THE NAVIGATORS AND GENERAL

INSURANCE COMPANY LIMITED

15/16 CULLUM STREET, LIME STREET, LONDON, E.C.3

Telephone: MANsion 2121

Telegrams: Avigatinsu Fen London



The Deccaplot put an end to all that in April.

or try to do the job on the face of the tube -

which was unsatisfactory in many ways besides parallax.

Or take the matter of radar display on the open bridge either on a small vessel without wheelhouse or on a ship which required an additional display in the open. There simply was not a display to be had that would stand the weather.

The Decca Type 4207 waterproof display supplied the answer to that one in May. Or — to become a trifle more technical — take the selection of pulse length.

Everyone knew perfectly well that you needed a long pulse (1.0 microsecond) for good painting of poor targets or those at extreme range; and a short pulse (0.1 microsecond) for discrimination. But even the best informed authorities considered that such a

combination in one set was not commercially practicable.

Well, in September the Decca 45 appeared with just that ten to one pulse length ratio (h.r.p.), which in combination with a number of other advances in design carried the usefulness of radar as a navigational aid a very long stride forward.

In themselves not a bad year's work... Add a new storm warning radar; a new range of instruments for microwave laboratories; an entirely new type of radar landing aid for aircraft; and you have some idea of what we are talking about when we say . . .

DECCA Radar shows the way ahead

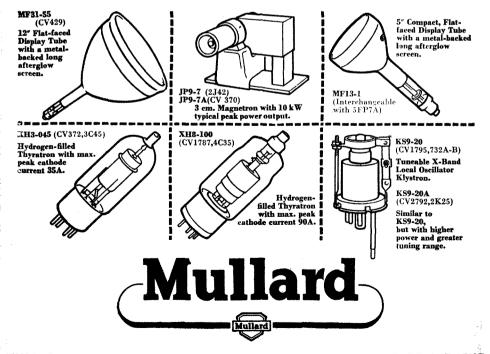
MARCONI marine beacons and navigational aids



FOR NAVIGATIONAL RADAR

Valves and display tubes specially designed by Mullard for navigational radar are produced with the advantage of vast experience in the manufacture of valves and tubes for television and the many branches of electronics.

This special radar series has recently been extended by the addition of two new valves, the KS9-20A Klystron and XH3-045 Thyratron. All types whose alternative numbers are American are directly interchangeable with their American counterparts and are tested to the same standards. Full technical information, including characteristic curves on the whole series will be gladly forwarded on receipt of your request.



MULLARD LTD COMMUNICATIONS AND INDUSTRIAL VALVE DEPARTMENT
CENTURY HOUSE———SHAFTESBURY AVENUE———LONDON W.C.2

MYT ISIA

The Elements of Navigation

By C. H. COTTER, M.I.N., F.R.A.S., M.B.A.A., M.S.N.R.

A very thorough treatment of the principles of navigation, in six parts, covering Mathematics, the Sailings, Coastal Navigation, General Astronomy, Nautical Astronomy and Instruments. A knowledge of elementary algebra and geometry is assumed, but trigonometry is explained from the start. A generous measure of examples and worked solutions is given throughout the text and exercises are given at the end of most chapters. For naval cadets and all students of sea navigation.

40/- net.

SIR ISAAC PITMAN & SONS LTD.

Parker Street, Kingsway, London, W.C.2.



S. G. BROWN LTD.

SHAKESPEARE STREET, WATFORD, HERTS


Telephone: WATFORD 7241

Telegrams:
SIDBROWNIX, WATFORD

THE SUBMARINE SIGNAL CO. (LONDON) LTD.

SHAKESPEARE STREET, WATFORD, HERTS

Telephone: WATFORD 7241 Telegrams: SUBMARINOS, WATFORD



The NEW RADAR with a 50 MILE searcher scale

Maintaining leadership in development of scientific aids to navigation Kelvin Hughes introduce the new Type 2c Marine Radar, which provides higher standards in all-round performance than ever before.

OUTSTANDING FEATURES

Range The well-known technical advantages of Kelvin Hughes Tilted Parabolic Cylinder Scanner are combined with more powerful transmission technique. The scale range is extended so that suitable targets within a 50 miles radius can be displayed on the 12" diameter P.P.I. screen.

Definition The high definition associated with Kelvin Hughes radar display is outstanding on all ranges. Bearing discrimination of 1.3° is achieved with Type 2c.

Reliability Least possible number of expendable components, low working voltage of units, and high safety factor in all insulation, ensure maximum trouble free working hours.

Economy The new high standards of all-round radar performance achieved with Kelvin Hughes Type 2c equipment are offered with no increase in current prices.



Σ**KH**>

KELVIN HUGHES
THE TWO GREATEST NAMES IN NAVIGATION

TYPE 2C RADAR

KELVIN & HUGHES (MARINE) LIMITED, 99 FENCHURCH ST., LONDON, E.C.3