### The IOURNAL of INSTITUTE NAVIGATION

OL. 21, NO. 3	July	196
The Journals of Captain James Co. G. S. Ritchie	ook	2 50
Navigation in the Days of Captain E. G. R. TAYLOR	n Cook	250
Temperature Frequencies Near th	e Flight Level of S.S.T. Aircraft	233
The Luminous Intensity and Rang P. BLAISE AND P. PÉTRY	ge of Lights	285
Radar Training for Blind Pilotage	<b>*</b>	297
The Crisis in the Increase of Toni	nage	305
Groundings A. VAN DE REE		320
Radar Navigation Simplified W. F. BRAMHILL		337
Some Human Factors of Aircraft A High Ground H. P. RUFFELL SMITH	Accidents Involving Collision with	354
	FORUM	
The Ethics of Using Large Tanker J. F. KEMP	'S	364
The Metrication of Navigation C. H. COTTER		366
Line of Position from a Horizonta  J. C. SEDDON	il Angle	367
Reviews		370
Correspondence		374

#### THE NAVIGATION INSTITUTE OF

ROYAL GEOGRAPHICAL SOCIETY KENSINGTON GORE LONDON SW7

JOHN MURRAY (PUBLISHERS) LTD., 50 ALBEMARLE STREET, LONDON wi

#### THE INSTITUTE OF NAVIGATION

Patron

H.R.H. THE PRINCE PHILIP, DUKE OF EDINBURGH, K.G., K.T.

OFFICERS AND COUNCIL 1967-8

President
Professor A, Stratton

Vice-Presidents

Captain A. F. Dickson

Air Vice Marshal D. C. McKinley, C.B.E., C.B., D.F.C., A.F.C.

Honorary Treasurer
Captain M. E. Butler Bowdon, O.B.E., R.N.

Chairman of the Technical Committee
G. E. Beck

Chairman of the Membership and Fellowship Committee
D. H. Sadler, O.B.E.

Other Members of Council

J. H. Beattie
Air Commodore D. Bower, O.B.E., A.F.C.
W. O. Broughton
Captain W. R. Colbeck, R.N.R. (Ret.).
Captain R. Hart, C.B.E., D.S.O., D.S.C.,
R.N. (Ret.).

F. A. Haworth
Captain G. A. B. King
Commander G. V. Parmiter, R.N. (Ret.).
Rear Admiral G. S. Ritchie, C.S., D.S.C.
H. E. Smith

Executive Secretary: M. W. Richey
Deputy Secretary: Sqn. Ldr. K. H. Houghton, D.F.C.

#### The Journal of the Institute of Navigation

THE Journal is published quarterly by the Institute and is edited by M. W. RICHEY. It contains original papers contributing to the science of navigation, including those presented at meetings of the Institute together with the ensuing discussion. In addition the Journal includes a record of current navigational work, reviews of important books, and other matters of concern to those interested in navigation. The views expressed in the Journal are not necessarily those of the Institute, or of any organization or department to which the authors may belong. In the case of some papers Crown Copyright may be reserved.

The Journal is issued free to all members of the Institute. It is sold to the public at thirty shillings per copy or, by subscription, at one hundred and twenty-five shillings per annum (post free) and may be obtained through all booksellers and John Murray (Publishers) Ltd., 50 Albemarle Street, London W1.

Contributions, which are welcomed from both members and non-members, should be addressed to the Editor.

Enquiries for advertising space should be addressed to the Institute offices. The postal address of the Institute is:

The Institute of Navigation,
at The Royal Geographical Society,
t Kensington Gore, London SW7.


Telephone: Kensington 5021

#### TEPERRY RAND

#### R.M.S. QUEEN ELIZABETH II

For Pritain's finest ship the finest Navigational Equipment






## MARCONI DOPPLER OPERATES INTERNATIONALLY

Aircraft of seventeen intercontinental airlines navigate the air routes of the world with Marconi AD560 Doppler, the most reliable and accurate civil Doppler navigator in service today

Marconi AD560 is fitted to the jet fleets of:

BOAC
Qantas
Air India
South African Airways
TAP
Air New Zealand
Malaysia-Singapore Airlines
Iraqi Airways
East African Airways
Ghana Airways
Caledonian.Airways
Kuwait Airways

and has been selected for the prototypes of the SST Concorde



#### Europe's largest manufacturer of airadio equipment

The Marconi Company Limited Aeronautical Division Basildon, Essex, England

AN ENGLISH ELECTRIC COMPANY LTD/A722

Oil surrounds you – wherever you are. Your drip-dry shirts, your plastic macs, your waterproof caps, your composite soles on your composite shoes, buttons, ties and zips; oil surrounds you. BP scientists have learnt

Oil surrounds you – wherever you are. Your drip-dry materials for all these products. Shirts, your plastic macs, And thousands of others.



BP serves a world on the move.

## You are surrounded by oil!



#### The Institute of Navigation

#### INSTITUTE PUBLICATIONS

#### The Use of Radar at Sea

A Handbook on Marine Radar. (New edition in preparation.)

#### **Observational Errors**

An elementary account of the ideas behind the statistical theory of errors, by E. W. Anderson & J. B. Parker. (John Murray, 5s.)

#### The Geometrical Seaman

An illustrated work on early navigational instruments, by E. G. R. Taylor & M. W. Richey. (Hollis & Carter, 30s.)

#### The Mathematical Practitioners of Tudor and Stuart England

by E. G. R. Taylor. (Cambridge University Press, 70s. Members 55s. plus 2s. postage.)

An account of the ideas, instruments and methods in navigation and surveying between 1485 and 1715 with lists of the mathematical practitioners with biographical notes and details of their work.

#### The Mathematical Practitioners of Hanoverian England

by E. G. R. Taylor. (Cambridge University Press, 84s. Members 63s. plus 2s. postage.)


This book, a sequel to the earlier volume, takes the story up to 1840, by which time the independent mathematical practitioner had virtually disappeared, absorbed into the large firm or organization as a consequence of industrial and social change.

#### The Separation of Traffic at Sea

A Working Group Report

(5s.)

from The Institute of Navigation
1 Kensington Gore, London SW7



The accent throughout Smiths Industries
Aviation Division is heavily on future flight
requirements — confidential of course. But
design secrets at Smiths Industries are
frequently revealed as technological
triumphs. For their research and
development programmes they spend
£2½ million annually. Of the 5,000 personnel,
in design trends.

a quarter work solely on experimental projects in flight control, automatic landing, fuel gauging, and general instrumentation. Over 300 airlines and air forces, all users of Smiths aviation equipment, constantly look to Smiths Industries Aviation Division for leadership in design trends.



#### SMITHS INDUSTRIES LIMITED

#### **AVIATION DIVISION**

Kelvin House, Wembley Park Drive, Wembley, Middx.
Wembley 8888 Airspeed Wembley Telex 25366
Associated Companies in Toronto, New York, Sydney and Melbourne.

Flight control systems • General instruments and components • Fuel gauging equipment • Engine equipment

#### 'NAVIGATION, U.S.

Navigation, the quarterly Journal of the American Institute of Navigation, is available to members of this Institute at a reduced subscription of £1 a year. Volume 15, No. 1 (Spring 1968) contains the following

DEEP SUBMERGENCE NAVIGATION

Joseph A. Cestone

PRACTICAL ASPECTS OF MERCHANT MARINE NAVIGATION Commander Alfred E. Fiore, U.S.M.S.

GEODETIC POSITIONING AT SEA Andrew C. Campbell

NAVIGATION IN VIETNAMESE WATERS Lt.-Commander John D. Rohrbough, U.S.N.

ELECTRONIC AGE IN OCEANOGRAPHY Angelo A. Ferrara

TRACK, POSITION, AND COURSE OF CHARTING Commander Alfred C. Holmes, U.S.E.S.S.A.

INERTIAL NAVIGATION Dr. Robert C. Duncan

GREAT CIRCLE SAILING (GRAPHIC SOLUTION)

William M. Fraser

THE RADIO SEXTANT E. O. Frye, G. E. Chadima, K. L. Wallace, and G. R. Marner

GYRO WANDER CORRECTION BY PERIODIC REVERSALS OF GYRO SPIN, PART 1 Norman E. French

AIR NAVIGATION TRENDS Alexander B. Winick

A.B.C.'S OF RENDEZVOUS

Alan M. Schneider

AIRCRAFT POSITION DETERMINATION: A MODERN VIEW OF REQUIREMENTS John E. Gaffney, Jr. and Dan C. Ross

CANONICAL PARAMETERS FOR TRILATERATION ERROR ANALYSIS Bin-Lun Ho

THE INSTITUTE'S PROFESSIONAL FILE

Reviews of Recent Books

#### ROYAL GEOGRAPHICAL SOCIETY

#### REPRODUCTIONS OF EARLY MAPS-VII

#### Early Maps of the British Isles

A.D. 1000 — A.D. 1579

Collotype facsimiles of twenty manuscript and printed maps with an Introduction and Notes by

G. R. Crone, M.A.

Librarian and Map Curator, R.G.S.

15 Collotype plates in a portfolio, 21" × 16½".

The twenty maps, manuscript and printed, have been chosen to illustrate the development of the map of the British Isles from the Cotton world map of circa A.D. 1000 to the general map in Christopher Saxton's county atlas of England and Wales, A.D. 1579. They thus extend from the earliest rudimentary manuscripts to the decorative printed maps of the Tudor period. Among the MSS, are several not hitherto generally available which have been included through the cooperation of the Trustees of the British Museum.

Price 358. plus postage: Inland 4/6, Overseas according to destination.

#### **USEFUL BOOKS ON NAVIGATION**

#### AND SHIPPING LAW

#### NICHOLLS'S SEAMANSHIP AND NAUTICAL KNOWLEDGE

By CHARLES H. BROWN, F.R.S.G.S., Extra Master 48/-

Per post **52/6** 

#### BASIC SEAMANSHIP (FOR BEGINNERS AT SEA)

By COMMANDER PETER CLISSOLD, R.N.R. (Rtd.)
21/-

Per post 21/10

#### RADAR OBSERVER'S HANDBOOK

By WILLIAM BURGER, M.Sc. (Wales), Extra Master 34/-

Per post 35/2

#### **BUSINESS AND LAW FOR THE SHIPMASTER**

By CAPTAIN F. N. HOPKINS, M.I.N., Extra Master 90/-

Per post 94/6

#### **MERCHANT SHIPPING ACTS**

By CAPTAIN W. V. J. CLARKE, D.S.C. 40/-

Per post 43/-

#### SHIPBROKERS AND THE LAW

By E. J. EDWARD, L.L.B. (Lond.) 30/-

Per post 30/10

#### LAW AND PRACTICE OF SEA TRANSPORT

By CAPTAIN L. F. H. STANTON, A.M.Inst.T.

63/-

Per post 66/-

Catalogue "N", giving further titles and details, free on request.

#### BROWN, SON & FERGUSON, LTD.,

52 DARNLEY STREET, GLASGOW, S.1.

# TORAN TORAN TORAN

hydrography
oceanography
oceanography
dredging control
airborne surveys
airborne surveys
geophysical operations



DIVISION RADIOLOCALISATION

50, Rue Fabert - Paris 7° - France
Tél: (1) 468-46-24

## THE INTERNATIONAL HYDROGRAPHIC BUREAU

Avenue Président J. F. Kennedy, MONACO

publishes

twice a year, in January and July, an English and a French edition of

## THE INTERNATIONAL HYDROGRAPHIC REVIEW

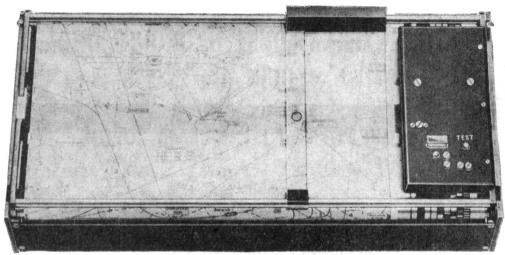
This publication contains articles of topical interest on hydrography, hydrographic surveying and related techniques.

Each volume contains an average of 160 pages,  $18 \times 27$  cm., and numerous illustrations.

Price per number \$6 (U.S.), post free.

Orders should be sent direct to the Bureau's Headquarters in Monaco, but payments can be made to the Bureau's account at Barclays Bank Ltd., Chief Foreign Branch, 152–156 Upper Thames Street, London, E.C.3.

A reduction of 30% on the price quoted is allowed to booksellers. The same reduction is granted to government offices and to naval or merchant marine officers of the Bureau's Member States, provided the order is sent direct to the Bureau.




Mk.6A DISPLAY HEAD

## The only thing this pictorial display lacks is serious competition.

The Mk. 6A Display Head represents Decca's 18 years of experience in pictorial display systems. In those 18 years Decca systems have logged over 3 million flying hours. The Decca/Omnitrac system, of which this display head is part, accepts VOR/DME, Doppler and Inertial as well as Hyperbolic inputs, all processed and fed to the display head by the Omnitrac computer. The system also provides bearing and distance and ETA read out to any selected point, autopilot coupling, L/R indication and it also solves the problem of circling approaches. Everything, first to last, is automatic and so reduces flight deck workload. Decca/Omnitrac is the only completely 'fail-safe' closed loop system and out-performs all rivals.

#### DECCA

THE DECCA NAVIGATOR COMPANY LIMITED · LONDON



Portrait of Captain Cook

By John Webber