THE AMERICAS
75:4/October 2018/609-638
COPYRIGHT BY THE ACADEMY OF
AMERICAN FRANCISCAN HISTORY
doi:10.1017/tam.2018.3

CONTESTED CONQUESTS: African Maroons and the Incomplete Conquest of Hispaniola, 1519–1620

n July 13, 1571, King Philip II of Spain, via a real cédula, authorized the Audiencia of Santo Domingo to enact plans to "conquer" a community of African cimarrones (maroons, runaway slaves) located about 36 miles from the city of Santo Domingo. The king offered to those who ventured forth compensation in the form of the cimarrones they captured as slaves. At face value, the substance of this order was not particularly unique. Since the 1520s, runaway African slaves had formed maroon communities in remote regions bordering Spanish conquests. By the 1570s, African maroons could be found in practically every part of Spanish America.² The uniqueness of Philip's order comes from the choice of language, in particular the decision to label the expedition a conquest. In most cases, the monarch or his officials used words like 'reduce' (reducir/reducciones), 'pacify' (pacificar/pacificación), 'castigate' (castigar), or 'dislodge' (desechar) to describe the goal of such campaigns. By describing an anti-maroon campaign as a conquest, this cédula went against the dominant Spanish narrative of the sixteenth century, in which resistance, especially by Africans or native groups, signified a punctuated disturbance of an ostensibly stable and coherent postconquest colonial order. The wording of the cédula, and the maroon movements to which it responded, explicitly link anti-maroon campaigns to the process of Spanish conquest. This article

The archival research that contributed to this article was supported by a University of Kansas New Faculty General Research Fund award and a KU General Research Fund award as well as a Franklin Research Grant from the American Philosophical Society. I am very grateful for the helpful comments and suggestions provided by the editorial board for *The Americas* and the two anonymous reviewers.

^{1. &}quot;Real cédula sent to the president and oidores of the Audiencia de Santo Domingo," July 13, 1571, Archivo General de Indias [hereafter AGI], Santo Domingo 899, L. 2, fol. 178v.

^{2.} Jean-Pierre Tardieu, Cimarrones de Panamá: la forja de una identidad afroamericana en el siglo XVI (Madrid: Iberoamericana Editorial, 2009); Charles Beatty-Medina, "Caught Between Rivals: The Spanish-African Maroon Competition for Captive Indian Labor in the Region of Esmeraldas During the Late Sixteenth and Early Seventeenth Centuries," The Americas 63:1 (2006); Carlos Esteban Deive, La esclavitud del negro en Santo Domingo, 2 vols. (Santo Domingo: Museo del Hombre Dominicano, 1980), 2:439–441; Carlos E Guillot, Negros rebeldes y negros cimarrones: perfil afroamericano en la historia del Nuevo Mundo durante el siglo XVI (Buenos Aires: Librería y Editorial "El Ateneo," 1961), 136; Colin A. Palmer, Slaves of the White God: Blacks in Mexico, 1570–1650 (Cambridge: Harvard University Press, 1976), 122.

suggests that Spanish-maroon contestation on Hispaniola should be construed as an integral piece of a prolonged and often incomplete Spanish conquest. More importantly, this reevaluation of the conflict reveals maroons to be conquerors in their own right.

The English word 'maroon' derives from the Spanish *cimarrón*. Dating from the earliest years of Spanish settlement in the Caribbean, cimarrón could be applied to indigenous groups, Africans, and even livestock that had 'gone wild' or fled outside of Spanish control. The word derives from the Taino root *simara* meaning arrow. Within decades after contact, Spaniards had appropriated a derivation, *simaran*, meaning 'wild, savage, gone astray,' as cimarrón.³ On Hispaniola, the first significant use of the term came in 1519 when an indigenous leader, Enrique, fled with members of his community to a remote region named the Bahoruco where they lived outside Spanish control for over a decade. In the years that followed, runaway slaves who chose to establish themselves in remote communities came to be known as cimarrones.

Marronage constitutes one of several forms of resistance to the institution of slavery. Scholars divide marronage into two forms: 'petit marronage' and 'grand marronage.' Slaves engaging in petit marronage typically fled for short periods, individually or in small groups. Absences lasted days to weeks, and slaves often returned of their own accord. Grand marronage differed from petit marronage in scale and intent: it involved large groups of slaves, who having fled slavery, banded together to form autonomous communities.

This article examines African individuals who engaged in both forms of marronage. In looking back at sixteenth-century Hispaniola, the division between petit and grand marronage appears blurry. Spanish sources often use negros cimarrones (black maroons), negros alzados (black rebels), and negros huidos (runaway blacks) to refer to Africans who had fled Spanish masters and resisted recapture, at times interchangeably. The first two terms correspond to manifestations of grand marronage, whereas the third is more commonly associated with petit marronage. Sadly for the historian, the documents do not allow for fine-grained differentiation between slaves engaged in short-term

^{3.} Carlos Esteban Deive, Los guerrilleros negros (Santo Domingo: Fundación Cultural Dominicana, 1989), 11–12.

^{4.} See John K. Thornton, Africa and Africans in the Making of the Atlantic World, 1400–1800, 2nd ed. (Cambridge; New York: Cambridge University Press, 1998), 272–303.

^{5.} Arrom and Arévalo describe the two types of maroons as "cimarrones simples, nómadas o errantes," a category synonymous with petit marronage, and "cimarrones sedentarios o apalencados" a category indicative of grand marronage. José Juan Arrom and Manuel Antonio García Arévalo, Cimarrón (Santo Domingo: Ediciones Fundación García-Arévalo, 1986), 34.

^{6.} In some contexts, this type could also refer to individual flight of extended duration.

flight and those seeking a more permanent escape. Moreover, the documents suggest that on Hispaniola petit marronage could transition into grand marronage quite fluidly as individual slaves or small groups became incorporated into long-standing maroon communities. Consequently, in order to assess marronage in its varied forms I use the term maroon to refer to individuals engaged in both forms of flight.

This article challenges traditional assumptions about slavery, slave resistance, and colonialism. Most scholars of maroons on Hispaniola and elsewhere view marronage as a problem of colonialism, not a problem of conquest.⁸ Following this view, African slaves were colonial subjects, forcibly brought into the Americas through the developing transatlantic slave trade. Within the colonial setting, marronage represented a powerful form of resistance to the colonial institution of slavery and its abusive and dehumanizing assault on the enslaved. While this view honors the economic, social, and cultural forces that brought Africans to the Americas and contributed to their resistance, such an interpretation overlooks the reality that once outside of Spanish control African maroons established self-governing, autonomous communities—and at times kingdoms—that challenged the attempted consolidation of Spanish conquests. Importantly, this article expands our understanding of marronage by suggesting that such activities embodied both a form of resistance and, at least in some contexts, an act of conquest.

In reconfiguring Spanish-maroon conflict as part and parcel of the Spanish conquest of the Americas, this article expands on what has come to be known as New Conquest History. Since at least the 1990s, scholars have begun to reappraise the Spanish conquest and the traditional triumphalist narrative constructed by Spanish conquistadors and perpetuated by many historians. By engaging in more critical readings of Spanish sources, often in conjunction with indigenous sources, these scholars have revealed that Spanish military, political, social, and religious conquests often took decades, if not centuries, to achieve. As Matthew Restall argues, Spanish ideologies of conquest conflated actions that established 'claims to possession' with actual possession. 10

^{7.} Runaway slave notices and records of slave catchers from later periods have offered glimpses of the differences between these two forms of marronage.

^{8.} Deive, La esclavitud del negro, 2:431; Roberto Cassá and Genaro Rodríguez Morel, "Consideraciones alternativas acerca de las rebeliones de esclavos en Santo Domingo," Anuario de Estudios Americanos 50:1 (1993): 105-107; Tardieu, Cimarrones de Panamá, 19-20; Richard Price, introduction to Maroon Societies: Rebel Slave Communities in the Americas, Richard Price, ed., 2nd ed. (Baltimore: Johns Hopkins University Press, 1979), 4; E. Vila Vilar, "Cimarronaje en Panamá y Cartagena. El costo de una guerrilla en el siglo XVII," Cabiers du Monde Hispanique et Luso-Brésilien 49 (1987), 77-79.

^{9.} Matthew Restall, "The New Conquest History," History Compass 10:2 (2012), accessed November 14, 2016. doi: 10.1111/j.1478-0542.2011.00822.x

^{10.} Matthew Restall, Seven Myths of the Spanish Conquest (New York: Oxford University Press, 2003), 68.

Consequently, conflicts occurring after the imposition of Spanish dominion and the founding of settlements were not recognized as aspects of the conquest itself but instead became rebellions and uprisings, even when those conflicts involved groups untouched by earlier campaigns of conquest. In most cases, New Conquest History has turned our attention to the important roles played by indigenous people as allied conquistadors or persistent opponents of Spanish conquest efforts. Yet, Africans slaves and servants accompanied most Spanish conquest expeditions. Like their Spanish counterparts, these black conquistadors frequently sought remuneration for their services, and a handful of studies have revealed the significance of their participation in the process of Spanish conquest and colonization.

Although other scholars have examined the history of early maroon activity on Hispaniola, this article seeks to reframe the narrative of these events in the lens of New Conquest History. In his study of black conquistadors, Matthew Restall categorized members of maroon communities as "counterconquistadors." Following Restall's proposition, this analysis emphasizes that maroon communities were not just antagonists to Spanish colonialism but also represented sites of conquest that undermined Spanish claims to possession in the sixteenth century and beyond.

CONSTITUTING A MAROON CONQUEST

The concept of 'conquest' poses a particularly troublesome problem for scholars of the Atlantic world. All European powers who claimed territory in the Americas did so by some combination of warfare, settlement, negotiation, and at times alliances, with Native Americans. Yet, only Spaniards labeled their acquisitions "conquests." Consequently, many of our views regarding conquest remain grounded in Eurocentric (here, Spanish) expressions of this process. Works of New Conquest History have expanded our understanding of the meanings of conquest by revealing how indigenous groups approached alliance or resistance

^{11.} Ida Altman, *The War for Mexico's West: Indians and Spaniards in New Galicia, 1524–1550* (Albuquerque: University of New Mexico Press, 2010), 3–6; Grant D. Jones, *The Conquest of the Last Maya Kingdom* (Stanford: Stanford University Press, 1998).

^{12.} Matthew Restall, "Black Conquistadors: Armed Africans in Early Spanish America," *The Americas* 57:2 (2000): 171–205; R. E. Alegría, *Juan Garrido: el conquistador negro en las Antillas, Florida, México y California* (San Juan: Centro de Estudios Avanzados de Puerto Rico y el Caribe, 2004); Robert C. Schwaller, "For Honor and Defense':' Race and the Right to Bear Arms in Early Colonial Mexico," *Colonial Latin American Review* 21:2 (2012): 239–266; Peter Gerhard, "A Black Conquistador in Mexico," *Hispanic American Historical Review* 58:3 (1978): 451–459.

^{13.} In particular, see Carlos Esteban Deive, La esclavitud del negro en Santo Domingo, Vol. 1; Dieve, Los guerrilleros negros.

^{14.} Restall, "Black Conquistadors," 199-204.

^{15.} Patricia Seed, Ceremonies of Possession in Europe's Conquest of the New World, 1492–1640 (Cambridge and New York: Cambridge University Press, 1995), 70.

to Spanish campaigns of conquest. This article adds to a more diverse understanding of conquest in early Latin America by positing that maroons engaged in distinctive conquests and that these can be understood in relation to European and African traditions of conquest.

Spaniards did not conquer land, they conquered people—and only by extension the lands occupied by the conquered. This emphasis on people, not land, can be seen in a variety of ways. Spaniards justified a right to conquer based on an association between preaching Christianity to newly discovered people and European notions of a 'just war.' From 1493 onward, the papacy supported Spanish claims in the Americas, on the condition that Spaniards spread Christianity among the people of those lands. If the people Spaniards encountered in the Americas refused to convert or opposed Spanish claims through war, the Spanish could engage in a just war to subdue those recalcitrant groups and establish dominion over their people and lands.

In 1513, the Spanish monarchy entrenched this link between conquest and religion in a document called the *requerimiento*. Intended as an ultimatum to be read in the presence of indigenous people, the requerimiento demanded, in a thoroughly Spanish-European manner, that indigenous people acknowledge the superiority of the Christian faith and consent to predication by missionaries. ¹⁶ Ideally, the crown required conquistadors to pronounce the requerimiento, although not necessarily in an indigenous language, prior to the start of military conflict. In practice, conquistadors rarely engaged in the formal process demanded by their monarchs.¹⁷ Nevertheless, the requerimiento and its legalism constitute one context for the Spanish association of conquest with the subjugation of people.

More practically, the process of Spanish conquest demonstrates that Spaniards consciously targeted populous regions of the Americas inhabited by sedentary agriculturalists. 18 After the initial settlement in the Caribbean, Spanish expeditions routinely bypassed dispersed, semi-sedentary, and non-sedentary groups. 19 Only when the exploitation of resources drew Spaniards into such regions did conquests occur, and in general those regions proved the most prone to protracted campaigns of pacification. In so far as Spanish dominion extended over territory, it did so as a consequence of the conquest of its

^{16.} Seed, Ceremonies of Possession, 70-71.

^{17.} Lyle N. McAlister, Spain and Portugal in the New World, 1492-1700 (Minneapolis: University of Minnesota Press, 1984), 90.

^{18.} James Lockhart and Stuart B. Schwartz, Early Latin America: A Short History of Colonial Spanish America and Brazil, Cambridge Latin American Sudies (Cambridge and New York: Cambridge University Press, 1983), 83.

^{19.} The discovery of silver in the north-central region of Mexico led to more than a half-century of conflict between Spaniards and the semi-sedentary peoples of the region. Philip Wayne Powell, Soldiers, Indians, and Silver: The Northward Advance of New Spain, 1550-1600 (Berkeley,: University of California Press, 1952).

inhabitants. In fact, the Spanish perceived uninhabited lands as useless, not worth conquering. Such places received the label *despoblado*. Nevertheless, few areas of the Americas lacked any human presence. Instead, Spaniards frequently applied the term *despoblado* to areas they could not or did not wish to conquer.²⁰

Although the process of Spanish conquest reveals the intimate links between conquest and people, colonial and modern definitions of "conquistar" tend to emphasize the primacy of territorial acquisition to this process. In 1611, Sebastián de Covarrubias Orozco defined the term: "to acquire through force of arms a kingdom or state."21 The eighteenth-century Diccionario de autoridades included a similar definition: "to subjugate, dominate, gain, or acquire a kingdom, province, city, or plaza, through force of arms."²² Even the current version of the Diccionario de la Real Academia Española retains a territorial focus in its definition: "to gain, through an act of war, a territory, settlement, position, etc."23 Although these definitions tend to use language that references territory, the linkage to people cannot be removed, and all of them reference warfare as essential to conquest. Intuitively, war requires an opposing side. Similarly, the Iberian concept of kingdom (reino) encompasses land and people. Bringing together these various strands of evidence religious, historical, and semantic—Spanish conquest can be understood as the subjugation of a people and the territory they occupy by force of arms.

Just as the Spanish concept and practice of conquest grew out of Spain's own historical-cultural tradition, so too did Africans have patterns and practices of warfare that offer insights into the applicability of the term 'conquest' to maroons. Unfortunately, the historic documentation does not allow the establishment of direct connections between the practices and concepts of specific African peoples and those of early maroons. While scholars of the African diaspora have made great strides in mapping the ethnic contours of forced African migration to the Americas, the documents that record the early maroons of Hispaniola rarely reference specific African ethnicities.²⁴

^{20.} Places deemed despoblados included the territory of the Chichimecas in northern New Spain, the eastern Yucatan Peninsula, and the southern deserts of Chile. Powell, Soldiers, Indians, and Silver, 60; Matthew Restall, Maya Conquistador (Boston: Beacon Press, 1998), 15; Eduardo Téllez, "La guerra atacameña del siglo XVI: implicancias y trascendencia de un siglo de insurrecciones indígenas en el despoblado de Atacama," Estudios Atacameños 7 (1984): 295–310.

^{21.} Sebastián de Covarrubias Orozco, Ignacio Arellano, and Rafael Zafra, *Tesoro de la lengua castellana o española* (Madrid: Universidad de Navarra; Iberoamericana, 2006), 595.

^{22.} Diccionario de autoridades: edición facsímil, 3 vols. (Madrid: Editorial Gredos, 1964), 1:522.

^{23.} Diccionario de la lengua española, 23rd ed. (2014), s.v. 'conquistar,' accessed September 9, 2017, http://dle.rae.es.

^{24.} Jane Landers has explored the relationship between ethnicity and maroon leadership. Jane Landers, "Leadership and Authority in Maroon Settlements in Spanish America," in *Africa and the Americas: Interconnections During the Slave Trade*, José C. Curto and Renée Soulodre-La France, eds. (Trenton, NJ: Africa World Press 2005), 173–184. However, few archival documents allow scholars to reconstruct the overall ethnic distribution of early maroons. Only for the case of sixteenth-century Panama do scholars have access to extensive records documenting the range of African ethnicities present in maroon communities. See Tardieu, *Cimarrones de Panamá*, 93–103; David

Nevertheless, certain patterns of warfare among the inhabitants of Atlantic Africa appear sufficiently widespread to justify their inclusion in a framework of conquest that would be familiar to most Africans engaged in marronage.

The link between warfare and conquest among Atlantic African groups can be seen most clearly in the central role of slavery in the political economy of the region.²⁵ Most importantly, Atlantic African societies generally did not recognize the private ownership of land. Instead, as John Thornton has argued, most African cultures relied on the control of people, through slavery and other forms of bondage, as the primary institution for generating wealth and revenue.²⁶ Consequently, Atlantic African warfare centered on the capture and redistribution of labor, not the forceful acquisition of land.²⁷ Thornton further argues that Atlantic African practices of enslavement through war functioned as conquest: "Just as slavery took the place of landed property in Africa, so slave raids were equivalent to wars of conquest."²⁸

While the Spanish claimed dominion over the lands of those they conquered, African warfare generally relocated defeated captives to territories already controlled by the victorious side. The lands occupied by defeated groups were not necessarily taken by the victors.²⁹ As a result, the boundaries between African states appeared quite amorphous to European observers since the occupation of land could shift depending on which state had the population sufficient to exploit a region.³⁰ Nevertheless, the primacy of slavery to African warfare does not negate that expansionist states necessarily acquired territory as they came to control an ever larger population. The growth of the kingdom of Kongo and the Songhay empire both demonstrate the process by which African patterns of warfare, inexorably linked to slavery, resulted in territorial growth, even in a cultural region that did not prioritize private ownership of landed property.³¹ Thus, one might construe conquest in the Atlantic African context as the acquisition of slaves through force of arms, and at times acquisition of lands occupied by the conquered.

Wheat, Atlantic Africa and the Spanish Caribbean, 1570-1640 (Chapel Hill: published for the Omohundro Institute of Early American History and Culture, Williamsburg, VA, by the University of North Carolina Press, 2016), 54-63.

^{25.} Paul E. Lovejoy, "Slavery in Africa," in The Vile Trade: Slavery and the Slave Trade in Africa, Abi Alabo Derefaka et al., eds. (Durham: Carolina Academic Press, 2013), 17, 19-21.

^{26.} Thornton, Africa and Africans, 103-107. Lovejoy emphasizes that slavery constituted one form of labor within African societies. In many parts of Africa, slavery coexisted alongside other forms of servile labor including clientage, pawnship, and even serf-like bonds to land. Lovejoy, "Slavery in Africa," 21-22.

^{27.} John K. Thornton, Warfare in Atlantic Africa, 1500-1800 (London; New York: UCL Press, 1999), 16-17; Richard J. Reid, Warfare in African History (Cambridge: Cambridge University Press, 2012), 5.

^{28.} Thornton, Africa and Africans, 102.

^{29.} Thornton, Warfare in Atlantic Africa, 17.

^{30.} Thornton, Africa and Africans, 105-106.

^{31.} Thornton, Warfare in Atlantic Africa, 133-139.

The application of the term conquest to maroons follows from this discussion of Spanish and Atlantic African forms of conquest along interpretive and rhetorical lines. The interpretive argument for maroon conquests derives from the observation that maroons' escape from slavery and their occupation of regions claimed by Spaniards reflects a negation of Spanish and Atlantic African forms of conquest. If enslavement in an Atlantic Africa was conquest, flight from enslavement reversed that conquest. Such a claim does not suggest that slave owners or the Spanish crown recognized slave flight as a means of escaping the legal status of slave—they, of course, did not. Nevertheless, structurally marronage could be interpreted as an act of 'self-conquest,' a reversal and negation of the original conquest by enslavement. Similarly, maroon occupation of lands claimed by Spain functioned as a negation of Spanish claims to conquest. Spaniards claimed dominion over American lands by virtue of the conquest of their original inhabitants. By occupying lands, and defending those lands by force of arms, maroons negated earlier Spanish conquests.

More importantly, having negated the conquests that had enslaved them and the conquest that had established Spanish claims to land, maroons engaged in activities consistent with Atlantic African forms of conquest. Maroons regularly raided Spanish estates and communities to free other slaves and acquire resources. Such raids removed laborers from the control of Spanish slave owners and added them to the maroon community. Although maroons do not appear to have enslaved those they captured, the transfer of labor from one group to another through raids mirrors African practices. Some Spanish accounts claimed that maroons raided and enslaved neighboring indigenous groups. Such a practice would be consistent with Atlantic African warfare; nevertheless, Spanish stereotypes of Africans as violent and oppressive may have influenced their observations that maroons enslaved native people. The use of raids to deprive enemies of labor and resources represents an enduring feature of African conquest and warfare that maroons adapted to their needs in the Americas.

Moving from the interpretive to the rhetorical, the application of the term "conquest" to maroon actions on Hispaniola serves to underscore the significance

^{32.} Neil Roberts, *Freedom as Marronage* (Chicago: University of Chicago Press, 2015), 13. In his examination of the intellectual and philosophical relationship between freedom and marronage, Roberts posited that "Marronage is a total refusal of the enslaved condition."

^{33.} For example, in the 1580s Fray Pedro de Aguado asserted that the maroons of Panama's Bayano held an entire indigenous community in subjugation. Pedro de Aguado, *Recopilación historial de Venezuela*, 2 vols. (Caracas: Academia Nacional de la Historia, 1963), 2:611–612.

^{34.} Claims like Aguado's stand in contrast to African and indigenous cooperation in the region. Guillot, Negros rebeldes y negros cimarrones, 139; Ruth Pike, "Black Rebels: The Cimarrons of Sixteenth-Century Panama," The Americas 64:2 (2007): 246; Tardieu, Cimarrones de Panamá, 95–96; Wheat, Atlantic Africa and the Spanish Caribbean, 57.

^{35.} Reid, Warfare in African History, 7.

of the maroons' actions in rejecting their enslavement and commodification in the Atlantic slave trade and opposing Spanish colonialism. If the Spanish conceived of at least some anti-maroon campaigns as conquests, they also tacitly acknowledged that maroons had used force of arms to establish and defend dominion over the lands they occupied. Rhetorically, recognizing that maroons could engage in conquests serves to decouple the notion of conquest in the Americas from an exclusively Spanish-European mode. Maroons certainly did not conquer in the way that Spaniards did. Drawing from African traditions, their connection to land could be transitory. Maroon communities and the lands they occupied shifted as their needs changed and as Spanish anti-maroon campaigns threatened their livelihood. Moreover, maroon conquests could be ephemeral and short-lived. In the discussion that follows one can identify a pattern of repeated maroon conquests on Hispaniola, but outside of the region of the Bahoruco few maroon communities lasted for prolonged periods. For most of the sixteenth century, Spaniards fought against maroons, regularly capturing, killing, and dispersing specific groups. Yet, even when Spaniards claimed victory, they rarely succeeded in capturing or killing all the maroons they encountered. Those who remained, joined by a constant trickle of runaway slaves, re-formed communities that occupied new spaces on the landscape, threatened Spanish interests, and became targets for renewed Spanish campaigns of conquest.

Yet, while maroon conquests draw our attention to the actions and choices of maroons as counter-conquistadors and conquerors, their experiences cannot be rendered as a triumphalist narrative of success. Maroons and their communities experienced perilous material conditions and were the target of near-constant military campaigns by determined and better armed adversaries. Many died or faced a return to slavery when the campaigns against them succeeded. In short, even if understood as conquerors, maroons faced uncertain futures and a constant struggle for survival. Cognizant of the perilous position of maroons and their communities, this article offers a reappraisal of early African maroons on Hispaniola, demonstrating that early Spanish colonialism, with its reliance on African labor and the transatlantic slave trade, directly contributed to a pattern of African conquest in the Americas, and that their conquests in turn rendered Spanish conquest efforts inadequate and incomplete. Thus, while maroon communities grew out of colonial relationships, they are nothing less than sites of African conquest.

THE INDIGENOUS MAROONS

The formation of the Bahoruco, Hispaniola's largest and most stable maroon enclave, typifies the processes of maroon communities and conquest. Prior to

the Spanish arrival on the island, the indigenous inhabitants were governed by hereditary rulers or caciques whose claim to leadership was intimately tied to their ancestral lands, often termed *cacicazgos*. At the time of the Spanish arrival, the Bahoruco fell within the cacicazgo of Maguana forming a frontier with the cacicazgo of Xaragua to the southwest (see Figure 1).

Until 1503, most early Spanish-indigenous conflict occurred in the cacicazgos of Maguana and Magua.³⁷ During this time Spanish settlement expanded along a north-south axis through the center of the island. After defeating the indigenous leaders of these regions, Spaniards imposed the institution of the encomienda on defeated indigenous communities, often relocating them closer to Spanish settlements. These disruptions allowed the cacique of Xaragua to annex the Bahoruco from the cacicazgo of Maguana.³⁸ In July of 1503, the island's governor, Nicolás de Ovando, initiated a new series of campaigns that targeted the cacicazgos of Higüey, Marien, and Xaragua.³⁹ After defeating Anacaona, the cacica of Xaragua, Ovando consolidated the indigenous residents of the cacicazgo in the town of Santa Maria de la Vera Paz. 40 Enrique, the grandnephew of Anacaona and a future maroon leader, spent his youth at the settlement of Vera Paz. In 1514, Spanish authorities initiated a widespread program of indigenous relocation that reassigned indigenous communities to new Spanish encomenderos in an attempt to accommodate the labor demands of the remaining gold mines and the burgeoning sugar industry.⁴¹ This program weakened the indigenous elites by removing them from their ancestral cacicazgos and emptied wide swaths of the island. As part of this plan, Enrique and his people were relocated from Vera Paz to San Juan de Maguana and distributed among Spanish encomenderos.⁴²

In emptying previously conquered areas, this plan transformed conquered lands controlled through Spanish and indigenous communities into unoccupied territories devoid of Spanish settlement and oversight. The community of Vera

^{36.} William F. Keegan, *Taíno Indian Myth and Practice: The Arrival of the Stranger King*, Ripley P. Bullen Series (Gainesville: University Press of Florida, 2007), 93–123.

^{37.} Erin Woodruff Stone, "Indian Harvest: The Rise of the Indigenous Slave Trade and Diaspora from Española to the Circum-Caribbean, 1492–1542" (PhD diss.: Vanderbilt University 2014), 72–78.

^{38.} Keegan, Taino Indian Myth and Practice, 32-33.

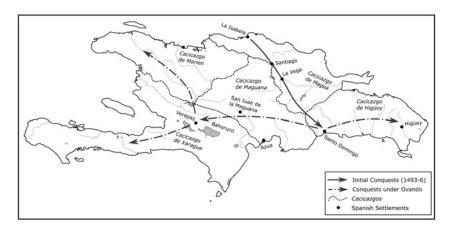
^{39.} Stone, "Indian Harvest," 90-91.

^{40.} According to Oviedo, Behecchio and Anacaona's village was located near the "lago grande de Xaragua." This is likely the same lake that Oviedo later describes during his accounting of Enrique's revolt. Today, the lake bears the name Lago Enriquillo. Gonzalo Fernández de Oviedo y Valdés, Historia general y natural de las Indias islas y tierra firme del mar Océano, 4 vols., (Madrid: Real Academia de la Historia, 1851), 1:91, 143.

^{41.} Erin Woodruff Stone, "America's First Slave Revolt: Indians and African Slaves in Española, 1500–1534," Ethnohistory 60:2 (2013): 198–199; Esteban Mira Caballos, El india antillano: repartimiento, encomienda y esclavitud (1492–1542), Biblioteca Americana (Seville: Múñoz Moya Editor, 1997), 122–129.

^{42.} Ida Altman, "The Revolt of Enriquillo and the Historiography of Early Spanish America," *The Americas* 63:4 (2007): 594.

FIGURE 1
Indigenous Cacicazgos of Hispaniola and Spanish Campaigns of Conquest, 1493–1503



Source: Locations of cacicazgos following "Cacicazgos" in Frank Moya Pons, Manual de historia dominicana. Santiago: Universidad Católica Madre y Maestra, 1983, n. p. Map by author.

Paz soon disappeared; its few Spanish inhabitants relocated westward, to a harbor known as Yaguana. As Consequently, from around 1515 onward Spanish control of the former cacicazgo of Xaragua rested solely in the communities of San Juan de Maguana, Yaguana, and Azua, a port on the eastern edge of the region. The rugged terrain of the Bahoruco lay vacant and beyond the immediate interests of Spanish authorities and settlers. In 1519, tensions between Enrique and his encomendero led the indigenous leader to flee the encomienda with 30 to 40 followers. The indigenous maroons' greater knowledge of the region allowed them to evade capture and reestablish a self-sufficient community in a region they knew intimately. For more than ten years, Spanish forces repeatedly failed to conquer the Bahoruco or capture Enrique.

By the 1520s, the geopolitical balance on the island had begun to shift. Spanish settlement and exploitation concentrated in coastal sugar regions and along the north-south corridor of settlements established in the 1490s. This geographic clustering of Spaniards, along with their slaves and indigenous encomiendas, created space for maroons, first indigenous and then African, to seek out vacant territory and establish communities. Enrique's community became the first of

^{43.} Carl Ortwin Sauer, The Early Spanish Main (Berkeley: University of California Press, 1966), 200.

^{44.} Altman, "Revolt of Enriquillo," 599-605.

^{45.} Stone, "America's First Slave Revolt," 209. As early as 1523, the audiencia justified its formal declaration of war against Enrique's Bahoruco enclave by citing "the great damages, deaths, robberies, and scandals committed by the *indios*

many maroon communities that would carve out territories across the island. During the 1530's, the Bahoruco remained the primary refuge for maroons, including increasing numbers of Africans. In 1533, negotiations with Enrique bore fruit and the Bahoruco maroon problem appeared open to a solution. Enrique and many of his indigenous followers agreed to surrender and in return were allowed to establish their own self-governing community about 20 miles from Azua. Yet, in relocating Enrique's community, the Spanish authorities once again left the Bahoruco devoid of Spanish subjects. Almost immediately, new waves of African maroons flocked into the region to establish communities.

THE RISE OF AFRICAN MAROONS (1530 TO 1540s)

Across the island, a similar pattern emerged as maroons, mostly runaway African slaves, established communities in other uncontrolled areas (see Figure 2).

In 1532, the Audiencia of Santo Domingo warned that indigenous maroons had established a community near Puerto Real. Ten years later, the archdeacon Álvaro de Castro reported that between 2000 and 3000 African maroons were occupying Cabo San Nicolás, Ciguayos, the Samaná peninsula, and the cape of Higüey. For their part, the audiencia lamented that the townspeople (*vecinos*) of La Vega, Puerto de Plata, and Santiago dared not leave their homes, and that the region's miners slept with their lances out of fear of maroon raids. Another report from this period claimed that various bands of maroons wandered the entire northern cordillera from Santiago to Montecristi. During his stay on the island in 1545, the Milanese conquistador and chronicler Girolamo Benzoni estimated that the island housed 7000 maroons. Although hyperbolic, Benzoni's account appears to reflect widespread fears of the maroon presence on the island.

The explosion in the number of African maroons during this period reflects two interdependent trends. First, the focus of Spanish exploitation of the island had

and negros who wander in revolt." Cipriano de Utrera, Historia militar de Santo Domingo (documentos y noticias), 3 vols. (Santo Domingo: Editora Buho, 2014), 1:191.

^{46.} Stone, "America's First Slave Revolt," 211.

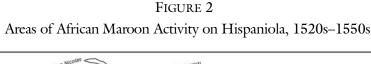
^{47. &}quot;Letter from Alonso de Zuazo and Rodrigo Infante, oidores of the Audiencia of Santo Domingo, to the king," February 20, 1532, AGI, Santo Domingo 49, R. 3, N. 4, fol. 1.

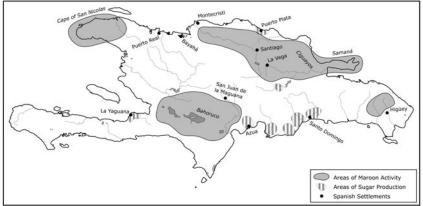
^{48. &}quot;Letter from Arcediano Álvaro de Castro to Consejo de Indias," March 26, 1542, Archivo de la Real Academia de la Historia, Colección de Juan Bautista Muñoz, 09-04845, Tomo 65, N. 1114, fols. 43v–44. Consulted in Colección de Juan Bautista Muñoz. Madrid: Real Academia de Historia, 2010, DVD.

^{49.} The audiencia's concerns appear in the royal response. "Royal instructions to Licenciado Cerrato, *juez de residencia* of Española," April 24, 1545, AGI, Santo Domingo 868, L. 2, fol. 246.

^{50. &}quot;Real cédula to Licenciado Cerrato," October 31, 1543, AGI, Santo Domingo 868, L. 2, fol. 204.

^{51.} Girolamo Benzoni, *History of the New World: Benzoni's 'Historia del Mondo Nuovo*,' Robert C. Schwaller and Jana L. Byars, eds., Jana L. Byars, trans. (State College: Penn State Press, 2017), 52–53.





Source: Areas of sugar production following "Areas de producción de caña de azúcar (siglo XVI)" in Moya Pons, Manual de historia dominicana, n.p. Map by author.

begun to change, from mining to sugar.⁵² This led to the abandonment of many settlements and the consolidation of Spaniards, natives, and Africans in a handful of sites. Second, the indigenous population continued to decline as more and more African slaves arrived on the island.⁵³ As slaves began to recognize the limits of Spanish territorial control, resistance through flight, individual or collective, fueled the growth of maroon communities.

Numerous and widespread groups of maroons severely disrupted Spanish commerce and trade. By the 1540s, the maroons of the Bahoruco had effectively cut off the overland road connecting the port of Yaguana to San Juan de Maguana. ⁵⁴ In 1543, Melchor de Castro, the *escribano de minas*, noted that the maroons had occupied the depopulated interior of the island, where they survived on the wild cattle and boar found there. ⁵⁵ Some reports even noted that the maroons' control of the interior and its roadways had become so decisive that Spaniards traveled only in groups as large as 15 to 20. ⁵⁶

^{52.} Frank Moya Pons, *Manual de historia dominicana*, 7th ed. (Santiago: Universidad Católica Madre y Maestra, 1983), 31–38.

^{53.} Lynne Guitar, "Boiling it Down: Slavery on the First Commercial Sugarcane Ingenios in the Americas (Hispaniola, 1530–45)," in *Slaves, Subjects, and Subversives: Blacks in Colonial Latin America*, Jane G. Landers and Barry Robinson, eds. (Albuquerque: University of New Mexico Press, 2006), 39–82.

^{54. &}quot;Royal instructions to Licenciado Cerrato," April 24, 1545, AGI, Santo Domingo 868, L. 2, fols. 246-247.

^{55. &}quot;Letter from Melchor de Castro, escribano de minas, to the emperor," July 25, 1543, Archivo de la Real Academia de la Historia, Colección de Juan Bautista Muñoz, 09-04845, Tomo 65, N. 1137, fols. 97v-98.

^{56. &}quot;Information concerning Hispaniola, taken in Seville, June 17, 1546." Archivo de la Real Academia de la Historia, Colección de Juan Bautista Muñoz, 09-04846, Tomo 66, N. 1231, fol. 142v.

In addition to controlling these rural resources, maroons established their own commercial networks connecting maroon communities to each other and to Africans still living in Spanish communities. In his letter of 1542, Archdeacon Castro lamented that maroons conspired with urban slaves, especially women termed *ganadoras*, to sell stolen goods back to Spanish cities. By 1545, Spanish officials feared that maroons could take the entire island if they chose. During this era, several maroon leaders gained notoriety for their exploits. Spanish officials regularly lamented the attacks undertaken by Diego Ocampo, Diego de Guzmán, and Sebastián Lemba.

These men and their followers generally operated in specific areas. For example, Lemba appeared to use the Bahoruco as his primary sanctuary, while Diego de Guzmán roved near la Vega. Nevertheless, they often raided across the island, relying on equestrian skills to travel great distances. Oidor Alonso de Grajeda noted: "The great part of their vigor comes from their having been raised among the cattle herds of the vecinos of this island, where they ride on horseback and become brazen and skilled in the saddle as with the lance.⁵⁷ Of these leaders, Diego Ocampo appears to have used this mobility to greatest effect. His raids took him from La Vega to Azua, then into the Bahoruco. From the Bahoruco he and his men raided San Juan de la Maguana and Azua, moving back to La Vega and then to Puerto Plata.⁵⁸ The ease with which Ocampo moved across the island demonstrates the inability of Spanish officials to control roadways and rural areas. Moreover, the scope of maroon activities during this time speaks to their successful conquests in the island's interior. Not only did maroons control various enclaves, but they were able to use these enclaves as bases from to challenge Spanish interests far and wide.

Over the next few years, the Spanish-maroon balance would shift once again. After arriving on the island in 1543, the new president of the audiencia, Alonso López de Cerrato, commissioned two squads of Spaniards charged with capturing or killing maroons. This strategy replicated a policy first established in 1528 as part of an expansive set of slave codes created to stem the tide of African resistance.⁵⁹ The two squads attempted to reestablish Spanish authority outside of Hispaniola's beleaguered cities. In 1545, the king authorized the audiencia to entertain the possibility of negotiation with maroons, which further expanded the options available to local authorities.⁶⁰

^{57. &}quot;Letter from Licenciado Grajeda to the king," July 27, 1546, AGI, Santo Domingo 49, R. 16, N. 100, fol. 1.

^{58. &}quot;Letter from Licenciado Cerrato to the king," June 15, 1546, AGI, Santo Domingo 49, R. 16, N. 98, fols. 2-3.

^{59.} Utrera, *Historia militar*, 1:265. During Enrique's rebellion, three roving squads had protected the hinterland around Yaguana, La Vega, and Puerto Real (201–206).

^{60. &}quot;Royal instructions to Licenciado Cerrato, juez de residencia of Española," April 24, 1545, AGI, Santo Domingo 868, L. 2, fols. 246–247.

Within a year, López de Cerrato's roving patrols bore fruit. In 1546, two maroon leaders, Diego Ocampo and Diego de Guzmán both approached Spanish authorities and sued for their freedom.⁶¹ Ocampo negotiated his surrender via a resident of Puerto Plata.

Ocampo's knowledge of possible pardons and his choice to approach a Spaniard in Puerto Plata to negotiate for him suggests that maroons' networks of communication not only crisscrossed the geographic space of the island but connected them to Spanish cities and estates. Unlike Enrique's negotiated surrender of his entire community, Ocampo requested freedom only for himself, his wife, and two cousins. 62 Nevertheless, as had Enrique, he agreed to work alongside Spaniards as a slave catcher. Soon after, Diego de Guzmán followed suit, negotiating a personal pardon and agreeing to combat maroons on behalf of the Spanish.⁶³ López de Cerrato informed the crown that Spanish residents felt great contentment after recruiting Ocampo.⁶⁴

These surrenders followed several major victories by Spanish authorities against maroon bands. After a series of engagements around San Juan de Maguana, a Spanish force described as "a grand squad" succeeded in capturing or killing more than 100 maroons. The Spanish imposed severe penalties on the maroons they defeated, executing some, amputating the limbs of others, and exiling women and children from the island.⁶⁵ These strategies did not eradicate the maroon presence in the hinterlands, although they did suppress maroon raids of Spanish estates. Importantly, the new squads focused on patrolling the island's roads and providing a fast-reaction force to reports of maroon raids. By late 1546, African maroon-catchers, like Ocampo and Guzmán, were supporting these squads. Spanish authorities offered freedom to slaves that served with distinction in these campaigns. In October 1547, the oidors López de Cerrato and Grajeda credited these new African allies with suppressing the maroons active around la Vega and Santiago. 66 Similarly, the new mixed units helped reduce a maroon settlement near Higüey that possibly had existed for more than 15 years. 67

^{61. &}quot;Letter from Licenciado Cerrato to the king," June 15, 1546, AGI, Santo Domingo 49, R. 16, N. 98, fols. 2-3. 62. "Letter from Licenciados Cerrato y Grajeda to the king," July, 29, 1546, AGI, Santo Domingo 49, R. 16,

^{63. &}quot;Letter from Licenciado Cerrato to the king," November 16, 1546, AGI, Santo Domingo 49, R. 16, N. 102,

^{64. &}quot;Letter from Licenciado Cerrato to the king," June 15, 1546, AGI, Santo Domingo 49, R. 16, N. 98, fol. 2v. 65. "Letter from Licenciado Cerrato to the king," November 16, 1546, AGI, Santo Domingo 49, R. 16, N. 102,

^{66. &}quot;Letter from the Audiencia of Santo Domingo to the king," October 5, 1547, AGI, Santo Domingo 49, R. 17, N. 106, fols. 1v-2.

^{67. &}quot;Letter from Licenciado Grajeda to the king," May 27, 1548, AGI, Santo Domingo 49, R. 18, N. 112, fol. 3.

Nonetheless, the remote Bahoruco remained a haven for maroons. From 1546 to 1548 the maroon leader Sebastián Lemba used the region as a base for raids on Spanish estates near San Juan de Maguana and Azua. After evading Spanish patrols for the better part of a year, Lemba was cornered and successfully defeated in September of 1548 by a Spanish-African squad. In their report, the oidors noted that the killing blow had been dealt by a slave ally, who thereby received his freedom and a license to bear arms. The defeat of Lemba appeared to signal an end to maroon activity on the island. In January of 1549, the audiencia reported that "this matter of negro rebels has now been completely settled, this has been a great boon for the island and for the other [slaves] who now know they cannot rise up."

There is reason to question the audiencia's elation over the apparent pacification of maroons. Earlier reports had placed maroons in Cabo San Nicolás, Ciguayos, the Samaná peninsula, and the entire northern cordillera, regions peripheral to the anti-maroon operations of the 1540s. The most contentious conflicts occurred in the region bounded by Santo Domingo, San Juan de Maguana, La Vega, and extending northeast to Puerto Plata. Spanish squads responded to threats as they appeared and entered the hinterlands only while in pursuit. Except for the destruction of the community located in Higüey, none of the squads' reports describe efforts to destroy established maroon communities. Finally, even though the reports of 1545-49 clearly indicate that Spanish tactics had suppressed maroon raids, the number of maroons caught or killed during this period pales in comparison to the number of suspected maroons reported in the early 1540s. While those numbers may have been exaggerated, the limited territorial range of Spanish patrols, the mobility of maroons, and the continued existence of vast regions devoid of Spanish development suggest that by 1550 maroons had not been eradicated but had likely gravitated away from areas of intense Spanish conflict.

Official reports corroborate a period of maroon retrenchment. In July 1549, Oidor Grajeda reported that only a small band of eight to ten maroons moved around the Bahoruco, "without harming anyone." Interestingly, in the same letter, Grajeda noted that in La Vega a band of 20 to 25 *indios cimarrones* had taken up operations under the leadership of an indigenous captain and a black

^{68. &}quot;Letter from the Audiencia of Santo Domingo to the king," October 16, 1548, AGI, Santo Domingo 49, R. 18, N. 114, 1v–2. Other scholars have dated Lemba's demise to 1547, but this appears to be due to a transcription error in Fray Cipriano de Utrera's *Historia militar* in which he improperly dates the letter just cited to 1547. Utrera, *Historia militar*, 1:459–460. Carlos Deive's *La esclavitud del negro en Santo Domingo* repeats Utrera's dating (2:450–451). Moreover, confusion could arise from the oidores' letter of 1548, referring to "este mes de septiembre pasado," which could be improperly construed as referring to the September of the previous year (1547), instead of September 1548, which was the month immediately preceding the letter.

^{69. &}quot;Letter from the Audiencia of Santo Domingo to the king," January 23, 1549, AGI, Santo Domingo 49, R. 19, N. 117, fol. 1v.

^{70. &}quot;Letter from Licenciado Grajeda to the king," July 23, 1549, AGI, Santo Domingo 49, R. 19, N. 121, fol 1v.

man named Dieguillo Ocampo, possibly the same maroon who had negotiated a pardon three years earlier.

AN INTERLUDE OF DEPOPULATION, CATTLE, AND CONTRABAND

During the middle decades of the sixteenth century, the island of Hispaniola underwent significant demographic and economic changes. Simultaneously, the island faced new pressure in the form of foreign interlopers seeking to establish a foothold there. While many of these changes occurred independently from the maroon wars of the period, they increasingly destabilized Spanish colonial authority and furthered the process of undoing Spanish conquests. Collectively, these changes and pressures, in combination with a renewal of maroon activity in the last third of the century, would lead colonial authorities to voluntarily cede all pretense of colonial dominion by ordering the destruction of Spanish communities and estates in the north and west of the island.

At its peak in the 1510s, the island was home to 10,000 Spaniards. Throm the 1520s onward, the island's population decreased dramatically. As the gold boom subsided, the native population declined, and new conquests lured adventurous men away, many early settlements on the island disappeared. Between 1514 and the early 1520s, six settlements were abandoned, and only one founded. By the 1540s, the peak of early maroon conflict, the island's Spanish population likely numbered around 4,500. Spanish settlement concentrated primarily in Santo Domingo with significantly smaller clusters in the various towns and villas located near the coast. From the 1540s through the end of the century, the overall Spanish population remained largely static, growing slowly to around 6,000 in 1606.

Africans bolstered the sparse Spanish population. In 1542, the island held as many as 30,000 slaves.⁷⁵ While this number might be exaggerated, it would not be

^{71.} Alain Milhou, "Los intentos de repoblación de la Isla Española por colonias de labradores (1518–1633). Razones de un fracaso," in Actas del Quinto Congreso de la Asociación Internacional de Hispanistas: celebrado en Bordeaux del 2 al 8 de septiembre de 1974, Maxime Chevalier et al., eds. (Bordeaux: Instituto de Estudios Ibéricos e Iberoamericanos, Université de Bordeaux III, 1977), 643.

^{72.} Sauer, The Early Spanish Main, 199-200.

^{73.} Milhou, "Los intentos de repoblación de la Isla Española," 644. By comparison, in 1550 Mexico City alone housed at least 8,000 Spaniards, many of whom had once called Hispaniola home. Ida Altman, "Spanish Society in Mexico City after the Conquest," *Hispanic American Historical Review* 71:3 (1991): 429; Woodrow Borah, "Fluctuaciones de la población mexicana," in *Historia Económica de México*, 2nd ed., Enrique Cárdenas, ed. (Mexico City: Fondo de Cultura Económica, 2003), 308, cuadro 3.

^{74.} Milhou, "Los intentos de repoblación de la Isla Española," 653.

^{75. &}quot;Letter from Melchor de Castro to the emperor," July 25, 1543, Archivo de la Real Academia de la Historia, Colección de Juan Bautista Muñoz, 09-04845, Tomo 65, N. 1137, fols. 97v–98.

unreasonable to assume that African slaves numbered between 10,000 and 20,000 in the 1540s. For most of the sixteenth century, Africans dominated the sugar-producing region stretching from Santo Domingo west toward Azua and San Juan de Maguana. The slave population peaked at mid century, and began to decline during its final decades. In 1568, Oidor Juan Echagoian reported a total slave population of 20,000. In 1571, the chronicler Juan López de Velasco claimed the island had just over 12,000. Following a smallpox epidemic in 1586, the number of slaves dropped further, to below 10,000 by 1606. The decline in the number of slaves can be further attributed to the slowing of the sugar economy and the island's increasing isolation from major commercial routes.

By mid century, sugarcane dominated the island's economy. However, sugar estates required large expenditures for both constant upkeep to their infrastructure, especially the mills, and capital to purchase slaves. 80 From the 1550s onward, changes in trading patterns slowed the economy and made import and export difficult. As sugar struggled, new industries developed, most notably livestock production and ginger. Ranching entrepreneurs used slave labor to produce hides for export. Over time, the increasingly depopulated interior of the island became home to thousands of heads of livestock.⁸¹ Between 1565 and 1574, the cultivation of imported ginger root took hold. Ginger proved a boon for the struggling island; more valuable than sugar by weight, it required less capital outlay and could be produced with slave labor.⁸² During the last quarter of the century, many Spanish entrepreneurs shifted into ginger production and the island even sought to establish an empire-wide monopoly on its production.⁸³ Despite the shifts toward livestock and ginger, effective export to European markets was limited by changing trade patterns and foreign threats.

^{76.} Guitar, "Boiling it Down," 49, Table 2.1. A 1545 census of 29 ingenios documented approximately 9,000 slaves. Considering that slaves worked in other industries, most notably as herders and cowboys on livestock estates and as urban auxiliary slaves, the total African slave population likely fell between 10,000 and 20,000.

^{77.} Juan Echagoian, "Relación de la isla Española enviada al rey don Felipe II por el licenciado Echagoian, oidor de la audiencia de Santo Domingo," Boletín del Archivo General de la Nación 4:19 (1941): 446.

^{78.} Juan López de Velasco, Geografía y descripción universal de las Indias (Madrid: Real Academia de la Historia, 1894), 99.

^{79.} Frank Moya Pons, *History of the Caribbean: Plantations, Trade, and War in the Atlantic World* (Princeton: Markus Wiener Publishers, 2007), 21; "Autos y testimonios tocantes a las cossas del estado de la Isla Española, hechos por don Antonio Ossorio" in *Relaciones históricas de Santo Domingo*, Emilio Rodríguez Demorizi, ed., 3 vols. (Trujillo: Editora Montalvo, 1945), 2:443.

^{80.} Roberto Cassá, *Historia social y económica de la República Dominicana*, 2 vols. (Santo Domingo: Editora Alfa y Omega, 1984), 1:76.

^{81.} Deive, La esclavitud del negro, 1:106.

^{82.} Moya Pons, History of the Caribbean, 22.

^{83.} Bethany Aram, "Caribbean Ginger and Atlantic Trade, 1570–1648," Journal of Global History 10:3 (2015): 424.

As early as the 1520s, English and French ships had begun to enter the region in the hopes of capturing Spanish ships and their precious cargo. During the 1530s and 1540s, war with France led to the capture of more than 60 Spanish trading vessels in the Atlantic, more than 17 of those taken in the Antilles.⁸⁴ The frequency of interlopers' assaults increased dramatically from the 1560s through the 1590s. 85 Not content with capturing trading vessels at sea, pirates, including Francis Drake, John Hawkins, and John Oxenham, conducted daring raids against Spanish cities, ports, and fleets. In 1586, Drake successfully sacked Santo Domingo and occupied it for a month, receiving a ransom of 25,000 ducats and stockpiled hides, sugar, and other exports.⁸⁶ English privateers predominated during open wars between Spain and England from 1585 through 1604. After 1600, French and Dutch interlopers rose in prominence.⁸⁷

In response to foreign incursions, the king established a new system of convoys (flotas) that would protect merchant vessels to and from the Americas. This system mandated that commercial vessels travel with commissioned military escorts for protection.⁸⁸ From the 1540s through the 1570s, the flota operated irregularly.⁸⁹ By the 1570s, the flota became regularized, escorting merchants into Caribbean through the Lesser Antilles and on to their destinations before reuniting the fleet in Havana for a return voyage. The flota system tended to sideline Santo Domingo for several reasons. First, the Seville consulado (merchants' guild) regulated the outfitting of ships, their cargoes, and their destinations. 90 Second, the desire to trade European goods for silver specie resulted in most trading vessels departing for the silver-exporting ports of the mainland. This meant that ships bound for Santo Domingo had to travel for some of their journey outside the safety of the larger flota and its military escorts. Third, by the 1580s, the timing of the fleet's arrival and departure did not correlate to that of the ginger harvest, meaning that merchants often had to ship green ginger, much of which spoiled en route.⁹¹ Although the flota system made shipping safer, fewer ships frequented Hispaniola.

^{84.} Paul E. Hoffman, The Spanish Crown and the Defense of the Caribbean, 1535-1585: Precedent, Patrimonialism, and Royal Parsimony (Baton Rouge: Louisiana State University Press, 1980), 26.

^{85.} Francisco Cabezos Almenar, "Piratería y corso en La Española: 1550-1650," Naveg@mérica 16 (2016): 20, http://revistas.um.es/navegamerica, accessed January 7, 2017.

^{86.} Moya Pons, History of the Caribbean, 37.

^{87.} Kris E. Lane, Pillaging the Empire: Piracy in the Americas, 1500-1750 (Armonk, NY: M. E. Sharpe, 1998), 57, 64-71, 97-102.

^{88.} Hoffman, Spanish Crown and the Defense, 33.

^{89.} Hoffman, Spanish Crown and the Defense, 71-96.

^{90.} Eufemio Lorenzo Sanz, Comercio de España con América en la época de Felipe II, 2 vols. (Valladolid: Diputación Provincial de Valladolid, 1979), 1:168-178.

^{91.} Aram, "Caribbean Ginger," 425.

As Hispaniola became more peripheral to the empire's trading patterns, the continued presence of foreign ships led to mutually beneficial, albeit illegal, contraband trade. On Hispaniola, most contraband was transferred along the *banda del norte* (the northern coast), which included the ports of Bayahá, Montecristi, and Puerto Plata. Plata Illicit trade in the region involved locals desperate to sell goods outside the highly regulated and infrequent flota system. Royal officials considered contraband trade to be the most pernicious problem on the island. Not only did the trade bypass royal taxation and trade monopolies, but it encouraged the continued presence of foreign interlopers in the region and exposed Catholic subjects to Protestant heresy. During the last quarter of the century, contraband trade grew to the point that officials and observers began to consider the drastic step of forcibly depopulating the settlements of the banda del norte.

MAROON RESURGENCE

For several decades following the maroon campaigns of the 1540s, maroon activity remained subdued. However, Spaniards did not attempt to reclaim the vast stretches of the island they controlled, and various reports from this period afford glimpses into the continuing perseverance of maroons throughout the island. In 1554, Lorenzo Bernáldez reported finding maroon bands composed of negros and indios near Nagua. In 1566, the audiencia reported that negros cimarrones had been reported wandering close to Santo Domingo. In 1571, the king authorized the conquest of a "pueblo de negros huidos" located about 36 miles from the capital. Although reports remained sparse, earlier patterns reemerged: the audiencia reiterated the close connection between maroons and the urban population of free and enslaved negros. Officials lamented that the presence of maroons in the hinterlands emboldened slaves and contributed to slave flight and unrest.

In response to maroon activity, Spanish officials continued to mobilize regular patrols of roads and hinterlands. By the 1560s, the patrols, once an ad hoc

- 92. The 'banda del norte' would come to include the western coastline and the settlement of Yaguana.
- 93. Cassá, Historia social y económica, 1:90-91.
- 94. "Information of oficio y parte by Lorenzo Bernáldez," 1563, AGI, Santo Domingo 11, N. 36, fols. 4v-5.
- 95. "Letter from the oidores Grajeda y Cáceres to the king," June, 16 1566, in Utrera, Historia militar, 2:178–179.
- 96. "Real cédula sent to the president and oidores of the Audiencia de Santo Domingo, "July 13, 1571, AGI, Santo Domingo 899, L. 2, fol. 178v.
 - 97. "Letter from the audiencia to the king," December 10, 1560, in Utrera, Historia militar, 2:398.
- 98. "Letter from Presidente Gregorio Gonzáles de Cuenca to the king," April 15, 1578, AGI, Santo Domingo 51, R. 1, N. 8, fol. 1; "Letter from the audiencia to the king," May 12, 1578, AGI, Santo Domingo 51, R. 1, N. 14, fol. 1v; "Letter from the oidores Grajeda y Cáceres to the king," June, 16 1566, in Utrera, *Historia militar*, 2:178–179; "Letter from President Antonio Mejia to the king," October 10, 1568, in Utrera, *Historia militar*, 2:398.

solution, had become a permanent policy. The cost of these patrols fell on the Spanish residents, with new taxes on taverns, wine, and wheat proposed to raise the funds necessary to pay for their operation. 99 In 1565, the city of Santo Domingo asked for and received royal authorization for the creation of "alcaldes visitadores de negros." These magistrates were charged with visiting slave estates to insure that masters were not inciting slaves to unrest or marronage through excessive cruelty or inattention. 100 Although active conflicts remained limited, Spanish policies suggest that the maroon communities continued to pose a threat to Spanish interests.

During the last quarter century, Spanish-maroon conflict became more frequent and more intense. The long-standing sanctuary of the Bahoruco featured prominently in these renewed campaigns (see Figure 3).

In 1578, the president of the audiencia warned that the region had taken in so many runaways that it had become troublesome to manage. 101 Oidor Aliaga estimated its size at 300 vecinos and growing. 102 By 1585, President Cristóbal de Ovalle warned that the community was becoming too temerarious and threatening surrounding areas. 103 In December 1585, a maroon named Pedro Criollo raised a force of 70 slaves from a sugar mill near Cazui and began a march on Santo Domingo. 104 Only through the timely intervention of a Spanish resident named Diego Caballero Bazán was the uprising put down. Caballero Bazán and 11 other Spaniards broke the uprising, but failed to capture Pedro, who remained at large with an unknown number of survivors. 105 Although it was thus saved from a widespread slave rebellion, the capital city would be sacked and occupied by Francis Drake only days later.

Drake's successful attack appears to have increased the Spanish fears of fighting enemies "by sea and by land." The island's authorities may have been aware of Drake's earlier exploits among maroons on the Isthmus of Panama and feared future maroon alliances with foreign interlopers. 106 The cabildo of Santo

^{99. &}quot;Letter from the oidores Grajeda y Cáceres to the king," June, 16 1566, in Utrera, Historia militar, 2:178-179; "Instructions given to the procurador of the island," 1573," in Utrera, Historia militar, 2:399.

^{100. &}quot;Royal cédula that the city establish that which is convenient concerning alcaldes de negros," AGI, Santo Domingo, 899, L. 1, fols. 389-390.

^{101. &}quot;Letter from President Gregorio Gonzáles de Cuenca to the king," April 15, 1578, AGI, Santo Domingo 51,

^{102. &}quot;Letter from Oidor Aliaga to the king," May 20, 1578, AGI, Santo Domingo 51, R. 1, N. 15, fol. 1v. The use of 'vecinos' complicates this assessment, because it is not clear whether the oidor intended vecinos to mean male heads of household or to include all residents, male or female, young or old. If the former, the actual number of residents may have been significantly higher.

^{103. &}quot;Letter from President Ovalle to the king," January 25, 1585, AGI, Santo Domingo 51, R. 8, N. 79, fol. 1.

^{104. &}quot;Information of oficio y parte by Diego Caballero Bazan," 1598, AGI, Santo Domingo 15, N. 39, fols. 1v.

^{105. &}quot;Letter from President Ovalle to the king," February 23, 1586, AGI, Santo Domingo 51, R. 8, N. 86, fol. 1v. 106. Pike, "Black Rebels," 255-258.

Cape of San Nicolas

Nontecristi

Puerto Real

Areas of Maroon Activity

Limits of Settlement (1606)

Spanish Settlements

FIGURE 3
Areas of African Maroon Activity on Hispaniola, 1570s–1610s

Source: Limits of Spanish settlement following "Devastaciones (1605–1606)" in Moya Pons, *Manual de historia dominicana*, n.p. Map by author.

Domingo knew enough about events in Panama to request that the king authorize it to pursue a negotiated peace with the islands' maroons, to be modeled after one used to pacify maroons in that region. Nevertheless, calls for military expeditions increased in the years that followed. In March 1587, the cabildo of Yaguana painted a bleak picture of the maroons' control of the Bahoruco and their ability to disrupt Spanish communities on the island:

On this island there have rebelled various *negros* and there are many now and their numbers have grown such that they have made a settlement or settlements called the Bahoruco, where we have received word that there are a large number of people. Every day they come to the mills and steal *negros*, some are taken by force, others go willingly. They even communicate secretly with *negros mansos*. They continue building up and fortifying themselves, having so much temerity and imprudence that they now come to take us from our homes without our being able to resist them.¹⁰⁸

The lure of the Bahoruco stretched farther than Spaniards in Yaguana may have realized. In 1590, slaves fleeing the pearl fisheries on Margarita reportedly planned to use their canoes to reach the safety of the Bahoruco. ¹⁰⁹ The

^{107. &}quot;Instructions from the cabildo and regimiento of the city of Santo Domingo given to Licenciado Diego de Leguizamon," AGI, Santo Domingo 73, N. 116, fol. 8.

^{108. &}quot;Cabildo of Yaguana to the king," March 5, 1587, in Utrera, Historia militar de Santo Domingo, 3:95.

^{109. &}quot;Captain Miguel Pinyol to the king" 1593, AGI, Santa Fe 97, N. 42, fols. 720v-721, 722v-723.

reputation of the Bahoruco as a refuge for runaway slaves had spread almost a thousand miles across the Caribbean. These growing fears led to action. Between 1592 and 1598, the Spanish made at least four entradas (armed expeditions) into the region. 110 Although the two governors during this period praised the campaigns, the surviving documentation does not indicate how many maroons were encountered, killed, or recaptured. Interestingly, Antonio de Ovalle, the captain of the first two entradas, succeeded in convincing several slaves to surrender in return for their freedom, provided they resettled themselves at the former site of San Juan de Maguana. 111 In return for his service, Ovalle received the community as a corregimiento (a district under Spanish rule) with an income of 100,000 maravedis. This community appears to have remained coherent through 1606, when it numbered 25.

MAROONS AND THE DEVASTACIONES DE OSORIO

As the new century dawned, efforts to prevent contraband trade reignited and even expanded the territorial conflict between Spaniards and maroons. Just as renewed campaigns swept through the Bahoruco, royal officials on the island initiated a series of intense investigations into contraband trade. In 1594 and 1595, these investigations resulted in scores of convictions against some of the most prominent figures in the colony. 112 To curb the widespread, endemic contraband, royal officials considered extreme measures. Since at least 1573, the king had received proposals for relocating communities along the banda del norte to prevent contraband trade. 113 The final shape of such a policy appears to have come from two long missives sent by the audiencia's escribano de cámara (clerk of the court), Baltasar López de Castro, in 1598.

The letters detailed a program for relocating the residents of the contraband ports of Bayaha, Puerto Plata, and Yaguana to the interior near Santo Domingo. 114 Initially the proposals were ignored, but following the ascension of Phillip III

^{110.} Two entradas appear to have been made during the tenure of Lope de Vega Portocarrera by Antonio de Ovalle. "Real cédula to the president and audiencia of Santo Domingo concerning the estate of Captain Antonio de Ovalle," April 17, 1592, AGI, Santo Domingo 900, L. 5, fols. 116v-117; "Letter from President Lope de Vega Portocarrera to the king," December 10, 1596, AGI, Santo Domingo 51, R. 8, N. 156, fol. 2. Two more entradas were made during the tenure of Diego Osorio, a failed effort by Alonso de Fuenmayor and a later attempt by Jerónimo de Agüero Bardecí. Utrera, Historia militar, 3:342.

^{111. &}quot;Letter from President Antonio de Osorio to the king," October 12, 1606, AGI, Santo Domingo 52, R. 6, N. 73, fols. 1v-2; Rodríguez Demorizi, Relaciones históricas de Santo Domingo, 2:349–352.

^{112.} Rodríguez Demorizi, Relaciones históricas de Santo Domingo, 2:150-160. In many cases it appears that punishments were vacated or not enforced because of ongoing disputes over jurisdiction.

^{113. &}quot;Real cédula ordering the audiencia to report on where certain pueblos could be relocated," January 19, 1573, AGI, Santo Domingo 868, L. 3, fols. 3v-4; "Letter from Fiscal Villanueva Zapata to the king," August 1, 1576, AGI, Santo Domingo 50, R. 12, N. 52, fol. 1.

^{114. &}quot;First memorial conserning the remedy of the contraband trade on Española," November 20, 1598, and "Second memorial," November 20, 1598, in Rodríguez Demorizi, Relaciones históricas de Santo Domingo, 2:161-188.

the Council of the Indies moved to implement them. ¹¹⁵ In 1603, a series of royal cédulas commissioned the newly appointed governor of the island, Antonio de Osorio, to undertake the plan proposed by López de Castro. Most scholars have rightly emphasized that this project primarily targeted contraband trade. ¹¹⁶ Notably, but unremarked by scholars, López de Castro's recommendations also considered the island's maroons as justification for the policy.

In his first letter, López de Castro mused that as contraband traders became more aware of the island's inhabitants they would make allies of the maroons. He claimed that with only the aid of the Bahoruco the entire island could be taken. ¹¹⁷ In his second letter, López de Castro emphasized that the remoteness of the communities in the banda del norte put them at risk of attack by both corsairs and "the negro slaves who wish to rebel and make themselves lords of [the communities]. 5118 López de Castro went on to recount a long history of maroon leaders, including Juan Vaquero, Lemba, and Juan Criollo, before proposing that relocated communities would be better able to defend against corsairs and negros because they could unite their Spanish residents more quickly in an emergency. Many contemporary opponents of this policy noted astutely that such a dislocation would actually benefit Spain's enemies, opening up the coast and interior to both foreigners and maroons. 119 Despite local opposition, Osorio proceeded with the depopulation, which would become known as the Devastaciones de Osorio, and in so doing opened the island to new waves of maroon conquest and settlement.

Foreshadowing the future course of events, the cabildo of Santo Domingo wrote to the king in 1604, vehemently objecting to the implementation of the plan. They opined that some slaves in the banda del norte would use the disruption to stay in the region and continue the contraband trade, while others would flee to seek liberty in the depopulated lands. These fears came to be realized as soon as Osorio enacted the depopulation. In January 1605, Osorio informed the king that a group of citizens from Bayaha had refused to relocate and had

^{115.} Juan Jose Ponce-Vázquez, "Casting Traitors and Villains: The Historiographical Memory of the 1605 Depopulations of Hispaniola," in *Sites of Memory in Spain and Latin America: Trauma, Politics, and Resistance,* Aída Díaz de León, Marina Llorente, and Marcella Salvi, eds. (Lanham, MD: Lexington Books, 2015), 156–157.

^{116.} For example, see Genaro Rodríguez Morel, "Las devastaciones de Osorio y el surgimiento del criollo en Santo Domingo," *CLÍO* 85:191 (2016): 279–295; Cassá, *Historia social y económica*, 1:87–95; Deive, *Los guerrilleros negros*, 61; "Devastaciones de 1605 y 1606" in Rodríguez Demorizi, *Relaciones históricas de Santo Domingo*, 2:109–127.

^{117. &}quot;First memorial conserning the remedy of the contraband trade on Española," November 20, 1598, in Rodríguez Demorizi, *Relaciones históricas de Santo Domingo*, 2:171.

^{118. &}quot;Second memorial," November 20, 1598, in Rodríguez Demorizi, Relaciones históricas de Santo Domingo, 2:186–187.

^{119. &}quot;Letter from Jerónimo Torres, escribano of Yaguana, concerning contraband," May 29, 1577, AGI, Patronato 259, R. 67, fols. 4–6v; Deive, Los guerrilleros negros, 61–62.

^{120. &}quot;Memorial from the cabildo of Santo Domingo," August 25, 1604 in Rodríguez Demorizi, Relaciones históricas de Santo Domingo, 2:260-261.

fortified themselves in the valley of Guaba. He warned that this group of Spanish rebels could be joined by the negros "who regularly run away." ¹²¹ In August 1605, Osorio reported that between 60 and 70 slaves had fled to the banda del norte, where they supported themselves by raising livestock on hidden ranches and trading hides with foreign ships, and enjoyed the liberty they desired. 122 This report likely underestimates the number of slaves who used these dislocations to their advantage by seeking freedom in newly vacated areas. One cannot forget that slaves from the banda del norte knew the region and its resources, and may have already had contact with maroons living in nearby communities.

To address resistance by Africans and Spaniards, Osorio expanded the practice of sending out roving patrols. By mid 1606, at least three patrols scoured the banda del norte. One operated between Yaguana and San Juan de Maguana, another between Yaguana and Guaba, and a third roamed the areas between Bayaha, Montecristi, and Puerto Plata. In the month of September 1606, Osorio documented the capture of nearly 70 slaves, of whom 46 were captured by the patrol roving along the western coastline between Yaguana and Bayaha. ¹²³ By October 1606, five squads comprised of 200 soldiers scoured the banda del norte. 124 Over the winter, these patrols captured more than 150 slaves and executed more than 30 contraband traders. 125 Osorio's successor, Diego Gómez de Sandoval, maintained four squads totaling 200 men, through at least 1610. 126 These squads appear to have focused on the coast, regularly checking the ports frequented by foreign ships and contraband traders. When maroons were reported, existing patrols were dispatched, or ad hoc squads deployed. 127 For example, in mid 1609, a 40-man squad patrolled the far side of the salvarayas (line of demarcation) with orders to execute maroons who resisted and return those who surrendered peacefully to their owners (see Figure 3). 128

^{121. &}quot;Letter from Antonio de Osorio to the king," January 24, 1605, AGI, Santo Domingo 52, R. 5, N. 19, fol. 2. 122. "Letter from Antonio de Osorio to the king," August 20, 1605, AGI, Santo Domingo 52, R. 5, N. 28, fols.

^{123. &}quot;Account of the orders that have been given to guard the ports of the banda del norte," September 2, 1606, in Rodríguez Demorizi, Relaciones históricas de Santo Domingo, 2:353-356.

^{124. &}quot;Letter from Antonio de Osorio to the king," October 12, 1606, AGI, Santo Domingo 52, R. 6, N. 74. 125. "Letter from Antonio de Osorio to the king," March 23, 1607, AGI, Santo Domingo 52, R. 7, N. 88, fol. 1v.

^{126. &}quot;Letter from Diego Gómez de Sandoval to the king," October 23, 1608, AGI, Santo Domingo 52, R. 8, N. 136, fol. 1v; "Letter from Diego Gómez de Sandoval to the king," May 12, 1609, AGI, Santo Domingo 53, R. 1, N. 18, fol. 2; "Letter from Diego Gómez de Sandoval to the king," May 2, 1610, AGI, Santo Domingo 54, R. 1, N. 10, fol. 1.

^{127. &}quot;Letter from Antonio de Osorio to the king," December 31, 1607, AGI, Santo Domingo 52, R. 7, N. 100, fol. 1; "Letter from Diego Gómez de Sandoval to the king," May 8, 1609, AGI, Santo Domingo 53, R. 1, N. 9, fols. 1v-2; "Letter from Diego Gómez de Sandoval to the king," January 12, 1611, AGI, Santo Domingo 54, R. 1, N. 42.

^{128. &}quot;Letter from Diego Gómez de Sandoval to the king," May 8, 1609, AGI, Santo Domingo 53, R. 1, N. 9, fol. 2.

In the years following the Devastaciones de Osorio, encounters between these patrols and maroons revealed an island abounding in maroons, some living in long-standing sanctuaries, others in communities newly formed by the depopulation. In 1607, Osorio reported an expedition to capture a mixed group of "hombres blancos y negros" who had fled to the island of Tortuga. Members of this band later fled from Tortuga to Cabo San Nicolás, where some were captured and taken to Santiago de Cuba. ¹²⁹ In 1608, the newly arrived governor Diego Gómez de Sandoval complained that the Bahoruco served "as a cave for thieves and for collecting [slaves] that flee this city." ¹³⁰ The description of the region as a cave may reference the maroons' strategy of using caves as hideouts, a practice that appears to have Taino roots. ¹³¹

In late 1608, Oidor Villalobos investigated reports of a sizable maroon population near Puerto Plata. A squad sent to explore the countryside discovered a settlement numbering more than 30 persons, with huts and cultivated fields of yucca, banana, sweet potatoes, corn, rice, beans, tobacco, and cotton. After a brief battle, the squad captured ten of the 30 or so residents. Similarly, in late 1610, a patrol led by Captain Esteban Peguero stumbled across a community of more than 70 maroons in the Sierra de la Cabuyas, about 20 miles from Santo Domingo. The discovery occurred one evening after sunset, when Peguero "heard the drumming of the Angolans' dances followed by those of the creoles' dances." Once alerted, the patrol entered a settlement they found to be at least 30 years old, complete with homes, fields, and corrals for keeping pigs. After a brief engagement, Peguero succeeded in negotiating an agreement with the community's leaders. The two leaders, a creole and an Angolan, would be

^{129. &}quot;Letter from Antonio de Osorio to the king," August 20, 1607, AGI, Santo Domingo 52, R. 7, N. 97, fol. 1; "Letter from Antonio de Osorio to the king," December 31, 1607, AGI, Santo Domingo 52, R. 7, N. 100, fol. 1.

^{130. &}quot;Letter from Diego Gómez de Sandoval to the king," October 3, 1608, AGI, Santo Domingo 52, R. 8, N. 132, fol. 1. Gómez de Sandoval would reiterate these concerns in 1609 and 1611. "Letter from Diego Gómez de Sandoval to the king," August 20, 1609, AGI, Santo Domingo 53, R. 1, N 29, fol. 1v; "Letter from Diego Gómez de Sandoval to the king," Jul. 17, 1611, AGI, Santo Domingo 43, R. 2, N 17, fol. 1v.

^{131.} Bernardo Vega, "Arqueología de los cimarrones del Maniel del Bahoruco," Boletín del Museo del Hombre Dominicano 12 (1979):11-48.

^{132.} These descriptions of maroon communities substantiate the scant archaeological remains of maroon sites. Even when establishing settlements, maroons constructed wooden and thatched huts unlikely to be preserved in the archaeological record. Terrance Weik, "Archaeology of the African Diaspora in Latin America," *Historical Archaeology* 38:1 (2004): 35–38; Arrom and García Arévalo, *Cimarrón*, 48–53; Moisés de Soto David, "Un hallazgo arqueológico: armas y objetos del negro cimarrón," *Boletín del Museo del Hombre Dominicano* 22 (1989): 83–91; Kathleen Deagan, "The Archaeology of the Spanish Contact Period in the Caribbean," *Journal of World Prehistory* 2:2 (1988): 222–223.

^{133. &}quot;Letter from Mexia de Villalobos to the king," May 28, 1609, AGI, Santo Domingo 53, R. 1, N. 24 fol. 1. 134. "Letter from Gómez de Sandoval to the king," January 12, 1611, AGI, Santo Domingo 54, R. 2, N. 42. The organization of maroons by ethnicity conforms to patterns examined elsewhere, especially in the case of the maroons of Panama's Bayano. Wheat, Atlantic Africa and the Spanish Caribbean, 53–67; Tardieu, Cimarrones de Panamá, 204–221; Jane Landers, "The Central African Presence in Spanish Maroon Communities," in Central Africans and the Cultural Transformations in the American Diaspora, Linda M. Heywood, ed. (Cambridge: Cambridge University Press, 2002), 227–241.

freed, along with their wives. The remaining residents were obliged to return to their previous owners and promised that would be treated well; if not, they could be granted a license from the governor to be sold to new masters. These arrangements secured the surrender of 64 of the community's 76 residents, nine maroons chose to flee. The others did not fare well: despite his promises, Gómez de Sandoval ordered that the newly surrendered maroons be sold off the island.

In 1611, the capture of a French sailor, Guillermo Pereya, revealed the location of a maroon community on Cabo Tiburón in the far west of the island. Interviewed personally by Gómez de Sandoval, Pereya recounted a harrowing tale that wove together piracy, contraband, and maroons. 135 After Pereyra left Le Havre in 1606, an English ship attacked and captured his ship taking the crew prisoner. For more than a year, Pereya lived as a prisoner of the English. Eventually, the English abandoned him on Hispaniola, near Cabo Tiburón. There he encountered four maroons who took him to their community. For four years he lived among 50 maroons, who managed wild livestock in the region, tanned hides, and salted pork. Sometime in early 1611, two English ships and a Dutch vessel visited Cabo Tiburón to trade. In return for 200 hides and salt pork, the maroons received ten muskets, powder, shot, cord, lances, Rouen cloth, canvas, knives, thread, and 23 slaves who had been stolen from a Portuguese slave vessel. Pereya convinced one of the English captains to take him aboard. After more changes of fortune, Pereya found himself aboard a Spanish vessel bound for Santo Domingo, where he testified to his experiences. In response, Gómez de Sandoval sent patrols to conquer the maroon settlement on Cabo Tiburón. The efforts continued through 1612 and resulted in the capture of more than 40 maroons, suggesting that between 20 and 30 remained at large. 136

After the flurry of anti-maroon activity between 1610 and 1612, Spanish-maroon conflicts diminished from 1613 through the end of Gómez de Sandoval's tenure. In 1622, Gómez de Sandoval submitted a long información de oficio y parte in which his anti-maroon activities featured prominently. He claimed personal credit for Captain Peguero's successful campaign, but he did not mention the entradas made in Cabo Tiburón. His recounting included reference to several campaigns undocumented in his official correspondence. Most notably, he claimed to have personally led a campaign into the mountains of the Bahoruco at great personal cost. Although he made much of the hardships of a 40-day expedition, he and his men managed to kill only five maroons and capture

^{135. &}quot;Letter fromGómez de Sandoval to the king," May 29, 1611, AGI, Santo Domingo 54, R. 2, N. 49, fol. 2. 136. "Letter from Gómez de Sandoval to the king," October 12, 1611, AGI, Santo Domingo 54, R. 2, N. 76; "Letter from Gómez de Sandoval to the king," January 15, 1612, AGI, Santo Domingo 54, R. 3, N. 82.

eight, a somewhat meager result for a region that had held at least 500 maroons prior to the dislocations and marronage caused by the devastaciones. Gómez de Sandoval also claimed credit for recovering more than 50 runaway slaves from scattered settlements located on the Río Ozama; near the source of the Río Yuna; on the Río Baní; on the Río Casuí; near the settlement of Seibo; and on the *arroyo hondo* near the settlement of Higuey, among others. As with his claims for the Bahoruco, 50 seems a modest number, given the many settlements listed. Moreover, all the sites mentioned were located within the boundaries established after the devastaciones. The clustering of these sites suggests that after the anti-maroon activities of 1606–12, continuing operations had turned inward, ignoring the banda del norte beyond the salvarayas and focusing on the territories that now constituted the Spanish colony.

Overall, the island during the first quarter of the seventeenth century seemed a bifurcated colony. In the wake of the devastaciones, Spanish settlement and economic interests had further consolidated in the interior and along the southeastern coast. Royal law and the island's officials enforced this isolation under penalty of death. The west and north of the island sat officially depopulated and off limits. In these areas, and remote parts of the east, a constant trickle of African runaways joined long-resident maroons living in isolated settlements. In the Bahoruco such communities likely numbered in the hundreds. Elsewhere, evidence suggests that communities of several dozen to several score had carved out spaces in the landscape. Importantly, many of these settlements appear to have sustained themselves by cultivation of diverse agricultural goods and the pastoral management of wild European livestock. By the late sixteenth and early seventeenth centuries, many of Hispaniola's maroons appear to have eschewed raiding of Spanish settlements and commerce, opting instead to pursue quiet isolation far from the eyes of Spanish officials.

The apparent cooling of open Spanish-maroon conflict after 1612 likely reflects the establishment of a new norm. Spanish officials maintained patrols, although these appear to have focused more on pursing runaway slaves than hunting down remote maroon settlements. Those maroons who continued to inhabit the Bahoruco and other remote communities faced periodic but largely ineffective campaigns of suppression. Those that remained beyond the salvarayas would soon find themselves increasingly caught up in French

^{137. &}quot;Letter from the cabildo of Santo Domingo to the king," June 30,1640; "Letter from the cabildo of Santo Domingo to the king," February 5, 1641, in Genaro Rodríguez Morel, Cartas del Cabildo de Santo Domingo en el siglo XVII (Santo Domingo: Editora Buho, 2007), 311, 318.

^{138.} Deive, Los guerrilleros negros, 75–89, 143–168; Vega, "Arqueología de los cimarrones del Maniel del Bahoruco; " Carlos Esteban Deive, Los cimarrones del maniel de Neiba: Historia y etnografía (Santo Doming: Banco Central de la República Dominicana, 1985).

expansion. Unfortunately, the experiences of maroons in the island's west between the devastaciones and early French settlement appear nebulous. Nevertheless, as the French implemented an increasingly harsh sugar regime, runaways began to flow into Spanish territory. The flow of slaves across the border between French Saint-Domingue and Spanish Santo Domingo would eventually feature prominently in the conflicts between those colonial powers. While the experiences and actions of seventeenth and eighteenth century maroons profoundly shaped colonialism on both sides of the island, a discussion of that period is beyond the scope of this work.

CONCLUSION

African resistance strongly shaped the first century of Spanish Hispaniola. Although that resistance is often considered a byproduct of economic and labor arrangements imposed by Spanish colonialism, this article emphasizes that maroons, first indigenous and then African, occupied broad swaths of the island, establishing self-sufficient subsistence communities. The ability of maroons to free themselves from the bonds of slavery, claim suitable locations, construct a subsistence base, liberate other slaves from Spanish captivity, and defend their communities by force of arms must be understood as a unique form of conquest.

The recasting of maroons as conquerors calls into question the timeline of Spanish conquest on Hispaniola. In general, scholars have considered Ovando's 1503 campaign to be the decisive conquest that brought the island fully under Spanish dominion. Yet, this article suggests that maroon activity from as early as 1519 belied the completeness of the initial Spanish conquest. From 1519 through the devastaciones and beyond, maroons consistently challenged Spanish claims to sovereignty over the island's people and lands. Moreover, the constant conflicts between maroons and Spaniards cannot be divorced from the seventeenth-century decision to depopulate the north and west of the island. Spanish-maroon conflict may not have been the primary impetus for the devastaciones, but it did shape the initial proposal of such a policy, just as decades of maroon conquests had laid bare the inability of Spanish authorities to control the territorial expanse of the island.

For over a century, maroons proved to be a persistent challenge to Spanish authorities. The persistence and proliferation of maroon activities during the sixteenth century contributed to the radical decision in 1603 to abandon the western and northern bands of the island. Ultimately, this reappraisal of Spanish-maroon conflict reveals the Spanish conquest of Hispaniola as an

638 ROBERT C. SCHWALLER

incomplete and prolonged process that lasted well into the seventeenth century. Given these realities, the entire sixteenth century can be recast as a period of contested conquests, with early Spanish efforts undone by maroons and challenged by foreign interlopers. In this light, the devastaciones can be understood as a Spanish attempt at retrenchment and consolidation during an ongoing, incomplete conquest. In fact, one might argue that the Spanish conquest of Hispaniola remained incomplete until at least the Treaty of Ryswick in 1697, recognizing that maroons continued to pose problems to Spanish control even after the colony's territorial bounds were solidified. In recasting maroons as conquerors, this article adds to our understanding of the Spanish conquest by recognizing the role played by Africans in contesting Spanish claims to land, people, and resources. In Hispaniola, African resistance to slavery resulted in more than just a rejection of European colonial institutions—it actively challenged Spanish claims of conquest. Recognizing that maroons could conquer allows for a greater recognition of the many actors that contributed to the complex, drawn-out ebb and flow of European conquests in the Americas.

Finally, recognizing maroon conquests affords us a more nuanced view of colonial landscapes. Europeans claimed broad swaths of land by virtue of conquest and occupation. Recasting maroons as conquerors challenges Spanish projections of authority over the Americas. Maroon communities may have represented fragile enclaves of resistance. Their existence could be at times fleeting and their locations transitory, their security dependent on careful planning and constant vigilance. They always faced a better armed and equipped foe. Nevertheless, their persistent presence on the landscape demonstrates that despite Spanish claims to sovereignty, Spaniards did not effectively control all the lands they purported to have conquered. To the contrary, runaway African slaves had become conquerors in their own right.

University of Kansas Lawrence, Kansas schwallr@ku.edu

ROBERT C. SCHWALLER