Proceedings of the Prehistoric Society 88, 2022, pp. 79–96 © The Author(s), 2022. Published by Cambridge University Press on behalf of The Prehistoric Society. This is an Open Access article, distributed under the terms of the Creative Commons Attribution licence (https://creativecommons.org/licenses/by/4.0/), which permits unrestricted re-use, distribution, and reproduction in any medium, provided the original work is properly cited. doi:10.1017/ppr.2022.11 First published online 15 November 2022

Who Made the White Gold? Exploring the Demographics of Iron Age Salt Production in England through Fingerprint Analysis

By MEREDITH LAING¹ \bigcirc

Ancient fingerprints preserved in clay artefacts can provide demographic information about the people who handled and manufactured them, leaving their marks as an accidental record of a moment's interaction with material culture. The information extracted from these ancient impressions can shed light on the composition of communities of practice engaged in pottery manufacture. A key component of the process is a comparator dataset of fingerprints reflecting as closely as possible the population being studied. This paper describes the creation of a bespoke reference collection of modern data, the establishment of an interpretive framework for prehistoric fingerprints, and its application to assemblages of Iron Age briquetage from coastal salterns in eastern England. The results demonstrate that briquetage manufacture was constrained by age and sex.

Keywords: fingerprints, Iron Age, pottery, salt, briquetage, communities of practice

Fingerprints are sometimes preserved in the surface of clay and their potential to provide information about the people involved in making the artefacts has been recognised for some time (Primas 1975; Kamp et al. 1999; Králík & Novotný 2003; Hruby 2011; Sanders 2015; Zadeh 2017; Blaževičius 2019; Fowler et al. 2019; 2020). However, to date little work has been carried out applying techniques of fingerprint analysis to British prehistoric material. This article reports on the development of a technique tailored to later prehistoric material and its application to assemblages of ceramic material associated with salt extraction activities during the Iron Age. The scale and widespread nature of salt production attests to its value to later prehistoric societies across Europe and further afield. The utilitarian nature of ceramics employed in the processes of boiling brine to extract salt crystals lends itself to the accidental preservation of fingerprints (and sometimes impressions of whole fingertips), which presents an opportunity to explore who was involved in production

of this valuable resource. The methods described herein are applicable beyond the case study assemblages to a wide range of ceramic artefacts and, with adaptations, to fingerprints preserved in other materials.

Analysing fingerprints allows insights into the demographic constitution of communities of practice, namely groups of people united by an interest or a craft and who share and deepen their knowledge of it by continual interaction, developing over time a body of common knowledge, practices, and approaches (Lave & Wenger 1991; Wenger *et al.* 2002). In the context of this research, communities of practice are those social networks in which the salt makers shared a technological tradition involving the manufacture of briquetage and the extraction of salt from sea water. This article explores the question of who made up communities of salt makers, focusing on evidence from Iron Age coastal salt working sites in eastern England.

FINGERPRINTS

The visible lines on the skin of the fingertips are known as epidermal ridges. Each person's ridge pattern (comprising a central arch, whorl or loop, and surrounding

¹The University of Leicester, University Road, Leicester, LE1 7RH, United Kingdom. Email: mjilaing@gmail.com

lines with macro-features and ridge minutiae) is unique and develops in utero, being complete before birth (Gowland & Thompson 2013). Once formed, fingerprint patterns do not change. Ridge number and pattern are independent of age and ridges increase in size rather than number as the fingers grow. Once an individual reaches maturity, epidermal ridge characteristics are not affected by increasing age or by environmental factors (Mundorff *et al.* 2014).

Within geographically defined populations there is sexual dimorphism within the epidermal breadths of adult males and females, as well as differences in the mean ridge breadths between discrete populations (Acree 1999; Gungadin 2007; Gutiérrez-Redomero *et al.* 2008; 2011; 2013; 2014; Nayak 2010a; 2010b; Nithin 2011; Agnihotri 2012; Eshak *et al.* 2013; Krishan *et al.* 2013; Mundorff *et al.* 2014).

METHODOLOGY

Given the known geographic differences in epidermal ridge measurements, it was considered important to use a reference dataset matching as closely as possible the archaeological population under study. The shortage of published studies of British or northern European populations and the lack of data for subadults meant that, to study fingerprints found on British prehistoric artefacts, it was necessary to create a modern reference dataset of fingerprints from the same broad area as that under study. This approach was also adopted by Zadeh (2017) who examined Bronze Age Austrian fingerprints using modern Austrian fingerprints as a comparator. It is acknowledged that population movements during and since the prehistoric period mean there is no certain correlation between modern and prehistoric prints but a broadly geographically matched modern data set provides the best source of reference material.

Approval was obtained from the Ethics Committee at the University of Leicester for the collection of inked fingerprints from participants and parental or guardian consent was obtained in relation to each participant under the age of 18. Inked fingerprints from all ten digits were collected from 256 participants aged 4 years to adult (Table 1). Ethnographic research has shown that children start to become involved in pottery production from age 5 (Crown 2014), therefore 4 and 5 year olds were considered to be the youngest age group required for the study. Collection was restricted to Caucasian Europeans but not just British individuals, given that isotopic

TABLE 1. AGE AND SEX OF PARTICIPANTS IN FINGERPRINT REFERENCE COLLECTION

Age (yrs)	No. females	No. males	Total	
4	10	8	18	
4 5	7	3	10	
6	12	8	20	
7	10	5	15	
8	6	6	12	
9	6	8	14	
10	7	9	16	
11	8	6	14	
12	9	4	13	
13	6	5 5	11	
14	2	5	7	
15	6	6	12	
16	7	6	13	
17	3	9	12	
18	5	4	9	
Over 18	32	27	59	
Total	136	120	256	

analysis has shown that many later prehistoric inhabitants of the British Isles had origins in continental Europe (Sheridan 2008; Olalde *et al.* 2018; Patterson *et al.* 2021) and populations are not static.

Inked fingerprints were scanned at 1200 dpi and the measurement tool in Adobe Photoshop CC was used to measure the epidermal ridges, calibrated by reference to 1 mm square graph paper fixed to each inked fingerprint recording form. Following Kamp et al. (1999), Mundorff et al. (2014), and Zadeh (2017), measurements were taken by drawing a line perpendicularly over a group of epidermal ridges starting at the beginning of an inked line representing a ridge and terminating with the edge of a furrow, thus giving measurements over a series of ridge and furrow sets. For each fingerprint, two lines were drawn at the distal end, perpendicularly across at least ten epidermal ridges, starting three or four ridges out from the centre, at approximately '10 to 2' positions, providing measurements from both the radial and ulnar sides of the digit (Fig. 1). The distal region was used to avoid distortion from the central whorl or arch features of the prints and because informal observation of pottery making indicates people use the tips of their fingers more than the proximal area when shaping pottery.

The edges of each print were avoided as the lines become less distinct due to the curvature of the fingertip away from the paper. Mean Ridge Breadth (MRB) was calculated by dividing the length of the line drawn over the ridges by their number. The two calculations



Fig. 1. Inked fingerprint measurement technique

were averaged to give an MRB for each digit. The digits were averaged to give an overall MRB for each individual. It is accepted that using the overall MRB for each participant masks the variation in MRB of individual digits. However, given that it will not be clear from a print left on pottery which digit made it, the overall MRB is considered a useful (if, by its nature, average) guide to the size of epidermal ridges of individuals. Month and year of birth, sex, and height were also recorded for each participant.

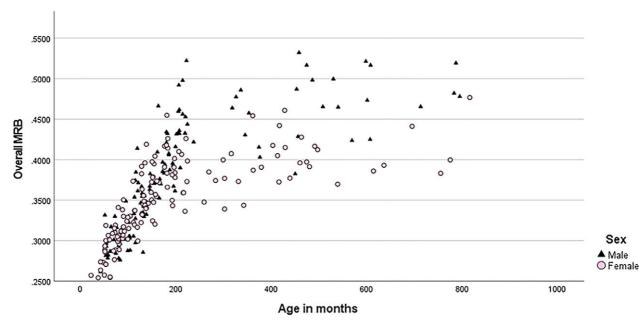
It is possible to use density of ridges in a defined area to infer sex of adult print makers (Sanders 2015; Fowler *et al.* 2019; 2020, although Zadeh 2017 argues it is unreliable) but as the primary focus of this study was age, MRB was the preferred measurement (Kamp *et al.* 1999; Hruby 2011; Zadeh 2017; Blaževičius 2019).

Tests for inter- and intra-rater reliability were performed to check the robustness of the method when performed by different individuals and by the same individual on different days. Intra-class correlation coefficients were 0.849 for inter-rater and 0.992 for intra-rater tests, indicating the methods used to take measurements to create the reference collection were methodologically robust.

The relationship between age and overall MRB (Fig. 2) has a clear trend of increasing MRB with age until around 180–200 months. After this, the correlation is less evident and a broad pattern of sexual dimorphism emerges, with females generally (although not exclusively) having narrower MRBs than males. MRBs over 0.48 mm were exclusively from males over 16 years.

There is also clear correlation between an individual's height and their overall MRB (Fig. 3). The Pearson correlation coefficient for bivariate data (height and MRB) is 0.838, indicating strong correlation and thus the importance of considering height when interpreting MRB. Given the broad correlation between height and MRB, height should be translated into age using a knowledge of height variability in the population under study (Kamp *et al.* 1999). Therefore, it is important to consider stature in the period to which specific archaeological fingerprints date.

In the British Iron Age, stature, albeit from temporally and regionally limited inhumation burials, is reported as 168 cm for males and 162 cm for females (Roberts & Cox 2003), or 167 cm for males and 156 cm for females (Dent 2010). Combining these provides an average height of 167.5 cm for adult males and 159 cm for adult females. The average height for adult males (18 years and over) in the modern reference collection was 180 cm and for adult females was 167 cm, respectively 12.5 cm and 8 cm taller than the Iron Age averages. Both are slightly higher than averages in published studies on adult height in the UK (Moody 2013; NCD Risk Factor Collaboration 2016; Galofré-Vilà et al. 2017; National Institute for Health and Care Excellence 2017) but this may be a result of the relatively small sample size or the socio-economic status of the participants. Prehistoric subadult heights are harder to gauge as we do not know the relationship between growth rates and chronological age for later British prehistoric populations. Subadult heights in the



M. Laing. FINGERPRINT ANALYSIS OF IRON AGE BRIQUETAGE

Fig. 2. Average MRB by age in months

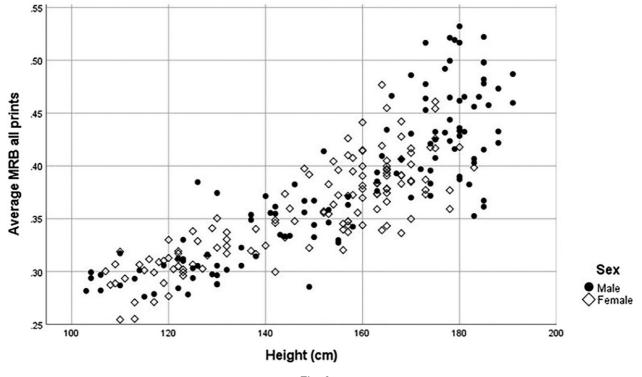


Fig. 3. Average MRB and height

TABLE 2. MRB AND INTERPRETATION FOR IRON AGE FINGERPRINTS

Mean ridge breadth (mm)	Iron Age interpretation		
	child ≤ 7 yrs child ≤ 9 yrs child ≤ 10 yrs females ≥ 8 yrs; males 7–16 yrs females ≥ 14 yrs, males ≥ 13 yrs males ≥ 16 yrs adult males		

reference collection fall within the parameters of 'UK90' (a chart containing growth data for 25,000 white British children) which is considered reliable by a working party of the Royal College of Paediatrics and Child Health (Wright *et al.* 2002; Cameron & Hawley 2010).

The reference collection data and knowledge of average heights during the British Iron Age enable a series of parameters to be developed for interpretation of archaeological fingerprints. MRB is used to determine the height of the printmaker and then their age is determined based on a rescaling of height data to reflect changes in average height between the Iron Age and now.

As one cannot initially tell whether a male or female made a fingerprint, a uniform approach to rescaling to account for height difference was employed. The mean of the adult height differences (94.1%) was used to adjust the height profiles for all ages to be of potential applicability to Iron Age populations. This assumes that although average heights have changed since the Iron Age, the relationship between height and MRB has not changed significantly.

Based on the detailed data, and given the overlapping MRBs and age categories, a simplified set of broad demographic categories for interpreting fingerprints was devised (Table 2). Previous studies (eg, Kamp *et al.* 1999; Kralik & Novotny 2003) have employed regression equations to provide an age from MRB but the data in the reference collection in this study does not demonstrate a clear enough link between MRB and age for the calculation of a regression equation (*contra* Kamp *et al.* 1999, and Kralik & Novotny 2003). Instead, the data enable a series of parameters to be developed to enable interpretation of the archaeological fingerprints into broad demographic groups (Zadeh 2017). This method can indicate with some confidence whether a print was made by a younger child or by males in their late teens or adulthood. The overlaps between adult female print dimensions and those of adolescents render confident interpretation of the middle range of MRBs difficult. Data from this study indicate MRBs under 0.324 mm are from children under 10 years and those over 0.5 mm are from adult males. This largely concurs with the conclusions of Králik and Novotný (2003) and Fowler *et al.* (2020) who argue MRBs under 0.37 mm represent pre-pubescent children and those over 0.52 mm correlate to adult males, with a broad adolescent/adult group represented by MRBs between those figures.

In developing a framework for interpreting archaeological fingerprints, the recommendation of Appleby *et al.* (2015) was adopted, namely the use of an adapted version of the *Istanbul Protocol Manual on the Effective Investigation and Documentation of Torture and other Cruel, Inhuman or Degrading Treatment or Punishment* (UNHMO 2004). The adapted version of Appleby's recommendations applied herein is:

- MRB consistent with coming from an individual of [a specified] height/age bracket, meaning the print could have been made by a person within that classification but could also come from an individual outside it;
- MRB highly consistent with coming from an individual of [a specified] height/age bracket, meaning the print could have been made by a person within that classification and it is unlikely to have been made by someone else;
- MRB typical of an individual of [a specified] height/age bracket, meaning the print dimensions are usually found within a certain height/age group although it is possible it was made by someone outside that group;
- MRB diagnostic of [a specified] height/age bracket meaning the print could only have some from someone within the specified group.

RECORDING ARCHAEOLOGICAL FINGERPRINTS

Clear, undistorted prints were photographed using a digital SLR camera with macro-lens, with the fingerprint positioned parallel to the camera lens. An oblique light source at c. 45° provided raking light




Fig. 4. Fingerprint measurement technique

across the surface and highlighted the ridges and furrows. To provide an accurate scale, a small piece of 1 mm graph paper was positioned on or adjacent to the fingerprint surface.

Using the same approach as used to measure the inked fingerprints, photographs were processed in Adobe Photoshop CC, in which the measurement tool was set by reference to the 1 mm graph paper. Measurements were taken perpendicularly across several ridges, with the line length divided by the number of ridges to determine MRB (Fig. 4). Two or three lines per print were measured and an average calculated. Given the partial nature of most of the fingerprints, this approach is considered the most feasible to use with archaeological specimens (Kamp *et al.* 1999; Králik & Novotný 2003; Mundorff *et al.* 2014; Zadeh 2017), and replicates that used for the inked prints.

CLAY SHRINKAGE

It is important to account for clay shrinkage when analysing the measurements of epidermal ridges recorded on pottery so that measurements can be rescaled to living dimensions. It is generally accepted that clay shrinks by between 2% and 9%, depending on its water content, mineral composition, and the firing environment. A working average of 7.5% used by fingerprint researchers (Kamp *et al.* 1999; Králik & Novotný 2003; Sanders 2015; Zadeh 2017) was adopted for this research. Further study of the local clays used in individual saltern sites would allow refinement of the figure although it would be unlikely to affect the overall results.

SALT MAKING AND SALTERNS

Salt was a valuable commodity in later prehistoric times for preservation of foodstuffs and processing of animal hides (Morris 2007; Harding 2014; 2021). Evidence has emerged for salt extraction from sea water and saline springs during the Neolithic at sites in the Balkans, western France, Germany, and North Yorkshire (Weller & Dumitroaia 2005; Weller 2015; Harding 2021; Sherlock 2021). Early Bronze Age salterns are known from the Iberian peninsula (Guerra-Doce *et al.* 2011), sites dating between the 16th and 9th centuries BC are known from Romania and Ukraine (Harding 2013; 2021), and Middle Bronze Age (*c.* 1500–1150 BC) sites are known from Somerset (Bell 1990) and Lincolnshire (Dymond *et al.* 2000).

During the Iron Age, inland salt working at saline springs took place at sites across the Seille Valley (France), Baden-Württemberg and Hesse (Germany; Olivier & Kovacik 2006; Harding 2013), and on the Atlantic and Channel coasts (Harding 2021). In Britain, while inland brine spring sites are known from Droitwich, Worcestershire (Hurst 1998) and Middlewich, Cheshire (Nevell 2005), coastal sites predominate with over 300 Iron Age and Roman salterns known from the Lincolnshire Fenland (Morris 2007) and a similar number from the coastal areas of Essex (Fawn et al. 1990; Wilkinson & Murphy 1995). The Essex 'Red Hills' are low mounds of reddish material comprising briquetage fragments, ash, and charcoal, located within salt marshes, with dates spanning the Late Iron Age and 1st century of the Roman period (Sealey 1995; Harding 2021). In Lincolnshire, known sites cluster around the Linsey Marshland (broadly from Skegness to the Humber estuary) and further south in the Fenland bordering Cambridgeshire. The Fenland sites are located on land which was tidal saltmarsh during later prehistory but is now inland due to coastline changes. Salt was also being extracted from sea water at locations in Kent, Dorset, and Sussex, although fewer sites are currently known.

Excavations at salterns across eastern England have uncovered features which allow putative reconstructions of the process. Clay-lined settling tanks stored sea water whilst some impurities settled out. The brine was transferred to shallow evaporation troughs supported on either pedestals or fire-bars, positioned within a hearth structure cut into the ground surface. Salt crystals were probably removed as they formed to avoid contamination. Others have suggested salt may have been obtained by burning halophytic marsh plants whose ash was mixed with sea water and filtered to create brine which was boiled to extract the salt (Kinory 2012; Biddulph *et al.* 2012; Biddulph 2016). Most sites are identified by the presence of briquetage, settling tanks, hearths, and, occasionally, flues. It is likely that the supports for the troughs and all other briquetage, with the possible exception of the evaporation pans, were manufactured on site from local clay (Rodwell 1979).

The term 'briquetage' encompasses a range of fired clay artefacts fashioned to facilitate production of salt, including brine evaporation troughs, their supports, and hearth structures (Fawn et al. 1990; Lane & Morris 2001; Kinory 2012). Briquetage is a crude ceramic, lacking the finished appearance of other pottery, manufactured only to the standard necessary to fulfil a specific purpose. This particularly applies to pedestals, supports, and stabilisers, which were roughly fashioned and probably wedged into place under troughs or between troughs and the hearth wall, and fired *in situ*. As each one has a unique shape, they may not have been re-useable, being discarded to form part of the saltern mound. Analysis of the mound material at Stanford Wharf Nature Reserve, Essex (Biddulph et al. 2012) showed that it comprised discarded briquetage, fuel waste and burnt salt marsh sediment.

Assemblages from Middle and Late Iron Age sites in Essex and Lincolnshire formed the basis of this study, from which examples of the various forms are shown in Figure 5. Uncalibrated radiocarbon dates in reports were calibrated using OxCal 4.3 (Bronk Ramsay 2009) to improve the accuracy of dating. Calibrated dates were checked using the same program to ensure consistency in dating as far as possible.

RESULTS

Earlier briquetage from the East Anglian fen edge was made from the same fossil shell-bearing clays as contemporary domestic pottery (Morris 2007). Early Iron Age briquetage from the fenland sites at Thorney (Daniel 2009), Billingborough (Chowne *et al.* 2001), Hogsthorpe (Kirkham 1981), and Tetney (Palmer Brown 1994), was examined but fingerprints were not preserved, possibly due to intentional smoothing of the surfaces by the makers. Only one fingerprint from an earlier assemblage was found. Welland Bank Quarry was a domestic site on the fen edge in Lincolnshire (Dymond *et al.* 2000). While the majority of the site's briquetage is dated to the Late Bronze or Early Iron Age, around 10% came from securely dated Middle Bronze Age contexts. One trough fragment preserved two measurable prints (one shown in Fig. 7) but it is unclear to which phase of the site it belongs. Unusually in the context of this study, this print is consistent with having been made by a subadult under 16 years (0.364 mm MRB).

Fingerprints were more numerous on Middle and Late Iron Age briquetage and were found in assemblages within the Lindsey Marshland of Lincolnshire, the Fenlands, one coastal site in Norfolk, and from the Red Hills of Essex (Fig. 6, Table 3). Overall, 78 fingerprints were found and measured (Table 4). Selected examples are shown in Figure 7. Several supports, principally pedestals, packing pieces, and stabilisers preserved fingerprints, as they were hand squeezed into shape as required and their surfaces not smoothed, unlike the containers (pans and troughs) used to hold brine or salt.

At the two Middle Iron Age Fenland sites, Helpringham (from which a radiocarbon determination of 380–110 cal BC (HAR-2280; 2180±80 BP) was recorded for timber from one of the hearths (Bell *et al.* 1999) and Langtoft (Lane 2001), 14 of the 15 (93%) fingerprints were typical of adult males (n = 9, MRBs over 0.51 mm) or males over 16 years (n = 5, MRBs 0.457 mm and above), and one (at 0.458 mm) was highly consistent with an individual over 13 years (the adolescent/adult group).

During the 2nd century BC there is evidence for an intensification of salt production. Sites were located where local clay was silty and organic temper began to be used to improve thermal shock resistance, principally chaff from wheat, barley, and oats (de Brisay 1978), presumably transported from further inland.

Three Late Iron Age Fenland sites (dated based on briquetage typology and associated pottery) produced 11 fingerprints: Spalding to Eye Road Improvement Scheme (Peachey *et al.* 2011); Spalding Clay Lake site (Casswell 2011); and Willow Tree Fen (Cope-Faulkner 2013). Two fingerprints at 0.473 mm and 0.499 mm MRB were highly consistent with males over 16 years and the other nine all exceeded 0.52 mm, so were typical of adult males.

Ormesby St Margaret was the only site studied from Norfolk and is currently the only known Iron Age

M. Laing. FINGERPRINT ANALYSIS OF IRON AGE BRIQUETAGE

Troughs







Pedestals



Packing pieces/clips



Firebars



Fig. 5. Examples of different forms of briquetage

saltern around the Great Estuary (Porter & Anderson 2017). Radiocarbon dates of 170–1 cal BC (SUERC 76905; 2064±24 BP) and 350–40 cal BC (SUERC 75961; 2121±35 BP; dates rounded out to 10 years) place its operation within the Middle–Late Iron Age. Five fingerprints were typical of adult males (n = 3,

all exceeding 0.5 mm) or males over 16 years (n = 2, both over 0.48 mm), and one (0.445 mm) highly consistent with having been made by a person over 13 years, of either sex.

Four Late Iron Age saltern sites from the Lindsey Marshland were examined: three from the

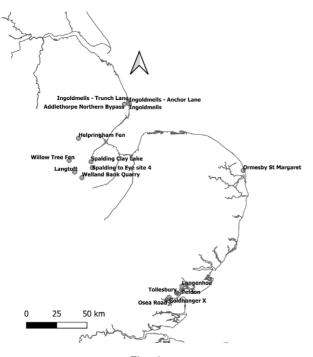


Fig. 6. Location of briquetage assemblages

Ingoldmells area (unpublished) and one at Northern Addlethorpe **Bypass** (Cope-Faulkner 2006), which collectively produced 33 fingerprints. Two were highly consistent with having come from individuals over 13 years (0.439 mm and 0.407 mm), two with males over 16 years (0.493 mm and 0.456 mm) and the remaining 29 were typical of adult males (MRBs over 0.51 mm).

Most pedestals bear curved impressions of trough edges as well as impressions of the manufacturer's fingers and thumbs left as they were squeezed into shape. The widths of fingertip impressions can also be measured to assign an age to the person whose fingertips the impressions record (Sharpe & Van Gelder 2006a; 2006b; Laing in press). Figure 8 shows an example of an impression on a pedestal from Trunch Lane, Ingoldmells, whose width indicates it was made by an adult male thumb (Laing 2021), which correlates with the epidermal ridge measurements within the print.

The Late Iron Age Red Hills in Essex did not produce as many fingerprints as the Lincolnshire sites: ten from five sites: Osea Road (de Brisay 1972; 1975); Peldon (de Brisay 1978); Goldhanger X (Reader 1908); Langenhoe III (Rodwell 1979); and Tollesbury (de Brisay 1979). Nonetheless, the picture is similar with seven fingerprints typical of adult males (all over 0.543 mm), one (0.47 mm MRB) highly consistent with a male over 16 years, and two (at 0.43 mm and 0.44 mm MRBs) in the adolescent/adult category.

DISCUSSION

The similarity of Late Bronze and Early Iron Age briquetage to domestic pottery has been used to suggest earlier briquetage was made by women (Morris 2007), based on Peacock's (1981) 'modes of production' in which he used certain ethnographic examples to show that hand-made open fired pottery for everyday use was made by women, whereas men controlled production when it reached an industrial level. Lane (2017) argues the early salt makers were integrated into a community which included potters as their briquetage was nicely made and well-finished. In contrast, the Late Iron Age saw intensified production with sites located away from settlements and the standard of manufacture declining. Following Peacock (1981), Morris (2007) suggests that men controlled its production. However, Peacock's ideas may be criticised for viewing men as industrial workers and women as unskilled domestic producers. More recent ethnographic studies have shown greater variety among salt producers: at Kibiro in Uganda salt production is an hereditary, female occupation (Connah et al. 1990), all community members are involved at Teguidda-n'Tessum in Niger, whereas men are the salt makers in New Guinea (Gouletquer & Weller 2015).

In this study, fingerprints were primarily preserved on pedestals and on pieces of clay used to support the troughs which contained the brine. Trough fragments in the assemblages studied did not generally preserve prints (although there were a few exceptions, namely the Middle Iron Age salterns at Helpringham Fen and Langtoft and the Late Iron sites at Tollesbury and Langenhoe). This could mean troughs were made by potters skilled in surface finishing, either on site or made elsewhere and brought to the salterns for use by the salt workers. Supports were made *in situ* as required by the saltern operators from local clays (Rodwell 1979) and it is these which preserve predominantly late teenage and adult male prints.

Fingerprint evidence cannot tell us about all aspects of the process and it may be that other parts were




Fig. 7. Examples of fingerprints on briquetage: A. Spalding to Eye Road Improvement Scheme; B. Trunch Lane, Ingoldmells; C. Welland Bank Quarry; D. Tollesbury Red Hill

THE PREHISTORIC SOCIETY

Site name	Date range	Description of site		
Lincolnshire				
Helpringham Fen	MIA 370-110 cal BC	Series of hearths on low mounds, with chaff tempered briquetage		
Spalding to Eye pipeline	LIA	2 phases of occupation. Briquetage dump & later settling tanks cut though flood deposit		
Addlethorpe Northern Bypass	LIA	Dumped briquetage deposit		
Ingoldmells: Anchor Lane	LIA	Not available		
Ingoldmells: Trunch Lane	LIA	Not available		
Ingoldmells: Maudson Grant collection	LIA	Not available		
Langtoft	MIA	Gullies, settling tanks & briquetage		
Spalding Clay Lake	LIA: c. 1st BC-c. 1st AD	Ditches & briquetage		
Welland Bank Quarry	MBA or LBA–EIA	Settlement, enclosures, field system & briquetage		
Willow Tree Fen Norfolk	LIA or v. early Roman	Settling tanks, gullies, briquetage		
Ormesby St Margaret	M-LIA 170–1 cal BC & 200–90 cal BC	Hearth and dumped briquetage		
Essex				
Peldon	LIA: c. 1st BC-c. 1st AD	Red Hill with evidence of settling tanks, hearth & briquetage		
Osea Road	M-LIA 200-70 cal BC	Red Hill with evidence of settling tanks, working floors & briquetage		
Goldhanger X	LIA: c. 1st BC-c. 1st AD	Red Hill with hearth, flues & briquetage		
Langenhoe	LIA: c. 1st BC-c. 1st AD	Red Hill with briquetage		
Tollesbury	LIA: <i>c</i> . 1st BC	Red Hill with hearths & briquetage		

TABLE 3. SALTERN SITES STUDIED

carried out by women and children as well as men. This might include gathering fuel, clay, or sea water – all archaeologically invisible activities. However, the preponderance of male prints on the briquetage pedestals and supports indicates that the on-site ceramic manufacture, boiling, and salt extraction parts of the process were the preserve of men.

Accepting that pedestals and supports for the troughs were made in situ at the salterns by those working on the sites (Thomas & Fletcher 2001), it is reasonable to hypothesise that operation of the salt making process (boiling the brine and extracting salt crystals) during the Middle and Late Iron Age was performed by a selective male-dominated community of practice to which membership was limited by age and sex. Younger children were not involved in making equipment for salt extraction and induction into a community of salt makers may have been a rite of passage for young men in the Iron Age. This makes an interesting contrast to the Hallstatt salt mines in which men, women, and children were all involved in salt mining (Pany & Teschler-Nicola 2007; Pany-Kucera et al. 2010). It supports the idea that industrial scale

salt making, as practised in the Late Iron Age, was the preserve of adult men (Morris 2007) but also indicates that men were the salt makers in the Middle Iron Age too.

Epidermal ridges reach adult dimensions around 15-16 years. If the results consistent with the maker of the print being males of 16 years and above are added to those of adult males then, excluding the earlier print from Welland Bank Quarry as a chronological outlier, the pattern is clear: during the Middle and Late Iron Age the fingerprints found on briquetage are almost exclusively from adult males. Given that there was just one print from the earlier Welland site it is impossible to draw conclusions about the changing make-up of the earlier briquetage producing communities of practice but further examination of assemblages of this date may reveal evidence of other younger hands at work, allowing discussion of the changing composition of salt making communities over time.

In Essex and Lincolnshire the lack of evidence for domestic occupation at saltern sites combined with a consideration of the British climate has led to

M. Laing. FINGERPRINT ANALYSIS OF IRON AGE BRIQUETAGE

Site name	Chronological period	Artefact	Mean MRB for print (rescaled) (mm)	Demographic indicators
Lincolnshire				
Welland Bank Quarry	MBA/LBA-EIA	trough print 1	0.364	individual ≥9 yrs
		trough print 2	0.419	female ≥ 14 yrs, or male ≥ 12 yrs
Helpringham Fen	MIA	clip/packing	0.643	adult male
		seat/support print 1	0.459	male ≥ 16 yrs
		seat/support print 2	0.549	adult male
		trough rim print 1	0.479	male ≥ 16 yrs
		trough rim print 2	0.652	adult male
		trough rim print 3	0.549	adult male
		pedestal	0.495	male ≥16 yrs
		pedestal	0.608	adult male
		pedestal	0.441	adult female or male ≥ 13 yrs
		trough rim	0.65	adult male
		trough sherd print 1	0.511	adult male
		trough sherd print 2	0.457	male ≥ 16 yrs
		trough rim	0.514	adult male
Langtoft	MIA	trough rim print 1	0.575	adult male
		trough rim print 2	0.462	male ≥ 16 yrs
Spalding Clay Lake	LIA	trough rim	0.534	adult male
Spalding to Eye site 4	LIA	pedestal	0.599	adult male
		pedestal	0.499	male ≥ 16 yrs
		pedestal	0.534	adult male
		pedestal	0.568	adult male
		pedestal print 1	0.523	adult male
		pedestal print 2	0.554	adult male
		pedestal print 3	0.473	male ≥ 16 yrs
Willow Tree Fen	LIA-RB	support print 1	0.522	adult male
		support print 2	0.54	adult male
		support print 3	0.558	adult male
Ingoldmells: Anchor	LIA	pedestal	0.611	adult male
Lane		pedestal	0.643	adult male
Ingoldmells: Trunch	LIA	pedestal	0.634	adult male
Lane		clip	0.407	male \geq 12yrs, or female
		1		\geq 14 yrs
		clip	0.545	adult male
		pedestal	0.743	adult male
		pedestal print 1	0.738	adult male
		pedestal print 2	0.708	adult male
		pedestal print 3	0.456	male >16 yrs
		pedestal print 1	0.643	adult male
		pedestal print 2	0.581	adult male
		pedestal print 1	0.623	adult male
		pedestal print 2	0.557	adult male
		pedestal	0.673	adult male
		trough	0.646	adult male

TABLE 4. FINGERPRINT MEASUREMENT BY SALTERN

(Continued)

THE PREHISTORIC SOCIETY

Site name	Chronological period	Artefact	Mean MRB for print (rescaled) (mm)	Demographic indicators
Ingoldmells: Maudson	LIA	pedestal	0.613	adult male
Grant		pedestal	0.773	adult male
		pedestal print 1	0.571	adult male
		pedestal print 2	0.662	adult male
Addlethorpe Northern Bypass	LIA	pedestal	0.439	adult female or male ≥ 13 yrs
, T		pedestal	0.586	adult male
		pedestal	0.613	adult male
		pedestal print 1	0.512	adult male
		pedestal print 2	0.567	adult male
		pedestal	0.575	adult male
		clip print 1	0.536	adult male
		clip print 2	0.577	adult male
		pedestal print 1	0.561	adult male
		pedestal print 2	0.512	adult male
		clip	0.578	adult male
		pedestal	0.592	adult male
		pedestal	0.493	male ≥ 16 yrs
		pedestal	0.554	adult male
Norfolk				
Ormesby St Margaret	MIA-LIA	pedestal 1	0.743	adult male
		pedestal 2	0.487	male ≥ 16 yrs
		pedestal 3 print 1	0.445	adult female or male ≥ 13 yrs
		pedestal 3 print 2	0.573	adult male
		pedestal 3 print 3	0.49	male ≥ 16 yrs
		pedestal 4	0.554	adult male
<i>Essex</i> Osea Road	MIA-LIA	hearth wall	0.429	adult female or male
	WIA-LIA	licartii wali	0.127	$\geq 13 \text{ yrs}$
Peldon	LIA	pedestal	0.536	adult male
		pedestal	0.443	adult female or male ≥ 13 yrs
		wedge	0.47	male ≥ 16 yrs
Goldhanger X	LIA	pedestal print 1	0.546	adult male
		pedestal print 2	0.568	adult male
Tollesbury	LIA	trough fragment	0.555	adult male
Langenhoe III	LIA	trough fragment print 1	0.598	adult male
		trough fragment print 2	0.647	adult male
		trough fragment print 3	0.712	adult male

table 4. (Continued)



Thumb impression on pedestal from Ingoldmells

suggestions that salt making was a seasonal activity, taking place in late summer after the harvest (de Brisay 1978; Morris 2007; Biddulph 2012). The addition of chaff, a by-product of cereal harvesting, as a tempering agent in later briquetage supports this (Percival 2011). The lack of occupation debris may be functional, reflecting the difficulty of year-round occupation of exposed sites in the saltmarsh away from fresh water supplies, or may reflect social controls on times and individuals permitted access to the sites. Given the assumed value of salt to Iron Age communities, and possible social controls over the operation of the extraction process, the apparent lack of any enclosing or defensive structures around salterns is interesting (Kinory 2012).

Communities of salt workers may have been viewed as especially skilled or socially distinct people, creating a valuable new material from water at liminal locations. If, as the results of this study suggest, salt working at coastal locations was carried out by groups of teenage and adult males, this raises further questions around the status of these relatively transient communities of practice.

CONCLUSIONS

During the Middle and Late Iron Age in eastern England salt extraction was carried out at the end of the summer in coastal marshes lacking permanent habitation. A picture emerges of a gendered and age-specific activity in which the participants were temporarily separated from their communities, perhaps with younger adolescents being inducted into the practices of salt extraction once they had reached a culturally accepted level of maturity. The inclusion of adolescent males within the salt making communities of practice suggests biological adolescents may have been culturally viewed as adults at this period.

The technique of interpreting age and possibly sex of a maker of a fingerprint by measuring the breadth of the epidermal ridges has wider application within archaeology. Modern reference data reflecting as far as possible the geographical locale of those whose fingerprints are being studied is important, as is allowing for height differences between modern and ancient people, given the correlation between height and MRB. Provided the modern reference collection data is adjusted to reflect height differences in the period under study, there is great potential to shed light on demography among communities of practice engaged in ceramic manufacture.

Acknowledgements The PhD research on which this article is based was funded initially by the University of Leicester, and subsequently by the AHRC Midlands 4 Cities Doctoral Training Partnership. I am grateful to my PhD supervisors Prof Colin Haselgrove and Dr Jo Appleby for their support throughout my doctoral research and to Dr Elaine Morris for her helpful comments on an earlier draft of this article.

BIBLIOGRAPHY

- Acree, M.A. 1999. Is there a gender difference in fingerprint ridge density? *Forensic Science International* 102(1), 35–44
- Agnihotri, A.K., Jowaheer, V. & Allock, A. 2012. An analysis of fingerprint ridge density in the Indo-Mauritian population and its application to gender determination *Medicine, Science and the Law* 52(3), 143–7

- Appleby, J., Thomas, R. & Buikstra, J. 2015. Increasing confidence in paleopathological diagnosis – application of the Istanbul terminological framework. *International Journal* of *Paleopathology* 8, 19–21
- Bell, A, Gurney, D. & Healey H. 1999. Lincolnshire Salterns: excavations at Helpringham, Holbeach St Johns and Bicker Haven. Sleaford: East Anglian Archaeology 89
- Bell, M. 1990. Brean Down: excavations 1983–1987 London: Historic Buildings & Monuments Commission for England
- Biddulph, E. 2016. The role of saltmarsh plants in Iron Age and Roman salt production in the Thames Estuary, UK. *EXARC Journal* 2016(1); [https://exarc.net/issue-2016-1/ at/role-saltmarsh-plants-iron-age-and-roman-salt-productionthames-estuary-uk]
- Biddulph, E., Foreman, S., Stafford, E. Stansbie, D. & Nicholson, R. 2012. London Gateway: Iron Age and Roman salt making in the Thames estuary. Excavation at Stanford Wharf Nature Reserve, Essex Oxford: Oxford Archaeology
- Blaževičius, P. 2019. Child labour based on dermatoglyphic research of ceramic objects. *Childhood in the Past* 12(1), 6–17
- Bronk Ramsey, C. 2009. Bayesian analysis of radiocarbon dates. *Radiocarbon* 51(1), 337-60
- Cameron N. & Hawley N.L. 2010. Should the UK use WHO growth charts? *Paediatrics and Child Health* 20(4), 151–6
- Casswell, C. 2011. Clay Lake Spalding, Lincolnshire. Archaeological Trial Trench Evaluation. Buckingham: Network Archaeology Ltd unpublished report 578
- Chowne, P., Cleal, R., Fitzpatrick, A.P. & Andrews, P. 2001. Excavations at Billingborough, Lincolnshire, 1975–8: a Bronze–Iron Age settlement and salt-working site. Salisbury: East Anglian Archaeology 94
- Connah, G., Kamuhangire, E. & Piper, A. 1990. Salt-production at Kibiro. *Azania: archaeological research in Africa* 25, 27–39
- Cope-Faulkner, P. 2006. Archaeological Watching Brief and Earthwork Survey along the Route of the Northern Bypass, Addlethorpe, Lincolnshire. Sleaford: Archaeological Project Service unpublished report 180/06
- Cope-Faulkner, P. 2013. Archaeological Excavation at Willow Tree Fen, Deeping St Nicholas, Lincolnshire (WTCE 11). Sleaford: Archaeological Project Services unpublished report
- Crown, P.L. 2014. The archaeology of crafts learning: becoming a potter in the Puebloan Southwest. *Annual Review of Anthropology* 43(1), 71–88
- de Brisay, K.W. 1972. Preliminary report of the exploration of the Red Hill at Osea Road, Maldon, Essex. Colchester Archaeological Group Bulletin 15, 16–29
- de Brisay, K.W. 1975. The Red Hills of Essex. In K.W. de Brisay & K.E. Evans (eds), Salt: the study of an ancient industry, 4–8. Colchester: Colchester Archaeological Group
- de Brisay, K.W. 1978. The excavation of a Red Hill at Peldon, Essex, with notes on some other sites. *Antiquaries Journal* 58, 31-60

- de Brisay, K.W. 1979. A Red Hill at Tollesbury, Essex: its background & excavation report on the first year. *Colchester Archaeological Group Bulletin* 22, 4–8
- Daniel, P. 2009. Archaeological Excavations at Pode Hole Quarry. Bronze Age Occupation on the Cambridgeshire Fen-edge. Oxford; British Archaeological Report 484
- Dent, J.S. 2010. The Iron Age in East Yorkshire. An Analysis of the Later Prehistoric Monuments of the Yorkshire Wolds and the Culture which Marked their Final Phase. Oxford: British Archaeological Report 508
- Dymond, M., Lane, T., Pryor, F. & Trimle, D. (2000). Welland Bank Quarry, Deeping St James, Lincolnshire: Assessment Report. Sleaford: Archaeological Project Services unpublished report
- Eshak, G.A., Zaher, J.F., Hasan, E.I. & El-Azeem Ewis, A.A. 2013. Sex identification from fingertip features in Egyptian population *Journal of Forensic and Legal Medicine*, 20(1), 46–50 [doi: 10.1016/j.jflm.2012.04. 038]
- Fawn, A.J., Evans, K.A., McMaster, I. & Davies, G.M. (eds). 1990. The Red Hills of Essex. Salt-making in Antiquity. Colchester: Colchester Archaeological Group
- Fowler, K.D. Walker, E., Greenfield, H.J., Ross, J. & Aren, M. 2019. The identity of potters in early states: determining the age and sex of fingerprints on Early Bronze Age pottery from Tell es-Sâfi/Gath, Israel *Journal of Archaeological Method and Theory* 26(4), 1470–1512 [doi: 10.1007/s10816-019-09419-9]
- Fowler, K.D., Ross, J., Walker, E., Barritt-Cleary, C., Greenfield, H.J. & Aren. M. 2020. Fingerprint evidence for the division of labour and learning potterymaking at Early Bronze Age Tell eş-Şâfi/Gath, Israel. PLOS ONE 15(4) [doi: 10.1371/journal.pone.0231046]
- Galofré-Vilà, G., Hinde, A. & Guntupalli, A. 2017. *Heights Across the Last 2000 Years in England*. Oxford: University of Oxford Discussion Papers in Economic and Social History 151
- Gouletquer, P. & Weller, O. 2015. Techniques of salt making: from China (Yangtze River) to their world context. In R. Brigand & O. Weller (eds), *Archaeology of Salt: approaching an invisible past*, 13–27. Leiden: Sidestone Press
- Gowland, R. & Thompson, T. 2013 Human Identity and Identification. Cambridge: Cambridge University Press
- Guerra-Doce, E., Delibes de Castro, G., Abarquero-Moras, J.F., del Val-Recio, J.M. & Palomino-Lázaro, Á.L. 2011. The Beaker salt production centre of Molino Sanchón II, Zamora, Spain. *Antiquity* 85(329), 805–18
- Gungadin, S. 2007. Sex determination from fingerprint ridge density. *Internet Journal of Medical Update* 2(2), 4–7
- Gutiérrez-Redomero, E., Alonso, M.C. & Dipierri, J.E. 2011. Sex differences in fingerprint ridge density in the Mataco-Mataguayo population. HOMO: Journal of Comparative Human Biology, 62(6), 487–99 [doi: 10. 1016/j.jchb.2011.05.001]
- Gutiérrez-Redomero, E., Alonso, M.C., Romero, E. & Galera, V. 2008. Variability of fingerprint ridge density in a sample of Spanish Caucasians and its application to sex determination. *Forensic Science International*

180(1), 17–22 [https://doi.org/10.1016/j.forsciint.2008. 06.014]

- Gutiérrez-Redomero, E., Rivaldería, N., Alonso-Rodrigues, C. & Sánchez-Andrés, A. 2014. Assessment of the methodology for estimating ridge density in fingerprints and its forensic application *Science & Justice* 54(3), 199–207 [doi: 10.1016/j.scijus.2013.11.004]
- Gutiérrez-Redomero, E., Sánchez-Andrés, A., Rivaldería, N., Alonso-Rodrigues, C., Dipierri, J.E. & Martín, L.M. 2013. A comparative study of topological and sex differences in fingerprint ridge density in Argentinian and Spanish population samples. *Journal of Forensic and Legal Medicine* 20(5), 419–29 [doi: 10.1016/j.jflm. 2012.12.002]
- Harding, A.F. 2013. Salt in Prehistoric Europe. Leiden: Sidestone Press
- Harding, A.F. 2014 The prehistoric exploitation of salt in Europe. *Geological Quarterly* 58(3), 591-6
- Harding, A. 2021 Salt: white gold in early Europe. Cambridge: Cambridge University Press
- Hruby, J. 2011. Ke-ra-me-u or Ke-ra-me-ja? Evidence for sex, age, and division of labour amongst Mycenaean ceramicists. In A. Brysbaert (ed.), *Tracing Prehistoric Social Networks through Technology: a diachronic perspective on the Aegean*, 89–105. Florence, KY: Routledge
- Hurst, J.D. 1998. A Multi-period Salt Production Site at Droitwich: excavations at Upwich. York: Council for British Archaeology Research Report 107
- Kamp, K.A., Timmerman, N., Lind, G., Greybill, J. & Natowsky, I. 1999. Discovering childhood: using fingerprints to find children in the archaeological record. *American Antiquity* 64(2), 309–15
- Kinory, J. 2012. Salt Production, Distribution and Use in the British Iron Age. Oxford: British Archaeological Report 559
- Kirkham, B. 1981. The excavation of a prehistoric saltern at Hogsthorpe, Lincolnshire. *Lincolnshire History and Archaeology* 16, 5–10
- Králík, M. & Novotny, V. 2003. Epidermal ridge breadth: an indicator of age and sex in paleodermatoglyphics. *Variability and Evolution* 11, 5–30
- Krishan, K., Kanchan, T. & Ngangom, C. 2013. A study of sex differences in fingerprint ridge density in a North Indian young adult population. *Journal of Forensic and Legal Medicine*, 20(4), 217–22 [doi: 10.1016/j.jflm.2012. 09.008]
- Laing, M. 2021. Making Childhood: exploring children's lives and deaths in eastern England in the Bronze and Iron Ages. Unpublished thesis, University of Leicester
- Laing, M. in press. Young hands at work: using finger impressions to explore the demographic constitution of Early and Middle Bronze Age pottery-making communities of practice. Oxford Journal of Archaeology 41
- Lane, T. 2001. A saltmaking site at Outgang Road, Langtoft, Lincolnshire. In Lane & Morris (eds) 2001, 250-62
- Lane, T. 2017. Impacts of past climate and environmental change: the effects on prehistoric and Roman coastal

saltmaking in Lincolnshire. UK The Historic Environment: Policy and Practice 8(2), 157–69

- Lane, T. & Morris, E. (eds). 2001. A Millennium of Saltmaking: prehistoric and Romano-British salt production in the Fenland. Sleaford: Heritage Trust of Lincolnshire
- Lave, J. & Wenger, E. 1991. *Situated Learning: legitimate peripheral participation*. Cambridge: Cambridge University Press.
- Moody, A. 2013. Adult anthropometric measures, overweight and obesity. In Anon. *Health Survey for England* –2012. NHS Digital [https://digital.nhs.uk/dataand-information/publications/statistical/health-survey-forengland/health-survey-for-england-2012]
- Morris, E. 2007. Making magic: later prehistoric and early Roman salt production in the Lincolnshire Fenland. In C. Haselgrove & T. Moore (eds), *The Later Iron Age in Britain and beyond*, 430–43. Oxford: Oxbow Books
- Mundorff, A.Z. Bartelink, E.J. & Murad, T.A. 2014. Sexual dimorphism in finger ridge breadth measurements: a tool for sex estimation from fingerprints. *Journal of Forensic Sciences* 59(4), 891–7 [doi: 10.1111/1556-4029.12449
- National Institute for Health and Care Excellence. British National Formulary Weight, height, and gender. [https:// www.evidence.nhs.uk/formulary/bnf/current/approximateconversions-and-units/prescribing-for-children/weightheight-and-gender] Accessed 12 June 2017
- Nayak, V.C., Rastogi, P., Kanchan, T., Lobo, S.T., Yoganarasimha, K., Nayak, S. *et al.* 2010a. Sex differences from fingerprint ridge density in the Indian population. *Journal of Forensic and Legal Medicine* 17(2), 84–6

[doi: 10.1016/j.jflm.2009.09.002]

- Nayak, V.C., Rastogi, P., Kanchan, T., Yoganarasimha, K., Pradeep Kumar, G. and Menezes, R.G. 2010b. Sex differences from fingerprint ridge density in Chinese and Malaysian population. *Forensic Science International* 197(1), 67–9 [doi: 10.1016/j.forsciint.2009.12.055]
- NCD Risk Factor Collaboration (NCD-RisC) 2016. A century of trends in adult human height. *eLife*, 5: e13410
- Nevell, M. 2005. Salt making in Cheshire. The Iron Age background. In M. Nevell & A. Fielding (eds), *Brine in Britannia: recent archaeological work on the Roman Salt industry in Cheshire*, 9–14. Northwich/Manchester: Council for British Archaeology North West/The Lion Salt Works/University of Manchester Archaeology Unit
- Nithin, M.D., Nithin, M.D., Manjunatha, B., Preethi, D.S. & Balaraj, B.M. 2011. Gender differentiation by finger ridge count among South Indian population *Journal* of Forensic and Legal Medicine 18(2), 79–81 [doi: 10.1016/j.jflm.2011.01.006]
- Olalde, I., Brace, S., Allentoft, M.E., Armit, I., Kristiansen, K., Booth, T. *et al.* 2018. The Beaker phenomenon and the genomic transformation of northwest Europe. *Nature* 555, 190–6 [https://doi.org/10.1038/nature25738]
- Olivier, L. & Kovacik, J. 2006. The 'Briquetage de la Seille' (Lorraine, France): protoindustrial salt production in the European Iron Age. *Antiquity* 80, 558–66

- Palmer Brown, C. 1994. Salt Processing in the Late Bronze Age at Tetney, Lincolnshire. Sheffield: Lindsey Archaeological Services unpublished report [https://doi. org/10.5284/1013480]
- Pany, D. & Teschler-Nicola, M. 2007. Working in a salt mine: everyday life for the Hallstatt females? *Lunula* 15, 89–97
- Pany-Kucera, D., Reschreiter, H. & Kern, A. 2010 Auf den Kopf gestellt? Überlegungen zu Kinderarbeit und Transport im prahistorischen Salzbergwerk Hallstatt. Mitteilungen der Anthropologischen Gesellschaft in Wien 140, 39–68
- Patterson, N., Isakov, M., Booth, T., Büster, L., Fischer, C.-E., Olalde, I. *et al.* 2021. Large-scale migration into Britain during the Middle to Late Bronze Age. *Nature* 601, 588–94 https://doi.org/10.1038/s41586-021-04287-4
- Peachey, M., Failes, A. & Bradley-Lovekin, T. 2011. Archaeological Investigations along the Route of the A1073. Archaeological Strip and Record and Watching Brief, Lincolnshire and Peterborough (SPEY 08). Sleaford: Archaeological Project Services unpublished report 29/11
- Peacock, D. 1981. Archaeology, ethnology and ceramic production. In H. Howard & E. Morris (eds), *Production and Distribution: a ceramic viewpoint*. Oxford: British Archaeological Report 120
- Percival, S. 2011. Briquetage from Sites 2 and 4, A1073 Spalding to Eye Improvement Scheme. In Peachey *et al.* 2011, appendix 6 (no pagination)
- Porter, S. & Anderson, K. 2017. Land at Pointers East, Ormesby St Margaret with Scratby, Norfolk. An archaeological post-excavation assessment report. London: Pre-Construct Archaeology unpublished report
- Primas, M. 1975. Fingerabdrücke auf Keramik der Eisenzeit im Tessin. Archaologisches Korrespondenzblatt 5, 129–31
- Reader, F.W. 1908. Report of the Red Hills Exploration Committee 1906–7. Proceedings of the Society of Antiquaries of London 2nd ser. 12, 164–90
- Roberts, C. & Cox, M. 2003. Health and Disease in Britain from Prehistory to the Present Day. Stroud: Sutton
- Rodwell, W. 1979. Iron Age and Roman Salt winning on the Essex coast. In B. Burnham & H. Johnson (eds), *Invasion* and Response: the case of Roman Britain, 133–75. Oxford: British Archaeological Report 73
- Sanders, A. 2015. Fingerprints, sex, state, and the organization of the Tell Leilan ceramic industry. *Journal of Archaeological Science* 57, 223–38

- Sealey, P. 1995. New light on the salt industry and Red Hills of prehistoric and Roman Essex. Essex Archaeology and History 26, 65–81
- Sharpe, K. & Van Gelder, L. 2006a. Evidence for cave marking by Palaeolithic children. Antiquity 80(310), 937–47
- Sharpe, K. & Van Gelder, L. 2006b. The study of finger flutings. Cambridge Archaeological Journal 16(3), 281–95
- Sheridan, A. 2008 Towards a fuller, more nuanced narrative of Chalcolithic and Early Bronze Age Britain 2500–1500 BC. *Bronze Age Review* 1, 57–78
- Sherlock, S.J. 2021. Early Neolithic salt production at Street House, Loftus, north-east England. *Antiquity* 95(381), 648–69
- Simmons, B.B. 1975. Salt making in the silt fens of Lincolnshire in the Iron Age and Roman periods. In K.W. de Brisay & K.E. Evans (eds), Salt: the study of an ancient industry, 33–6. Colchester: Colchester Archaeological Group
- Thomas, G. & Fletcher, W. 2001 Prehistoric and Roman salt-making in the Lincolnshire Marsh. In S. Ellis, H. Fenwick, M. Lillie & R. Van Der Noort (eds), *The Wetland Heritage of the Lincolnshire Marsh*, 215–30. Hull: Humber Wetlands Project
- UNHMO 2004. Istanbul Protocol Manual on the Effective Investigation and Documentation of Torture and other Cruel, Inhuman or Degrading Treatment or Punishment. Geneva: United Nations Human Rights Office
- Weller, O. 2015. First salt making in Europe: an overview from Neolithic times. Documenta Praehistorica 42, 185–96
- Weller, O. & Dumitroaia, G. 2005. The earliest salt production in the world: an early Neolithic exploitation in Poiana Slatinei-Lunca, Romania. *Antiquity Project Gallery* 79, 1–4 [http://www.antiquity.ac.uk/projgall/weller306/]
- Wenger, E., McDermott, R. & Snyder, W. 2002. Cultivating Communities of Practice. Boston MA: Harvard Business School Press
- Wilkinson, T.J. & Murphy, P.L. 1995. Archaeology of the Essex Coast Volume 1: the Hullbridge Survey. Chelmsford: East Anglian Archaeology Report 71
- Wright, C.M., Booth, I., Buckler, J., Cameron, N., Cole, T., Healy, M., Hulse, J., Preece, M., Reilly, J. & Williams, A. 2002. Growth reference charts for use in the United Kingdom. Archives of Disease in Childhood 86(1), 11–14 [doi: 10.1136/adc.86.1.11]
- Zadeh, D.A. 2017. Angewandte Archäodaktyloskopie -Artefaktuntersuchung an keramischen Grabbeigaben im bronzezeitlichen Gräberfeld Franzhausen I. Unpublished thesis, University of Vienna

RÉSUMÉ

Qui a fabriqué l'or blanc ? Exploration de la démographie de la production de sel à l'âge du Fer en Angleterre par l'analyse des empreintes digitales, par Meredith Laing

Les anciennes empreintes digitales conservées dans les objets en argile peuvent fournir des informations démographiques sur les personnes qui les ont manipulés et fabriqués, laissant leurs marques comme un enregistrement accidentel d'un moment d'interaction avec la culture matérielle. Les informations extraites de ces anciennes empreintes peuvent éclairer la composition des communautés de pratique engagées dans la fabrication de poteries. Un élément clé de ce processus est un ensemble de données de comparaison d'empreintes digitales

M. Laing. FINGERPRINT ANALYSIS OF IRON AGE BRIQUETAGE

reflétant aussi fidèlement que possible la population étudiée. Cet article décrit la création d'une collection de référence sur mesure de données modernes, l'établissement d'un cadre interprétatif pour les empreintes digitales préhistoriques, et son application à des assemblages de briquetage de l'âge du Fer provenant de salines littorales de l'Est de l'Angleterre. Les résultats démontrent que la fabrication de briquetages était contrainte par l'âge et le sexe.

ZUSAMMENFASSUNG

Wer machte das Weiße Gold? Untersuchungen zur Demographie der eisenzeitlichen Salzherstellung in England durch die Analyse von Fingerabdrücken, von Meredith Laing

Antike Fingerabdrücke, die in Artefakten aus Ton erhalten sind, können demografische Informationen über die Menschen liefern, die diese Gegenstände bearbeitet und hergestellt haben und dabei ihre Abdrücke als zufällige Aufzeichnung eines Moments der Interaktion mit der materiellen Kultur hinterlassen haben. Die aus diesen alten Abdrücken gewonnenen Informationen können Aufschluss über die Zusammensetzung von Gemeinschaften geben, die mit der Herstellung von Töpferwaren beschäftigt waren. Eine Schlüsselkomponente des Prozesses ist ein Vergleichsdatensatz von Fingerabdrücken, der die untersuchte Population so genau wie möglich widerspiegelt. Dieser Beitrag beschreibt die Erstellung einer maßgeschneiderten Referenzsammlung moderner Daten, die Entwicklung eines Interpretationsrahmens für prähistorische Fingerabdrücke und deren Anwendung auf eisenzeitliche Briquetagen aus Küstensalinen in Ostengland. Die Ergebnisse zeigen, dass die Herstellung von Briquetagen abhängig war von Alter und Geschlecht.

RESUMEN

¿Quién elaboró el oro blanco? Explorando las demografías de la producción de la sal durante la Edad del Hierro en Inglaterra a través del análisis de huellas dactilares, por Meredith Laing

Las huellas dactilares preservadas en los artefactos de arcilla pueden aportar información demográfica sobre la gente que las elaboró y llevó a cabo su manufactura, dejando sus marcas como un registro accidental de un momento concreto de interacción con la cultura material. La información extraída de estas impresiones antiguas puede aportar luz sobre la composición de estas comunidades y las prácticas involucradas en la manufactura cerámica. Un componente crucial del proceso de elaboración de una base de datos de huellas dactilares que reflejan de forma lo más cercana posible la población analizada. Este artículo describe la creación de una colección a medida de datos recientes, el establecimiento de un marco interpretativo de las huellas dactilares prehistóricas y su aplicación a los conjuntos de la Edad del Hierro de las salinas costeras del este de Inglaterra. Los resultados demuestran que la manufactura de estos productos cerámicos estaba constreñida por edad y sexo.